# NOTICE!!

### These documents have been scanned!

### Do not place un-scanned documents beneath this notice!

### Do not remove this notice from this file!

GPO Jacket No. 560-102 Print Order 61540 Rise Business Services, LLC Job=AZ15 5/6/2019

Box Number= AZ15020

#### 

Claim Begin-End: AMC435971-AMC436450

1 Initial Receipt



AZ15020-6 AMC435945-AMC436659

AMC#	DATE CLOSED	REMARKS
435971		
435972		
435973		
435974		
435975		
435976		
435977		
435978		
435979		
435980		
435981		
435982		
435983		
435984		
435985		
435986		
435987		
435988		
435989		
435990		

AMC#	DATE CLOSED	REMARKS
435991		
435992		
435993		
435994		
435995		
435996		
435997		
435998		
435999		
436000		
436001		
436002		
436003		
436004		
436005		
436006		
436007		
436008		
436009		
436010		

AMC#	DATE CLOSED	REMARKS
436011		그는 그는 것은 것 같아. 이렇는 그 것을 넣었다는 것은 것이 같아. 그렇
436012		
436013		이 집에 있는 것이 있는 것이 아이지 않는 것이 같이 많이
436014		
436015		
436016		
436017		
436018		
436019		
436020		
436021		김 김 씨는 것이 아님이 많은 것이 같은 것을 가락했다. 영상에 대하는 것이 없는 것이 없다.
436022		
436023		
436024		
436025		
436026		
436027		
436028		
436029		
436030		

AMC#	DATE CLOSED	REMARKS
436031		
436032		
436033		
436034		
436035		
436036		
436037		
436038		
436039		
436040	χ	
436041		
436042		영상 영상 이 것 같은 것을 생긴 것을 받았다. 것 같은 것 같
436043		
436044		
436045		
436046		
436047		
436048		
436049		
436050		

AMC#	DATE CLOSED	REMARKS
436051		
436052		
436053		
436054		
436055		
436056		
436057		
436058		
436059		
436060		
436061		
436062		
436063		
436064		
436065		
436066		
436067		
436068		
436069		
436070		

AMC#	DATE CLOSED	REMARKS
436071		
436072		
436073		
436074		
436075		
436076		
436077		
436078		
436079		
436080		
436081		
436082		
436083		
436084		
436085		
436086		
436087		
436088		
436089		
436090		

AMC#	DATE CLOSED	REMARKS
436091		
436092		
436093		
436094		
436095		
436096		
436097		
436098		
436099		
436100		
436101		
436102		
436103		
436104		
436105		
436106		
436107		
436108		
436109		
436110		

AMC#	DATE CLOSED	REMARKS
436111		
436112		
436113		
436114		
436115		
436116		
436117		
436118		
436119		
436120		
436121		
436122		
436123		
436124		
436125		
436126		
436127		
436128		
436129		
436130		

AMC#		DATE CLOSED	REMARKS
436131			
436132			
436133			
436134			
436135			
436136			
436137			
436138			
436139			
436140	the second second	a with a start of the	
436141			
436142			
436143			
436144			
436145			
436146			
436147			
436148			
436149			
436150			

AMC#	DATE CLOSED	REMARKS
436151		
436152		
436153		
436154		
436155		
436156		
436157		
436158		
436159		
436160		
436161		
436162		
436163		
436164		
436165		
436166		
436167		
436168		
436169		
436170		

AMC#	DATE CLOSED	REMARKS
436171		
436172		
436173		
436174		
436175		
436176		
436177		
436178		
436179		
436180		
436181		
436182		
436183		
436184		
436185		
436186		
436187		
436188		
436189		
436190		

AMC#	DATE CLOSED	REMARKS	$\sim$	
436191				
436192				
436193				
436194				
436195			A CONTRACTOR	
436196		and the second se		
436197				
436198				
436199				
2. realise				and the second
436203				
6				err fr
125209				

# **United States Department of the Interior** Bureau of Land Management LANDS/RECREATION & PLANNING

ONE N CENTRAL AVE PHOENIX, AZ 85004 -2203 Phone: 602-417-9200

Receipt

No:

3477135

Transaction #: 3577249	
Date of Transaction: 01/19/2016	
CUST	OMER:
KENNECOTT EXPLORATION CO 224 N 2200 W SALT LAKE CITY,UT 84116-2955 US	INTERE
	JAN 2 7 2016

BY:

LINE #	QTY	DESCRIPTION	REMARKS	UNIT PRICE	TOTAL
		LOCATABLE MINERALS / MINING CLAIMS-			
		NEW,UNADJUD, ONE OR MORE AUTH NOS /			
		NEW MINING CLAIMS LOCATION FEE	~		
		CASES: AMC435971/\$37.00, AMC435972/\$37.00,			
		AMC435973/\$37.00, AMC435974/\$37.00,			
		AMC435975/\$37.00, AMC435976/\$37.00,			
		AMC435977/\$37.00, AMC435978/\$37.00,			
		AMC435979/\$37.00, AMC435980/\$37.00,			
		AMC435981/\$37.00, AMC435982/\$37.00,			
		AMC435983/\$37.00, AMC435984/\$37.00,			
		AMC435985/\$37.00, AMC435986/\$37.00,			
		AMC435987/\$37.00, AMC435988/\$37.00,			
		AMC435989/\$37.00, AMC435990/\$37.00,			
		AMC435991/\$37.00, AMC435992/\$37.00,			
		AMC435993/\$37.00, AMC435994/\$37.00,			
		AMC435995/\$37.00, AMC435996/\$37.00,			
		AMC435997/\$37.00, AMC435998/\$37.00,			
		AMC435999/\$37.00, AMC436000/\$37.00,			
		AMC436001/\$37.00, AMC436002/\$37.00,			
		AMC436003/\$37.00, AMC436004/\$37.00,			
		AMC436005/\$37.00, AMC436006/\$37.00,			
		AMC436007/\$37.00, AMC436008/\$37.00,			
		AMC436009/\$37.00, AMC436010/\$37.00,			
		AMC436011/\$37.00, AMC436012/\$37.00,			
		AMC436013/\$37.00, AMC436014/\$37.00,			
		AMC436015/\$37.00, AMC436016/\$37.00,			
		AMC436017/\$37.00, AMC436018/\$37.00,			
		AMC436019/\$37.00, AMC436020/\$37.00,			
		AMC436021/\$37.00, AMC436022/\$37.00,			
		AMC436023/\$37.00, AMC436024/\$37.00,			
		AMC436025/\$37.00, AMC436026/\$37.00,			

AMC436027/\$37.00, AMC436028/\$37.00, AMC436029/\$37.00, AMC436030/\$37.00, AMC436031/\$37.00, AMC436032/\$37.00, AMC436033/\$37.00, AMC436034/\$37.00, AMC436035/\$37.00, AMC436036/\$37.00, AMC436037/\$37.00, AMC436038/\$37.00, AMC436039/\$37.00, AMC436040/\$37.00, AMC436041/\$37.00, AMC436042/\$37.00, AMC436043/\$37.00, AMC436044/\$37.00, AMC436045/\$37.00, AMC436046/\$37.00, AMC436047/\$37.00, AMC436048/\$37.00, AMC436049/\$37.00, AMC436050/\$37.00, AMC436051/\$37.00, AMC436052/\$37.00, AMC436053/\$37.00, AMC436054/\$37.00, AMC436055/\$37.00, AMC436056/\$37.00, AMC436057/\$37.00, AMC436058/\$37.00, AMC436059/\$37.00, AMC436060/\$37.00, AMC436061/\$37.00, AMC436062/\$37.00, AMC436063/\$37.00, AMC436064/\$37.00, AMC436065/\$37.00, AMC436066/\$37.00, AMC436067/\$37.00, AMC436068/\$37.00, AMC436069/\$37.00, AMC436070/\$37.00, AMC436071/\$37.00, AMC436072/\$37.00, AMC436073/\$37.00, AMC436074/\$37.00, AMC436075/\$37.00, AMC436076/\$37.00, AMC436077/\$37.00, AMC436078/\$37.00, AMC436079/\$37.00, AMC436080/\$37.00, AMC436081/\$37.00, AMC436082/\$37.00, AMC436083/\$37.00, AMC436084/\$37.00, AMC436085/\$37.00, AMC436086/\$37.00, AMC436087/\$37.00, AMC436088/\$37.00, AMC436089/\$37.00, AMC436090/\$37.00, AMC436091/\$37.00, AMC436092/\$37.00, AMC436093/\$37.00, AMC436094/\$37.00, AMC436095/\$37.00, AMC436096/\$37.00, AMC436097/\$37.00, AMC436098/\$37.00, AMC436099/\$37.00, AMC436100/\$37.00, AMC436101/\$37.00, AMC436102/\$37.00, AMC436103/\$37.00, AMC436104/\$37.00, AMC436105/\$37.00, AMC436106/\$37.00, AMC436107/\$37.00, AMC436108/\$37.00, AMC436109/\$37.00, AMC436110/\$37.00, AMC436111/\$37.00, AMC436112/\$37.00, AMC436113/\$37.00, AMC436114/\$37.00, AMC436115/\$37.00, AMC436116/\$37.00, AMC436117/\$37.00, AMC436118/\$37.00, AMC436119/\$37.00, AMC436120/\$37.00, AMC436121/\$37.00, AMC436122/\$37.00, AMC436123/\$37.00, AMC436124/\$37.00, AMC436125/\$37.00, AMC436126/\$37.00,

Π		II	11 11	
	AMC436127/\$37.00, AMC436128/\$37.00,			
	AMC436129/\$37.00, AMC436130/\$37.00,			
	AMC436131/\$37.00, AMC436132/\$37.00,			
	AMC436133/\$37.00, AMC436134/\$37.00,			
	AMC436135/\$37.00, AMC436136/\$37.00,			
	AMC436137/\$37.00, AMC436138/\$37.00,			
	AMC436139/\$37.00, AMC436140/\$37.00,			
	AMC436141/\$37.00, AMC436142/\$37.00,			
	AMC436143/\$37.00, AMC436144/\$37.00,			
	AMC436145/\$37.00, AMC436146/\$37.00,			
	AMC436147/\$37.00, AMC436148/\$37.00,			
	II			
	AMC436149/\$37.00, AMC436150/\$37.00,			
	AMC436151/\$37.00, AMC436152/\$37.00,			
	AMC436153/\$37.00, AMC436154/\$37.00,			
	AMC436155/\$37.00, AMC436156/\$37.00,			
	AMC436157/\$37.00, AMC436158/\$37.00,	i		
	AMC436159/\$37.00, AMC436160/\$37.00,			
	AMC436161/\$37.00, AMC436162/\$37.00,			
	AMC436163/\$37.00, AMC436164/\$37.00,			
	AMC436165/\$37.00, AMC436166/\$37.00,			
	AMC436167/\$37.00, AMC436168/\$37.00,			
	AMC436169/\$37.00, AMC436170/\$37.00,			
	AMC436171/\$37.00, AMC436172/\$37.00,			
	AMC436173/\$37.00, AMC436174/\$37.00,			
100 00	AMC436175/\$37.00, AMC436176/\$37.00,		1.000	~ ~
480.00	AMC436177/\$37.00, AMC436178/\$37.00,		- n/a - 17760.0	J0
	AMC436179/\$37.00, AMC436180/\$37.00,			
	AMC436181/\$37.00, AMC436182/\$37.00,			
	AMC436183/\$37.00, AMC436184/\$37.00,			
	AMC436185/\$37.00, AMC436186/\$37.00,			
	AMC436187/\$37.00, AMC436188/\$37.00,			
	AMC436189/\$37.00, AMC436190/\$37.00,			
	AMC436191/\$37.00, AMC436192/\$37.00,			
	AMC436193/\$37.00, AMC436194/\$37.00,			
	AMC436195/\$37.00, AMC436196/\$37.00,			
	AMC436197/\$37.00, AMC436198/\$37.00,			
	AMC436199/\$37.00, AMC436200/\$37.00,			
	AMC436201/\$37.00, AMC436202/\$37.00,			
	AMC436203/\$37.00, AMC436204/\$37.00,			
	AMC436205/\$37.00, AMC436206/\$37.00,			
	AMC436207/\$37.00, AMC436208/\$37.00,			
	AMC436209/\$37.00, AMC436210/\$37.00,			
	AMC436211/\$37.00, AMC436212/\$37.00,			
	AMC436213/\$37.00, AMC436214/\$37.00,			
	AMC436215/\$37.00, AMC436216/\$37.00,	·		
	AMC436217/\$37.00, AMC436218/\$37.00,			
	AMC436219/\$37.00, AMC436220/\$37.00,			
	AMC436221/\$37.00, AMC436222/\$37.00,			
	AMC436223/\$37.00, AMC436224/\$37.00,			
	$[1^{1}(-+)^{$			

AMC436227/\$37.00, AMC436228/\$37.00, AMC436229/\$37.00, AMC436230/\$37.00, AMC436231/\$37.00, AMC436232/\$37.00, AMC436233/\$37.00, AMC436234/\$37.00, AMC436235/\$37.00, AMC436236/\$37.00, AMC436237/\$37.00, AMC436238/\$37.00, AMC436239/\$37.00, AMC436240/\$37.00, AMC436241/\$37.00, AMC436242/\$37.00, AMC436243/\$37.00, AMC436244/\$37.00, AMC436245/\$37.00, AMC436246/\$37.00, AMC436247/\$37.00, AMC436248/\$37.00, AMC436249/\$37.00, AMC436250/\$37.00, AMC436251/\$37.00, AMC436252/\$37.00, AMC436253/\$37.00, AMC436254/\$37.00, AMC436255/\$37.00, AMC436256/\$37.00, AMC436257/\$37.00, AMC436258/\$37.00, AMC436259/\$37.00, AMC436260/\$37.00, AMC436261/\$37.00, AMC436262/\$37.00, AMC436263/\$37.00, AMC436264/\$37.00, AMC436265/\$37.00, AMC436266/\$37.00, AMC436267/\$37.00, AMC436268/\$37.00, AMC436269/\$37.00, AMC436270/\$37.00, AMC436271/\$37.00, AMC436272/\$37.00, AMC436273/\$37.00, AMC436274/\$37.00, AMC436275/\$37.00, AMC436276/\$37.00, AMC436277/\$37.00, AMC436278/\$37.00, AMC436279/\$37.00, AMC436280/\$37.00, AMC436281/\$37.00, AMC436282/\$37.00, AMC436283/\$37.00, AMC436284/\$37.00, AMC436285/\$37.00, AMC436286/\$37.00, AMC436287/\$37.00, AMC436288/\$37.00, AMC436289/\$37.00, AMC436290/\$37.00, AMC436291/\$37.00, AMC436292/\$37.00, AMC436293/\$37.00, AMC436294/\$37.00, AMC436295/\$37.00, AMC436296/\$37.00, AMC436297/\$37.00, AMC436298/\$37.00, AMC436299/\$37.00, AMC436300/\$37.00, AMC436301/\$37.00, AMC436302/\$37.00, AMC436303/\$37.00, AMC436304/\$37.00, AMC436305/\$37.00, AMC436306/\$37.00, AMC436307/\$37.00, AMC436308/\$37.00, AMC436309/\$37.00, AMC436310/\$37.00, AMC436311/\$37.00, AMC436312/\$37.00, AMC436313/\$37.00, AMC436314/\$37.00, AMC436315/\$37.00, AMC436316/\$37.00, AMC436317/\$37.00, AMC436318/\$37.00, AMC436319/\$37.00, AMC436320/\$37.00, AMC436321/\$37.00, AMC436322/\$37.00, AMC436323/\$37.00, AMC436324/\$37.00, AMC436325/\$37.00, AMC436326/\$37.00,

AMC436327/\$37.00, AMC436328/\$37.00, AMC436329/\$37.00, AMC436330/\$37.00, AMC436331/\$37.00, AMC436332/\$37.00, AMC436333/\$37.00, AMC436334/\$37.00, AMC436335/\$37.00, AMC436336/\$37.00, AMC436337/\$37.00, AMC436338/\$37.00, AMC436339/\$37.00, AMC436340/\$37.00, AMC436341/\$37.00, AMC436342/\$37.00, AMC436343/\$37.00, AMC436344/\$37.00, AMC436345/\$37.00, AMC436346/\$37.00, AMC436347/\$37.00, AMC436348/\$37.00, AMC436349/\$37.00, AMC436350/\$37.00, AMC436351/\$37.00, AMC436352/\$37.00, AMC436353/\$37.00, AMC436354/\$37.00, AMC436355/\$37.00, AMC436356/\$37.00, AMC436357/\$37.00, AMC436358/\$37.00, AMC436359/\$37.00, AMC436360/\$37.00, AMC436361/\$37.00, AMC436362/\$37.00, AMC436363/\$37.00, AMC436364/\$37.00, AMC436365/\$37.00, AMC436366/\$37.00, AMC436367/\$37.00, AMC436368/\$37.00, AMC436369/\$37.00, AMC436370/\$37.00, AMC436371/\$37.00, AMC436372/\$37.00, AMC436373/\$37.00, AMC436374/\$37.00, AMC436375/\$37.00, AMC436376/\$37.00, AMC436377/\$37.00, AMC436378/\$37.00, AMC436379/\$37.00, AMC436380/\$37.00, AMC436381/\$37.00, AMC436382/\$37.00, AMC436383/\$37.00, AMC436384/\$37.00, AMC436385/\$37.00, AMC436386/\$37.00, AMC436387/\$37.00, AMC436388/\$37.00, AMC436389/\$37.00, AMC436390/\$37.00, AMC436391/\$37.00, AMC436392/\$37.00, AMC436393/\$37.00, AMC436394/\$37.00, AMC436395/\$37.00, AMC436396/\$37.00, AMC436397/\$37.00, AMC436398/\$37.00, AMC436399/\$37.00, AMC436400/\$37.00, AMC436401/\$37.00, AMC436402/\$37.00, AMC436403/\$37.00, AMC436404/\$37.00, AMC436405/\$37.00, AMC436406/\$37.00, AMC436407/\$37.00, AMC436408/\$37.00, AMC436409/\$37.00, AMC436410/\$37.00, AMC436411/\$37.00, AMC436412/\$37.00, AMC436413/\$37.00, AMC436414/\$37.00, AMC436415/\$37.00, AMC436416/\$37.00, AMC436417/\$37.00, AMC436418/\$37.00, AMC436419/\$37.00, AMC436420/\$37.00, AMC436421/\$37.00, AMC436422/\$37.00, AMC436423/\$37.00, AMC436424/\$37.00, AMC436425/\$37.00, AMC436426/\$37.00,

	AMC436427/\$37.00, AMC436428/\$37.00, AMC436429/\$37.00, AMC436430/\$37.00, AMC436431/\$37.00, AMC436432/\$37.00, AMC436433/\$37.00, AMC436434/\$37.00, AMC436435/\$37.00, AMC436436/\$37.00, AMC436437/\$37.00, AMC436438/\$37.00,		
	AMC436439/\$37.00, AMC436440/\$37.00, AMC436441/\$37.00, AMC436442/\$37.00, AMC436443/\$37.00, AMC436444/\$37.00, AMC436445/\$37.00, AMC436446/\$37.00, AMC436447/\$37.00, AMC436448/\$37.00, AMC436449/\$37.00, AMC436450/\$37.00		
2	LOCATABLE MINERALS / MINING CLAIMS- NEW, UNADJUD, ONE OR MORE AUTH NOS / NEW MINING CLAIM PROCESSING FEE CASES: AMC435971/\$20.00, AMC435972/\$20.00, AMC435973/\$20.00, AMC435974/\$20.00, AMC435977/\$20.00, AMC435978/\$20.00, AMC435977/\$20.00, AMC435980/\$20.00, AMC435981/\$20.00, AMC435982/\$20.00, AMC435983/\$20.00, AMC435982/\$20.00, AMC435985/\$20.00, AMC435988/\$20.00, AMC435987/\$20.00, AMC435988/\$20.00, AMC435987/\$20.00, AMC435998/\$20.00, AMC435989/\$20.00, AMC435998/\$20.00, AMC435999/\$20.00, AMC435990/\$20.00, AMC435999/\$20.00, AMC435990/\$20.00, AMC435999/\$20.00, AMC435996/\$20.00, AMC435999/\$20.00, AMC435998/\$20.00, AMC435999/\$20.00, AMC435998/\$20.00, AMC435999/\$20.00, AMC436000/\$20.00, AMC436001/\$20.00, AMC436000/\$20.00, AMC436003/\$20.00, AMC436000/\$20.00, AMC436001/\$20.00, AMC436000/\$20.00, AMC436001/\$20.00, AMC436000/\$20.00, AMC436001/\$20.00, AMC436001/\$20.00, AMC436001/\$20.00, AMC436006/\$20.00, AMC436001/\$20.00, AMC436008/\$20.00, AMC436011/\$20.00, AMC436010/\$20.00, AMC436011/\$20.00, AMC436010/\$20.00, AMC436011/\$20.00, AMC436011/\$20.00, AMC436011/\$20.00, AMC436011/\$20.00, AMC436011/\$20.00, AMC436018/\$20.00, AMC436011/\$20.00, AMC436022/\$20.00, AMC436011/\$20.00, AMC436022/\$20.00, AMC436022/\$20.00, AMC436022/\$20.00, AMC436022/\$20.00, AMC436022/\$20.00, AMC436022/\$20.00, AMC436022/\$20.00, AMC436023/\$20.00, AMC436022/\$20.00, AMC436023/\$20.00, AMC436022/\$20.00, AMC436023/\$20.00, AMC436022/\$20.00, AMC436023/\$20.00, AMC436022/\$20.00, AMC436023/\$20.00, AMC436022/\$20.00, AMC436023/\$20.00, AMC436022/\$20.00, AMC436023/\$20.00, AMC436022/\$20.00, AMC436023/\$20.00, AMC436022/\$20.00, AMC436023/\$20.00, AMC436023/\$20.00, AMC436033/\$20.00, AMC436032/\$20.00, AMC436033/\$20.00, AMC436032/\$20.00, AMC436033/\$20.00, AMC436032/\$20.00, AMC436033/\$20.00, AMC436034/\$20.00, AMC436033/\$20.00, AMC436034/\$20.00, AMC436033/\$20.00, AMC436034/\$20.00, AMC436033/\$20.00, AMC436034/\$20.00, AMC436033/\$20.00, AMC436034/\$20.00, AMC436033/\$20.00, AMC436034/\$20.00, AMC436033/\$20.00, AMC436034/\$20.00, AMC436033/\$20.00, AMC436034/\$20.00, AMC436033/\$20.00, AMC43603	0,	

AMC436041/\$20.00, AMC436042/\$20.00, AMC436043/\$20.00, AMC436044/\$20.00, AMC436045/\$20.00, AMC436046/\$20.00, AMC436047/\$20.00, AMC436046/\$20.00, AMC436049/\$20.00, AMC436050/\$20.00, AMC436051/\$20.00, AMC436052/\$20.00, AMC436053/\$20.00, AMC436054/\$20.00, AMC436055/\$20.00, AMC436056/\$20.00,
AMC436043/\$20.00, AMC436044/\$20.00, AMC436045/\$20.00, AMC436046/\$20.00, AMC436047/\$20.00, AMC436048/\$20.00, AMC436049/\$20.00, AMC436050/\$20.00, AMC436051/\$20.00, AMC436052/\$20.00, AMC436053/\$20.00, AMC436054/\$20.00, AMC436055/\$20.00, AMC436056/\$20.00,
AMC436045/\$20.00, AMC436046/\$20.00, AMC436047/\$20.00, AMC436048/\$20.00, AMC436049/\$20.00, AMC436050/\$20.00, AMC436051/\$20.00, AMC436052/\$20.00, AMC436053/\$20.00, AMC436054/\$20.00, AMC436055/\$20.00, AMC436056/\$20.00,
AMC436047/\$20.00, AMC436048/\$20.00, AMC436049/\$20.00, AMC436050/\$20.00, AMC436051/\$20.00, AMC436052/\$20.00, AMC436053/\$20.00, AMC436054/\$20.00, AMC436055/\$20.00, AMC436056/\$20.00,
AMC436049/\$20.00, AMC436050/\$20.00, AMC436051/\$20.00, AMC436052/\$20.00, AMC436053/\$20.00, AMC436054/\$20.00, AMC436055/\$20.00, AMC436056/\$20.00,
AMC436051/\$20.00, AMC436052/\$20.00, AMC436053/\$20.00, AMC436054/\$20.00, AMC436055/\$20.00, AMC436056/\$20.00,
AMC436053/\$20.00, AMC436054/\$20.00, AMC436055/\$20.00, AMC436056/\$20.00,
AMC436055/\$20.00, AMC436056/\$20.00,
AMC436057/\$20.00, AMC436058/\$20.00,
AMC436059/\$20.00, AMC436060/\$20.00,
AMC436061/\$20.00, AMC436062/\$20.00,
AMC436063/\$20.00, AMC436064/\$20.00,
AMC436065/\$20.00, AMC436066/\$20.00,
AMC436067/\$20.00, AMC436068/\$20.00,
AMC436069/\$20.00, AMC436070/\$20.00,
AMC436071/\$20.00, AMC436072/\$20.00,
AMC436073/\$20.00, AMC436074/\$20.00,
AMC436075/\$20.00, AMC436076/\$20.00,
AMC436077/\$20.00, AMC436078/\$20.00,
AMC436079/\$20.00, AMC436080/\$20.00,
AMC436081/\$20.00, AMC436082/\$20.00,
AMC436083/\$20.00, AMC436084/\$20.00,
AMC436085/\$20.00, AMC436086/\$20.00,
AMC436087/\$20.00, AMC436088/\$20.00,
$\  \  \ _{A,M,C,4,2,C,0,0,0} = 0, A,M,C,4,2,C,0,0,0,0,0,0,0,0,0,0,0,0,0,0,0,0,0,0$
480.00 AMC436091/\$20.00, AMC436090/\$20.00, AMC436092/\$20.00, AMC436092/\$20.00,
AMC436093/\$20.00, AMC436094/\$20.00, AMC436094/\$20.00,
AMC436095/\$20.00, AMC436096/\$20.00, AMC436096/\$20.00,
AMC436097/\$20.00, AMC436098/\$20.00, AMC436098/\$20.00,
AMC436099/\$20.00, AMC436100/\$20.00,
AMC436101/\$20.00, AMC436102/\$20.00,
AMC436103/\$20.00, AMC436104/\$20.00,
AMC436105/\$20.00, AMC436106/\$20.00,
AMC436107/\$20.00, AMC436108/\$20.00,
AMC436109/\$20.00, AMC436110/\$20.00,
AMC436111/\$20.00, AMC436112/\$20.00,
AMC436113/\$20.00, AMC436114/\$20.00,
AMC436115/\$20.00, AMC436116/\$20.00,
AMC436117/\$20.00, AMC436118/\$20.00,
AMC436119/\$20.00, AMC436120/\$20.00,
AMC436121/\$20.00, AMC436122/\$20.00,
AMC436123/\$20.00, AMC436124/\$20.00,
AMC436125/\$20.00, AMC436126/\$20.00,
AMC436127/\$20.00, AMC436128/\$20.00,
AMC436129/\$20.00, AMC436130/\$20.00,
AMC436131/\$20.00, AMC436132/\$20.00,
AMC436133/\$20.00, AMC436134/\$20.00,
AMC436135/\$20.00, AMC436136/\$20.00,
AMC436137/\$20.00, AMC436138/\$20.00,
AMC436139/\$20.00, AMC436140/\$20.00,

		AMC436141/\$20.00, AMC436142/\$20.00,			
		AMC436143/\$20.00, AMC436144/\$20.00,			
		AMC436145/\$20.00, AMC436146/\$20.00,			
		AMC436147/\$20.00, AMC436148/\$20.00,			
	.	AMC436149/\$20.00, AMC436150/\$20.00,			
		AMC436151/\$20.00, AMC436152/\$20.00,			
		AMC436153/\$20.00, AMC436154/\$20.00,			
		AMC436155/\$20.00, AMC436156/\$20.00,			
		AMC436157/\$20.00, AMC436158/\$20.00,			
		AMC436159/\$20.00, AMC436160/\$20.00,			×
		AMC436161/\$20.00, AMC436162/\$20.00,			
		AMC436163/\$20.00, AMC436164/\$20.00,			
,		AMC436165/\$20.00, AMC436166/\$20.00,			
		AMC436167/\$20.00, AMC436168/\$20.00,			
		AMC436169/\$20.00, AMC436170/\$20.00,			
		AMC436171/\$20.00, AMC436172/\$20.00,		:	
		AMC436173/\$20.00, AMC436174/\$20.00,			
		AMC436175/\$20.00, AMC436176/\$20.00,			
		AMC436177/\$20.00, AMC436178/\$20.00,			
		AMC436179/\$20.00, AMC436180/\$20.00,	i i		
		AMC436181/\$20.00, AMC436182/\$20.00,			
		AMC436183/\$20.00, AMC436184/\$20.00,			
		AMC436185/\$20.00, AMC436186/\$20.00,			
		AMC436187/\$20.00, AMC436188/\$20.00,			
		AMC436189/\$20.00, AMC436190/\$20.00,			
		AMC436191/\$20.00, AMC436192/\$20.00,		- n/a -	9600.0
		AMC436193/\$20.00, AMC436194/\$20.00,			
		AMC436195/\$20.00, AMC436196/\$20.00,	· ·		
		AMC436197/\$20.00, AMC436198/\$20.00,			
		AMC436199/\$20.00, AMC436200/\$20.00,			
		AMC436201/\$20.00, AMC436202/\$20.00,			
		AMC436203/\$20.00, AMC436204/\$20.00,		3	
		AMC436205/\$20.00, AMC436206/\$20.00,		(I I	
		AMC436207/\$20.00, AMC436208/\$20.00,			
		AMC436209/\$20.00, AMC436210/\$20.00,			
		AMC436211/\$20.00, AMC436212/\$20.00,			
		AMC436213/\$20.00, AMC436214/\$20.00,			
		AMC436215/\$20.00, AMC436216/\$20.00,			
		AMC436217/\$20.00, AMC436218/\$20.00,			
		AMC436219/\$20.00, AMC436220/\$20.00,			
		AMC436221/\$20.00, AMC436222/\$20.00,			•
		AMC436223/\$20.00, AMC436224/\$20.00,			•
		AMC436225/\$20.00, AMC436226/\$20.00,			
		AMC436227/\$20.00, AMC436228/\$20.00,			
		AMC436229/\$20.00, AMC436230/\$20.00,			
		AMC436231/\$20.00, AMC436232/\$20.00,			
		AMC436233/\$20.00, AMC436234/\$20.00,			
		AMC436235/\$20.00, AMC436236/\$20.00, AMC436236/\$20.00,			
		AMC436237/\$20.00, AMC436238/\$20.00, AMC436237/\$20.00, AMC436238/\$20.00,			
1	11 11	· [[AIVIC+JU2J//#20.00, AIVIC+JU2J0/#20.00,	11		

AMC436241/\$20.00, AMC436242/\$20.00, AMC436243/\$20.00, AMC436244/\$20.00, AMC436245/\$20.00, AMC436246/\$20.00, AMC436247/\$20.00, AMC436248/\$20.00, AMC436249/\$20.00, AMC436250/\$20.00, AMC436251/\$20.00, AMC436252/\$20.00, AMC436253/\$20.00, AMC436254/\$20.00, AMC436255/\$20.00, AMC436256/\$20.00, AMC436257/\$20.00, AMC436258/\$20.00, AMC436259/\$20.00, AMC436260/\$20.00, AMC436261/\$20.00, AMC436262/\$20.00, AMC436263/\$20.00, AMC436264/\$20.00, AMC436265/\$20.00, AMC436266/\$20.00, AMC436267/\$20.00, AMC436268/\$20.00, AMC436269/\$20.00, AMC436270/\$20.00, AMC436271/\$20.00, AMC436272/\$20.00, AMC436273/\$20.00, AMC436274/\$20.00, AMC436275/\$20.00, AMC436276/\$20.00, AMC436277/\$20.00, AMC436278/\$20.00, AMC436279/\$20.00, AMC436280/\$20.00, AMC436281/\$20.00, AMC436282/\$20.00, AMC436283/\$20.00, AMC436284/\$20.00, AMC436285/\$20.00, AMC436286/\$20.00, AMC436287/\$20.00, AMC436288/\$20.00, AMC436289/\$20.00, AMC436290/\$20.00, AMC436291/\$20.00, AMC436292/\$20.00, AMC436293/\$20.00, AMC436294/\$20.00, AMC436295/\$20.00, AMC436296/\$20.00, AMC436297/\$20.00, AMC436298/\$20.00, AMC436299/\$20.00, AMC436300/\$20.00, AMC436301/\$20.00, AMC436302/\$20.00, AMC436303/\$20.00, AMC436304/\$20.00, AMC436305/\$20.00, AMC436306/\$20.00, AMC436307/\$20.00, AMC436308/\$20.00, AMC436309/\$20.00, AMC436310/\$20.00, AMC436311/\$20.00, AMC436312/\$20.00, AMC436313/\$20.00, AMC436314/\$20.00, AMC436315/\$20.00, AMC436316/\$20.00, AMC436317/\$20.00, AMC436318/\$20.00, AMC436319/\$20.00, AMC436320/\$20.00, AMC436321/\$20.00, AMC436322/\$20.00, AMC436323/\$20.00, AMC436324/\$20.00, AMC436325/\$20.00, AMC436326/\$20.00, AMC436327/\$20.00, AMC436328/\$20.00, AMC436329/\$20.00, AMC436330/\$20.00, AMC436331/\$20.00, AMC436332/\$20.00, AMC436333/\$20.00, AMC436334/\$20.00, AMC436335/\$20.00, AMC436336/\$20.00, AMC436337/\$20.00, AMC436338/\$20.00, AMC436339/\$20.00, AMC436340/\$20.00,

AMC436341/\$20.00, AMC436342/\$20.00, AMC436343/\$20.00, AMC436344/\$20.00, AMC436345/\$20.00, AMC436346/\$20.00, AMC436347/\$20.00, AMC436348/\$20.00, AMC436349/\$20.00, AMC436350/\$20.00, AMC436351/\$20.00, AMC436352/\$20.00, AMC436353/\$20.00, AMC436354/\$20.00, AMC436355/\$20.00, AMC436356/\$20.00, AMC436357/\$20.00, AMC436358/\$20.00, AMC436359/\$20.00, AMC436360/\$20.00, AMC436361/\$20.00, AMC436362/\$20.00, AMC436363/\$20.00, AMC436364/\$20.00, AMC436365/\$20.00, AMC436366/\$20.00, AMC436367/\$20.00, AMC436368/\$20.00, AMC436369/\$20.00, AMC436370/\$20.00, AMC436371/\$20.00, AMC436372/\$20.00, AMC436373/\$20.00, AMC436374/\$20.00, AMC436375/\$20.00, AMC436376/\$20.00, AMC436377/\$20.00, AMC436378/\$20.00, AMC436379/\$20.00, AMC436380/\$20.00, AMC436381/\$20.00, AMC436382/\$20.00, AMC436383/\$20.00, AMC436384/\$20.00, AMC436385/\$20.00, AMC436386/\$20.00, AMC436387/\$20.00, AMC436388/\$20.00, AMC436389/\$20.00, AMC436390/\$20.00, AMC436391/\$20.00, AMC436392/\$20.00, AMC436393/\$20.00, AMC436394/\$20.00, AMC436395/\$20.00, AMC436396/\$20.00, AMC436397/\$20.00, AMC436398/\$20.00, AMC436399/\$20.00, AMC436400/\$20.00, AMC436401/\$20.00, AMC436402/\$20.00, AMC436403/\$20.00, AMC436404/\$20.00, AMC436405/\$20.00, AMC436406/\$20.00, AMC436407/\$20.00, AMC436408/\$20.00, AMC436409/\$20.00, AMC436410/\$20.00, AMC436411/\$20.00, AMC436412/\$20.00, AMC436413/\$20.00, AMC436414/\$20.00, AMC436415/\$20.00, AMC436416/\$20.00, AMC436417/\$20.00, AMC436418/\$20.00, AMC436419/\$20.00, AMC436420/\$20.00, AMC436421/\$20.00, AMC436422/\$20.00, AMC436423/\$20.00, AMC436424/\$20.00, AMC436425/\$20.00, AMC436426/\$20.00, AMC436427/\$20.00, AMC436428/\$20.00, AMC436429/\$20.00, AMC436430/\$20.00, AMC436431/\$20.00, AMC436432/\$20.00, AMC436433/\$20.00, AMC436434/\$20.00, AMC436435/\$20.00, AMC436436/\$20.00, AMC436437/\$20.00, AMC436438/\$20.00, AMC436439/\$20.00, AMC436440/\$20.00,

I.					
		AMC436441/\$20.00, AMC436442/\$20.00,			
		AMC436443/\$20.00, AMC436444/\$20.00,			
		AMC436445/\$20.00, AMC436446/\$20.00,			
		AMC436447/\$20.00, AMC436448/\$20.00,			
		AMC436449/\$20.00, AMC436450/\$20.00			
i.		LOCATABLE MINERALS / MINING CLAIMS-			]
		NEW, UNADJUD, ONE OR MORE AUTH NOS /			
		NEW MINING CLAIMS MAINTENANCE FEE			
		<b>CASES:</b> AMC435971/\$155.00, AMC435972/\$155.00,			
		AMC435973/\$155.00, AMC435974/\$155.00,			
		AMC435975/\$155.00, AMC435976/\$155.00,			
		AMC435977/\$155.00, AMC435978/\$155.00,			· ·
		AMC435979/\$155.00, AMC435980/\$155.00,			
		AMC435981/\$155.00, AMC435982/\$155.00,			
· ·	1	AMC435983/\$155.00, AMC435984/\$155.00,			
		AMC435985/\$155.00, AMC435986/\$155.00,			
		AMC435987/\$155.00, AMC435988/\$155.00,			
		AMC435989/\$155.00, AMC435990/\$155.00,			
		AMC435991/\$155.00, AMC435992/\$155.00,			il.
		AMC435993/\$155.00, AMC435994/\$155.00,			
		AMC435995/\$155.00, AMC435996/\$155.00,			
		AMC435997/\$155.00, AMC435998/\$155.00,			
		AMC435999/\$155.00, AMC436000/\$155.00,			
		AMC436001/\$155.00, AMC436002/\$155.00,			
		AMC436003/\$155.00, AMC436004/\$155.00,			
		AMC436005/\$155.00, AMC436006/\$155.00,			
		AMC436007/\$155.00, AMC436008/\$155.00,			
3		AMC436009/\$155.00, AMC436010/\$155.00,			
	,	AMC436011/\$155.00, AMC436012/\$155.00,			
		AMC436013/\$155.00, AMC436014/\$155.00,			
		AMC436015/\$155.00, AMC436016/\$155.00,			
		AMC436017/\$155.00, AMC436018/\$155.00,			
		AMC436019/\$155.00, AMC436020/\$155.00,			
		AMC436021/\$155.00, AMC436022/\$155.00,			
		AMC436023/\$155.00, AMC436024/\$155.00,			
. ∥		AMC436025/\$155.00, AMC436026/\$155.00,		<b>.</b>	
ļ		AMC436027/\$155.00, AMC436028/\$155.00,			
		AMC436029/\$155.00, AMC436030/\$155.00,			
		AMC436031/\$155.00, AMC436032/\$155.00,			·
		AMC436033/\$155.00, AMC436034/\$155.00,			
		AMC436035/\$155.00, AMC436036/\$155.00,			
		AMC436037/\$155.00, AMC436038/\$155.00, AMC436039/\$155.00, AMC436040/\$155.00,			
		AMC436039/\$155.00, AMC436040/\$155.00, AMC436042/\$155.00,			
		AMC436041/\$155.00, AMC436044/\$155.00, AMC436044/\$155.00,			
		AMC436045/\$155.00, AMC436044/\$155.00, AMC436046/\$155.00,			
		AMC436045/\$155.00, AMC436046/\$155.00, AMC436048/\$155.00,			
		AMC436049/\$155.00, AMC436050/\$155.00, AMC436050/\$155.00,	· .		
		AMC436051/\$155.00, AMC436052/\$155.00,			
		AMC436053/\$155.00, AMC436052/\$155.00, AMC436053/\$155.00, AMC436054/\$155.00,			

	· · ·
	ANCA26055/\$155.00 ANCA26056/\$155.00
	AMC436055/\$155.00, AMC436056/\$155.00,
	AMC436057/\$155.00, AMC436058/\$155.00,
	AMC436059/\$155.00, AMC436060/\$155.00,
	AMC436061/\$155.00, AMC436062/\$155.00,
1 .	AMC436063/\$155.00, AMC436064/\$155.00,
	AMC436065/\$155.00, AMC436066/\$155.00,
	AMC436067/\$155.00, AMC436068/\$155.00,
	AMC436069/\$155.00, AMC436070/\$155.00,
	AMC436071/\$155.00, AMC436072/\$155.00,
	AMC436073/\$155.00, AMC436074/\$155.00,
	AMC436075/\$155.00, AMC436076/\$155.00,
	AMC436077/\$155.00, AMC436078/\$155.00,
1	AMC436079/\$155.00, AMC436080/\$155.00,
	AMC436081/\$155.00, AMC436082/\$155.00,
]]	
	AMC436083/\$155.00, AMC436084/\$155.00,
	AMC436085/\$155.00, AMC436086/\$155.00,
	AMC436087/\$155.00, AMC436088/\$155.00,
	AMC436089/\$155.00, AMC436090/\$155.00,
	AMC436091/\$155.00, AMC436092/\$155.00,
	AMC436093/\$155.00, AMC436094/\$155.00,
	AMC436095/\$155.00, AMC436096/\$155.00,
	AMC436097/\$155.00, AMC436098/\$155.00,
	AMC436099/\$155.00, AMC436100/\$155.00,
	AMC436101/\$155.00, AMC436102/\$155.00,
	AMC/26102/\$155 00 AMC/2610/\$155 00
480.00	AMC436105/\$155.00, AMC436106/\$155.00,
	AMC436107/\$155.00, AMC436108/\$155.00,
	AMC436109/\$155.00, AMC436110/\$155.00,
	AMC436111/\$155.00, AMC436112/\$155.00,
	AMC436113/\$155.00, AMC436114/\$155.00,
	AMC436115/\$155.00, AMC436116/\$155.00,
	AMC436117/\$155.00, AMC436118/\$155.00,
	AMC436119/\$155.00, AMC436120/\$155.00,
	AMC436121/\$155.00, AMC436122/\$155.00,
	AMC436123/\$155.00, AMC436124/\$155.00,
	AMC436125/\$155.00, AMC436126/\$155.00,
	AMC436127/\$155.00, AMC436128/\$155.00,
	AMC436129/\$155.00, AMC436130/\$155.00,
	AMC436131/\$155.00, AMC436132/\$155.00,
	AMC436133/\$155.00, AMC436134/\$155.00,
	AMC436135/\$155.00, AMC436136/\$155.00,
	AMC436137/\$155.00, AMC436138/\$155.00,
	AMC436139/\$155.00, AMC436140/\$155.00,
	AMC436141/\$155.00, AMC436142/\$155.00,
	AMC436143/\$155.00, AMC436144/\$155.00,
	AMC436145/\$155.00, AMC436146/\$155.00,
	AMC436147/\$155.00, AMC436148/\$155.00,
	AMC436149/\$155.00, AMC436150/\$155.00,
	AMC436151/\$155.00, AMC436152/\$155.00,
	AMC436153/\$155.00, AMC436154/\$155.00,
II 1	

AMC436155/\$155.00, AMC	436156/\$155.00.				
AMC436157/\$155.00, AMC	,				
AMC436159/\$155.00, AMC4					
AMC436161/\$155.00, AMC4	•				
AMC436163/\$155.00, AMC				ļ	
AMC436165/\$155.00, AMC4					
AMC436167/\$155.00, AMC					
AMC436169/\$155.00, AMC4					
AMC436171/\$155.00, AMC4	•				
AMC436173/\$155.00, AMC4	-				
AMC436175/\$155.00, AMC4	•				
AMC436177/\$155.00, AMC4					
AMC436179/\$155.00, AMC4					
AMC436181/\$155.00, AMC4	-				
AMC436183/\$155.00, AMC4	-				
AMC436185/\$155.00, AMC4					
AMC436187/\$155.00, AMC4					
AMC436189/\$155.00, AMC4	436190/\$155.00,				
AMC436191/\$155.00, AMC4					
AMC436193/\$155.00, AMC4	436194/\$155.00,				
AMC436195/\$155.00, AMC4	436196/\$155.00,				
AMC436197/\$155.00, AMC4	436198/\$155.00,				
AMC436199/\$155.00, AMC4	436200/\$155.00,				
AMC436201/\$155.00, AMC4	436202/\$155.00,		·		
AMC436203/\$155.00, AMC4	436204/\$155.00,				74400 0
AMC436205/\$155.00, AMC4				- n/a -	74400.0
AMC436207/\$155.00, AMC4	436208/\$155.00,				
AMC436209/\$155.00, AMC4	436210/\$155.00,				
AMC436211/\$155.00, AMC4	436212/\$155.00,				
AMC436213/\$155.00, AMC4	436214/\$155.00,				
AMC436215/\$155.00, AMC4	436216/\$155.00,				
AMC436217/\$155.00, AMC4	436218/\$155.00.				
AMC436219/\$155.00, AMC4					
AMC436221/\$155.00, AMC4					
AMC436223/\$155.00, AMC4	,		r		
AMC436225/\$155.00, AMC4					
AMC436227/\$155.00, AMC4					
AMC436229/\$155.00, AMC4					j
AMC436231/\$155.00, AMC4	•				
AMC436233/\$155.00, AMC4	,				
AMC436235/\$155.00, AMC4					
AMC436237/\$155.00, AMC4					
AMC436239/\$155.00, AMC4					
AMC436241/\$155.00, AMC4					
AMC436243/\$155.00, AMC4					
AMC436245/\$155.00, AMC4	-	·			
AMC436247/\$155.00, AMC4					
AMC436249/\$155.00, AMC4					
-	,				
AMC436251/\$155.00, AMC4 AMC436253/\$155.00, AMC4	-				
$AIVIC+J0ZJJ/\phiIJJ.00, AIVIC^{2}$	τJUZJ4/ΦΙJJ.UU,				

AMC436255/\$155.00, AMC436256/\$155.00, AMC436257/\$155.00, AMC436258/\$155.00, AMC436259/\$155.00, AMC436260/\$155.00, AMC436261/\$155.00, AMC436262/\$155.00, AMC436263/\$155.00, AMC436264/\$155.00, AMC436265/\$155.00, AMC436266/\$155.00, AMC436267/\$155.00, AMC436268/\$155.00, AMC436269/\$155.00, AMC436270/\$155.00, AMC436271/\$155.00, AMC436272/\$155.00, AMC436273/\$155.00, AMC436274/\$155.00, AMC436275/\$155.00, AMC436276/\$155.00, AMC436277/\$155.00, AMC436278/\$155.00, AMC436279/\$155.00, AMC436280/\$155.00, AMC436281/\$155.00, AMC436282/\$155.00, AMC436283/\$155.00, AMC436284/\$155.00, AMC436285/\$155.00, AMC436286/\$155.00, AMC436287/\$155.00, AMC436288/\$155.00, AMC436289/\$155.00, AMC436290/\$155.00, AMC436291/\$155.00, AMC436292/\$155.00, AMC436293/\$155.00, AMC436294/\$155.00, AMC436295/\$155.00, AMC436296/\$155.00, AMC436297/\$155.00, AMC436298/\$155.00, AMC436299/\$155.00, AMC436300/\$155.00, AMC436301/\$155.00, AMC436302/\$155.00, AMC436303/\$155.00, AMC436304/\$155.00, AMC436305/\$155.00, AMC436306/\$155.00, AMC436307/\$155.00, AMC436308/\$155.00, AMC436309/\$155.00, AMC436310/\$155.00, AMC436311/\$155.00, AMC436312/\$155.00, AMC436313/\$155.00, AMC436314/\$155.00, AMC436315/\$155.00, AMC436316/\$155.00, AMC436317/\$155.00, AMC436318/\$155.00, AMC436319/\$155.00, AMC436320/\$155.00, AMC436321/\$155.00, AMC436322/\$155.00, AMC436323/\$155.00, AMC436324/\$155.00, AMC436325/\$155.00, AMC436326/\$155.00, AMC436327/\$155.00, AMC436328/\$155.00, AMC436329/\$155.00, AMC436330/\$155.00, AMC436331/\$155.00, AMC436332/\$155.00, AMC436333/\$155.00, AMC436334/\$155.00, AMC436335/\$155.00, AMC436336/\$155.00, AMC436337/\$155.00, AMC436338/\$155.00, AMC436339/\$155.00, AMC436340/\$155.00, |AMC436341/\$155.00, AMC436342/\$155.00, AMC436343/\$155.00, AMC436344/\$155.00, AMC436345/\$155.00, AMC436346/\$155.00, AMC436347/\$155.00, AMC436348/\$155.00, AMC436349/\$155.00, AMC436350/\$155.00, AMC436351/\$155.00, AMC436352/\$155.00, AMC436353/\$155.00, AMC436354/\$155.00,

AMC436355/\$155.00, AMC436356/\$155.00, AMC436357/\$155.00, AMC436358/\$155.00,			
AMC436359/\$155.00, AMC436360/\$155.00,			
AMC436361/\$155.00, AMC436362/\$155.00,			
AMC436363/\$155.00, AMC436364/\$155.00,			
AMC436365/\$155.00, AMC436366/\$155.00,			
AMC436367/\$155.00, AMC436368/\$155.00,			
AMC436369/\$155.00, AMC436370/\$155.00,			
AMC436371/\$155.00, AMC436372/\$155.00,			
AMC436373/\$155.00, AMC436374/\$155.00,			
AMC436375/\$155.00, AMC436376/\$155.00, AMC436376/\$155.00,			
AMC436377/\$155.00, AMC436378/\$155.00, AMC436378/\$155.00,			:
AMC436379/\$155.00, AMC436380/\$155.00,			
AMC436381/\$155.00, AMC436382/\$155.00,			
AMC436383/\$155.00, AMC436384/\$155.00,			
AMC436385/\$155.00, AMC436386/\$155.00,			
AMC436387/\$155.00, AMC436388/\$155.00,			
AMC436389/\$155.00, AMC436390/\$155.00,			
AMC436391/\$155.00, AMC436392/\$155.00,			
AMC436393/\$155.00, AMC436394/\$155.00,			
AMC436395/\$155.00, AMC436396/\$155.00,			
AMC436397/\$155.00, AMC436398/\$155.00,			
AMC436399/\$155.00, AMC436400/\$155.00,			
AMC436401/\$155.00, AMC436402/\$155.00,			
AMC436403/\$155.00, AMC436404/\$155.00,			
AMC436405/\$155.00, AMC436406/\$155.00,			
AMC436407/\$155.00, AMC436408/\$155.00,			
AMC436409/\$155.00, AMC436410/\$155.00,			
AMC436411/\$155.00, AMC436412/\$155.00,			
AMC436413/\$155.00, AMC436414/\$155.00,	•		
AMC436415/\$155.00, AMC436416/\$155.00,			
AMC436417/\$155.00, AMC436418/\$155.00,			
AMC436419/\$155.00, AMC436420/\$155.00,			
AMC436421/\$155.00, AMC436422/\$155.00,			
AMC436423/\$155.00, AMC436424/\$155.00,			
AMC436425/\$155.00, AMC436426/\$155.00,	•		
AMC436427/\$155.00, AMC436428/\$155.00,			
AMC436429/\$155.00, AMC436430/\$155.00,			
AMC436431/\$155.00, AMC436432/\$155.00,			
AMC436433/\$155.00, AMC436434/\$155.00,			•
AMC436435/\$155.00, AMC436436/\$155.00,			
AMC436437/\$155.00, AMC436438/\$155.00,	)		
AMC436439/\$155.00, AMC436440/\$155.00,			
AMC436441/\$155.00, AMC436442/\$155.00,			
AMC436443/\$155.00, AMC436444/\$155.00,			•
AMC436445/\$155.00, AMC436446/\$155.00, AMC436446/\$155.00,			
AMC436447/\$155.00, AMC436448/\$155.00, AMC436448/\$155.00,			
AMC436449/\$155.00, AMC436450/\$155.00, AMC436449/\$155.00, AMC436450/\$155.00			
	TOTA	L: \$101	.760.00

	PAYMENT INFORMATION							
1	AMOUNT:	101760.00	POSTMARKED:	N/A				
	TYPE:	CHECK	RECEIVED: 0	1/15/2016				
	CHECK NO:	0080001221						
		KENNECOTT EXPLORATION COMPANY 4700 S DAYBREAK PARKWAY SOUTH JORDAN UT 84095 US						
		500111 JOKDAN 01 84093 05						

# REMARKS

This receipt was generated by the automated BLM Collections and Billing System and is a paper representation of a portion of the official electronic record contained therein.

# **NOTICE!!**

### These documents have been scanned!

### Do not place un-scanned documents beneath this notice!

### Do not remove this notice from this file!

GPO Jacket No. 560-102 Print Order 61540 Rise Business Services, LLC Job=AZ15 5/6/2019

Box Number= AZ15020

### 

Claim Begin-End: AMC435971-AMC436450

2 Correspondence



AZ15020-6 AMC435945-AMC436659





### United States Department of the Interior

BUREAU OF LAND MANAGEMENT Arizona State Office One North Central Avenue, Suite 800 Phoenix, Arizona 85004-4427 www.blm.gov/az/ NOV 0 8 2019 UNDER OF PUBLIC LODIE U.S. GRAZINITATI OF PUBLIC LODIE RUSAU OF AN ANTIONAL OF PUBLIC LODIE RUSAU OF AN ANTIONAL OF AN ANTIONAL RUSAU OF AN ANTIONAL OF AN ANTIONAL OF AN ANTIONAL STORAGE OF AN ANTIONAL OF AN ANTIONAL OF AN ANTIONAL STORAGE OF AN ANTIONAL OF AN ANTIONAL OF AN ANTIONAL STORAGE OF AN ANTIONAL OF AN ANTIONAL OF AN ANTIONAL STORAGE OF AN ANTIONAL OF AN ANTIONAL OF AN ANTIONAL STORAGE OF AN ANTIONAL OF AN ANTIONAL OF AN ANTIONAL ANTIONAL ANTIONAL OF AN ANTIONAL OF AN ANTIONAL OF AN ANTIONAL ANTIONAL OF AN ANTIONAL OF AN ANTIONAL OF AN ANTIONAL ANTIONAL OF AN ANTIONAL OF AN ANTIONAL OF AN ANTIONAL ANTIONAL OF AN ANTIONAL OF AN ANTIONAL OF AN ANTIONAL ANTIONAL OF AN ANTIONAL OF AN ANTIONAL OF AN ANTIONAL ANTIONAL OF AN ANTIONAL OF AN ANTIONAL OF AN ANTIONAL ANTIONAL OF AN ANTIONAL OF AN ANTIONAL OF AN ANTIONAL ANTIONAL OF AN ANTIONAL OF AN ANTIONAL OF AN ANTIONAL ANTIONAL OF AN ANTIONAL OF AN ANTIONAL OF AN ANTIONAL ANTIONAL ANTIONAL OF AN ANTIONAL OF AN ANTIONAL ANTIONAL OF AN ANTIONAL OF AN ANTIONAL OF AN ANTIONAL ANTIONAL ANTIONAL OF AN ANTIONAL OF AN ANTIONAL ANTIONAL ANTIONAL ANTIONAL OF ANTIONAL OF ANTIONAL OF ANTIONAL ANT

In Reply Refer To: 3800 (9200) PB AMC435971; AMC441247; AMC441724; AMC447212; AMC447515; AMC451800;

#### CERTIFIED MAIL - RETURN RECEIPT REQUESTED No. 9214 8901 9403 8398 8657 88

#### DECISION

KENNECOTT EXPLORATION COMPANY-	:	This decision affects those claims
LAND DEPT	:	shown on the attached list(s).
2640 W 1700 S	:	
SALT LAKE CITY, UT 84104-4269	:	

#### SEE ATTACHMENT(S) FOR CLAIM NAMES AND AMC NUMBERS

#### MINING CLAIMS DECLARED FORFEITED

The mining claims listed above have been declared forfeited as of September 1, 2019, for failure to timely file the required maintenance fee payment or small miner's maintenance fee waiver (waiver).

Claimants are required to pay an annual non-refundable maintenance fee of \$165 per 20 acres or portion thereof, or submit a waiver, on or before September 1 of each year. These requirements were established by 30 U.S.C. 28f-l, as amended, and 43 CFR 3834 and 3835.

Our records do not show receipt of a maintenance fee payment or small miner waiver filed on or before the due date. Therefore, the claims listed above are forfeited.

#### **Reclamation Requirements**

This decision does not relieve you of the liability for reclamation of all areas disturbed by your activities on lands covered by the subject mining claim(s) and/or site(s). After you complete the reclamation, you must notify the authorized officer of the appropriate surface managing agency so that the authorized officer may conduct a final site inspection and determine whether you may be released from liability. If you fail to reclaim the land to the satisfaction of the authorized officer, the surface management agency may cite you for noncompliance under its surface management regulations. For land administered by the Bureau of Land Management (BLM), if

you fail to reclaim the land to the satisfaction of the authorized officer as required in 43 CFR Subpart 3809, the BLM will issue an order of noncompliance under 43CFR 3809.601(a). If you fail to comply with the non-compliance order, BLM may take further action under 43 CFR 3809.604. Failure to conduct reclamation is a prohibited act that may subject you to criminal penalties. See 43 CFR 3809.605(h) and 43 CFR 3809.700.

#### **Appeal Procedures**

This decision may be appealed to the Interior Board of Land Appeals, Office of the Secretary, in accordance with the regulations contained in 43 CFR, Part 4, and the enclosed Form 1842-1. If an appeal is taken, your notice of appeal must be filed in this office (at the above address) within 30 days from receipt of this decision. The appellant has the burden of showing that the decision appealed from is in error.

If you wish to file a petition pursuant to regulation 43 CFR 4.21 (58 FR 4939, January 19, 1993) for a stay of the effectiveness of this decision during the time that your appeal is being reviewed by the Board, the petition for a stay must accompany your notice of appeal. A petition for a stay is required to show sufficient justification based on the standards listed below. Copies of the notice of appeal and petition for a stay **must** also be submitted to each party named in this decision and to the Interior Board of Land Appeals and to the appropriate Office of the Solicitor (see 43 CFR 4.413) at the same time the original documents are filed with this office. If you request a stay, you have the burden of proof to demonstrate that a stay should be granted.

#### Standards for Obtaining a Stay

Except as otherwise provided by law or other pertinent regulation, a petition for a stay of a decision pending appeal shall show sufficient justification based on the following standards:

- (1) The relative harm to the parties if the stay is granted or denied,
- (1) The likelihood of the appellant's success on the merits,
- (2) The likelihood of immediate and irreparable harm if the stay is not granted, and
- (3) Whether the public interest favors granting the stay.

Please include your AMC serial number(s) on all correspondence. If additional information is required, please call Pauline Brown at 602-417-9360.

Elena Finh

Elena Fink Deputy State Director Lands, Minerals and Energy Division

Enclosure(s)

115

2

. .

US Department of the Interior Bureau of Land Management 1 N Central Ave Ste 800 Phoenix, AZ 85004

1

1



9214 8901 9403 8398 8657 88

KENNECOTT EXPLORATION COMPANY - LAND DEPARTMENT 2640 W 1700 S SALT LAKE CTY UT 84104-4269



Date Produced: 11/25/2019

ConnectSuite Inc.:

The following is the delivery information for Certified Mail<sup>™</sup>/RRE item number 9214 8901 9403 8398 8657 88. Our records indicate that this item was delivered on 11/18/2019 at 01:58 p.m. in SALT LAKE CITY, UT 84104. The scanned image of the recipient information is provided below.

Signature of Recipient :

ange V

Address of Recipient :

Thank you for selecting the Postal Service for your mailing needs. If you require additional assistance, please contact your local post office or Postal Service representative.

Sincerely, United States Postal Service

The customer reference number shown below is not validated or endorsed by the United States Postal Service. It is solely for customer use.

## LIST OF CLAIMS FOR 2020 CLOSURE

KENNECOTT EXPLORATION COMPANY- LAND DEPT 2640 W 1700 S SALT LAKE CITY UTAH 84104-4269

CLAIM NUMBER	LEAD FILE NUMBER	CLAIM NAME	CLAIM NUMBER	LEAD FILE NUMBER	CLAIM NAME
AMC436156	AMC435971	GA186	AMC436202	AMC435971	GA232
AMC436158	AMC435971	GA188	AMC436203	AMC435971	GA233
AMC436160	AMC435971	GA190	AMC436204	AMC435971	GA234
AMC436161	AMC435971	GA191	AMC436232	AMC435971	GA262
AMC436162	AMC435971	GA192	AMC436233	AMC435971	GA263
AMC436163	AMC435971	GA193	AMC436234	AMC435971	GA264
AMC436164	AMC435971	GA194	AMC436235	AMC435971	GA265
AMC436165	AMC435971	GA195	AMC436236	AMC435971	GA266
AMC436166	AMC435971	GA196	AMC436237	AMC435971	GA267
AMC436168	AMC435971	GA198	AMC436238	AMC435971	GA268
AMC436169	AMC435971	GA199	AMC436239	AMC435971	GA269
AMC436170	AMC435971	GA200	AMC436240	AMC435971	GA270
AMC436171	AMC435971	GA201	AMC436241	AMC435971	GA271
AMC436172	AMC435971	GA202	AMC436242	AMC435971	GA272
AMC436173	AMC435971	GA203	AMC436243	AMC435971	GA273
AMC436174	AMC435971	GA204	AMC436244	AMC435971	GA274
AMC436175	AMC435971	GA205	AMC436245	AMC435971	GA275
AMC436176	AMC435971	GA206	AMC436246	AMC435971	GA276
AMC436177	AMC435971	GA207	AMC436247	AMC435971	GA277
AMC436178	AMC435971	GA208	AMC436248	AMC435971	GA278
AMC436179	AMC435971	GA209	AMC436249	AMC435971	GA279
AMC436180	AMC435971	GA210	AMC436250	AMC435971	GA280
AMC436181	AMC435971	GA211	AMC436251	AMC435971	GA281
AMC436182	AMC435971	GA212	AMC436252	AMC435971	GA282
AMC436183	AMC435971	GA213	AMC436253	AMC435971	GA283
AMC436184	AMC435971	GA214	AMC436254	AMC435971	GA284
AMC436185	AMC435971	GA215	AMC436255	AMC435971	GA285
AMC436186	AMC435971	GA216	AMC436256	AMC435971	GA286
AMC436187	AMC435971	GA217	AMC436257	AMC435971	GA287
AMC436188	AMC435971	GA218	AMC436258	AMC435971	GA288
AMC436189	AMC435971	GA219	AMC436259	AMC435971	GA289
AMC436190	AMC435971	GA220	AMC436260	AMC435971	GA290
AMC436191	AMC435971	GA221	AMC436261	AMC435971	GA291
AMC436192	AMC435971	GA222	AMC436262	AMC435971	GA292
AMC436193	AMC435971	GA223	AMC436263	AMC435971	GA293
AMC436194	AMC435971	GA224	AMC436264	AMC435971	GA294
AMC436195	AMC435971	GA225	AMC436265	AMC435971	GA295
AMC436196	AMC435971	GA226	AMC436266	AMC435971	GA296
AMC436197	AMC435971	GA227	AMC436267	AMC435971	GA297
AMC436198	AMC435971	GA228	AMC436268	AMC435971	GA298
AMC436199	AMC435971	GA229	AMC436269	AMC435971	GA299
AMC436200	AMC435971	GA230	AMC436270	AMC435971	GA300
AMC436201	AMC435971	GA231	AMC436271	AMC435971	GA301

#### LIST OF CLAIMS FOR 2020 CLOSURE

10

-2

2

KENNECOTT EXPLORATION COMPANY- LAND DEPT 2640 W 1700 S SALT LAKE CITY UTAH 84104-4269

CLAIM NUMBER	LEAD FILE NUMBER	CLAIM NAME	CLAIM NUMBER	LEAD FILE NUMBER	CLAIM NAME
AMC436272	AMC435971	GA302	AMC441313	AMC441247	MF067
AMC436273	AMC435971	GA303	AMC441314	AMC441247	MF068
AMC436274	AMC435971	GA304	AMC441315	AMC441247	MF069
AMC436275	AMC435971	GA305	AMC441316	AMC441247	MF070
AMC436276	AMC435971	GA306	AMC441317	AMC441247	MF071
AMC436277	AMC435971	GA307	AMC441318	AMC441247	MF072
AMC436427	AMC435971	GA517	AMC441319	AMC441247	MF073
AMC436428	AMC435971	GA518	AMC441320	AMC441247	MF074
AMC436429	AMC435971	GA519	AMC441321	AMC441247	MF075
AMC436430	AMC435971	GA520	AMC441322	AMC441247	MF076
AMC436431	AMC435971	GA521	AMC441323	AMC441247	MF077
AMC436432	AMC435971	GA523	AMC441324	AMC441247	MF078
AMC436433	AMC435971	GA524	AMC441325	AMC441247	MF079
AMC436434	AMC435971	GA525	AMC441326	AMC441247	MF080
AMC436435	AMC435971	GA526	AMC441327	AMC441247	MF081
AMC436436	AMC435971	GA527	AMC441328	AMC441247	MF082
AMC436437	AMC435971	GA528	AMC441329	AMC441247	MF083
AMC436438	AMC435971	GA529	AMC441330	AMC441247	MF084
AMC436439	AMC435971	GA530	AMC441331	AMC441247	MF085
AMC436440	AMC435971	GA531	AMC441332	AMC441247	MF086
AMC436441	AMC435971	GA532	AMC441333	AMC441247	MF087
AMC436442	AMC435971	GA533	AMC441334	AMC441247	MF088
AMC436443	AMC435971	GA534	AMC441335	AMC441247	MF089
AMC436444	AMC435971	GA535	AMC441336	AMC441247	MF090
AMC436445	AMC435971	GA536	AMC441337	AMC441247	MF091
AMC436446	AMC435971	GA537	AMC441338	AMC441247	MF092
AMC436447	AMC435971	GA538	AMC441339	AMC441247	MF093
AMC436448	AMC435971	GA539	AMC441340	AMC441247	MF094
AMC436449	AMC435971	GA540	AMC441341	AMC441247	MF095
AMC436450	AMC435971	GA541	AMC441342	AMC441247	MF096
AMC441298	AMC441247	MF052	AMC441343	AMC441247	MF097
AMC441299	AMC441247	MF053	AMC441344	AMC441247	MF098
AMC441300	AMC441247	MF054	AMC441345	AMC441247	MF099
AMC441301	AMC441247	MF055	AMC441346	AMC441247	MF100
AMC441302	AMC441247	MF056	AMC441347	AMC441247	MF101
AMC441303	AMC441247	MF057	AMC441348	AMC441247	MF102
AMC441304	AMC441247	MF058	AMC441349	AMC441247	MF103
AMC441305	AMC441247	MF059	AMC441350	AMC441247	MF104
AMC441306	AMC441247	MF060	AMC441351	AMC441247	MF105
AMC441307	AMC441247	MF061	AMC441352	AMC441247	MF106
AMC441308	AMC441247	MF062	AMC441353	AMC441247	MF107
AMC441309	AMC441247	MF063	AMC441354	AMC441247	MF108
AMC441310	AMC441247	MF064	AMC441355	AMC441247	MF109
AMC441311	AMC441247	MF065	AMC441356	AMC441247	MF110
AMC441312	AMC441247	MF066	AMC441357	AMC441247	MF111

KENNECOTT EXPLORATION COMPANY- LAND DEPT 2640 W 1700 S SALT LAKE CITY UTAH 84104-4269

CLAIM NUMBER	LEAD FILE NUMBER	CLAIM NAME
AMC441358	AMC441247	MF112
AMC441359	AMC441247	MF113
AMC441360	AMC441247	MF114
AMC441361	AMC441247	MF115
AMC441362	AMC441247	MF116
AMC441363	AMC441247	MF117
AMC441364	AMC441247	MF118
AMC441365	AMC441247	MF119
AMC441366	AMC441247	MF120
AMC441367	AMC441247	MF121
AMC441368	AMC441247	MF122
AMC441369	AMC441247	MF123
AMC441370	AMC441247	MF124
AMC441371	AMC441247	MF125
AMC441372	AMC441247	MF126
AMC441373	AMC441247	MF127
AMC441374	AMC441247	MF128
AMC441375	AMC441247	MF129
AMC441376	AMC441247	MF130
AMC441377	AMC441247	MF131
AMC441378	AMC441247	MF132
AMC441379	AMC441247	MF133
AMC441380	AMC441247	MF134
AMC441381	AMC441247	MF135
AMC441382	AMC441247	MF136
AMC441383	AMC441247	MF137
AMC441384	AMC441247	MF138
AMC441385	AMC441247	MF139
AMC441386	AMC441247	MF140
AMC441387	AMC441247	MF141
AMC441388	AMC441247	MF142
AMC441389	AMC441247	MF143
AMC441390	AMC441247	MF144
AMC441391	AMC441247	MF145
AMC441392	AMC441247	MF146
AMC441393	AMC441247	MF147
AMC441394	AMC441247	MF148
AMC441395	AMC441247	MF149
AMC441396	AMC441247	MF150
AMC441397	AMC441247	MF151
AMC441398	AMC441247	MF152
AMC441399	AMC441247	MF153
AMC441400	AMC441247	MF154
AMC441410	AMC441247	MF164
AMC441411	AMC441247	MF165
AMC441412	AMC441247	MF166

12

.

CLAIM NUMBER	LEAD FILE NUMBER	CLAIM NAME
AMC441413	AMC441247	MF167
AMC441414	AMC441247	MF168
AMC441415	AMC441247	MF169
AMC441416	AMC441247	MF170
AMC441417	AMC441247	MF171
AMC441418	AMC441247	MF172
AMC441419	AMC441247	MF173
AMC441420	AMC441247	MF174
AMC441421	AMC441247	MF175
AMC441422	AMC441247	MF176
AMC441423	AMC441247	MF177
AMC441424	AMC441247	MF178
AMC441425	AMC441247	MF179
AMC441426	AMC441247	MF180
AMC441427	AMC441247	MF181
AMC441428	AMC441247	MF182
AMC441429	AMC441247	MF183
AMC441430	AMC441247	MF184
AMC441431	AMC441247	MF185
AMC441432	AMC441247	MF186
AMC441433	AMC441247	MF187
AMC441434	AMC441247	MF188
AMC441435	AMC441247	MF189
AMC441436	AMC441247	MF190
AMC441437	AMC441247	MF191
AMC441438	AMC441247	MF192
AMC441439	AMC441247	MF193
AMC441440	AMC441247	MF194
AMC441445	AMC441247	MF199
AMC441446	AMC441247	MF200
AMC441447	AMC441247	MF201
AMC441448	AMC441247	MF202
AMC441449	AMC441247	MF203
AMC441450	AMC441247	MF204
AMC441451	AMC441247	MF205
AMC441452	AMC441247	MF206
AMC441453	AMC441247	MF207
AMC441454	AMC441247	MF208
AMC441455	AMC441247	MF209
AMC441456	AMC441247	MF210
AMC441457	AMC441247	MF211
AMC441458	AMC441247	MF212
AMC441459	AMC441247	MF213
AMC441460	AMC441247	MF214
AMC441461	AMC441247	MF215
AMC441462	AMC441247	MF216

KENNECOTT EXPLORATION COMPANY- LAND DEPT 2640 W 1700 S SALT LAKE CITY UTAH 84104-4269

CLAIM NUMBER	LEAD FILE NUMBER	CLAIM NAME
AMC441463	AMC441247	MF217
AMC441464	AMC441247	MF218
AMC441465	AMC441247	MF219
AMC441466	AMC441247	MF220
AMC441467	AMC441247	MF221
AMC441468	AMC441247	MF222
AMC441469	AMC441247	MF223
AMC441470	AMC441247	MF224
AMC441471	AMC441247	MF225
AMC441472	AMC441247	MF226
AMC441473	AMC441247	MF227
AMC441474	AMC441247	MF228
AMC441475	AMC441247	MF229
AMC441480	AMC441247	MF234
AMC441481	AMC441247	MF235
AMC441482	AMC441247	MF236
AMC441483	AMC441247	MF237
AMC441484	AMC441247	MF238
AMC441485	AMC441247	MF239
AMC441486	AMC441247	MF240
AMC441487	AMC441247	MF241
AMC441488	AMC441247	MF242
AMC441489	AMC441247	MF243
AMC441490	AMC441247	MF244
AMC441491	AMC441247	MF245
AMC441492	AMC441247	MF246
AMC441493	AMC441247	MF247
AMC441494	AMC441247	MF248
AMC441495	AMC441247	MF249
AMC441496	AMC441247	MF250
AMC441497	AMC441247	MF251
AMC441498	AMC441247	MF252
AMC441499	AMC441247	MF253
AMC441500	AMC441247	MF254
AMC441501	AMC441247	MF255
AMC441502	AMC441247	MF256
AMC441503	AMC441247	MF257
AMC441504	AMC441247	MF258
AMC441505	AMC441247	MF259
AMC441506	AMC441247	MF260
AMC441507	AMC441247	MF261
AMC441508	AMC441247	MF262
AMC441509	AMC441247	MF263
AMC441510	AMC441247	MF264
AMC441511	AMC441247	MF265
AMC441516	AMC441247	MF270

CLAIM NUMBER	LEAD FILE NUMBER	CLAIM NAME
AMC441517	AMC441247	MF271
AMC441518	AMC441247	MF272
AMC441519	AMC441247	MF273
AMC441520	AMC441247	MF274
AMC441521	AMC441247	MF275
AMC441522	AMC441247	MF276
AMC441523	AMC441247	MF277
AMC441524	AMC441247	MF278
AMC441525	AMC441247	MF279
AMC441526	AMC441247	MF280
AMC441527	AMC441247	MF281
AMC441528	AMC441247	MF282
AMC441529	AMC441247	MF283
AMC441530	AMC441247	MF284
AMC441531	AMC441247	MF285
AMC441532	AMC441247	MF286
AMC441533	AMC441247	MF287
AMC441534	AMC441247	MF288
AMC441535	AMC441247	MF289
AMC441536	AMC441247	MF290
AMC441537	AMC441247	MF291
AMC441538	AMC441247	MF292
AMC441539	AMC441247	MF293
AMC441540	AMC441247	MF294
AMC441551	AMC441247	MF305
AMC441552	AMC441247	MF306
AMC441553	AMC441247	MF307
AMC441554	AMC441247	MF308
AMC441555	AMC441247	MF309
AMC441556	AMC441247	MF310
AMC441557	AMC441247	MF311
AMC441558	AMC441247	MF312
AMC441559	AMC441247	MF313
AMC441560	AMC441247	MF314
AMC441561	AMC441247	MF315
AMC441562	AMC441247	MF316
AMC441563	AMC441247	MF317
AMC441564	AMC441247	MF318
AMC441565	AMC441247	MF319
AMC441566	AMC441247	MF320
AMC441567	AMC441247	MF321
AMC441568	AMC441247	MF322
AMC441569	AMC441247	MF323
AMC441570	AMC441247	MF324
AMC441571	AMC441247	MF325
AMC441572	AMC441247	MF326

ъ.

4

KENNECOTT EXPLORATION COMPANY- LAND DEPT 2640 W 1700 S SALT LAKE CITY UTAH 84104-4269

CLAIM NUMBER	LEAD FILE NUMBER	CLAIM NAME
AMC441573	AMC441247	MF327
AMC441574	AMC441247	MF328
AMC441575	AMC441247	MF329
AMC441586	AMC441247	MF340
AMC441587	AMC441247	MF341
AMC441588	AMC441247	MF342
AMC441589	AMC441247	MF343
AMC441590	AMC441247	MF344
AMC441591	AMC441247	MF345
AMC441592	AMC441247	MF346
AMC441593	AMC441247	MF347
AMC441594	AMC441247	MF348
AMC441595	AMC441247	MF349
AMC441596	AMC441247	MF350
AMC441597	AMC441247	MF351
AMC441598	AMC441247	MF352
AMC441599	AMC441247	MF353
AMC441600	AMC441247	MF354
AMC441601	AMC441247	MF355
AMC441602	AMC441247	MF356
AMC441603	AMC441247	MF357
AMC441604	AMC441247	MF358
AMC441605	AMC441247	MF359
AMC441606	AMC441247	MF360
AMC441607	AMC441247	MF361
AMC441608	AMC441247	MF362
AMC441609	AMC441247	MF363
AMC441610	AMC441247	MF364
AMC441741	AMC441724	MV 18
AMC441742	AMC441724	MV 19
AMC441743	AMC441724	MV 20
AMC441744	AMC441724	MV 21
AMC441761	AMC441724	MV 38
AMC441762	AMC441724	MV 39
AMC441763	AMC441724	MV 40
AMC441764	AMC441724	MV 41
AMC441790	AMC441724	MV 67
AMC441791	AMC441724	MV 68
AMC441792	AMC441724	MV 69
AMC441793	AMC441724	MV 70
AMC441794	AMC441724	MV 71
AMC441795	AMC441724	MV 72
AMC441796	AMC441724	MV 73
AMC441797	AMC441724	MV 74
AMC441798	AMC441724	MV 75
AMC441799	AMC441724	MV 76

.,

\*

CLAIM NUMBER	LEAD FILE NUMBER	CLAIM NAME
AMC441800	AMC441724	MV 77
AMC441801	AMC441724	MV 78
AMC441802	AMC441724	MV 79
AMC441803	AMC441724	MV 80
AMC441804	AMC441724	MV 81
AMC441805	AMC441724	MV 82
AMC441806	AMC441724	MV 83
AMC441807	AMC441724	MV 84
AMC441808	AMC441724	MV 85
AMC441825	AMC441724	MV 102
AMC441826	AMC441724	MV 103
AMC441827	AMC441724	MV 104
AMC441828	AMC441724	MV 105
AMC441829	AMC441724	MV 106
AMC441830	AMC441724	MV 107
AMC441831	AMC441724	MV 108
AMC441832	AMC441724	MV 109
AMC441833	AMC441724	MV 110
AMC441834	AMC441724	MV 111
AMC441835	AMC441724	MV 112
AMC441836	AMC441724	MV 113
AMC441837	AMC441724	MV 114
AMC441838	AMC441724	MV 115
AMC441839	AMC441724	MV 116
AMC441840	AMC441724	MV 117
AMC441841	AMC441724	MV 118
AMC441842	AMC441724	MV 119
AMC441843	AMC441724	MV 120
AMC441872	AMC441724	MV 149
AMC441873	AMC441724	MV 150
AMC441874	AMC441724	MV 151
AMC441875	AMC441724	MV 152
AMC441876	AMC441724	MV 153
AMC441877	AMC441724	MV 154
AMC441878	AMC441724	MV 155
AMC441879	AMC441724	MV 156
AMC441880	AMC441724	MV 157
AMC441881	AMC441724	MV 158
AMC441882	AMC441724	MV 159
AMC441883	AMC441724	MV 160
AMC441884	AMC441724	MV 161
AMC441885	AMC441724	MV 162
AMC441886	AMC441724	MV 163
AMC441887	AMC441724	MV 164
AMC441888	AMC441724	MV 165
AMC441889	AMC441724	MV 166

KENNECOTT EXPLORATION COMPANY- LAND DEPT 2640 W 1700 S SALT LAKE CITY UTAH 84104-4269

CLAIM NUMBER	LEAD FILE NUMBER	CLAIM NAME
AMC441919	AMC441724	MV 196
AMC441920	AMC441724	MV 197
AMC441921	AMC441724	MV 198
AMC441922	AMC441724	MV 199
AMC441923	AMC441724	MV 200
AMC441924	AMC441724	MV 201
AMC441925	AMC441724	MV 202
AMC441926	AMC441724	MV 203
AMC441927	AMC441724	MV 204
AMC441928	AMC441724	MV 205
AMC441929	AMC441724	MV 206
AMC441930	AMC441724	MV 207
AMC441931	AMC441724	MV 208
AMC441932	AMC441724	MV 209
AMC441933	AMC441724	MV 210
AMC441934	AMC441724	MV 211
AMC441935	AMC441724	MV 212
AMC441936	AMC441724	MV 213
AMC441966	AMC441724	MV 243
AMC441967	AMC441724	MV 244
AMC441968	AMC441724	MV 245
AMC441969	AMC441724	MV 246
AMC441970	AMC441724	MV 247
AMC441971	AMC441724	MV 248
AMC441972	AMC441724	MV 249
AMC441973	AMC441724	MV 250
AMC441974	AMC441724	MV 251
AMC441975	AMC441724	MV 252
AMC441976	AMC441724	MV 253
AMC441977	AMC441724	MV 254
AMC441978	AMC441724	MV 255
AMC441979	AMC441724	MV 256
AMC442005	AMC441724	MV 282
AMC442006	AMC441724	MV 283
AMC442007	AMC441724	MV 284
AMC442008	AMC441724	MV 285
AMC442009	AMC441724	MV 286
AMC442010	AMC441724	MV 287
AMC442011	AMC441724	MV 288
AMC442012	AMC441724	MV 289
AMC442013	AMC441724	MV 290
AMC442014	AMC441724	MV 291
AMC442015	AMC441724	MV 292
AMC442016	AMC441724	MV 293
AMC442017	AMC441724	MV 294

CLAIM NUMBER	LEAD FILE NUMBER	CLAIM NAME
AMC442019	AMC441724	MV 296
AMC442020	AMC441724	MV 297
AMC442021	AMC441724	MV 298
AMC442022	AMC441724	MV 299
AMC447223	AMC447212	MV462
AMC447224	AMC447212	MV463
AMC447225	AMC447212	MV464
AMC447226	AMC447212	MV465
AMC447227	AMC447212	MV466
AMC447228	AMC447212	MV467
AMC447229	AMC447212	MV468
AMC447230	AMC447212	MV469
AMC447292	AMC447212	MV536
AMC447293	AMC447212	MV537
AMC447294	AMC447212	MV539
AMC447330	AMC447212	MV581
AMC447331	AMC447212	MV582
AMC447332	AMC447212	MV583
AMC447538	AMC447515	CN026
AMC447539	AMC447515	CN027
AMC447540	AMC447515	CN028
AMC447541	AMC447515	CN029
AMC447542	AMC447515	CN030
AMC447543	AMC447515	CN031
AMC447544	AMC447515	CN032
AMC447545	AMC447515	CN033
AMC447546	AMC447515	CN034
AMC447547	AMC447515	CN035
AMC447548	AMC447515	CN036
AMC447549	AMC447515	CN037
AMC447550	AMC447515	CN038
AMC447551	AMC447515	CN039
AMC447552	AMC447515	CN040
AMC447553	AMC447515	CN041
AMC447554	AMC447515	CN042
AMC447593	AMC447515	CN089
AMC447594	AMC447515	CN090
AMC447595	AMC447515	CN091
AMC447596	AMC447515	CN092
AMC447597	AMC447515	CN093
AMC447598	AMC447515	CN094
AMC447599	AMC447515	CN095
AMC447600	AMC447515	CN096
AMC447601	AMC447515	CN097
AMC447602	AMC447515	CN098
AMC447603	AMC447515	CN099

...

6

KENNECOTT EXPLORATION COMPANY- LAND DEPT 2640 W 1700 S SALT LAKE CITY UTAH 84104-4269

CLAIM NUMBER	LEAD FILE NUMBER	CLAIM NAME
AMC447604	AMC447515	CN100
AMC447605	AMC447515	CN101
AMC447606	AMC447515	CN102
AMC447607	AMC447515	CN103
AMC447608	AMC447515	CN104
AMC447609	AMC447515	CN105
AMC447610	AMC447515	CN106
AMC447611	AMC447515	CN107
AMC447612	AMC447515	CN108
AMC447613	AMC447515	CN109
AMC447614	AMC447515	CN110
AMC447675	AMC447515	CN175
AMC447676	AMC447515	CN176
AMC447677	AMC447515	CN177
AMC447678	AMC447515	CN178
AMC447679	AMC447515	CN179
AMC447680	AMC447515	CN180
AMC447681	AMC447515	CN181
AMC447682	AMC447515	CN182
AMC447724	AMC447515	CN225
AMC447725	AMC447515	CN227
AMC447726	AMC447515	CN230
AMC447727	AMC447515	CN231
AMC447732	AMC447515	CN236
AMC451800	AMC451800	BH 001
AMC451801	AMC451800	BH 002
AMC451802	AMC451800	BH 003
AMC451803	AMC451800	BH 004
AMC451804	AMC451800	BH 005
AMC451805	AMC451800	BH 006
AMC451806	AMC451800	BH 007
AMC451807	AMC451800	BH 008
AMC451808	AMC451800	BH 009
AMC451809	AMC451800	BH 010
AMC451810	AMC451800	BH 011
AMC451811	AMC451800	BH 012
AMC451812	AMC451800	BH 013
AMC451813	AMC451800	BH 014
AMC451814	AMC451800	BH 015
AMC451815	AMC451800	BH 016
AMC451816	AMC451800	BH 017
AMC451817	AMC451800	BH 018
AMC451818	AMC451800	BH 019
AMC451819	AMC451800	BH 020
AMC451820	AMC451800	BH 021
AMC451821	AMC451800	BH 022

\*\*

٠

CLAIM NUMBER	LEAD FILE NUMBER	CLAIM NAME
AMC451822	AMC451800	BH 023
AMC451823	AMC451800	BH 024
AMC451824	AMC451800	BH 025
AMC451825	AMC451800	BH 026
AMC451826	AMC451800	BH 027
AMC451827	AMC451800	BH 028
AMC451828	AMC451800	BH 029
AMC451829	AMC451800	BH 030
AMC451830	AMC451800	BH 031
AMC451831	AMC451800	BH 032
AMC451832	AMC451800	BH 033
AMC451833	AMC451800	BH 034
AMC451834	AMC451800	BH 035
AMC451835	AMC451800	BH 036
AMC451836	AMC451800	BH 037
AMC451837	AMC451800	BH 038
AMC451838	AMC451800	BH 039
AMC451839	AMC451800	BH 040
AMC451840	AMC451800	BH 041
AMC451841	AMC451800	BH 042
AMC451842	AMC451800	BH 043
AMC451843	AMC451800	BH 044
AMC451844	AMC451800	BH 045
AMC451845	AMC451800	BH 046
AMC451846	AMC451800	BH 047
AMC451847	AMC451800	BH 048
AMC451848	AMC451800	BH 049
AMC451849	AMC451800	BH 050
AMC451850	AMC451800	BH 051
AMC451851	AMC451800	BH 052
AMC451852	AMC451800	BH 053
AMC451853	AMC451800	BH 054
AMC451854	AMC451800	BH 055
AMC451855	AMC451800	BH 056
AMC451856	AMC451800	BH 057
AMC451857	AMC451800	BH 058
AMC451858	AMC451800	BH 059
AMC451859	AMC451800	BH 060
AMC451860	AMC451800	BH 061
AMC451861	AMC451800	BH 062
AMC451862	AMC451800	BH 063
AMC451863	AMC451800	BH 064
AMC451864	AMC451800	BH 065
AMC451865	AMC451800	BH 066
AMC451866	AMC451800	BH 067
AMC451867	AMC451800	BH 068

· · ·

8

KENNECOTT EXPLORATION COMPANY- LAND DEPT 2640 W 1700 S SALT LAKE CITY UTAH 84104-4269

CLAIM NUMBER	LEAD FILE NUMBER	CLAIM NAME
AMC451868	AMC451800	BH 069
AMC451869	AMC451800	BH 070
AMC451870	AMC451800	BH 071
AMC451871	AMC451800	BH 072
AMC451872	AMC451800	BH 073
AMC451873	AMC451800	BH 074

# NO DOCUMENTS FOUND

NO DOCUMENTS FOUND NO DOCUMENTS FOUND

# **NOTICE!!**

## These documents have been scanned!

## Do not place un-scanned documents beneath this notice!

#### Do not remove this notice from this file!

GPO Jacket No. 560-102 Print Order 61540 Rise Business Services, LLC Job=AZ15 5/6/2019

Box Number= AZ15020

#### 

#### Claim Begin-End: AMC435971-AMC436450

#### **3** Transfers

AZ15020-6 AMC435945-AMC436659

# NO DOCUMENTS FOUND

NO DOCUMENTS FOUND NO DOCUMENTS FOUND

# NOTICE!!

## These documents have been scanned!

# Do not place un-scanned documents beneath this notice!

#### Do not remove this notice from this file!

GPO Jacket No. 560-102 Print Order 61540 Rise Business Services, LLC Job=AZ15 5/6/2019

Box Number= AZ15020

#### 

Claim Begin-End: AMC435971-AMC436450

4 Annual Filings



AZ15020-6 AMC435945-AMC436659

# NO DOCUMENTS FOUND

NO DOCUMENTS FOUND NO DOCUMENTS FOUND

# **NOTICE!!**

#### These documents have been scanned!

#### Do not place un-scanned documents beneath this notice!

#### Do not remove this notice from this file!

GPO Jacket No. 560-102 Print Order 61540 Rise Business Services, LLC Job=AZ15 5/6/2019

Box Number= AZ15020

#### 

Claim Begin-End: AMC435971-AMC436450

5 Miscellaneous



AZ15020-6 AMC435945-AMC436659

Donna Fischer Mineral Rights Specialist Kennecott Exploration Company 224 North 2200 West Salt Lake City, Utah 84116 T: 801/204-3402 E: donna.fischer@riotinto.com

<u>Via UPS</u>

January 13, 2016

Bureau of Land Management Arizona State Office One North Central Avenue, Suite 800 Phoenix, AZ 85004-2203

GA 001 et al Lode Mining Claims

PHOEMIX, ARIZONA JAN ഗ υ Ņ

Gentlemen:

RE:

Enclosed please Kennecott Exploration Company's check number 80001221in the amount of \$101,760.00 as location and filing fees for the above referenced and enclosed 480 claim locations, calculated at \$212/new location and Maintenance fees x 480 claims.

Filing of 480 New Certificates of Location, Galuiro Project

For your convenience, I have enclosed a list of the claims being filed and, in particular, noting the breaks in sequence.

AS THESE ARE DATE SENSITIVE DOCUMENTS, PLEASE INSURE THESE ARE PROCESSED UPON RECEIPT, AND IF ANY OMISSIONS OR OTHER REQUIREMENTS ARE FOUND MISSING, PLEASE DO NOT RETURN THESE UNFILED, AND INSTEAD CONTACT ME IMMEDIATELY @ 801/204-3402 or 928/978-1372, OR ERIK BEST @ 801/363-5870.

Please return the original BLM date stamped and serialized documents to my attention at the above address. The originals are simultaneously being recorded with the Pinal and Graham County Recorders, and once the recording information is at hand, I will send you a list with their instrument numbers and the date of the recordation.

Thank you for your handling of these, and if you have any questions, please do not hesitate to call as shown above.

Sincerely,

KENNECOTT EXPLORATION COMPANY

Donna Fischer V Nineral Rights Specialist

Enclosures

Claim	Total Count	
GA001		1
GA002		2
GA003		3
GA004		4
GA005		5
GA006		6
GA007		7
GA008		8
GA009		9
GA010		10
GA011		11
GA012		12
GA013		13
GA014		14
GA015		15
GA016		16
GA017		17
GA018		18
GA019		19
GA020		20
GA021		21
GA022		22
GA023		23
GA024 GA025		24
GA025 GA026		25
GA020 GA027		26 27
GA027		28
GA020		28
GA030		30
GA031		31
GA032		32
GA033		33
GA034		34
GA035		35
GA036		36
GA037		37
GA038		38
GA039		39
GA040		40
GA041		41
GA042		42
GA043		43
GA044		44
GA045	540 E	45
GA046		46

MLM. AZ STATE OFFICE

# 2016 JAN 15 P 2: 39

# PHOENIX, NZ

AMC435971

GA047	47
GA048	48
GA049	49
GA050	50
GA051	51
GA052	52
GA053	53
GA054	54
GA055	55
GA056	56
GA057	57
GA058	58
GA059	59
GA060	60
en se el composition de 1975, se se c	
GA061	61
GA062	62
GA063	63
GA064	64
GA065	65
GA066	66
GA067	67
GA068	68
GA068 GA069	
	69
GA070	70
GA071	71
GA072	72
GA073	73
GA074	74
GA075	75
GA076	76
GA077	77
GA078	78
GA079	79
GA080	80
GA081	81
GA081	82
GA083	83
GA084	84
GA085	85
GA086	86
GA087	87
GA088	88
GA089	89
GA090	90
GA091	91
GA091	92
GA093	93

ı.

•

MAN NY SAFETE

GA094	94
GA095	95
GA096	96
GA097	97
GA098	98
GA099	99
GA100	100
GA101	101
GA102	102
GA103	103
GA104	104
GA105	105
GA106	106
GA107	107
GA108	108
GA109	109
GA110	110
GA111	111
GA112	112
GA113	113
GA114	114
GA115	115
GA116	116
GA117	117
GA118	118
GA119	119
GA120	120
GA121	121
GA122	122
GA123	123
GA124 GA125	124
GA125 GA126	125
GA120 GA127	126 127
GA127 GA128	127
GA120	128
GA125	129
GA131	131
GA132	132
GA133	132
GA134	134
GA135	135
GA136	136
GA137	137
GA138	138
GA139	139
GA140	140

PHOENIX. NZ

GA141		141
GA142		142
GA143		143
GA144		144
GA145		145
GA146		146
GA147	х	147
GA148		148
GA149		149
GA150		150
GA151		151
GA152		152
GA153		153
GA154		154
GA155		155
GA156		156
GA157		157
GA158		158
GA159		159
GA160		160
GA161		161
GA162		162
GA163		163
GA164		164
GA165		165
GA166		166
GA167		167
GA168		168
GA169		169
GA170		170
GA171		171
GA172		172
GA173		173
GA174		174
GA175		175
GA176		176
GA177		177
GA178		178
GA179		179
GA180		180
GA181		181
GA182		182
GA183		183
GA184		184
GA185		185
GA186		186
GA187		187

2016 JAN 15 P 2: 40 PHOENIX, AZ

GA188	188
GA189	189
GA190	190
GA191	191
GA192	192
GA193	193
GA194	194
GA195	195
GA196	196
GA197	197
GA198	198
GA199	199
GA200	200
GA201	201
GA202	202
GA203	203
GA204	204
GA205	205
GA206 GA207	206
GA207 GA208	207
GA208	208 209
GA209 GA210	209
GA210 GA211	210
GA212	211
GA213	212
GA214	214
GA215	215
GA216	216
GA217	217
GA218	218
GA219	219
GA220	220
GA221	221
GA222	222
GA223	223
GA224	224
GA225	225
GA226	226
GA227	227
GA228	228
GA229	229
GA230	230
GA231	231
GA232 GA233	232
GA233 GA234	233
GA234	234

2016 JAN 15 P 2: 40 PHIENIX. AZ

# LLM. AZ STATE DE FICE

GA235	235	
GA236	236	
GA237	237	
GA238	238	
GA239	239	
GA240	240	
GA241	241	
GA242	242	
GA243	243	
GA244	244	
GA245	245	
GA246	246	
GA247	247	
GA248	248	
GA249	249	
GA250	250	
GA251	251	
GA252	252	
GA253	253	
GA254	254	
GA255	255	
GA256	256	
GA257	257	
GA258	258	
GA259	259	
GA260 GA261	260 261	
GA261 GA262	261	
GA262	263	
GA265	263	
GA265	265	
GA266	265	
GA267	267	
GA268	268	
GA269	269	
GA270	270	
GA271	271	
GA272	272	
GA273	273	
GA274	274	
GA275	275	
GA276	276	
GA277	277	
GA278	278	
GA279	279	
GA280	280	
GA281	281	

2016 JAN 15 P 2: 40

GA282	282	
GA283	283	
GA284	284	
GA285	285	
GA286	286	
GA287	287	
GA288 GA289	288	
GA289 GA290	289 290	
GA290 GA291	290	
GA292	291	
GA293	293	
GA294	294	
GA295	295	
GA296	296	
GA297	297	
GA298	298	
GA299	299	
GA300	300	
GA301	301	
GA302	302	
GA303 GA304	303 304	
GA304 GA305	304	
GA306	306	
GA307	307	
GA308	308	
GA309	309	
GA310	310	
GA311	311	
GA312	312	
GA313	313	
GA314 GA315	314	
GA315 GA316	315 316	
GA317	317	
GA318	318	
GA319	319	
GA320	320	
GA321	321	
GA322	322	
GA323	323	
GA324	324	
GA325	325	
GA326 GA327	326	
GA327 GA328	327 328	
04020	528	

2016 JAN 15 P 2: 40

GA329		329
GA330		
		330
GA331		331
GA332		332
GA333		333
GA334		334
GA335		335
GA336		336
GA337		337
GA338		338
GA339		339
GA400	teriting the	340
GA401		341
GA402		342
GA403		343
GA404		344
GA405		345
GA406		346
GA400		
		347
GA408		348
GA409		349
GA410		350
GA411		351
GA412		352
GA413		353
GA414		354
GA415		355
GA416		356
GA417		357
GA418		358
GA418 GA419		
		359
GA420		360
GA421		361
GA422		362
GA423		363
GA424		364
GA425		365
GA426		366
GA427		367
GA428		368
GA429		369
GA430		370
GA430 GA431		371
GA431 GA432		372
GA433		373
GA434		374
GA435		375

LLH. AZ STATE OFFICE 2016 JAN 15 P 2: 40

PHOENIX. AZ

	GA436	376	
	GA437	377	
	GA438	378	
	GA439	379	
	GA440	380	
	GA441	381	
	GA442	382	
	GA443	383	
	GA444	384	
	GA445	385	
	GA446	386	
	GA447	387	
	GA448	388	
	GA449	389	
	GA450	390	
	GA451	391	
	GA452	392	
	GA453	393	
	GA454	394	
	GA455	395	
	GA456	396	
	GA457	397	
	GA458	398	
	GA459	399	
	GA460	400	
	GA461	401	
	GA462	402	
	GA463	403	
	GA464	404	
	GA465	405	
	GA466	406	ê ş
	GA467	407	
	GA468	408	
	GA469	409	
	GA470	410	
	GA471	411	
	GA472	412	
	GA473	413	
	GA474	414	
	GA475	415	
	GA476	416	
	GA477	417	
	GA478	418	
	GA479	419	
	GA480	420	
	GA481	421	
(	GA482	422	

2011 JAN 15 P 2: 40 PHOENIX, AZ

L.H. AZ STATE OFFISE

GA483	423
GA484	424
GA485	425
GA486	426
GA487	427
GA488	428
GA489	429
GA490	430
GA491	431
GA492	432
GÅ493	433
GA494	434
GA495	435
GA496	436
GA497	437
GA498	438
GA499	439
GA500	440
GA501	441
GA502	442
GA503	443
GA504	444
GA505	445
GA506	446
GA507	447
GA508	448
GA509	449
GA510	450
GA511 GA512	451
GA512 GA513	452
GA513 GA514	453
GA514 GA515	454 455
GA515 GA516	455
GA510 GA517	450
GA518	458
GA519	459
GA520	460
GA521	461
GA523	462
GA524	463
GA525	464
GA526	465
GA527	466
GA528	467
GA529	468
GA530	469

2016 JAN 15 P 2: 40 PHIENIX, AZ

GA531	470
GA532	471
GA533	472
GA534	473
GA535	474
GA536	475
GA537	476
GA538	477
GA539	478
GA540	479
GA541	480

Underline = break in # sequence

2016 JAN 15 P 2: 40 PHOENIX, AZ L.M. NZ SINE OFFICE

# **NOTICE!!**

## These documents have been scanned!

## Do not place un-scanned documents beneath this notice!

Do not remove this notice from this file!

GPO Jacket No. 560-102 Print Order 61540 Rise Business Services, LLC Job=AZ15 5/6/2019

Box Number= AZ15020

#### 

Claim Begin-End: AMC435971-AMC436450

6 Location Notices-Amendments and Supporting Documents



AZ15020-6 AMC435945-AMC436659

MINING CLAIM STATUS REPORT			
Data Entered:	MTP Checked By: GEO Checked By:		
LEAD SERIAL NUMBER: AMC 43591	thru AMC <u>436450</u>		
NUMBER OF CLAIMS & TYPE:         UOD         LODE         PLACER         ASSOCIATION PLACER         MILL SITE         TUNNEL SITE	CHARGES: Location Fee @.\$37 = $$17760.00$ Processing Fee @ \$20 = $$9,600.00$ Maintenance Fee @ \$155 = $$74,400.00$ Add'l Maint Fee for Assoc Placer = $$$ SUBTOTAL $$101,760.00$		
(Placer Only)	Other Fees \$		
NUMBER OF LOCATORS:	TOTAL \$ 101, 760,00		
LEGAL DESCRIPTION: T 75 R $18E$ SE	SUBJ TO PL 359:       Yes []       No []		
SPLIT ESTATE: N/A [ ] SX [ ] PX [ ] OTHER [ SRHA [ ] Was proper Notice filed if locate			
RECONVEYED MINERALS ON BLM LAND REQUIRE OPENING         Open to Entry On       N/A         COMMENTS/STATUS:       VOID []         PARTIALLY VOID []         OTHER []       Amc 436044 use	[]]     Image: Constraint of the second		
NO RIGHTS EXTEND TO THOSE PORTEDNS	OF CLASMS OVERLYDUG T. 75 R. 18E. SEC21836,		
AND T. 75. R. 19E. SEC 20, 21 (IL463).			
[ ] Claimant acknowledges that portions of the following claim(s) site(s) may be void or voidable.			
Printed Name of Claimant	Signature of Claimant		
**************************************			

ì

AMC435971

When recorded return to: Kennecott Exploration Company 224 North 2200 West Salt Lake City, UT 84116 Attn: Land Department

#### ARIZONA NOTICE OF LOCATION (LODE CLAIM)

NOTICE IS HEREBY GIVEN THAT KENNECOTT EXPLORATION COMPANY, whose mailing address is 224 North 2200 West, Salt Lake City, Utah 84116 by its undersigned officer, makes this location of the <u>GA001 Lode Mining Claim</u>, in Pinal County, Arizona.

The general course of the claim is from the North to South, and said claim is within the:QuarterSectionTownshipRange

		and the second se	
SW	4	<b>7</b> S	18E
NW	9	75	18E
G&SRM, Pi	nal County, Arize	ona.	

This claim is 1500 feet in length and 600 feet in width. This Notice of Location is posted on the centerline of the claim. The claim runs from the location monument on which this notice is posted 1450 feet in a northerly direction to the North end line and 50 feet in a southerly direction to the South end line. The claim boundaries are marked by six monuments, one at each corner and one at the center of each endline. The location monument on which this notice is posted is situated within Section 9, Township 7S, Range 18E, Pinal County, Arizona, G&SRM, and is approximately 6941 feet East and 843 feet South from the NW corner of Section 8, Township 7S, Range 18E, G&SRM, Pinal County, Arizona. Witness Post for SE Corner is 100' SE.

The undersigned claims the ground as depicted on the map that is attached to a copy of this Notice of Location filed in the office of the County Recorder, Pinal County, Arizona.

The claim has been monumented in accordance with State and Federal law. Corner, end centers and location monuments are posts,  $1-1/2^{"} \times 1-1/2^{"} \times 5'$  projecting at least 4' above the ground.

Located, dated and posted on the ground the 9th day of November, 2015.

**KENNECOTT EXPLORATION COMPANY** 

The Ben

By: Erik Best, its Operating Officer

PUSCHIX, AZ JAN 5 υ N

GA104 GA CA105 GA GA105 GA GA107 GA GA108 <b>91</b> GA GA109 GA	GA086	01010	0000	- monuto	- cutto	UU4A51
		GAU/6	CAUDO	6402	GA404	GA401
	GA087	GA077	GA057	G403>	GA405	GA402
	GA088	GA078	GA058	GA038	GA018	GAOD
	GA089	GA079	GA059	GA039	- GA019	G400
	0604090	GA080	GA060	GA0400	GA020	6400
-	GA091	GA081	GA061	GA041	GA021	- GA00
GA110 GA	GA092	GA082	GA062	GA042	GA022	6A005
GA111 GAI	GA093 🔸	GA 083	GA063	• GA043	GA023	G400
GA112 GAI	GA094 -	GA084	GA064 •	• GA044	GA024	- G400+
GA433 GA	GA419 -	GA407	GA065	• GA045	GA025	6A008
GA	GA420 -	GA408	GA066	• GA046	GA026	6004
	G	GA409	GA067 •	• GA047	GA027	GAON
	427	GA410	GA068	• GA048	GA028	GAO11
15	<b>.</b>	GA406	GA069	-GA0491	GA029	GA012 -
GA418	418	GA411	GA070	GA050	GA030	GA013
GA424	124	GA412 •	GA071	• GA051	GA031	GAO14.
GA420 - 22490	• G/	GA413	GA072 -	GA052	GA032	GLOUP.
GA431 - GA423	123	GA414	GA073	• GA053	GA033	6A016
	424	GA415	GA074	GA054	GA034	AOT
125 GA03	- GNA25	GA416				
126 GA03	- GRA26	GA417				2
GA	GA428			+		
14						
						 191

Lode Mining Claim Map of the **GA001** Lode Claim, attached to and made a part of the Location Notice

Map Scale: 1 ''' = 2000'

The Claim is located in: Section(s) 4, 9, T7S, R18E, G&SRM, Pinal County, Arizona.

TIE: The Location Monument of this claim is approximately 6941 feet East and 843 feet South from the NW corner of Section 8, T7S, R18E, G&SRM, Pinal County, Arizona. Witness Post for SE Corner is 100' SE. The claim is 1500' long x 600' wide.

Monuments are  $1-1/2'' \times 1-1/2'' \times 5'$  wood posts projecting at least four feet above the ground. Less monuments are generally set 50' inside the North or South endline along the center of each claim unless otherwise depicted.

U

N

5

2

When recorded return to: Kennecott Exploration Company 224 North 2200 West Salt Lake City, UT 84116 Attn: Land Department

#### ARIZONA NOTICE OF LOCATION (LODE CLAIM)

NOTICE IS HEREBY GIVEN THAT KENNECOTT EXPLORATION COMPANY, whose mailing address is 224 North 2200 West, Salt Lake City, Utah 84116 by its undersigned officer, makes this location of the <u>GA002 Lode Mining Claim</u>, in Pinal County, Arizona.

The general course of the claim is from the North to South, and said claim is within the:QuarterSectionTownshipRangeSW47S18ENW97S18EG&SRM, Pinal County, Arizona.18E

This claim is 1500 feet in length and 600 feet in width. This Notice of Location is posted on the centerline of the claim. The claim runs from the location monument on which this notice is posted 1450 feet in a northerly direction to the North end line and 50 feet in a southerly direction to the South end line. The claim boundaries are marked by six monuments, one at each corner and one at the center of each endline. The location monument on which this notice is posted is situated within Section 9, Township 7S, Range 18E, Pinal County, Arizona, G&SRM, and is approximately 7509 feet East and 843 feet South from the NW corner of Section 8, Township 7S, Range 18E, G&SRM, Pinal County, Arizona. Witness Post for NE Corner is 600' W. Witness Post for SW Corner is 100' SE. Witness Post for SE Corner is 60' SW. Witness Post for N Endline is 300' W.

The undersigned claims the ground as depicted on the map that is attached to a copy of this Notice of Location filed in the office of the County Recorder, Pinal County, Arizona.

The claim has been monumented in accordance with State and Federal law. Corner, end centers and location monuments are posts,  $1-1/2^{"} \times 1-1/2^{"} \times 5^{'}$  projecting at least 4' above the ground.

Located, dated and posted on the ground the 9th day of November, 2015.

#### **KENNECOTT EXPLORATION COMPANY**

Ten Ber

By: Erik Best, its Operating Officer

5 υ N -----

SATIN SATUS	5 (5AU85)	GAU/5	Action 8	1 GAU35 0	(3A4U3 •	CA400
G47 GA104	4 GA086	GA076	• GA056	6403	GA404	GA401
G4775 GA105	5 GA087	GA077	GA057	GA03>	GA405	GA402
G4776 GA106	5 GA088	GA078	GA058	GA038	GA018	- G400
G4175 GA107	7 • GA089	• GA079	GA059	<ul> <li>GA039</li> </ul>	GA019	6400
C G4 GA108	9 GA090	GA080	GA060	GA040 <sup>CD</sup>	GA020	- 6400
G47 GA109	• GA091	. GA081	GA061	• GA041	GA021	- G400
G1720 GA110	0 GA092	GA082	GA062	• GA042	GA022	6A005
GA111 GA111	GA093	GA083	GA063	• GA043	GA023	- G400
🛉 GA112	2 GA094	GA084	GA064	• GA044	GA024	- G400
VCVUD GA433	3 GA419	GA407	GA065	• GA045	GA025	6A008
5 -	GA420	GA408	GA066	• GA046	GA026	600
	G	<ul> <li>GA409</li> </ul>	GA067	• GA047	GA027	GAON
	A427	<ul> <li>GA410</li> </ul>	GA068	• GA048	GA028	GA011 -
22	- 15	• GA406	GA069 •	-GA0491	GA029	6A012
2	GA418	GA411	GA070	<ul> <li>GA050</li> </ul>	GA030	GA013
	GA42M	GA412	GA071	<ul> <li>GA051</li> </ul>	<ul> <li>GA031</li> </ul>	GAO14.
6A430	GA422 0	GA413	GA072 •	• GA052	GA032	GA015
CA31	- GA423	GA414	GA073 •	<ul> <li>GA053</li> </ul>	GA033	GAO16
GA098		GA415	GA074	GA054	GA034	-PONT
Ψ-	GRA25 GROS	GA416				
1 -		GA417				2
			- Cj.	÷		
5 GA102 •	14	<u>.</u>		-		
		8				К. <u>г</u> . т
		r.				
		1				

Lode Mining Claim Map of the **GA002** Lode Claim, attached to and made a part of the Location Notice

Map Scale: 1 ''' = 2000'

The Claim is located in: Section(s) 4, 9, T7S, R18E, G&SRM, Pinal County, Arizona.

TIE: The Location Monument of this claim is approximately 7509 feet East and 843 feet South from the NW corner of Section 8, T7S, R18E, G&SRM, Pinal County, Arizona. Witness Post for NE Corner is 600' W. Witness Post for SW Corner is 100' SE. Witness Post for SE Corner is 60' SW. Witness Post for N Endline is 300' W. The claim is 1500' long x 600' wide.

Monuments are  $1-1/2'' \times 1-1/2'' \times 5'$  wood posts projecting at least four feet above the ground. Location monuments are generally set 50' inside the North or South endline along the center of each claim unless otherwise depicted.

Π

PUSCNIX, AZ

5

D 22

When recorded return to: Kennecott Exploration Company 224 North 2200 West Salt Lake City, UT 84116 Attn: Land Department

#### ARIZONA NOTICE OF LOCATION (LODE CLAIM)

NOTICE IS HEREBY GIVEN THAT KENNECOTT EXPLORATION COMPANY, whose mailing address is 224 North 2200 West, Salt Lake City, Utah 84116 by its undersigned officer, makes this location of the <u>GA003 Lode Mining Claim</u>, in Pinal County, Arizona.

The general course of the claim is from the North to South, and said claim is within the:

Quarter	<u>Section</u>	Township	Range
SE	4	7S	18E
SW	4	<b>7</b> S	18E
NE	9	<b>7</b> S	18E
NW	9	<b>7</b> S	18E
G&SRM, Pin	al County, Arizo	na.	

G&SRM, Pinal County, Arizona.

This claim is 1500 feet in length and 600 feet in width. This Notice of Location is posted on the centerline of the claim. The claim runs from the location monument on which this notice is posted 1450 feet in a northerly direction to the North end line and 50 feet in a southerly direction to the South end line. The claim boundaries are marked by six monuments, one at each corner and one at the center of each endline. The location monument on which this notice is posted is situated within Section 9, Township 7S, Range 18E, Pinal County, Arizona, G&SRM, and is approximately 8076 feet East and 843 feet South from the NW corner of Section 8, Township 7S, Range 18E, G&SRM, Pinal County, Arizona. Witness Post for NW Corner is 600' W. Witness Post for NE Corner is 265' E. Witness Post for SW Corner is 60' SW. Witness Post for N Endline is 500' E.

The undersigned claims the ground as depicted on the map that is attached to a copy of this Notice of Location filed in the office of the County Recorder, Pinal County, Arizona.

The claim has been monumented in accordance with State and Federal law. Corner, end centers and location monuments are posts,  $1-1/2'' \times 1-1/2'' \times 5'$  projecting at least 4' above the ground.

Located, dated and posted on the ground the 9th day of November, 2015.

**KENNECOTT EXPLORATION COMPANY** 

En Des

By: Erik Best, its Operating Officer

GA105		- CCUADE CI	+ (5AU35 +	EUVDEJ	
GA105	GA086 - GA076		Gan.	-	GA401
GA106	GA087 📲 GA077	+	G403>		GA402
	GA088 GA078	78 GA058	GA038	GA018	
GA107	GA089 • GA079	79 GA059	• GA039	GA019	G400
GA108	0 GA090 GA080	80 GA060	-GA0400	GA020	G400
<sup>9</sup> GA109	GA091 GA081	81 GA061	- GA041	GA021	6400
GA110	GA092 🖶 GA082	82 GA062	GA042	GA022	64005
GA111	GA093 🖶 GA083	83 GA063	- GA043	GA023	G400
GA112	GA094 - GA084	84 GA064	GA044	GA024	G400
ACAD GA433	GA419 🖷 GA407	07 CA065	GA045	GA025	GAOOS
	GA420 - GA408	08 GA066	GA046	GA026	4009
	GA409	09 GA067	GA047	GA027	GAON
	01440 • 64410	10 GA068	GA048	GA028	GA011
15		36 GA069	GA0491	GA029	6A012
	GA418 - GA411	11 GA070	GA050	GA030	GA013
	GA421 - GA412	12 GA071	GA051	• GA031	GAOTA.
GA430 =	22749 - GA413	13 GA072	GA052	GA032	GN015
56431 - CA431	GA423 - GA414	14 GA073	GA053	GA033	GAO16
GPU 86	20 CA424 GA415	5 GA074	GA054	GA034 •	-NONT
GA099 €0049	Grado = GA416	9			
GA100 - 6049	92049 - GA417	7			2
GA101 • 14 GA102 • 14	•GA428		1		

Lode Mining Claim Map of the **GA003** Lode Claim, attached to and made a part of the Location Notice

Map Scale: 1 ''' = 2000'

The Claim is located in: Section(s) 4, 9, T7S, R18E, G&SRM, Pinal County, Arizona.

TIE: The Location Monument of this claim is approximately 8076 feet East and 843 feet South from the NW corner of Section 8, T7S, R18E, G&SRM, Pinal County, Arizona. Witness Post for NW Corner is 600' W. Witness Post for NE Corner is 265' E. Witness Post for SW Corner is 60' SW. Witness Post for N Endline is 500' E. The claim is 1500' long x 600' wide.

2: **↓** 

Monuments are  $1-1/2'' \ge 1-1/2'' \ge 50'$  inside the North or South endline along the center of each clain otherwise depicted.

When recorded return to: Kennecott Exploration Company 224 North 2200 West Salt Lake City, UT 84116 Attn: Land Department

#### ARIZONA NOTICE OF LOCATION (LODE CLAIM)

NOTICE IS HEREBY GIVEN THAT KENNECOTT EXPLORATION COMPANY, whose mailing address is 224 North 2200 West, Salt Lake City, Utah 84116 by its undersigned officer, makes this location of the <u>GA004 Lode Mining Claim</u>, in Pinal County, Arizona.

The general course of the claim is from the North to South, and said claim is within the:QuarterSectionTownshipRangeSE47S18ENE97S18EG&SRM, Pinal County, Arizona.18E

This claim is 1500 feet in length and 600 feet in width. This Notice of Location is posted on the centerline of the claim. The claim runs from the location monument on which this notice is posted 1450 feet in a northerly direction to the North end line and 50 feet in a southerly direction to the South end line. The claim boundaries are marked by six monuments, one at each corner and one at the center of each endline. The location monument on which this notice is posted within Section 9, Township 7S, Range 18E, Pinal County, Arizona, G&SRM, and is approximately 8644 feet East and 843 feet South from the NW corner of Section 8, Township 7S, Range 18E, G&SRM, Pinal County, Arizona. Witness Post for NW Corner is 265' E. Witness Post for NE Corner is 150' SE.


The undersigned claims the ground as depicted on the map that is attached to a copy of this Notice of Location filed in the office of the County Recorder, Pinal County, Arizona.

The claim has been monumented in accordance with State and Federal law. Corner, end centers and location monuments are posts,  $1-1/2" \times 1-1/2" \times 5'$  projecting at least 4' above the ground.

Located, dated and posted on the ground the 9th day of November, 2015.

**KENNECOTT EXPLORATION COMPANY** 

By: Erik Best, its Operating Officer



2	17			0				Г
EAT I	L GATU3	<ul> <li>GAU85</li> </ul>	GAU/5	CCAUDD X	1 GAU35 4	GA403 •	CAAIN O	A
CA7	GA104	GA086	• GA076	• GA056	G402	1	GA401	1
G4175	GA105	GA087	GA077	GA057	G403>	GA405	GA402	
64776	GA106	GA088	GA078	GA058	GA038	GA018	- G400	I
6411>	GA107	GA089	• GA079	GÁ059	• GA039	GA019	6400	T
8 21	GA108	-060A0	• GA080	GA060	GA0400	GA020	6400	1
CALO	C4 C GA109	• GA091	GA081	GA061 •	• GA041	GA021	6400	1
6445 C	GA110	GA092	GA082	GA062 •	• GA042	GA022	CLOOD	
4×122	GA111	GA093	GA083	GA063	• GA043	GA023	G400	T
•	GA112	GA094	GA084	GA064 •	• GA044	GA024	- G400	T
CAA3A	GA433	GA419	GA407	GA065	• GA045	GA025	GAOOD	1
		GA420	GA408	GA066	• GA046	GA026	400g	1
		G	GA409	GA067 -	• GA047	GA027	GAON	5
		427	GA410	GA068	• GA048	GA028	GAO11	1
22		15	GA406	GA069	GA0491	GA029	GAO12	1
,		GA418	GA411	GA070	GA050	GA030	GAO13	1
L		GA421	GA412 •	GA071	GA051	• GA031	GAO14	1
G,	GA430 -	GA422	GA413	GA072	GA052	GA032	GLOND	1
4 <sub>35</sub>	GA431	GA423	GA414	GA073	GA053	GA033	GAONG	
GA098	Chu	-	GA415	GA074	GA054	GA034	104	
GA099	Seov.	- GRA25 C	GA416					-
. GA100			GA417				2	-
	1 1				1			
CT GA102	• 1							
								Т

Lode Mining Claim Map of the **GA004** Lode Claim, attached to and made a part of the Location Notice

Map Scale: 1 ''' = 2000'

The Claim is located in: Section(s) 4, 9, T7S, R18E, G&SRM, Pinal County, Arizona.

TIE: The Location Monument of this claim is approximately 8644 feet East and 843 feet South from the NW corner of Section 8, T7S, R18E, G&SRM, Pinal County, Arizona. Witness Post for NW Corner is 265' E. Witness Post for NE Corner is 150' SE. The claim is 1500' long x 600' wide.

Monuments are  $1-1/2'' \ge 1-1/2'' \ge 5''$  wood posts projecting at least four feet above the ground. Location monuments are generally set 50' inside the North or South endline along the center of each claim unless otherwise depicted.

1-4

2: 42

When recorded return to: Kennecott Exploration Company 224 North 2200 West Salt Lake City, UT 84116 Attn: Land Department

#### ARIZONA NOTICE OF LOCATION (LODE CLAIM)

NOTICE IS HEREBY GIVEN THAT KENNECOTT EXPLORATION COMPANY, whose mailing address is 224 North 2200 West, Salt Lake City, Utah 84116 by its undersigned officer, makes this location of the <u>GA005 Lode Mining Claim</u>, in Pinal County, Arizona.

The general course of the claim is from the North to South, and said claim is within the:QuarterSectionTownshipRangeSE47S18ENE97S18EG&SRM, Pinal County, Arizona.18E

This claim is 1500 feet in length and 600 feet in width. This Notice of Location is posted on the centerline of the claim. The claim runs from the location monument on which this notice is posted 1450 feet in a northerly direction to the North end line and 50 feet in a southerly direction to the South end line. The claim boundaries are marked by six monuments, one at each corner and one at the center of each endline. The location monument on which this notice is posted is situated within Section 9, Township 7S, Range 18E, Pinal County, Arizona, G&SRM, and is approximately 9211 feet East and 843 feet South from the NW corner of Section 8, Township 7S, Range 18E, G&SRM, Pinal County, Arizona. Witness Post for NW Corner is 150' SE.

The undersigned claims the ground as depicted on the map that is attached to a copy of this Notice of Location filed in the office of the County Recorder, Pinal County, Arizona.

The claim has been monumented in accordance with State and Federal law. Corner, end centers and location monuments are posts,  $1-1/2'' \times 1-1/2'' \times 5'$  projecting at least 4' above the ground.

Located, dated and posted on the ground the 9th day of November, 2015.

**KENNECOTT EXPLORATION COMPANY** 

TE Bu

By: Erik Best, its Operating Officer

V NALEDA

5

υ

		1 GAU35 • (5A403 • (5A400 • 1	GA404	G4037 GA405 GA402	GA018 - G400	• GA039 GA019 • G400	GA040 C GA020 6400	• GA041 · GA021 • GA02	• GA042 - GA022 - GOO49	• GA043 • GA023 • GA006	• GA044 GA024 • GA02	• GA045 + GA025 → 80049	• GA046 • GA026 • 009	• GA047 GA027 4049	• GA048 - GA028 • VON9	GA049- GA029 - 20049	GA030	• GA051 • GA031 • • • 049	• GA052 • GA032 • GV049	• GA053 GA033 ● 91049	GA054 GA034 1004		2	Ţ		
7     6A105     6A085       6A105     6A085     6A085       6A107     6A086     6A086       6A107     6A086     6A086       6A107     6A086     6A081       6A107     6A086     6A081       6A107     6A086     6A081       6A107     6A086     6A081       6A110     6A081     6A091       6A111     6A091     6A091       6A112     6A091     6A033       6A113     6A418     6A424       6A131     6A423     6A423       6A431     6A423     6A423       6A431     6A423     6A423       96049     97423     6A428       01     16040     92428       01     16042     6A428			• GA056	GA057	GA058	GA059		GA061	GA062	GA063	GA064	GA065	GA066	GA067	GA068	•	•	GA071	GA072	GA073	GA074		z ł			
GA105 GA105 GA105 GA105 GA105 GA105 GA105 GA105 GA105 GA100 GA111 GA110 GA110 GA131 GA133 GA130 GA131 GA131 GA131 GA131 GA131 GA131 GA131 GA131 GA131 GA131 GA131 GA131 GA131 GA105 GA107 GA105 GA105 GA107 GA105 GA105 GA107 GA107 GA105 GA111 GA111 GA111 GA111 GA111 GA112 GA105 GA105 GA105 GA111 GA111 GA112 GA131		GAU75	GA076	GA077	GA078	• GA079		GA081	• GA082	• GA083	• GA084	• GA407	• GA408	GA409	• GA410	• GA406	GA411	• GA412 •	GA413	1			GA417			
$\begin{bmatrix} 7 \\ GA104 \\ GA105 \\ GA105 \\ GA107 \\ GA107 \\ GA101 \\ GA110 \\ GA110 \\ GA111 \\ GA112 \\ GA133 \\ GA131 $		<ul> <li>GRUB5</li> </ul>	GA086	GA087	GA088	GA089	060Y9	• GA091	GA092	GA093	GA094	GA419	GA420	G	427		GA418	GA421	GA422	GA423	20 GA424	GAA25 0	GA426 0	GA428	4	
SA435 5 5 5 5 5 5 5 5 5 5 5 5 5 5 5 5 5 5	47	T	ALC: N		1.0	-	GA108	<sup>6</sup> GA109	GA110	-										GA431	300 - 860	5000 ·		GA101 •	GA102 • 1	

Lode Mining Claim Map of the **GA005** Lode Claim, attached to and made a part of the Location Notice

Map Scale: 1 ''' = 2000'

The Claim is located in: Section(s) 4, 9, T7S, R18E, G&SRM, Pinal County, Arizona.

TIE: The Location Monument of this claim is approximately 9211 feet East and 843 feet South from the NW corner of Section 8, T7S, R18E, G&SRM, Pinal County, Arizona. Witness Post for NW Corner is 150' SE. The claim is 1500' long x 600' wide.

Monuments are 1-1/2" x 1-1/2" x 5' wood posts projecting at least four feet above the ground. Logition monuments are generally set 50' inside the North or South endline along the center of each daim unless otherwise depicted.

12

1 1

D

MC435976

When recorded return to: Kennecott Exploration Company 224 North 2200 West Salt Lake City, UT 84116 Attn: Land Department

## ARIZONA NOTICE OF LOCATION (LODE CLAIM)

NOTICE IS HEREBY GIVEN THAT KENNECOTT EXPLORATION COMPANY, whose mailing address is 224 North 2200 West, Salt Lake City, Utah 84116 by its undersigned officer, makes this location of the <u>GA006 Lode Mining Claim</u>, in Pinal County, Arizona.

The general course of the claim is from the North to South, and said claim is within the:

Quarter	Section	Township	Range	
SE	4	<b>7S</b>	18E	
NE	9	<b>7S</b>	18E	
G&SRM, Pir	al County, Arizo	ona.		

This claim is 1500 feet in length and 600 feet in width. This Notice of Location is posted on the centerline of the claim. The claim runs from the location monument on which this notice is posted 1450 feet in a northerly direction to the North end line and 50 feet in a southerly direction to the South end line. The claim boundaries are marked by six monuments, one at each corner and one at the center of each endline. The location monument on which this notice is posted within Section 9, Township 7S, Range 18E, Pinal County, Arizona, G&SRM, and is approximately 9779 feet East and 843 feet South from the NW corner of Section 8, Township 7S, Range 18E, G&SRM, Pinal County, Arizona. Witness Post for NE Corner is 175' S.

The undersigned claims the ground as depicted on the map that is attached to a copy of this Notice of Location filed in the office of the County Recorder, Pinal County, Arizona.

The claim has been monumented in accordance with State and Federal law. Corner, end centers and location monuments are posts,  $1-1/2" \times 1-1/2" \times 5'$  projecting at least 4' above the ground.

Located, dated and posted on the ground the 9th day of November, 2015.

TE Bain

By: Erik Best, its Operating Officer

PHOFNY, A 5 U N

400	GA401	402	G400	G400	G400	GAOON	64005	G400	G400+	GAOOS		GAON	GAOTI	6A012	GA013	GAOTA	64015	GAO16	LION S		2				
403 <del>* GA400</del>	-8-	GA405 - GA402	GA018 •	GA019	GA020	GA021 -	GA022 -	GA023 -	GA024 - C	GA025 🚽 🤤	GA026 - 4009	GA027	GA028	GA029 - 7	GA030 🖷 ç	GA031 .	GA032 • 5	GA033 🖷 9	GA034						
55 + GA403			-				-	•				•				•						:	-		
8 1 GAU35 •	-	6		🖷 GA039	GA0400	- GA041	🖶 GA042	- GA043	- GA044	- GA045	- GA046	- GA047	GA048	-GA049-	-	- GA051	- GA052	- GA053	- GA054						
44052	• GA056	GA057	GA058	GA059	GA060	GA061	GA062	GA063	GA064	GA065	GA066	GA067	GA068	GA069	GA070	GA071	GA072	GA073	GA074						
GAU/5	GA076	GA077	GA078	GA079	GA080	GA081	GA082	GA083	GA084	GA407	GA408	GA409	GA410	GA406	GA411	GA412 •	GA413	GA414	GA415	GA416	GA417			2	
	GA086	GA087	GA088	GA089	06090	• GA091	GA092	GA093	GA094	GA419 -	GA420	G	427	15	GA418	GA421	• GA422	GA423	-	-GNA25 0			14		
CATUS -	GA104	GA105	GA106	GA107	GA108	<sup>6</sup> GA109	GA110	• GA111	• GA112	• GA433	3						GA430 -	GA431	GPU 86	Soul -		1			
HAR I	GAT.	GATTS	64776	<114	8	CH I	C2/42	42/22		ALA3A				22	2		G	9 <sub>435</sub>	GA	GA099	GA	GA101	C GA102		 1

Lode Mining Claim Map of the **GA006** Lode Claim, attached to and made a part of the Location Notice

Map Scale: 1 ''' = 2000'

The Claim is located in: Section(s) 4, 9, T7S, R18E, G&SRM, Pinal County, Arizona.

TIE: The Location Monument of this claim is approximately 9779 feet East and 843 feet South from the NW corner of Section 8, T7S, R18E, G&SRM, Pinal County, Arizona. Witness Post for NE Corner is 175' S. The claim is 1500' long x 600' wide.

Monuments are 1-1/2" x 1-1/2" x 5' wood posts projecting at least four feet above the ground. Ecation monuments are generally set 50' inside the North or South endline along the center of each claim unless otherwise depicted.

5

2: 42

1

14

# ARIZONA NOTICE OF LOCATION (LODE CLAIM)

NOTICE IS HEREBY GIVEN THAT KENNECOTT EXPLORATION COMPANY, whose mailing address is 224 North 2200 West, Salt Lake City, Utah 84116 by its undersigned officer, makes this location of the <u>GA007 Lode Mining Claim</u>, in Pinal County, Arizona.

The general course of the claim is from the North to South, and said claim is within the:QuarterSectionTownshipRangeSE47S18ENE97S18EG&SRM, Pinal County, Arizona.18E

This claim is 1500 feet in length and 600 feet in width. This Notice of Location is posted on the centerline of the claim. The claim runs from the location monument on which this notice is posted 1450 feet in a northerly direction to the North end line and 50 feet in a southerly direction to the South end line. The claim boundaries are marked by six monuments, one at each corner and one at the center of each endline. The location monument on which this notice is posted within Section 9, Township 7S, Range 18E, Pinal County, Arizona, G&SRM, and is approximately 10347 feet East and 843 feet South from the NW corner of Section 8, Township 7S, Range 18E, G&SRM, Pinal County, Arizona. Witness Post for NW Corner is 175' S.

The undersigned claims the ground as depicted on the map that is attached to a copy of this Notice of Location filed in the office of the County Recorder, Pinal County, Arizona.

The claim has been monumented in accordance with State and Federal law. Corner, end centers and location monuments are posts,  $1-1/2" \times 1-1/2" \times 5'$  projecting at least 4' above the ground.

Located, dated and posted on the ground the 9th day of November, 2015.

## **KENNECOTT EXPLORATION COMPANY**

E Bru

By: Erik Best, its Operating Officer

AMC435977

5

P 2: 42

CATE CP	GA104					in the	CA400
North States		GA086	• GA076	GA056	6402		GA401
	GA105	GA087	GA077	GA057	G403>	GA405 -	GA402
	GA106	GA088	GA078	GA058	GA038	GA018	G400
	GA107	GA089	GA079	GA059	• GA039	GA019	- 6400
21 SA	GA108	060Y9 10	GA080	GA060	GA040 <sup>O</sup>	- GA020	G400
C4 CA109	109	• GA091	GA081	GA061	GA041	GA021	- 6400
	GA110	GA092	GA082	GA062	• GA042	GA022	GA005
1.2.4	GA111	GA093	GA083	GA063	• GA043	GA023	- 6400°
	GA112	GA094	GA084	GA064	• GA044	GA024	- 6400
ACAAD CA	GA433	GA419	GA407	GA065	• GA045	GA025	6A008
		GA420	GA408	GA066	• GA046	GA026	6000
		G	GA409	GA067 •	• GA047	GA027	GAON
		427	GA410	GA068 •	• GA048	GA028	GAO11
22		15	GA406	GA069	GA0491	GA029	6A012
>		GA418	GA411	GA070	GA050	GA030	GAON3
l		GA421	GA412	GA071	• GA051	<ul> <li>GA031</li> </ul>	GAO14
	GA430 •	- GA422	GA413	GA072	GA052	GA032	CLOUS
6431 6431	131	GA423	GA414	GA073	• GA053	GA033	GAO16
88	Ch. 86	S	GA415	GA074	GA054	GA034	-AOT
11111	GN09	-GNA25 C	GA416				
	GA09		GA417				2
GA101	4	GA428			*		
C GA102		14	25		=		
				4			
			1				

Lode Mining Claim Map of the **GA007** Lode Claim, attached to and made a part of the Location Notice

Map Scale: 1 ''' = 2000'

The Claim is located in: Section(s) 4, 9, T7S, R18E, G&SRM, Pinal County, Arizona.

TIE: The Location Monument of this claim is approximately 10347 feet East and 843 feet South from the NW corner of Section 8, T7S, R18E, G&SRM, Pinal County, Arizona. Witness Post for NW Corner is 175' S. The claim is 1500' long x 600' wide.

Monuments are 1-1/2" x 1-1/2" x 5' wood posts projecting at least four feet above the ground. Logation monuments are generally set 50' inside the North or South endline along the center of each claim general otherwise depicted.

S

P 2: 42

## ARIZONA NOTICE OF LOCATION (LODE CLAIM)

NOTICE IS HEREBY GIVEN THAT KENNECOTT EXPLORATION COMPANY, whose mailing address is 224 North 2200 West, Salt Lake City, Utah 84116 by its undersigned officer, makes this location of the <u>GA008 Lode Mining Claim</u>, in Pinal County, Arizona.

Quarter	Section	Township	Range	
SW	3	75	18E	
NW	10	75	18E	

This claim is 1500 feet in length and 600 feet in width. This Notice of Location is posted on the centerline of the claim. The claim runs from the location monument on which this notice is posted 1450 feet in a northerly direction to the North end line and 50 feet in a southerly direction to the South end line. The claim boundaries are marked by six monuments, one at each corner and one at the center of each endline. The location monument on which this notice is posted within Section 10, Township 7S, Range 18E, Pinal County, Arizona, G&SRM, and is approximately 10914 feet East and 843 feet South from the NW corner of Section 8, Township 7S, Range 18E, G&SRM, Pinal County, Arizona.

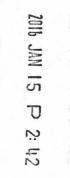
The undersigned claims the ground as depicted on the map that is attached to a copy of this Notice of Location filed in the office of the County Recorder, Pinal County, Arizona.

The claim has been monumented in accordance with State and Federal law. Corner, end centers and location monuments are posts,  $1-1/2'' \times 1-1/2'' \times 5'$  projecting at least 4' above the ground.

Located, dated and posted on the ground the 9th day of November, 2015.

EB

By: Erik Best, its Operating Officer



21 2			(			
SATH SATUS		LGAU/5	CAU55	• GE035 •	GA403	• GA400
CAT GA104	GA086	GA076	• GA056	G403		GA401
G4775 GA105	GA087	GA077	GA057	GAO3>	GA405	GA402
G4776 GA106	GA088	GA078	GA058	• GA038	GA018	- G400
GA17> GA107	GA089	GA079	GA059	• GA039	GA019	6400
C C4 GA108	060A0	GA080	GA060	GA0400	GA020	- G400
G471 GA109	• GA091	GA081	GA061 •	• GA041	GA021	- GA00
G4720 GA110	GA092	GA082	GA062 •	• GA042	GA022	GA005
G4727 GA111	GA093	GA083	GA063	• GA043	GA023	- G400
🛉 GA112	GA094	GA084	GA064 •	• GA044	GA024	- G400+
46440 GA433	GA419 🖷	GA407	GA065	GA045	GA025	CAODA -
	GA420 -	GA408	GA066	GA046	GA026	900
1	G	GA409	GA067	GA047	GA027	GAON
	A427	GA410	GA068	GA048	GA028	GAOTT -
22	15	GA406	GA069	GA0491	GA029	6A012
)	GA418	GA411	GA070	GA050	GA030	GA013
	GA421	GA412 •	GA071	GA051	• GA031	GAO14.
GA430	- GA422	GA413	GA072	GA052	GA032	64015
6431 56431	GA423	GA414	GA073	GA053	GA033	64016
Ghu € 860		GA415	GA074	GA054	GA034	AONT
e ou	- GRA25 G	GA416	8			Contraction of the local division of the loc
1 -		GA417				2
GA101 •	•GA428	~		11		
5 GA102 .	14			-		

Lode Mining Claim Map of the **GA008** Lode Claim, attached to and made a part of the Location Notice

Map Scale: 1 ''' = 2000'

The Claim is located in: Section(s) 3, 10, T7S, R18E, G&SRM, Pinal County, Arizona.

TIE: The Location Monument of this claim is approximately 10914 feet East and 843 feet South from the NW corner of Section 8, T7S, R18E, G&SRM, Pinal County, Arizona. The claim is 1500' long x 600' wide.

Monuments are  $1-1/2'' \times 1-1/2'' \times 5'$  wood posts projecting at least four feet above the ground. Location monuments are generally set 50' inside the North or South endline along the center of each claim unless otherwise depicted.

42

13

5

υ

2: 42

When recorded return to: Kennecott Exploration Company 224 North 2200 West Salt Lake City, UT 84116 Attn: Land Department

## ARIZONA NOTICE OF LOCATION (LODE CLAIM)

NOTICE IS HEREBY GIVEN THAT KENNECOTT EXPLORATION COMPANY, whose mailing address is 224 North 2200 West, Salt Lake City, Utah 84116 by its undersigned officer, makes this location of the <u>GA009 Lode Mining Claim</u>, in Pinal County, Arizona.

The general course of the claim is from the North to South, and said claim is within the:QuarterSectionTownshipRangeSW37S18ENW107S18EG&SRM, Pinal County, Arizona.SW18E

This claim is 1500 feet in length and 600 feet in width. This Notice of Location is posted on the centerline of the claim. The claim runs from the location monument on which this notice is posted 1450 feet in a northerly direction to the North end line and 50 feet in a southerly direction to the South end line. The claim boundaries are marked by six monuments, one at each corner and one at the center of each endline. The location monument on which this notice is posted is situated within Section 10, Township 7S, Range 18E, Pinal County, Arizona, G&SRM, and is approximately 11482 feet East and 843 feet South from the NW corner of Section 8, Township 7S, Range 18E, G&SRM, Pinal County, Arizona. Witness Post for NE Corner is 310' NE. Witness Post for N Endline is 570' NE.

The undersigned claims the ground as depicted on the map that is attached to a copy of this Notice of Location filed in the office of the County Recorder, Pinal County, Arizona.

The claim has been monumented in accordance with State and Federal law. Corner, end centers and location monuments are posts,  $1-1/2^{"} \times 1-1/2^{"} \times 5'$  projecting at least 4' above the ground.

Located, dated and posted on the ground the 9th day of November, 2015.

En Brow

By: Erik Best, its Operating Officer

2	17			0				ſ
CALL	LGATUS -	15AU85	CAU/5	C ddubb	GA035 •	GA403 •	• GA400	5
GA7	GA104	GA086	GA076	• GA056	GA03		GA401	1
CA175	GA105	GA087	GA077	GA057	GAO3>	GA405	GA402	Δ
64176	GA106	GA088	GA078	GA058 •	• GA038	GA018	- G400	Ι.
5×11>	GA107	GA089	GA079	GA059 •	• GA039	GA019	6400	
321	GA108	0604090	GA080	GA060	GA040 0	GA020	G400	
C42	G4 2 GA109	• GA091	GA081	GA061 -	• GA041	GA021	- 6400	1
54×20	GA110	GA092	GA082	GA062 -	• GA042	GA022	6A005	1_
4122	GA111	GA093	GA083	GA063	• GA043	GA023	- G400	
•	GA112	GA094	GA084	GA064	• GA044	GA024	- G400	
-CAA3A	GA433	GA419	GA407	GA065	GA045	GA025	GA008	
		GA420	GA408	GA066	GA046	GA026	600	
		G	GA409	GA067 -	GA047	GA027	-	R
		427	GA410	GA068	• GA048	GA028	GAOT -	1
22		15	GA406	GA069	GA0491	GA029	GA012	T
,		GA418	GA411	GA070	GA050	GA030	6A013	1
L		GA421	GA412 •	GA071	GA051	GA031	GAO14.	1
G	GA430 -	• GA422	GA413	GA072	GA052	GA032	GA015	1
1 <sub>435</sub>	GA431	GA423 -	GA414	GA073	GA053	GA033	64016	1
GA098	GAU		GA415	GA074	GA054	GA034	PION I	1
GA099	Pool.	- GRA25 0	GA416					1
GA100	1		GA417				2	_
GA101 GA102	• • •				1			

Lode Mining Claim Map of the **GA009** Lode Claim, attached to and made a part of the Location Notice

Map Scale: 1 ''' = 2000'

The Claim is located in: Section(s) 3, 10, T7S, R18E, G&SRM, Pinal County, Arizona.

TIE: The Location Monument of this claim is approximately 11482 feet East and 843 feet South from the NW corner of Section 8, T7S, R18E, G&SRM, Pinal County, Arizona. Witness Post for NE Corner is 310 THE. Witness Post for N Endline is 570' NE. The claim is 1500' long x 600' wide.

Monuments are 1-1/2" x 1-1/2" x 5' wood posts projecting at least four feet above the ground. Location monuments are generally set 50' inside the North or South endline along the center of each claim Uless otherwise depicted.

5

CA115 CA175 CA176		COLLAR					
A175	GA104	GA086	GA076	• GA056	G403	GA404	GA401
4776	GA105	GA087	GA077	GA057	GA03>	GA405	GA402
	GA106	GA088	GA078	GA058	• GA038	GA018	- G400
×112	GA107	• GA089	GA079	GA059 •	<ul> <li>GA039</li> </ul>	GA019	6400
Sq.	GA108	0604090	GA080	GA060	•GA0400	GA020	G400
SAT 6	GA109	GA091	GA081	GA061 •	• GA041	GA021	- GA00
C4720	GA110	GA092 😁	GA082	GA062	• GA042	GA022	64005
64127	GA111	GA093 🔸	GA083	GA063 -	• GA043	GA023	G400
-	GA112	GA094	GA084	GA064	• GA044	GA024	- GA00
-GRA3A	GA433	GA419 -	GA407	GA065	• GA045	GA025	6A008
		GA420 -	GA408	GA066	• GA046	GA026	4009
		G	GA409	GA067	• GA047	GA027	GAON
		A427	GA410	GA068	• GA048	GA028	GAOTT -
2:		15	GA406	GA069	GA0491	GA029	6A012-
		GA418	GA411	GA070	• GA050	GA030	GA013-
		GA424	GA412	GA071	• GA051	• GA031	GROTA.
G	GA430 -	• GA422	GA413	GA072	• GA052	GA032	GA015 -
A435		GA423	GA414	GA073	• GA053	GA033	64016
GA098	CP.C.	<b>1</b>	GA415	GA074	GA054	GA034	-PONT
GA099	Seo .	- GNA25 (	GA416				
GA100	1 7		GA417				2
GA101					4		
GA102	. • 1	14					
							2.

Lode Mining Claim Map of the GA010 Lode Claim, attached to and made a part of the Location Notice

Map Scale: 1 ''' = 2000'

The Claim is located in: Section(s) 3, 10, T7S, R18E, G&SRM, Pinal County, Arizona.

TIE: The Location Monument of this claim is approximately 12049 feet East and 843 feet South from the NW corner of Section 8, T7S, R18E, G&SRM, Pinal County, Arizona. Witness Post for NW Corner is 31 ENE. Witness U Post for N Endline is 100' NE. The claim is 1500' long x 600' wide. JAN

5 Monuments are 1-1/2" x 1-1/2" x 5' wood posts projecting at least four feet above the ground. Location monuments are generally set 50' inside the North or South endline along the center of each claim unless N Pad otherwise depicted. 5

0 -----J S 0  $\infty$ 0

. 1

## ARIZONA NOTICE OF LOCATION (LODE CLAIM)

NOTICE IS HEREBY GIVEN THAT KENNECOTT EXPLORATION COMPANY, whose mailing address is 224 North 2200 West, Salt Lake City, Utah 84116 by its undersigned officer, makes this location of the <u>GA010 Lode Mining Claim</u>, in Pinal County, Arizona.

The general course of the claim is from the North to South, and said claim is within the:QuarterSectionTownshipRangeSW37S18ENW107S18EG&SRM, Pinal County, Arizona.SW10

This claim is 1500 feet in length and 600 feet in width. This Notice of Location is posted on the centerline of the claim. The claim runs from the location monument on which this notice is posted 1450 feet in a northerly direction to the North end line and 50 feet in a southerly direction to the South end line. The claim boundaries are marked by six monuments, one at each corner and one at the center of each endline. The location monument on which this notice is posted is situated within Section 10, Township 7S, Range 18E, Pinal County, Arizona, G&SRM, and is approximately 12049 feet East and 843 feet South from the NW corner of Section 8, Township 7S, Range 18E, G&SRM, Pinal County, Arizona. Witness Post for NW Corner is 310' NE.

The undersigned claims the ground as depicted on the map that is attached to a copy of this Notice of Location filed in the office of the County Recorder, Pinal County, Arizona.

The claim has been monumented in accordance with State and Federal law. Corner, end centers and location monuments are posts,  $1-1/2" \times 1-1/2" \times 5'$  projecting at least 4' above the ground.

Located, dated and posted on the ground the 9th day of November, 2015.

#### KENNECOTT EXPLORATION COMPANY

E Ben

By: Erik Best, its Operating Officer

Pad.

J

2:43

MC43598

When recorded return to: Kennecott Exploration Company 224 North 2200 West Salt Lake City, UT 84116 Attn: Land Department

# ARIZONA NOTICE OF LOCATION (LODE CLAIM)

NOTICE IS HEREBY GIVEN THAT KENNECOTT EXPLORATION COMPANY, whose mailing address is 224 North 2200 West, Salt Lake City, Utah 84116 by its undersigned officer, makes this location of the <u>GA011 Lode Mining Claim</u>, in Pinal County, Arizona.

Quarter	Section	Township	Range
SW	3	7S	18E
NW	10	75	18E

This claim is 1500 feet in length and 600 feet in width. This Notice of Location is posted on the centerline of the claim. The claim runs from the location monument on which this notice is posted 1450 feet in a northerly direction to the North end line and 50 feet in a southerly direction to the South end line. The claim boundaries are marked by six monuments, one at each corner and one at the center of each endline. The location monument on which this notice is posted is situated within Section 10, Township 7S, Range 18E, Pinal County, Arizona, G&SRM, and is approximately 12617 feet East and 843 feet South from the NW corner of Section 8, Township 7S, Range 18E, G&SRM, Pinal County, Arizona.

The undersigned claims the ground as depicted on the map that is attached to a copy of this Notice of Location filed in the office of the County Recorder, Pinal County, Arizona.

The claim has been monumented in accordance with State and Federal law. Corner, end centers and location monuments are posts,  $1-1/2" \times 1-1/2" \times 5'$  projecting at least 4' above the ground.

Located, dated and posted on the ground the 9th day of November, 2015.

EBA

By: Erik Best, its Operating Officer

JAN 15 U N

$\begin{array}{c} \mathbb{C}_{q_{T_{S}}} & \mathbb{G}_{A104} \\ \mathbb{C}_{q_{T_{S}}} & \mathbb{G}_{A105} \\ \mathbb{C}_{q_{T_{T_{S}}}} & \mathbb{G}_{A105} \\ \mathbb{C}_{q_{T_{T_{S}}}} & \mathbb{G}_{A107} \\ \mathbb{C}_{q_{T_{T_{S}}}} & \mathbb{G}_{A108} \\ \mathbb{C}_{q_{T_{S}}} & \mathbb{G}_{A108} \end{array}$	GA086	GA076	CADES	- monun	- CURREN	
N			OCNAD 1	6402		GA401
	GA087	GA077	GA057	G403>	GA405	GA402
9772 GA107	GA088	GA078	GA058	GA038	GA018	G400
G4 GA108	GA089	GA079	GA059	• GA039	GA019	G400
	060A0	GA080	GA060	GA0400	GA020	- G400
647 GA109	GA091	GA081	GA061	GA041	GA021	- 6400
64120 GA110	GA092	GA082	GA062	• GA042	GA022	GA005
GA127 GA111	GA093	GA083	GA063	• GA043	GA023	- 6400°
GA112	GA094	GA084	GA064 •	• GA044	GA024	- G400
ACAUS GA433	GA419 😁	GA407	GA065	• GA045	GA025	A008
	GA420 -	GA408	GA066	GA046	GA026	600k
	G	GA409	GA067	• GA047	GA027	GAON
	A427	GA410	GA068	• GA048	GA028	-NON-
	15	GA406	GA069	-GA0491	GA029	6A012
	GA418	GA411	GA070	• GA050	GA030	GA013 -
	GA421 -	GA412 •	GA071	<ul> <li>GA051</li> </ul>	<ul> <li>GA031</li> </ul>	GAO14.
GA30	- GA422	GA413	GA072 -	• GA052	GA032	GA015
	GA423 -	GA414	GA073	• GA053	GA033	GAO16
Ghu 86		GA415	GA074	GA054	GA034	-P011
	6	GA416				
-	- GRA26 0	GA417				2
GA101 •	•GA428					
GA102 •	14			:		

Lode Mining Claim Map of the **GA011** Lode Claim, attached to and made a part of the Location Notice

Map Scale: 1 ''' = 2000'

The Claim is located in: Section(s) 3, 10, T7S, R18E, G&SRM, Pinal County, Arizona.

TIE: The Location Monument of this claim is approximately 12617 feet East and 843 feet South from the NW corner of Section 8, T7S, R18E, G&SRM, Pinal County, Arizona. The claim is 1500' long x 600' wid

Monuments are  $1-1/2'' \ge 1-1/2'' \ge 5''$  wood posts projecting at least four feet above the ground. Location monuments are generally set 50' inside the North or South endline along the center of each claim upless otherwise depicted.

N

5

1-1

# **ARIZONA NOTICE OF LOCATION** (LODE CLAIM)

NOTICE IS HEREBY GIVEN THAT KENNECOTT EXPLORATION COMPANY, whose mailing address is 224 North 2200 West, Salt Lake City, Utah 84116 by its undersigned officer, makes this location of the GA012 Lode Mining Claim, in Pinal County, Arizona.

The general course of the claim is from the North to South, and said claim is within the:

Quarter	<u>Section</u>	Township	Range
SE	3	<b>7S</b>	18E
SW	3	<b>7S</b>	18E
NE	10	<b>7S</b>	18E
NW	10	75	18E
G&SRM, Pin	al County, Arizo	na	

inal County, Arizona.

This claim is 1500 feet in length and 600 feet in width. This Notice of Location is posted on the centerline of the claim. The claim runs from the location monument on which this notice is posted 1450 feet in a northerly direction to the North end line and 50 feet in a southerly direction to the South end line. The claim boundaries are marked by six monuments, one at each corner and one at the center of each endline. The location monument on which this notice is posted is situated within Section 10, Township 7S, Range 18E, Pinal County, Arizona, G&SRM, and is approximately 13185 feet East and 843 feet South from the NW corner of Section 8, Township 7S, Range 18E, G&SRM, Pinal County, Arizona.

The undersigned claims the ground as depicted on the map that is attached to a copy of this Notice of Location filed in the office of the County Recorder, Pinal County, Arizona.

The claim has been monumented in accordance with State and Federal law. Corner, end centers and location monuments are posts, 1-1/2" x 1-1/2" x 5' projecting at least 4' above the ground.

Located, dated and posted on the ground the 9th day of November, 2015.

## **KENNECOTT EXPLORATION COMPANY**

EBE

By: Erik Best, its Operating Officer

U

N 5

	GAU35 • (5A4U3 • (5A4U0	GA404	G4037 GA405 GA402	GA018 - G400	GA039 GA019 GA00	GA040 GA020 GA00	GA041 - GA021 - GA004	GA042 GA022 - 50049	GA043 • GA023 • G4006	GA044 GA024 GA024	GA045 GA025 20049	GA046 GA026 9009	GA047 GA027 ALOND	GA048 GA028 - 1049	GA049 GA029 - 21049	GA030	GA051 - GA031 - 40049	GA052 · GA032 • GV049	GA053 GA033 - 91049	GA054 GA034 - LO <sup>42</sup>	2		11	
0	PICAUPD X 1 GP		GA057 64	GA058 - G	GA059 - G	GA060 - GA	GA061 - G	GA062 - G	GA063 - G	GA064 🖷 G	GA065 - G	GA066 - G	GA067 - G	GA068 - G	GA069 - GA	GA070 G	GA071 - G	GA072 - G	GA073 - G/	GA074 - G/				
	• 15AU85 • 15AU75	GA086 🖛 GA076	GA087 GA077	GA088 GA078	• GA089 • GA079	GA090 GA080	• GA091 • GA081	GA092 🖷 GA082	GA093 🖷 GA083	GA094 🖶 GA084	GA419 - GA407	GA420 - GA408	© GA409	CA410	• GA406	GA418 - GA411	GA421 - GA412	72449 - GA413	GA423 - GA414	-	GNA25	0 9200 - GA417	• GA428	4
21 2	SATIN GATUS	647 GA104	G4775 GA105	G4776 GA106	G4775 GA107	C C4 GA108	G471 GA109	G4720 GA110	GA727 GA111	<b>GA112</b>	VERY GA433				22	2		GA30	55431 556431	GA098 AND	1 1	GA100 - 6049	GA101	C 64103 - 2

Lode Mining Claim Map of the **GA012** Lode Claim, attached to and made a part of the Location Notice

Map Scale: 1 ''' = 2000'

The Claim is located in: Section(s) 3, 10, T7S, R18E, G&SRM, Pinal County, Arizona.

TIE: The Location Monument of this claim is approximately 13185 feet East and 843 feet South from the NW corner of Section 8, T7S, R18E, G&SRM, Pinal County, Arizona. The claim is 1500' long x 600' wide:

Monuments are 1-1/2" x 1-1/2" x 5' wood posts projecting at least four feet above the ground. Location monuments are generally set 50' inside the North or South endline along the center of each claim unless otherwise depicted.

## ARIZONA NOTICE OF LOCATION (LODE CLAIM)

NOTICE IS HEREBY GIVEN THAT KENNECOTT EXPLORATION COMPANY, whose mailing address is 224 North 2200 West, Salt Lake City, Utah 84116 by its undersigned officer, makes this location of the <u>GA013 Lode Mining Claim</u>, in Pinal County, Arizona.

The general course of the claim is from the North to South, and said claim is within the:QuarterSectionTownshipRangeSE37S18ENE107S18EG&SRM, Pinal County, Arizona.Section18E

This claim is 1500 feet in length and 600 feet in width. This Notice of Location is posted on the centerline of the claim. The claim runs from the location monument on which this notice is posted 1450 feet in a northerly direction to the North end line and 50 feet in a southerly direction to the South end line. The claim boundaries are marked by six monuments, one at each corner and one at the center of each endline. The location monument on which this notice is posted within Section 10, Township 7S, Range 18E, Pinal County, Arizona, G&SRM, and is approximately 13752 feet East and 843 feet South from the NW corner of Section 8, Township 7S, Range 18E, G&SRM, Pinal County, Arizona.

The undersigned claims the ground as depicted on the map that is attached to a copy of this Notice of Location filed in the office of the County Recorder, Pinal County, Arizona.

The claim has been monumented in accordance with State and Federal law. Corner, end centers and location monuments are posts,  $1-1/2'' \times 1-1/2'' \times 5'$  projecting at least 4' above the ground.

Located, dated and posted on the ground the 9th day of November, 2015.

E Res

By: Erik Best, its Operating Officer

	G4035 G4035 G4038 GA039 GA040 GA041 GA041 GA042 GA042		GA402 P
			<
		GA018	- 6400
		- GA019	6400
	1 1	. GA020	- G400
	-	- GA021	- 6400
		- GA022	6A005
	3 - GA043	• GA023	- G400
GAU84 GAU64	64044	- GA024	- G400
GA407 GA065	5 🖷 GA045	GA025	6A008
GA408 GA06(	64046	• GA026	600
	- GA047	GA027	GAON
	64048 - GA048	. GA028	GA011
		GA029	6A012
		GA030	CLOV9
	<ul> <li>GA051</li> </ul>	<ul> <li>GA031</li> </ul>	GAO14.
	- GA052	GA032	64015
	64053	GA033	64016
-	- GA054	· GA034	-POIT
416			
417			2
	÷.		
		GA066 GA067 GA068 GA070 GA071 GA072 GA073 GA073	GA066       GA046       GA026         GA067       GA047       GA027         GA068       GA048       GA028         GA069       GA048       GA028         GA069       GA049       GA029         GA070       GA050       GA030         GA071       GA051       GA031         GA073       GA053       GA033         GA074       GA053       GA033         GA074       GA054       GA034

Lode Mining Claim Map of the **GA013** Lode Claim, attached to and made a part of the Location Notice

Map Scale: 1 ''' = 2000'

The Claim is located in: Section(s) 3, 10, T7S, R18E, G&SRM, Pinal County, Arizona.

TIE: The Location Monument of this claim is approximately 13752 feet East and 843 feet South from the NW corner of Section 8, T7S, R18E, G&SRM, Pinal County, Arizona. The claim is 1500' long x 600' wide.

Monuments are 1-1/2" x 1-1/2" x 5' wood posts projecting at least four feet above the ground. Location monuments are generally set 50' inside the North or South endline along the center of each claim unless otherwise depicted.

U

2:43

1-1

## ARIZONA NOTICE OF LOCATION (LODE CLAIM)

NOTICE IS HEREBY GIVEN THAT KENNECOTT EXPLORATION COMPANY, whose mailing address is 224 North 2200 West, Salt Lake City, Utah 84116 by its undersigned officer, makes this location of the <u>GA014 Lode Mining Claim</u>, in Pinal County, Arizona.

The general course of the claim is from the North to South, and said claim is within the:QuarterSectionTownshipRangeSE37S18ENE107S18EG&SRM, Pinal County, Arizona.Section18E

This claim is 1500 feet in length and 600 feet in width. This Notice of Location is posted on the centerline of the claim. The claim runs from the location monument on which this notice is posted 1450 feet in a northerly direction to the North end line and 50 feet in a southerly direction to the South end line. The claim boundaries are marked by six monuments, one at each corner and one at the center of each endline. The location monument on which this notice is posted is situated within Section 10, Township 7S, Range 18E, Pinal County, Arizona, G&SRM, and is approximately 14320 feet East and 793 feet South from the NW corner of Section 8, Township 7S, Range 18E, G&SRM, Pinal County, Arizona. Witness Post for S Endline is 80' NW.

The undersigned claims the ground as depicted on the map that is attached to a copy of this Notice of Location filed in the office of the County Recorder, Pinal County, Arizona.

The claim has been monumented in accordance with State and Federal law. Corner, end centers and location monuments are posts,  $1-1/2'' \times 1-1/2'' \times 5'$  projecting at least 4' above the ground.

Located, dated and posted on the ground the 9th day of November, 2015.

KENNECOTT EXPLORATION COMPANY

EBIT

By: Erik Best, its Operating Officer

2016 JAN 15 P 2: 43

2	17			0			
CAT	CATUS -		GAU/5	•GAU55	GAU35 •	GA403	CA4UU
SA7	GA104	GA086	GA076	• GA056	G403		GA401
GA175	GA105	GA087	GA077	GA057	GA03>	GA405	GA402
GATT6	GA106	GA088	GA078	GA058	• GA038	GA018	- G400,
GATT>	GA107	GA089	GA079	GA059	• GA039	GA019	G400
र्छ २	GA108	64090	GA080	GA060	GA0400	GA020	- G400
CA7 00	<sup>60</sup> GA109	GA091	GA081	GA061	• GA041	GA021	· 6400
S4720	GA110	GA092	GA082	GA062	• GA042	GA022	6A005
E4 127	GA111	GA093	GA083	GA063	• GA043	GA023	- G400
-	GA112	GA094	GA084	GA064 •	• GA044	GA024	- G400+
CAA3A	GA433	GA419 -	GA407	GA065	• GA045	GA025	GAOOD -
		GA420 -	GA408	GA066	• GA046	GA026	400g
1		G	GA409	GA067	• GA047	GA027	GAON
		427	GA410	GA068	• GA048	GA028	6A011 -
22		15	GA406	GA069	-GA0491	GA029	6A012 -
2		GA418	GA411	GA070	• GA050	GA030	GA013 -
l		GA421	GA412 •	GA071	GA051	• GA031	GROVA-
G	GA430 -	- GA422	GA413	GA072	GA052	GA032	GR015 -
A435		GA423	GA414	GA073	GA053	GA033	64016
GA098	8		GA415	GA074	GA054	GA034	- LOV
GA099		6	GA416				
GA100	1 -	- GNA26 C	GA417				2
. GA101							
C GA102	•	14			-		
- 1			_				- 15
			NI II II	х 1			
-							

Lode Mining Claim Map of the GA014 Lode Claim, attached to and made a part of the Location Notice

Map Scale: 1 ''' = 2000'

The Claim is located in: Section(s) 3, 10, T7S, R18E, G&SRM, Pinal County, Arizona.

TIE: The Location Monument of this claim is approximately 14320 feet East and 793 feet South from the NW corner of Section 8, T7S, R18E, G&SRM, Pinal County, Arizona. Witness Post for S Endline is 80' NW. The claim is 1500' long x 600' wide. 1.2

Monuments are 1-1/2" x 1-1/2" x 5' wood posts projecting at least four feet above the ground. Location monument is 100' inside the South endline along the center of the claim as depicted. Pal

5

2

111

. 3

N

When recorded return to: Kennecott Exploration Company 224 North 2200 West Salt Lake City, UT 84116 Attn: Land Department

## ARIZONA NOTICE OF LOCATION (LODE CLAIM)

NOTICE IS HEREBY GIVEN THAT KENNECOTT EXPLORATION COMPANY, whose mailing address is 224 North 2200 West, Salt Lake City, Utah 84116 by its undersigned officer, makes this location of the <u>GA015 Lode Mining Claim</u>, in Pinal County, Arizona.

The general course of the claim is from the North to South, and said claim is within the:QuarterSectionTownshipRangeSE37S18ENE107S18EG&SRM, Pinal County, Arizona.1018E

This claim is 1500 feet in length and 600 feet in width. This Notice of Location is posted on the centerline of the claim. The claim runs from the location monument on which this notice is posted 1450 feet in a northerly direction to the North end line and 50 feet in a southerly direction to the South end line. The claim boundaries are marked by six monuments, one at each corner and one at the center of each endline. The location monument on which this notice is posted within Section 10, Township 7S, Range 18E, Pinal County, Arizona, G&SRM, and is approximately 14887 feet East and 843 feet South from the NW corner of Section 8, Township 7S, Range 18E, G&SRM, Pinal County, Arizona.

The undersigned claims the ground as depicted on the map that is attached to a copy of this Notice of Location filed in the office of the County Recorder, Pinal County, Arizona.

The claim has been monumented in accordance with State and Federal law. Corner, end centers and location monuments are posts,  $1-1/2^{"} \times 1-1/2^{"} \times 5'$  projecting at least 4' above the ground.

Located, dated and posted on the ground the 9th day of November, 2015.

E Ber

By: Erik Best, its Operating Officer

G475 GA104						
	GA086	GA076	• GA056	G402	GA404	GA401
G4775 GA105	GA087	GA077	GA057	GA03>	GA405	GA402
G4776 GA106	GA088	GA078	GA058	GA038	GA018	- GA00
G477> GA107	• GA089	GA079	GA059	• GA039	GA019	6400
G4 GA108	060Y9 10	GA080	GA060	GA0400	GA020	G400
647 GA109	GA091	GA081	GA061	• GA041	GA021	- G400
G4720 GA110	GA092	GA082	GA062	• GA042	GA022	GA005 -
GA727 GA111	GA093	GA083	GA063	• GA043	GA023	- 6400°
• GA112	GA094	GA084	GA064 •	• GA044	GA024	- G400
0 GA433	GA419 🖷	GA407	GA065	• GA045	GA025	GAOO8
	GA420	GA408	GA066	• GA046	GA026	600
	G	GA409	GA067 •	• GA047	GA027	GAON
	A427	GA410	GA068	• GA048	GA028	6A011
	15	GA406	GA069	-GA049-	GA029	6A012
	GA418	GA411	GA070	• GA050	GA030	GA013
	GA421	GA412	GA071	GA051	<ul> <li>GA031</li> </ul>	GAO14.
, D GA430	GA422	GA413	GA072 •	GA052	GA032	GN015
GA431	GA423	GA414	GA073 •	• GA053	GA033	64016
CPA32 C	1	GA415	GA074	GA054	GA034	-10A
Seur .	- GNA25 G	GA416				-
1 -		GA417				2
•	GA428		faar See	1		
GA102 •	4					
		9				
		74				

Lode Mining Claim Map of the **GA015** Lode Claim, attached to and made a part of the Location Notice

Map Scale: 1 ''' = 2000'

The Claim is located in: Section(s) 3, 10, T7S, R18E, G&SRM, Pinal County, Arizona.

TIE: The Location Monument of this claim is approximately 14887 feet East and 843 feet South from the NW corner of Section 8, T7S, R18E, G&SRM, Pinal County, Arizona. The claim is 1500' long x 600' wide.

Monuments are 1-1/2" x 1-1/2" x 5' wood posts projecting at least four feet above the ground. Location monuments are generally set 50' inside the North or South endline along the center of each claim unters otherwise depicted.

HH

5

υ

2: 41

2

When recorded return to: Kennecott Exploration Company 224 North 2200 West Salt Lake City, UT 84116 Attn: Land Department

## ARIZONA NOTICE OF LOCATION (LODE CLAIM)

NOTICE IS HEREBY GIVEN THAT KENNECOTT EXPLORATION COMPANY, whose mailing address is 224 North 2200 West, Salt Lake City, Utah 84116 by its undersigned officer, makes this location of the <u>GA016 Lode Mining Claim</u>, in Pinal County, Arizona.

The general course of the claim is from the North to South, and said claim is within the:QuarterSectionTownshipRangeSE37S18ENE107S18EG&SRM, Pinal County, Arizona.Section18E

This claim is 1500 feet in length and 600 feet in width. This Notice of Location is posted on the centerline of the claim. The claim runs from the location monument on which this notice is posted 1450 feet in a northerly direction to the North end line and 50 feet in a southerly direction to the South end line. The claim boundaries are marked by six monuments, one at each corner and one at the center of each endline. The location monument on which this notice is posted is situated within Section 10, Township 7S, Range 18E, Pinal County, Arizona, G&SRM, and is approximately 15455 feet East and 843 feet South from the NW corner of Section 8, Township 7S, Range 18E, G&SRM, Pinal County, Arizona. Witness Post for NE Corner is 40' NE.

The undersigned claims the ground as depicted on the map that is attached to a copy of this Notice of Location filed in the office of the County Recorder, Pinal County, Arizona.

The claim has been monumented in accordance with State and Federal law. Corner, end centers and location monuments are posts,  $1-1/2" \times 1-1/2" \times 5'$  projecting at least 4' above the ground.

Located, dated and posted on the ground the 9th day of November, 2015.

EB

By: Erik Best, its Operating Officer

GA104			CENHEN	GAU35 •	GA403	• GA400
4	GA086	GA076	• GA056	G403	GA404	GA401
GA105	GA087	GA077	GA057	G403>	GA405	GA402
GA106	GA088	GA078	GA058	• GA038	GA018	- G400
GA107	GA089	GA079	GA059	• GA039	GA019	- 6400
	060A090	GA080	GA060	GA0400	GA020	- G400
G471 GA109	GA091	GA081	GA061	• GA041	GA021	- 640a
GA110	GA092	GA082	GA062	• GA042	GA022	GA005
GA111	GA093	GA083	GA063	• GA043	GA023	• 6400°
GA112	GA094	GA084	GA064 •	• GA044	GA024	- GA00
GA433	GA419	GA407	GA065	• GA045	GA025	GAOO8
	GA420	GA408	GA066	• GA046	GA026	400g
	G	GA409	GA067 •	• GA047	GA027	GAON
	A427	GA410	GA068	• GA048	. GA028	GAO11
19	15	GA406	GA069	GA0491	GA029	6A012
<b>.</b>	GA418	GA411	GA070	• GA050	GA030	GA013-
	GA421	GA412 •	GA071	• GA051	<ul> <li>GA031</li> </ul>	GAO14.
GA430 -	GA422	GA413	GA072 •	• GA052	GA032	GA015
GA431 -	GA423	GA414	GA073	• GA053	GA033	GAO16
64432 GA	20 64424	GA415	GA074 -	GA054	GA034	-NON
GNOS	- GRA25	GA416				
GAUS	- GRA26	GA417				2
6.				÷		
14	4					
						1

Lode Mining Claim Map of the **GA016** Lode Claim, attached to and made a part of the Location Notice

Map Scale: 1 ''' = 2000'

The Claim is located in: Section(s) 3, 10, T7S, R18E, G&SRM, Pinal County, Arizona.

TIE: The Location Monument of this claim is approximately 15455 feet East and 843 feet South from the NW corner of Section 8, T7S, R18E, G&SRM, Pinal County, Arizona. Witness Post for NE Corner is 40' **E**. The claim is 1500' long x 600' wide.

Monuments are 1-1/2" x 1-1/2" x 5' wood posts projecting at least four feet above the ground. Location monuments are generally set 50' inside the North or South endline along the center of each claim unless otherwise depicted.

173

N

When recorded return to: Kennecott Exploration Company 224 North 2200 West Salt Lake City, UT 84116 Attn: Land Department

## ARIZONA NOTICE OF LOCATION (LODE CLAIM)

NOTICE IS HEREBY GIVEN THAT KENNECOTT EXPLORATION COMPANY, whose mailing address is 224 North 2200 West, Salt Lake City, Utah 84116 by its undersigned officer, makes this location of the <u>GA017 Lode Mining Claim</u>, in Pinal County, Arizona.

The general course of the claim is from the North to South, and said claim is within the:

Quarter	Section	<u>n</u> <u>Township</u>	Range
SW	2	7S	18E
SE	3	7S	18E
NE	10	<b>7S</b>	18E
NW	11	<b>7S</b>	18E
G&SRM	Pinal County	Arizona	

G&SRM, Pinal County, Arizona.

This claim is 1500 feet in length and 600 feet in width. This Notice of Location is posted on the centerline of the claim. The claim runs from the location monument on which this notice is posted 1450 feet in a northerly direction to the North end line and 50 feet in a southerly direction to the South end line. The claim boundaries are marked by six monuments, one at each corner and one at the center of each endline. The location monument on which this notice is posted within Section 11, Township 7S, Range 18E, Pinal County, Arizona, G&SRM, and is approximately 16023 feet East and 843 feet South from the NW corner of Section 8, Township 7S, Range 18E, G&SRM, Pinal County, Arizona. Witness Post NW Corner is 40' NE.

The undersigned claims the ground as depicted on the map that is attached to a copy of this Notice of Location filed in the office of the County Recorder, Pinal County, Arizona.

The claim has been monumented in accordance with State and Federal law. Corner, end centers and location monuments are posts, 1-1/2" x 1-1/2" x 5' projecting at least 4' above the ground.

Located, dated and posted on the ground the 9th day of November, 2015.

ER-

By: Erik Best, its Operating Officer

SATIN SATUR		- GAU/5	ecaubb 8	GAU35 •	GA403 •	CA400
CAT GA104	GA086	<ul> <li>GA076</li> </ul>	• GA056	6403	GA404	• GA401
G4775 GA105	GA087	GA077	GA057	G403>	GA405	GA402
G4776 GA106	GA088	GA078	GA058	• GA038	GA018	
GA177 GA107	<ul> <li>GA089</li> </ul>	• GA079	GA059	• GA039	. GA019	
5 G4 GA108	060A0	• GA080	GA060	-GA0400	GA020	- G400
• C47 GA109	• GA091	GA081	GA061	• GA041	GA021	- 6400
64720 GA110	GA092	• GA082	GA062	• GA042	GA022	GA005
"4127 GA111	GA093	• GA083	GA063	• GA043	GA023	- G400
🛉 GA112	GA094	• GA084	GA064	• GA044	GA024	- GA00
PERAD GA433	GA419	• GA407	GA065	• GA045	GA025	6A008
	GA420	• GA408	GA066	• GA046	GA026	600
	G	• GA409	GA067	• GA047	GA027	GAON
	A427	• GA410	GA068	GA048	- GA028	GAOT -
22	15	• GA406	GA069	GA0491	GA029	GAO12
2	GA418	GA411	GA070	GA050	GA030	6A013-
	GA424	GA412	GA071	• GA051	<ul> <li>GA031</li> </ul>	GAO14.
6A430	GA422 -	GA413	GA072 -	• GA052	GA032	GA015 -
56431 56431	GA423	GA414	GA073	• GA053	GA033	64016
GA098 And 9	1	GA415	GA074	GA054	GA034	NON .
	- GNA25 GN	GA416				
	GNA26 GA	GA417				2
	•GA428			<del>,</del>		
50 GA102 •	14	)		_		
1			1			
1						

Lode Mining Claim Map of the **GA017** Lode Claim, attached to and made a part of the Location Notice

Map Scale: 1 ''' = 2000'

The Claim is located in: Section(s) 2, 3, 10, 11, T7S, R18E, G&SRM, Pinal County, Arizona.

TIE: The Location Monument of this claim is approximately 16023 feet East and 843 feet South from the NW corner of Section 8, T7S, R18E, G&SRM, Pinal County, Arizona. Witness Post NW Corner is 40' NE. The claim is 1500' long x 600' wide.

Monuments are  $1-1/2'' \ge 1-1/2'' \ge 50'$  wood posts projecting at least four feet above the ground. Location monuments are generally set 50' inside the North or South endline along the center of each claim unless otherwise depicted.

14

2: 44

## ARIZONA NOTICE OF LOCATION (LODE CLAIM)

NOTICE IS HEREBY GIVEN THAT KENNECOTT EXPLORATION COMPANY, whose mailing address is 224 North 2200 West, Salt Lake City, Utah 84116 by its undersigned officer, makes this location of the <u>GA018 Lode Mining Claim</u>, in Pinal County, Arizona.

The	general course	of the claim is f	rom the North to	South, and said cla	aim is within the:
	Quarter	Section	Township	Range	
	NW	9	75	18E	
	G&SRM, Pir	nal County, Arizo	ona.		

This claim is 1500 feet in length and 600 feet in width. This Notice of Location is posted on the centerline of the claim. The claim runs from the location monument on which this notice is posted 50 feet in a northerly direction to the North end line and 1450 feet in a southerly direction to the South end line. The claim boundaries are marked by six monuments, one at each corner and one at the center of each endline. The location monument on which this notice is posted is situated within Section 9, Township 7S, Range 18E, Pinal County, Arizona, G&SRM, and is approximately 6946 feet East and 954 feet South from the NW corner of Section 8, Township 7S, Range 18E, G&SRM, Pinal County, Arizona. Witness Post for NE Corner is 100' SE.

The undersigned claims the ground as depicted on the map that is attached to a copy of this Notice of Location filed in the office of the County Recorder, Pinal County, Arizona.

The claim has been monumented in accordance with State and Federal law. Corner, end centers and location monuments are posts,  $1-1/2" \times 1-1/2" \times 5'$  projecting at least 4' above the ground.

Located, dated and posted on the ground the 9th day of November, 2015.

**KENNECOTT EXPLORATION COMPANY** 

ERE

By: Erik Best, its Operating Officer

LY ANDONA JAN 15 P N H

AM

0

43

S

0

88

đ	-	4		2	12	12	0	- 20		6		3	0	6	6	0	0	0	6	2
	GA401	GA402	- G400	- GA00	G400	- 6400	6A005	- 6400°	- G400	-A008	6004	GAON	6A011 -	GA012 -	GA013	GAO14.	GA015 -	64016	-NOT	
- 20012 -	-	GA405	GA018	GA019	GA020	GA021	GA022	GA023	GA024	GA025	GA026	GA027	GA028	GA029	GA030	• GA031	GA032	GA033	GA034	
14AD135	G403	G403>	GA038	GA039	GA0400	GA041	GA042	GA043	GA044	GA045	GA046	GA047	GA048	GA0491	GA050	GA051	GA052	GA053	GA054	
. 8 delibert	• GA056	GA057	GA058	GA059	GA060	GA061	GA062	GA063	GA064	GA065	GA066	GA067	GA068	GA069	GA070	GA071 -	GA072 -	GA073 -	GA074 -	
GAU/5	GA076	GA077	GA078	GA079	GA080	GA081	GA082	GA083	GA084	GA407	GA408	GA409	GA410	GA406	GA411	GA412	GA413	GA414	GA415	GA416 GA417
CAURD .	GA086	GA087	GA088	• GA089	060A0	GA091	GA092	GA093	GA094	GA419 🔸	GA420 -	G	427	15	GA418 -	GA421	- GA422	GA423	3	- GA428
1/	GA104	GA105	GA106	GA107	GA108	<sup>60</sup> GA109	GA110	GA111	GA112	GA433				•			GA430 -	GA431	3PU	1090 · · · ·
20	SAT.	GA175	GATT6	GA11>	୪ 21	C47	54×20	64127	•	CAA3A				22	2		G	4435	GA098	GA099 GA101 GA101 GA102 GA102

Lode Mining Claim Map of the **GA018** Lode Claim, attached to and made a part of the Location Notice

Map Scale: 1 ''' = 2000'

The Claim is located in: Section(s) 9, T7S, R18E, G&SRM, Pinal County, Arizona.

TIE: The Location Monument of this claim is approximately 6946 feet East and 954 feet South from the NW corner of Section 8, T7S, R18E, G&SRM, Pinal County, Arizona. Witness Post for NE Corner is 100' SE. The claim is 1500' long x 600' wide.

Monuments are 1-1/2" x 1-1/2" x 5' wood posts projecting at least four feet above the ground. Location monuments are generally set 50' inside the North or South endline along the center of each claim unless otherwise depicted.

HH

D

HC

----

с С

80

0

When recorded return to: Kennecott Exploration Company 224 North 2200 West Salt Lake City, UT 84116 Attn: Land Department

# ARIZONA NOTICE OF LOCATION (LODE CLAIM)

NOTICE IS HEREBY GIVEN THAT KENNECOTT EXPLORATION COMPANY, whose mailing address is 224 North 2200 West, Salt Lake City, Utah 84116 by its undersigned officer, makes this location of the <u>GA019 Lode Mining Claim</u>, in Pinal County, Arizona.

The general course of the claim is from the North to South, and said claim is within the:QuarterSectionTownshipRangeNW97S18EG&SRM, Pinal County, Arizona.

This claim is 1500 feet in length and 600 feet in width. This Notice of Location is posted on the centerline of the claim. The claim runs from the location monument on which this notice is posted 50 feet in a northerly direction to the North end line and 1450 feet in a southerly direction to the South end line. The claim boundaries are marked by six monuments, one at each corner and one at the center of each endline. The location monument on which this notice is posted is situated within Section 9, Township 7S, Range 18E, Pinal County, Arizona, G&SRM, and is approximately 7512 feet East and 948 feet South from the NW corner of Section 8, Township 7S, Range 18E, G&SRM, Pinal County, Arizona. Witness Post for NW Corner is 100' SE. Witness Post for NE Corner is 60' SW.

The undersigned claims the ground as depicted on the map that is attached to a copy of this Notice of Location filed in the office of the County Recorder, Pinal County, Arizona.

The claim has been monumented in accordance with State and Federal law. Corner, end centers and location monuments are posts,  $1-1/2^{"} \times 1-1/2^{"} \times 5^{'}$  projecting at least 4' above the ground.

Located, dated and posted on the ground the 9th day of November, 2015.

F B.-

By: Erik Best, its Operating Officer

U N 11

đ		4					6	10				B			0				L	1 .	2				
•• (-'A4III)	GA401	GA402	G400	6400	G400	- GA00	- 500Y	- G400	- GA00	6A008	4009	GAON	GAOT -	GA012	GA013	GAO14.	CLOUS	GAO16	-POTT	The second s					
(3A403 ••		GA405 -	GA018	GA019	GA020	GA021	GA022	GA023	GA024	GA025	GA026	GA027	GA028	GA029	GA030	• GA031	GA032	GA033	GA034						
1 GAU35 •	G403	GA03>	GA038	• GA039	GA0400	• GA041	• GA042	• GA043	• GA044	• GA045	• GA046	• GA047	• GA048	GA0491	GA050	• GA051	GA052	• GA053	GA054			*			
ecauta 8	• GA056	GA057	GA058	GA059	GA060	GA061	GA062	GA063	GA064 •	GA065	GA066	GA067 •	GA068	GA069	GA070	GA071	GA072 -	GA073	GA074						
CAU/5	GA076	GA077	GA078	GA079	GA080	GA081	GA082	GA083	GA084	GA407	GA408	GA409	GA410	GA406	GA411	GA412 •	GA413	GA414	GA415	GA416	GA417				
CAUR5	GA086	GA087	GA088	GA089	060A0	• GA091	GA092	GA093	GA094	GA419	GA420	G	427	15	GA418	GA421	- GA422	GA423		-GRA25 0	- GAA26 0	GA428	14		
SATUS	GA104	GA105	GA106	GA107	GA108	<sup>6</sup> GA109	GA110	GA111	GA112	GA433							GA430 •	GA431	GPU - 860	PO-	GA100		GA102 • 1		
	GA7	GA775	G4176	G411>	र्छ 21	C4Z 60	C4120	64127		ACAA3A			2	22	2		G,	4435	Ö	Ü	0 U	G.	8 23	• 1	• 1
									Maj	o Sca	ale:	1 ‴	= 20	000'	1										

Lode Mining Claim Map of the **GA019** Lode Claim, attached to and made a part of the Location Notice

The Claim is located in: Section(s) 9, T7S, R18E, G&SRM, Pinal County, Arizona.

TIE: The Location Monument of this claim is approximately 7512 feet East and 948 feet South from the NW corner of Section 8, T7S, R18E, G&SRM, Pinal County, Arizona. Witness Post for NW Corner is 100' SE. Witness Post for NE Corner is 60' SW. The claim is 1500' long x 600' wide.

Monuments are  $1-1/2'' \times 1-1/2'' \times 5'$  wood posts projecting at least four feet above the ground. Logation monuments are generally set 50' inside the North or South endline along the center of each claim unless otherwise depicted.

HH

# ARIZONA NOTICE OF LOCATION (LODE CLAIM)

NOTICE IS HEREBY GIVEN THAT KENNECOTT EXPLORATION COMPANY, whose mailing address is 224 North 2200 West, Salt Lake City, Utah 84116 by its undersigned officer, makes this location of the <u>GA020 Lode Mining Claim</u>, in Pinal County, Arizona.

The general course of the claim is from the North to South, and said claim is within the:QuarterSectionTownshipRangeNE97S18ENW97S18EG&SRM, Pinal County, Arizona.18E

This claim is 1500 feet in length and 600 feet in width. This Notice of Location is posted on the centerline of the claim. The claim runs from the location monument on which this notice is posted 50 feet in a northerly direction to the North end line and 1450 feet in a southerly direction to the South end line. The claim boundaries are marked by six monuments, one at each corner and one at the center of each endline. The location monument on which this notice is posted is situated within Section 9, Township 7S, Range 18E, Pinal County, Arizona, G&SRM, and is approximately 8079 feet East and 948 feet South from the NW corner of Section 8, Township 7S, Range 18E, G&SRM, Pinal County, Arizona. Witness Post for NW Corner is 60' SW.

The undersigned claims the ground as depicted on the map that is attached to a copy of this Notice of Location filed in the office of the County Recorder, Pinal County, Arizona.

The claim has been monumented in accordance with State and Federal law. Corner, end centers and location monuments are posts,  $1-1/2^{"} \times 1-1/2^{"} \times 5'$  projecting at least 4' above the ground.

Located, dated and posted on the ground the 9th day of November, 2015.

**KENNECOTT EXPLORATION COMPANY** 

F R-

By: Erik Best, its Operating Officer

2016 JAN 15 P 2: 45

01.9261.4

Æ		-	4	0	0	10	6	6	0		0	1	3	6	G	G	6	0	6	1	the local division in	2				
	•• GA400	GA401	GA402	6400	6400	G400	6400	- c0049	G400	6400	6A008	6004	GAON	GAO11	64012	GAO13	GAO14	CLOVO	64016	A011						
	GA403 🕶		GA405 -	GA018	GA019	GA020	GA021	GA022	GA023	GA024	GA025	GA026	GA027	GA028	GA029	GA030	• GA031	GA032	GA033	GA034						
	GA035 •	G403	GAO3>	GA038	• GA039	GA0400	• GA041	• GA042	• GA043	• GA044	• GA045	• GA046	• GA047	• GA048	GA0491	GA050	GA051	GA052	GA053	GA054						
α	<b>GAU55</b>	• GA056	GA057	GA058	GA059	GA060	GA061	GA062	GA063	GA064	GA065	GA066	GA067	GA068	GA069	GA070	GA071	GA072	GA073	GA074						
	GAU75	GA076	GA077	GA078	GA079	GA080	GA081	GA082	GA083	GA084	GA407	GA408	GA409	GA410	GA406	GA411	GA412 •	GA413	GA414	GA415	GA416	GA417		1 1		
	CRURET	GA086	GA087	GA088	• GA089	0604090	GA091	GA092	GA093	GA094	GA419	GA420	G	427	15	GA418	GA421	GA422	GA423		- GNA25					
17	Ц.	GA104	GA105	GA106	GA107	GA108	<sup>6</sup> GA109	GA110	GA111		GA433					•-		GA430 -	GA431	GRU	e ou	1 -		02 • 14		
20	TAP	81	6475	64776	GATT>	8 21	SAZ 60	S413	421	•	CAA3A				22	)	L	G,	9435	GA098	GA099	GA100	GA101	C GA102	1 -	

Lode Mining Claim Map of the **GA020** Lode Claim, attached to and made a part of the Location Notice

Map Scale: 1 ''' = 2000'

The Claim is located in: Section(s) 9, T7S, R18E, G&SRM, Pinal County, Arizona.

TIE: The Location Monument of this claim is approximately 8079 feet East and 948 feet South from the NW corner of Section 8, T7S, R18E, G&SRM, Pinal County, Arizona. Witness Post for NW Corner is 60' SW. The claim is 1500' long x 600' wide.

Monuments are  $1-1/2'' \times 1-1/2'' \times 5'$  wood posts projecting at least four feet above the ground. Location monuments are generally set 50' inside the North or South endline along the center of each claim unless otherwise depicted.

P 2: 45

When recorded return to: Kennecott Exploration Company 224 North 2200 West Salt Lake City, UT 84116 Attn: Land Department

# ARIZONA NOTICE OF LOCATION (LODE CLAIM)

NOTICE IS HEREBY GIVEN THAT KENNECOTT EXPLORATION COMPANY, whose mailing address is 224 North 2200 West, Salt Lake City, Utah 84116 by its undersigned officer, makes this location of the <u>GA021 Lode Mining Claim</u>, in Pinal County, Arizona.

The general course of the claim is from the North to South, and said claim is within the:QuarterSectionTownshipRangeNE97S18EG&SRM, Pinal County, Arizona.

This claim is 1500 feet in length and 600 feet in width. This Notice of Location is posted on the centerline of the claim. The claim runs from the location monument on which this notice is posted 50 feet in a northerly direction to the North end line and 1450 feet in a southerly direction to the South end line. The claim boundaries are marked by six monuments, one at each corner and one at the center of each endline. The location monument on which this notice is posted is situated within Section 9, Township 7S, Range 18E, Pinal County, Arizona, G&SRM, and is approximately 8647 feet East and 948 feet South from the NW corner of Section 8, Township 7S, Range 18E, G&SRM, Pinal County, Arizona.

The undersigned claims the ground as depicted on the map that is attached to a copy of this Notice of Location filed in the office of the County Recorder, Pinal County, Arizona.

The claim has been monumented in accordance with State and Federal law. Corner, end centers and location monuments are posts,  $1-1/2^{"} \times 1-1/2^{"} \times 5^{'}$  projecting at least 4' above the ground.

Located, dated and posted on the ground the 9th day of November, 2015.

**KENNECOTT EXPLORATION COMPANY** 

ERSE

By: Erik Best, its Operating Officer

4	10	A	8	200	200	0	GP	00	0	GP		3	G	GP	GP	<u>e</u>	G	G	E	2
	GA401	GA402	6400	G400	G400	6400	64005	6400	G400	6A008	6004	GNOT	6A011	GAO12	GA013	GAOTA	GAO15	64016	-P011	Ĺ
- 244113		GA405 -	GA018	GA019	- GA020	- GA021	GA022	GA023	GA024	GA025	GA026	GA027	GA028	GA029	GA030	• GA031	GA032 •	GA033	GA034	
1-120135	G402	G403>	GA038	• GA039	•GA0400	<ul> <li>GA041</li> </ul>	• GA042	• GA043	• GA044	• GA045	• GA046	• GA047	• GA048	-GA0491	• GA050	• GA051	GA052	GA053	GA054	7
8 44155	• GA056	GA057	GA058	GA059	GA060	GA061 •	GA062	GA063	GA064 -	GA065	GA066	GA067	GA068	GA069	GA070	GA071	GA072	GA073	GA074	
13AU75	GA076	GA077	GA078	GA079	GA080	GA081	GA082	GA083	GA084	GA407	GA408	GA409	GA410	GA406	GA411	GA412 •	GA413	GA414	GA415	GA416 GA417
	GA086	GA087	GA088	GA089	060A0	GA091	GA092	GA093	GA094	GA419 😁	GA420	G	427	15	GA418 -	GA421	• GA422	GA423		Graze Graze
1 (GATU3	GA104	GA105	• GA106	GA107	GA108	G4 2 GA109	GA110	GA111	GA112	GA433							GA430 -	GA431	GPU 86	600 € 6049 96049 00 € 6049 02 • 14
201	G47	G4175	64776	6477>	र्छ 21	C4 Z	C4120	12/12		ACAA3A				22	2	L.	G,	1 <sub>435</sub>	GA098	GA099 GA100 GA101 GA101 GA102

Lode Mining Claim Map of the **GA021** Lode Claim, attached to and made a part of the Location Notice

Map Scale: 1 ''' = 2000'

The Claim is located in: Section(s) 9, T7S, R18E, G&SRM, Pinal County, Arizona.

TIE: The Location Monument of this claim is approximately 8647 feet East and 948 feet South from the NW corner of Section 8, T7S, R18E, G&SRM, Pinal County, Arizona. The claim is 1500' long x 600' wide.

Monuments are  $1-1/2'' \times 1-1/2'' \times 5'$  wood posts projecting at least four feet above the ground. Location monuments are generally set 50' inside the North or South endline along the center of each claim unless otherwise depicted.

5

2: 45

1 4

# ARIZONA NOTICE OF LOCATION (LODE CLAIM)

NOTICE IS HEREBY GIVEN THAT KENNECOTT EXPLORATION COMPANY, whose mailing address is 224 North 2200 West, Salt Lake City, Utah 84116 by its undersigned officer, makes this location of the <u>GA022 Lode Mining Claim</u>, in Pinal County, Arizona.

The general course of the claim is from the North to South, and said claim is within the:QuarterSectionTownshipRangeNE97S18EG&SRM, Pinal County, Arizona.

This claim is 1500 feet in length and 600 feet in width. This Notice of Location is posted on the centerline of the claim. The claim runs from the location monument on which this notice is posted 50 feet in a northerly direction to the North end line and 1450 feet in a southerly direction to the South end line. The claim boundaries are marked by six monuments, one at each corner and one at the center of each endline. The location monument on which this notice is posted is situated within Section 9, Township 7S, Range 18E, Pinal County, Arizona, G&SRM, and is approximately 9214 feet East and 948 feet South from the NW corner of Section 8, Township 7S, Range 18E, G&SRM, Pinal County, Arizona.

The undersigned claims the ground as depicted on the map that is attached to a copy of this Notice of Location filed in the office of the County Recorder, Pinal County, Arizona.

The claim has been monumented in accordance with State and Federal law. Corner, end centers and location monuments are posts,  $1-1/2'' \times 1-1/2'' \times 5'$  projecting at least 4' above the ground.

Located, dated and posted on the ground the 9th day of November, 2015.

EB

By: Erik Best, its Operating Officer

U 2

$S_{q_{1}}$ GA104       GA086 $S_{q_{1}}$ GA105       GA087 $S_{q_{1}}$ GA105       GA088 $S_{q_{1}}$ GA106       GA088 $S_{q_{1}}$ GA106       GA089 $S_{q_{1}}$ GA107       GA089 $S_{q_{1}}$ GA108 $\overline{O}_{1}$ $S_{q_{1}}$ GA109       GA090 $S_{q_{1}}$ GA109       GA091 $S_{q_{1}}$ GA110       GA093 $S_{q_{1}}$ GA110       GA093 $S_{q_{1}}$ GA111       GA093 $S_{q_{1}}$ GA111       GA093 $S_{q_{1}}$ GA113       GA093 $S_{q_{1}}$ GA113       GA093 $S_{q_{1}}$ GA133       GA19 $S_{q_{2}}$ GA133       GA19	GA076 GA077 GA078 GA078 GA080 GA081 GA082 GA083 GA083	GA056 GA057 GA058 GA059 GA060	G403		<ul> <li>GA401</li> </ul>
GA105 GA107 GA107 GA108 GA108 GA110 GA110 GA111 GA112 GA133 GA433		GA057 GA058 GA059 GA059	G403>		
GA106 GA107 GA108 GA109 GA110 GA111 GA112 GA133 GA133		GA058 GA059 GA060		GA405	GA402
GA107 GA108 GA109 GA110 GA111 GA112 GA133 GA133		GA059	• GA038	GA018	- GA00
GA108 GA109 GA110 GA111 GA112 GA433		GA060 -	• GA039	GA019	- G400
GA109 GA110 GA111 GA112 GA433			GA0400	GA020	G400
GA110 - GA111 - GA112 - GA433 - GA433 - GA433	3 8 8	GA061	• GA041	GA021	- 6400
GA111 GA112 GA433	1 1	GA062	• GA042	GA022	GA005
GA112 GA433	-1	GA063	• GA043	GA023	• G400
GA433	-	GA064	<ul> <li>GA044</li> </ul>	GA024	- G400
GA420	<ul> <li>GA407</li> </ul>	GA065	• GA045	GA025	GAOO8
	<ul> <li>GA408</li> </ul>	GA066	• GA046	GA026	600
	GA409	GA067	• GA047	GA027	GAON.
	014410	GA068	GA048	GA028	6A011
15	• GA406	GA069	GA0491	GA029	6A012
	<ul> <li>GA411</li> </ul>	GA070	GA050	GA030	GAON3
GA42M	<ul> <li>GA412</li> </ul>	GA071	GA051	• GA031	GAO14
GA430 - 72 HAD	<ul> <li>GA413</li> </ul>	GA072	GA052	GA032	CLOV9
6431 - GA431	GA414	GA073	• GA053	GA033	GAO16
GPV 86	GA415	GA074	GA054	GA034	-A011
500 ·	<ul> <li>GA416</li> </ul>				
GA09.	<ul> <li>GA417</li> </ul>				2
-			÷		
GA102 • 14					

Lode Mining Claim Map of the **GA022** Lode Claim, attached to and made a part of the Location Notice

Map Scale: 1 ''' = 2000'

The Claim is located in: Section(s) 9, T7S, R18E, G&SRM, Pinal County, Arizona.

TIE: The Location Monument of this claim is approximately 9214 feet East and 948 feet South from the NW corner of Section 8, T7S, R18E, G&SRM, Pinal County, Arizona. The claim is 1500' long x 600' wide.

Monuments are 1-1/2" x 1-1/2" x 5' wood posts projecting at least four feet above the ground. Location monuments are generally set 50' inside the North or South endline along the center of each claim unress otherwise depicted.

14

2: 45

D

w

When recorded return to: Kennecott Exploration Company 224 North 2200 West Salt Lake City, UT 84116 Attn: Land Department

# ARIZONA NOTICE OF LOCATION (LODE CLAIM)

NOTICE IS HEREBY GIVEN THAT KENNECOTT EXPLORATION COMPANY, whose mailing address is 224 North 2200 West, Salt Lake City, Utah 84116 by its undersigned officer, makes this location of the <u>GA023 Lode Mining Claim</u>, in Pinal County, Arizona.

The g	eneral course	of the claim is f	rom the North to	South, and said claim is within the:
	Quarter	Section	Township	Range
	NE	9	<b>7</b> S	18E
	G&SRM, Pir	nal County, Arizo	ona.	

This claim is 1500 feet in length and 600 feet in width. This Notice of Location is posted on the centerline of the claim. The claim runs from the location monument on which this notice is posted 50 feet in a northerly direction to the North end line and 1450 feet in a southerly direction to the South end line. The claim boundaries are marked by six monuments, one at each corner and one at the center of each endline. The location monument on which this notice is posted is situated within Section 9, Township 7S, Range 18E, Pinal County, Arizona, G&SRM, and is approximately 9782 feet East and 948 feet South from the NW corner of Section 8, Township 7S, Range 18E, G&SRM, Pinal County, Arizona. Witness Post for S Endline is 50' W.

The undersigned claims the ground as depicted on the map that is attached to a copy of this Notice of Location filed in the office of the County Recorder, Pinal County, Arizona.

The claim has been monumented in accordance with State and Federal law. Corner, end centers and location monuments are posts,  $1-1/2^{"} \times 1-1/2^{"} \times 5'$  projecting at least 4' above the ground.

Located, dated and posted on the ground the 9th day of November, 2015.

**KENNECOTT EXPLORATION COMPANY** 

E B-

By: Erik Best, its Operating Officer

2016 JAN 15 P 2: 45

E	T	1			1	1	1	1	1			8	1	1		-	T	1	1	1	2					_
	GA401	GA402	- G400	- G400	G400	- 6400	64005	G400	- G400	6A008	600		GAOT	GA012	GA013	GAONA	GA015	GAOTE	A011	and the second party of the local division o						
(-AAI13	GA404	GA405 -	GA018	GA019	GA020	GA021	GA022	GA023	GA024	GA025	GA026	GA027	GA028	GA029	GA030	GA031	GA032	GA033	GA034							
15AU35 ●	G403	G403>	• GA038	• GA039	GA0400	• GA041	GA042	GA043	GA044	GA045	GA046	GA047	GA048	GA0491	GA050	GA051	GA052	GA053	GA054	7						1
GAUED 8	• GA056	GA057	GA058	GA059	GA060	GA061	GA062	GA063	GA064	GA065	GA066	GA067	GA068	GA069	GA070	GA071	GA072	GA073	GA074							
CAU/5	GA076	GA077	GA078	GA079	GA080	GA081	GA082	GA083	GA084	GA407	GA408	GA409	GA410	GA406	GA411	GA412 •	GA413	GA 414	GA415	GA416	GA417		v			
	GA086	GA087	GA088	• GA089	GA090	GA091	GA092	GA093	GA094 -	GA419 -	GA420	G	427	15	GA418	GA421	- GA422	GA423		- GRA25 (		GA428	14		a.	
	CA104	CA105	5 GA106	GA107	GA108	<sup>2</sup> GA109	GA110	GA111	<ul> <li>GA112</li> </ul>	GA433				•			GA430 -	GA431	Ghn € 860	e out		1	GA102 • 1			
1     1 <td>Ö</td> <td>0</td> <td>ð</td> <td>0 23</td> <td></td> <td></td> <td></td>											Ö	0	ð	0 23												
Map Scale: 1 ''' = 2000' N																										

# Lode Mining Claim Map of the **GA023** Lode Claim, attached to and made a part of the Location Notice

The Claim is located in: Section(s) 9, T7S, R18E, G&SRM, Pinal County, Arizona.

TIE: The Location Monument of this claim is approximately 9782 feet East and 948 feet South from the NW corner of Section 8, T7S, R18E, G&SRM, Pinal County, Arizona. Witness Post for S Endline is 50' W. The claim is 1500' long x 600' wide.

Monuments are  $1-1/2" \times 1-1/2" \times 5'$  wood posts projecting at least four feet above the ground. Location monuments are generally set 50' inside the North or South endline along the center of each claim unless otherwise depicted.

5

5 7 7

5

14

#### ARIZONA NOTICE OF LOCATION (LODE CLAIM)

NOTICE IS HEREBY GIVEN THAT KENNECOTT EXPLORATION COMPANY, whose mailing address is 224 North 2200 West, Salt Lake City, Utah 84116 by its undersigned officer, makes this location of the <u>GA024 Lode Mining Claim</u>, in Pinal County, Arizona.

0	uarter	Section	Township	Range
	darter	occuon	Township	Mange
N	E	9	7S	18E

This claim is 1500 feet in length and 600 feet in width. This Notice of Location is posted on the centerline of the claim. The claim runs from the location monument on which this notice is posted 50 feet in a northerly direction to the North end line and 1450 feet in a southerly direction to the South end line. The claim boundaries are marked by six monuments, one at each corner and one at the center of each endline. The location monument on which this notice is posted is situated within Section 9, Township 7S, Range 18E, Pinal County, Arizona, G&SRM, and is approximately 10349 feet East and 948 feet South from the NW corner of Section 8, Township 7S, Range 18E, G&SRM, Pinal County, Arizona.

The undersigned claims the ground as depicted on the map that is attached to a copy of this Notice of Location filed in the office of the County Recorder, Pinal County, Arizona.

The claim has been monumented in accordance with State and Federal law. Corner, end centers and location monuments are posts,  $1-1/2^{"} \times 1-1/2^{"} \times 5^{'}$  projecting at least 4' above the ground.

Located, dated and posted on the ground the 9th day of November, 2015.

E Bar

By: Erik Best, its Operating Officer

U N E

त	1	1	T		1	1	1	1		1	1	8	1	1	1	1	1	1		1	2	-			
	GA401	GA402	- G400	6400	- G400	- 6400	6A005	- G400	6400	6A008	600	GAON	64011	6A012	GA013	GAO14.	GA015	GA016	PON1						
- 20403 -		GA405	GA018	GA019	GA020	GA021	GA022	GA023	GA024	GA025	GA026	GA027	GA028	GA029	GA030	GA031	GA032	GA033	GA034						
140135 •		G403>	• GA038	• GA039	GA0400	• GA041	• GA042	• GA043	• GA044	GA045	GA046	• GA047	• GA048	GA0491	• GA050	• GA051	• GA052	GA053	GA054			<del>,</del>			
8 deline	GA056	GA057	GA058	GA059 •	GA060	GA061	GA062	GA063	GA064 •	GA065	GA066	GA067	GA068	GA069	GA070	GA071	GA072	GA073	GA074					r	
6711751	GA076	GA077	GA078	GA079	GA080	GA081	GA082	GA083	GA084	GA407	GA408	GA409	GA410	GA406	GA411	GA412 •	GA413	GA414	GA415	GA416	GA417	-			2. 2.
15AUX5	GA086	GA087	GA088	GA089	06 GA090	GA091	GA092	GA093	GA094	GA419 🔸	GA420	G	427	15	GA418	GA421	GA422	GA423	20 GA424	-GRA25	- GRA26	•GA428	4		
17	Ŭ	GA105	• GA106	GA107	GA108	G4 2 GA109	GA110	GA111	• GA112	• GA433							GA430 •	GA431	Gh~ 86	- POge	1	•	• 1		
20	GA 7	GATTS	GATT6	GA11>	୫ 21	SAZ 0	64/20	64127		CAA3A				22	2		G	4435	GA	GAI	GA		CQ105		
										Мар	) Sca	ale:	1 ‴	= 20	00'	A									

Lode Mining Claim Map of the **GA024** Lode Claim, attached to and made a part of the Location Notice

The Claim is located in: Section(s) 9, T7S, R18E, G&SRM, Pinal County, Arizona.

TIE: The Location Monument of this claim is approximately 10349 feet East and 948 feet South from the NW corner of Section 8, T7S, R18E, G&SRM, Pinal County, Arizona. The claim is 1500' long x 600' wide.

Monuments are  $1-1/2'' \times 1-1/2'' \times 5'$  wood posts projecting at least four feet above the ground. Logition monuments are generally set 50' inside the North or South endline along the center of each claim unless otherwise depicted.

υ

2: 45

. 1 4

# ARIZONA NOTICE OF LOCATION (LODE CLAIM)

NOTICE IS HEREBY GIVEN THAT KENNECOTT EXPLORATION COMPANY, whose mailing address is 224 North 2200 West, Salt Lake City, Utah 84116 by its undersigned officer, makes this location of the <u>GA025 Lode Mining Claim</u>, in Pinal County, Arizona.

The	e general course	of the claim is f	rom the North to	South, and said claim is within the:
	Quarter	Section	Township	Range
	NW	10	<b>7</b> S	18E
	G&SRM, Pir	al County, Arize	ona.	

This claim is 1500 feet in length and 600 feet in width. This Notice of Location is posted on the centerline of the claim. The claim runs from the location monument on which this notice is posted 50 feet in a northerly direction to the North end line and 1450 feet in a southerly direction to the South end line. The claim boundaries are marked by six monuments, one at each corner and one at the center of each endline. The location monument on which this notice is posted is situated within Section 10, Township 7S, Range 18E, Pinal County, Arizona, G&SRM, and is approximately 10917 feet East and 948 feet South from the NW corner of Section 8, Township 7S, Range 18E, G&SRM, Pinal County, Arizona.

The undersigned claims the ground as depicted on the map that is attached to a copy of this Notice of Location filed in the office of the County Recorder, Pinal County, Arizona.

The claim has been monumented in accordance with State and Federal law. Corner, end centers and location monuments are posts,  $1-1/2^{"} \times 1-1/2^{"} \times 5'$  projecting at least 4' above the ground.

Located, dated and posted on the ground the 9th day of November, 2015.

#### **KENNECOTT EXPLORATION COMPANY**

EDA

By: Erik Best, its Operating Officer

2016 JAN 15 P 2: 45

CA400	GA401	GA402	G400	G400	G400	GAOON	64005	G4006	G400+	6A008	9009	GRONG	GA011	6A012	6A013	GAO14.	6A015	64016	C AOT	2				
GA403 🖷		GA405	GA018	GA019	GA020	GA021	GA022	GA023	GA024	GA025	GA026	GA027	GA028	GA029	GA030	<ul> <li>GA031</li> </ul>	GA032	GA033	GA034				1	
1 GAU35 +		GAU3>	GA038	• GA039	GA0400	• GA041	• GA042	• GA043	• GA044	• GA045	• GA046	• GA047	• GA048	-GA0491	• GA050	<ul> <li>GA051</li> </ul>	- GA052	<ul> <li>GA053</li> </ul>	• GA054			4		
B CEAUSS	• GA056	GA057	GA058	GA059	GA060	GA061	GA062 •	GA063	GA064 •	GA065	GA066	GA067 •	GA068	GA069	GA070	GA071	GA072 •	GA073 •	GA074					
GAU75	GA076	GA077	GA078	GA079	GA080	GA081	GA082	• GA083	GA084	GA407	GA408	GA409	GA410	• GA406	GA411	GA412	GA413	GA414	GA415		GA417			
CAUR5	GA086	GA087	GA088	GA089	10 GA090	GA091	GA092	GA093	GA094	GA419	GA420 -	G	A427	15	GA418	GA42M	GA422	GA423	9	GNA25 C	GAA26 0	•GA428	14	
17 12	GA104	GA105	GA106	GA107	GA108	GA109	GA110	GA111	GA112	GA433							GA430 -	GA431	Chan 600	000 PO	GA100	1	GA102 • 1	
20	CA7	GATTS	GATT6	CATT>	2	Cq 10	C4720	GA 127		CAA3A				2:	2		G	A435	e P	GA	GA.	GA101	8 23	
									Ma	p Sc	ale:	1 ‴	= 2	000'	. /	N								

Lode Mining Claim Map of the **GA025** Lode Claim, attached to and made a part of the Location Notice

The Claim is located in: Section(s) 10, T7S, R18E, G&SRM, Pinal County, Arizona.

TIE: The Location Monument of this claim is approximately 10917 feet East and 948 feet South from the NW corner of Section 8, T7S, R18E, G&SRM, Pinal County, Arizona. The claim is 1500' long x 600' wide.

Monuments are  $1-1/2'' \times 1-1/2'' \times 5'$  wood posts projecting at least four feet above the ground. Location monuments are generally set 50' inside the North or South endline along the center of each claim unless otherwise depicted.

# ARIZONA NOTICE OF LOCATION (LODE CLAIM)

NOTICE IS HEREBY GIVEN THAT KENNECOTT EXPLORATION COMPANY, whose mailing address is 224 North 2200 West, Salt Lake City, Utah 84116 by its undersigned officer, makes this location of the <u>GA026 Lode Mining Claim</u>, in Pinal County, Arizona.

Quarter	Section	Township	Range
NW	10	<b>7</b> S	18E

This claim is 1500 feet in length and 600 feet in width. This Notice of Location is posted on the centerline of the claim. The claim runs from the location monument on which this notice is posted 50 feet in a northerly direction to the North end line and 1450 feet in a southerly direction to the South end line. The claim boundaries are marked by six monuments, one at each corner and one at the center of each endline. The location monument on which this notice is posted is situated within Section 10, Township 7S, Range 18E, Pinal County, Arizona, G&SRM, and is approximately 11485 feet East and 948 feet South from the NW corner of Section 8, Township 7S, Range 18E, G&SRM, Pinal County, Arizona. Witness Post for SE Corner is 300' W.

The undersigned claims the ground as depicted on the map that is attached to a copy of this Notice of Location filed in the office of the County Recorder, Pinal County, Arizona.

The claim has been monumented in accordance with State and Federal law. Corner, end centers and location monuments are posts,  $1-1/2^{"} \times 1-1/2^{"} \times 5'$  projecting at least 4' above the ground.

Located, dated and posted on the ground the 9th day of November, 2015.

**KENNECOTT EXPLORATION COMPANY** 

FB

By: Erik Best, its Operating Officer

5 υ N E

A	1	1	1	T	1	1	1	1		1	1	2	1					1	1	1 ,	>			
the catalon de	GA401	GA402	- G400	6400	G400	- 6400	6A005	G400	- G400	6A008	4009	GAON	GA011	6A012	GA013	GAO1A.	GA015	64016	NO11					
		GA405 -	GA018	GA019	GA020	GA021	GA022	GA023	GA024	GA025	GA026	GA027	GA028	GA029	GA030	GA031	GA032	GA033	GA034					
● GEN135 ●	G403	GA03>	• GA038	• GA039	GA0400	GA041	• GA042	• GA043	GA044	GA045	GA046	GA047	GA048	GA0491	GA050	GA051	GA052	GA053	GA054			11		
141155 8	GA056	GA057	GA058	GA059	GA060	GA061	GA062	GA063	GA064	GA065	GA066	GA067	GA068	GA069	GA070	GA071	GA072 -	GA073	GA074					
134075	GA076	GA077	GA078	GA079	GA080	GA081	GA082	GA083	GA084	GA407	GA408	GA409	GA410	GA406	GA411	GA412 •	GA413	GA414	GA415	GA416	GA417			
(5AU85	GA086	GA087	GA088	GA089	10 GA090	GA091	GA092	GA093	GA094	GA419	GA420	G	4427	15	GA418	GA421	GA422	GA423	9	- GRA25	- GRA26	•GA428	t	
17		GA105	GA106	GA107	GA108	GA109	GA110	GA111	GA112	GA433				1			GA430 -	GA431	Chan 60	Seo V			• 102	
20	GA ,	G4175	CATT6	G417>	32	C47 0	C445	GA 127	-8	CAA3A				22	2		G	A435	GA098	GA099	GA100		C GA102	
			×						Ma	p Sc	ale:	1 ""	= 2	000	, /	N								

Lode Mining Claim Map of the **GA026** Lode Claim, attached to and made a part of the Location Notice

The Claim is located in: Section(s) 10, T7S, R18E, G&SRM, Pinal County, Arizona.

TIE: The Location Monument of this claim is approximately 11485 feet East and 948 feet South from the NW corner of Section 8, T7S, R18E, G&SRM, Pinal County, Arizona. Witness Post for SE Corner is 300' W. The claim is 1500' long x 600' wide.

Monuments are  $1-1/2'' \ge 1-1/2'' \ge 50'$  inside the North or South endline along the center of each claim unless otherwise depicted.

N

E

AMC 43599

U

N

E

11

When recorded return to: Kennecott Exploration Company 224 North 2200 West Salt Lake City, UT 84116 Attn: Land Department

#### ARIZONA NOTICE OF LOCATION (LODE CLAIM)

NOTICE IS HEREBY GIVEN THAT KENNECOTT EXPLORATION COMPANY, whose mailing address is 224 North 2200 West, Salt Lake City, Utah 84116 by its undersigned officer, makes this location of the <u>GA027 Lode Mining Claim</u>, in Pinal County, Arizona.

The general course	of the claim is f	rom the North to	South, and said claim is within the:
Quarter	Section	Township	Range
NW	10	75	18E
G&SRM, Pin	al County, Arizo	ona.	

This claim is 1500 feet in length and 600 feet in width. This Notice of Location is posted on the centerline of the claim. The claim runs from the location monument on which this notice is posted 50 feet in a northerly direction to the North end line and 1450 feet in a southerly direction to the South end line. The claim boundaries are marked by six monuments, one at each corner and one at the center of each endline. The location monument on which this notice is posted is situated within Section 10, Township 7S, Range 18E, Pinal County, Arizona, G&SRM, and is approximately 12052 feet East and 948 feet South from the NW corner of Section 8, Township 7S, Range 18E, G&SRM, Pinal County, Arizona. Witness Post for SE Corner is 850' W. Witness Post for SW Corner is 300' W. Witness Post for S Endline is 575' W.

The undersigned claims the ground as depicted on the map that is attached to a copy of this Notice of Location filed in the office of the County Recorder, Pinal County, Arizona.

The claim has been monumented in accordance with State and Federal law. Corner, end centers and location monuments are posts,  $1-1/2^{"} \times 1-1/2^{"} \times 5^{'}$  projecting at least 4' above the ground.

Located, dated and posted on the ground the 9th day of November, 2015.

FD

By: Erik Best, its Operating Officer

$S_{q_{7}}$ GA104 $S_{q_{7}}$ GA105 $S_{q_{7}}$ GA105 $S_{q_{7}}$ GA107 $S_{q_{7}}$ GA107 $S_{q_{7}}$ GA108 $S_{q_{7}}$ GA109 $S_{q_{7}}$ GA109 $S_{q_{7}}$ GA110 $S_{q_{7}}$ GA110		GA076	• GA056	GAL	GA404	10401
وماری مربزی (A105 مربزی (A105 مربزی (A108 مربزی (A108 مربزی (A108 مربزی (A108 مربزی (A110	•			~~034	-	
G476 GA106 G4775 GA107 G4775 GA108 G4775 GA108 G472 GA110 G475 GA110		GA077	GA057	G403>	GA405	GA402
64775 GA107 2 GA 64108 • 6476 GA109 6475 GA110 6475 GA111	GA088	GA078	GA058	GA038	GA018	G400
• CA 6A108 • CA 6A109 CA 6A110 CA 5 6A110	• GA089	GA079	GA059	• GA039	GA019	G400
G472 GA109	06040	GA080	GA060	GA0400	GA020	- G400
2	• GA091	GA081	GA061	GA041	GA021	· GAOQ
	GA092	GA082	GA062	GA042	GA022	62005
	GA093	GA083	GA063	GA043	GA023	- GA00
🛉 GA112	GA094	GA084	GA064	• GA044	GA024	- G400
ACAND GA433	GA419 😁	GA407	GA065	GA045	GA025	6A008
	GA420	GA408	GA066	GA046	GA026	6005
	G	GA409	GA067 •	GA047	GA027	GAON
	427	GA410	GA068	GA048	GA028	GAOT -
22	 15	GA406	GA069	GA0491	GA029	6A012
7	GA418	GA411	GA070	GA050	GA030	GA013
	GA421	GA412 •	GA071 •	GA051	<ul> <li>GA031</li> </ul>	GAO14
GA430	GA422 •	GA413	GA072 •	GA052	GA032	GA015
CA31	• GA423 •	GA414	GA073 •	GA053	GA033	64016
8		GA415	GA074	GA054	GA034	- LOV
	GAA25 GN	GA416	a S			
GA100	GAA26 GA	GA417				2
GA101 •			10 11	÷		
5 GA102 •	14					
						Ŀ
						2 2 2

Lode Mining Claim Map of the **GA027** Lode Claim, attached to and made a part of the Location Notice

Map Scale: 1 ''' = 2000'

The Claim is located in: Section(s) 10, T7S, R18E, G&SRM, Pinal County, Arizona.

TIE: The Location Monument of this claim is approximately 12052 feet East and 948 feet South from the NW corner of Section 8, T7S, R18E, G&SRM, Pinal County, Arizona. Witness Post for SE Corner is 850 W. Witness Post for SW Corner is 300' W. Witness Post for S Endline is 575' W. The claim is 1500' long x 600' wide

Monuments are  $1-1/2" \ge 1-1/2" \ge 5"$  wood posts projecting at least four feet above the ground. Location monuments are generally set 50' inside the North or South endline along the center of each claim unless otherwise depicted.

in

AMC

----

w

599

00

2015

JAN

2:46

When recorded return to: Kennecott Exploration Company 224 North 2200 West Salt Lake City, UT 84116 Attn: Land Department

#### ARIZONA NOTICE OF LOCATION (LODE CLAIM)

NOTICE IS HEREBY GIVEN THAT KENNECOTT EXPLORATION COMPANY, whose mailing address is 224 North 2200 West, Salt Lake City, Utah 84116 by its undersigned officer, makes this location of the GA028 Lode Mining Claim, in Pinal County, Arizona.

The	e general course	of the claim is f	rom the North to	South, and said clair	n is within the:
	Quarter	Section	Township	Range	
	NW	10	75	18E	
	G&SRM, Pir	al County, Arize	ona.		

This claim is 1500 feet in length and 600 feet in width. This Notice of Location is posted on the centerline of the claim. The claim runs from the location monument on which this notice is posted 50 feet in a northerly direction to the North end line and 1450 feet in a southerly direction to the South end line. The claim boundaries are marked by six monuments, one at each corner and one at the center of each endline. The location monument on which this notice is posted is situated within Section 10, Township 7S, Range 18E, Pinal County, Arizona, G&SRM, and is approximately 12620 feet East and 948 feet South from the NW corner of Section 8, Township 7S, Range 18E, G&SRM, Pinal County, Arizona. Witness Post for SW Corner is 850' W. Witness Post for SE Corner is 1400' W. Witness Post for S Endline is 1175' W.

The undersigned claims the ground as depicted on the map that is attached to a copy of this Notice of Location filed in the office of the County Recorder, Pinal County, Arizona.

The claim has been monumented in accordance with State and Federal law. Corner, end centers and location monuments are posts,  $1-1/2^{"} \times 1-1/2^{"} \times 5'$  projecting at least 4' above the ground.

Located, dated and posted on the ground the 9th day of November, 2015.

E ES.

By: Erik Best, its Operating Officer

GATH CATUS	<ul> <li>CAU85</li> </ul>	C/040	<b>CAUPD</b>	1 GAU35 +	GA403	C CA400
CA 24 GA104	GA086	GA076	GA056	G40.3		GA401
G4775 GA105	GA087	GA077	GA057	GA03>	GA405	GA402
GA776 GA106	GA088	GA078	GA058	GA038	GA018	- G400
G477> GA107	• GA089	GA079	GA059	GA039	GA019	- G400
C G4 GA108	060409	GA080	GA060	GA040	- GA020	6400
• G47 GA109	• GA091	GA081	GA061	GA041	- GA021	- 6400
64720 GA110	GA092	GA082	GA062	GA042	GA022	6A005
4127 GA111	GA093	GA083	GA063	GA043	GA023	- 6400°
🛉 GA112	GA094	GA084	GA064	• GA044	GA024	- G400
PERAD GA433	GA419 😁	GA407	GA065	GA045	GA025	6A008
	GA420	GA408	GA066	GA046	GA026	600
	G	GA409	GA067	• GA047	GA027	GAON
	427	GA410	GA068	• GA048	GA028	GAO11
22	1 15	GA406	GA069	-GA0491	GA029	GAON2
,	GA418 -	GA411	GA070	GA050	GA030	GA013
	GA421	GA412 •	GA071	• GA051	• GA031	GAO14.
GA430	• GA422	GA413	GA072 •	GA052	GA032	GA015
55 GA431	GA423	GA414	GA073	<ul> <li>GA053</li> </ul>	GA033	GA016
GP~ 86		GA415	GA074	GA054	GA034	-POT
PO-	- GNA25 G	GA416				
GA100	- GRA26 G	GA417				2
GA101 •	•GA428					
C GA102 .	14			Ξ		

# Lode Mining Claim Map of the **GA028** Lode Claim, attached to and made a part of the Location Notice

Map Scale: 1 ''' = 2000'

The Claim is located in: Section(s) 10, T7S, R18E, G&SRM, Pinal County, Arizona.

TIE: The Location Monument of this claim is approximately 12620 feet East and 948 feet South from the NW corner of Section 8, T7S, R18E, G&SRM, Pinal County, Arizona. Witness Post for SW Corner is 850' W. Witness Post for SE Corner is 1400' W. Witness Post for S Endline is 1175' W. The claim is 1500' long x 600' wide.

Monuments are  $1-1/2'' \times 1-1/2'' \times 5'$  wood posts projecting at least four feet above the ground. Location monuments are generally set 50' inside the North or South endline along the center of each claim unless otherwise depicted.

D 2:

F

. 1

#### ARIZONA NOTICE OF LOCATION (LODE CLAIM)

NOTICE IS HEREBY GIVEN THAT KENNECOTT EXPLORATION COMPANY, whose mailing address is 224 North 2200 West, Salt Lake City, Utah 84116 by its undersigned officer, makes this location of the <u>GA029 Lode Mining Claim</u>, in Pinal County, Arizona.

Quarter	Section	Township	Range
NE	10	<b>7</b> S	18E
NW	10	7S	18E

This claim is 1500 feet in length and 600 feet in width. This Notice of Location is posted on the centerline of the claim. The claim runs from the location monument on which this notice is posted 50 feet in a northerly direction to the North end line and 1450 feet in a southerly direction to the South end line. The claim boundaries are marked by six monuments, one at each corner and one at the center of each endline. The location monument on which this notice is posted is situated within Section 10, Township 7S, Range 18E, Pinal County, Arizona, G&SRM, and is approximately 13187 feet East and 948 feet South from the NW corner of Section 8, Township 7S, Range 18E, G&SRM, Pinal County, Arizona. Witness Post for SW Corner is 1400' W.

The undersigned claims the ground as depicted on the map that is attached to a copy of this Notice of Location filed in the office of the County Recorder, Pinal County, Arizona.

The claim has been monumented in accordance with State and Federal law. Corner, end centers and location monuments are posts,  $1-1/2^{"} \times 1-1/2^{"} \times 5'$  projecting at least 4' above the ground.

Located, dated and posted on the ground the 9th day of November, 2015.

KENNECOTT EXPLORATION COMPANY

FBan

By: Erik Best, its Operating Officer

AMC 4 3 5 0 0 0

2016

J

11:2

TAUD CIT	GA401	GA402	G400	G400	G400	GA OOL	64005	G400	G400+	6A008	4009	R GAON	64011	GA012	GAO1'S	GAOTA	GAONS	64016	A DOTI		2				
GA403		GA405 + G/	GA018	GA019	GA020	GA021 -	GA022 -	GA023 -	GA024 -	GA025	GA026	GA027	GA028	GA029	GA030 +	GA031	GA032 + 6	GA033 + 9	GA034 🖷						
1 GAU35 0			GA038	• GA039	GA0400	• GA041	• GA042	• GA043	• GA044	GA045	• GA046	• GA047	• GA048	-GA0491	GA050	• GA051	GA052	GA053	GA054			7			
CAUP5	• GA056	GA057	GA058	GA059	GA060	GA061	GA062 •	GA063 •	GA064 •	GA065	GA066	GA067	GA068	GA069	GA070	GA071	GA072	GA073	GA074						
GAU75	GA076	GA077	GA078	• GA079	• GA080	GA081	• GA082	GA083	GA084	• GA407	GA408	GA409	GA410	GA406	GA411	GA412 •	GA413	GA414	GA415	GA416	GA417				
CAUR5	GA086	GA087	GA088	GA089	060A0	• GA091	GA092	GA093	GA094	GA419	GA420	G	427	15	GA418	GA421	GA422	GA423		GNA25 C	GRA26 C	•GA428	14		
CATUS .	GA104	GA105	• GA106	GA107	• GA108	G47 GA109	GA110	• GA111	GA112	• GA433							GA430 -	GA431	3PU 860	500 ·	1.0		• • •		
	SA Y	64775	9116	411>	୫ 21	CA1	6×140	12/20		AA3A				22	,		G,	4435	GA	GA099	. GA100	GA101	C GA102	-	•

Lode Mining Claim Map of the **GA029** Lode Claim, attached to and made a part of the Location Notice

Map Scale: 1 ''' = 2000'

The Claim is located in: Section(s) 10, T7S, R18E, G&SRM, Pinal County, Arizona.

TIE: The Location Monument of this claim is approximately 13187 feet East and 948 feet South from the NW corner of Section 8, T7S, R18E, G&SRM, Pinal County, Arizona. Witness Post for SW Corner is 1400' W. The claim is 1500' long x 600' wide.

Monuments are  $1-1/2'' \times 1-1/2'' \times 5'$  wood posts projecting at least four feet above the ground. Location monuments are generally set 50' inside the North or South endline along the center of each claim unless otherwise depicted.

<sup>2</sup>

HO.

# ARIZONA NOTICE OF LOCATION (LODE CLAIM)

NOTICE IS HEREBY GIVEN THAT KENNECOTT EXPLORATION COMPANY, whose mailing address is 224 North 2200 West, Salt Lake City, Utah 84116 by its undersigned officer, makes this location of the <u>GA030 Lode Mining Claim</u>, in Pinal County, Arizona.

			South, and said claim is within the:
Quarter	Section	Township	Range
NE	10	<b>7</b> S	18E
	nal County, Arizo		185

This claim is 1500 feet in length and 600 feet in width. This Notice of Location is posted on the centerline of the claim. The claim runs from the location monument on which this notice is posted 50 feet in a northerly direction to the North end line and 1450 feet in a southerly direction to the South end line. The claim boundaries are marked by six monuments, one at each corner and one at the center of each endline. The location monument on which this notice is posted is situated within Section 10, Township 7S, Range 18E, Pinal County, Arizona, G&SRM, and is approximately 13755 feet East and 948 feet South from the NW corner of Section 8, Township 7S, Range 18E, G&SRM, Pinal County, Arizona.

The undersigned claims the ground as depicted on the map that is attached to a copy of this Notice of Location filed in the office of the County Recorder, Pinal County, Arizona.

The claim has been monumented in accordance with State and Federal law. Corner, end centers and location monuments are posts,  $1-1/2^{"} \times 1-1/2^{"} \times 5^{'}$  projecting at least 4' above the ground.

Located, dated and posted on the ground the 9th day of November, 2015.

FB

By: Erik Best, its Operating Officer

5 υ N E

State Calus	<ul> <li>15AU85</li> </ul>	11411/5	8 44197	1 1 1 1 1 1	- C	9
• C. • GA104	GA086	GANTG	GANSE			UUPAD
		2000		0403°	GA404	GA401
	GA087	GA077	GA057	6403>	GA405	GA402
34776 GA106	GA088	GA078	GA058	<ul> <li>GA038</li> </ul>	GA018	- G400
"477" GA107	<ul> <li>GA089</li> </ul>	GA079	GA059 •	• GA039	GA019	- G400
C G4 GA108	0604090	GA080	GA060	•GA040	GA020	6400
• C4 Z GA109	• GA091	GA081	GA061	• GA041	GA021	- G400
442 GA110	GA092	GA082	GA062	• GA042	GA022	CA005
"4127 GA111	GA093	GA083	GA063	• GA043	GA023	G400
	GA094	GA084	GA064	• GA044	GA024	- G400
46447 GA433	GA419	GA407	GA065	GA045	GA025	6A008
	GA420 -	GA408	GA066	GA046	GA026	600
	G	GA409	GA067	GA047	GA027	GAON.
	427	GA410	GA068	GA048	GA028	GAO11
22	15	GA406	GA069	GA0491	GA029	GAO12
)	GA418	GA411	GA070	GA050	GA030	CLOU'S
	GA421	GA412 •	GA071	GA051	• GA031	GAO14
5 GA30	- GA422	GA413	GA072	GA052	GA032	GA015
56 GA431	GA423	GA414	GA073	GA053	GA033	GA016
GPU 86		GA415	GA074	GA054 -	GA034	-P011
GA099 Sove	- GNA25 G	GA416				
GA100	- GNA26 G	GA417				2
GA101 • GA102 •	-GA428			7		
1						

Lode Mining Claim Map of the **GA030** Lode Claim, attached to and made a part of the Location Notice

Map Scale: 1 ''' = 2000'

The Claim is located in: Section(s) 10, T7S, R18E, G&SRM, Pinal County, Arizona.

TIE: The Location Monument of this claim is approximately 13755 feet East and 948 feet South from the NW corner of Section 8, T7S, R18E, G&SRM, Pinal County, Arizona. The claim is 1500' long x 600' wide

Monuments are  $1-1/2'' \times 1-1/2'' \times 5'$  wood posts projecting at least four feet above the ground. Exaction monuments are generally set 50' inside the North or South endline along the center of each claim unless otherwise depicted.

U

2:46

U

N

14

When recorded return to: Kennecott Exploration Company 224 North 2200 West Salt Lake City, UT 84116 Attn: Land Department

#### ARIZONA NOTICE OF LOCATION (LODE CLAIM)

NOTICE IS HEREBY GIVEN THAT KENNECOTT EXPLORATION COMPANY, whose mailing address is 224 North 2200 West, Salt Lake City, Utah 84116 by its undersigned officer, makes this location of the <u>GA031 Lode Mining Claim</u>, in Pinal County, Arizona.

The gener	ral course	of the claim is f	rom the North to	South, and said	claim is within the:
	uarter	Section	Township	Range	
N	E	10	<b>7S</b>	18E	
G	&SRM, Pin	al County, Arizo	ona.		

This claim is 1500 feet in length and 600 feet in width. This Notice of Location is posted on the centerline of the claim. The claim runs from the location monument on which this notice is posted 50 feet in a northerly direction to the North end line and 1450 feet in a southerly direction to the South end line. The claim boundaries are marked by six monuments, one at each corner and one at the center of each endline. The location monument on which this notice is posted is situated within Section 10, Township 7S, Range 18E, Pinal County, Arizona, G&SRM, and is approximately 14323 feet East and 2398 feet South from the NW corner of Section 8, Township 7S, Range 18E, G&SRM, Pinal County, Arizona. Witness Post for N Endline is 80' NW.

The undersigned claims the ground as depicted on the map that is attached to a copy of this Notice of Location filed in the office of the County Recorder, Pinal County, Arizona.

The claim has been monumented in accordance with State and Federal law. Corner, end centers and location monuments are posts,  $1-1/2" \times 1-1/2" \times 5'$  projecting at least 4' above the ground.

Located, dated and posted on the ground the 12th day of November, 2015.

ER

By: Erik Best, its Operating Officer

	1 2 2 1 1 2		4/1172	44117714	120135		
5		GA086	GA076	• GA056	G40a		GA401
GATIS	GA105	GA087	GA077	GA057	GA03>	GA405	GA402
GATT6	• GA106	GA088	GA078	GA058	• GA038	GA018	- GA00
G477>	• GA107	GA089	• GA079	GA059 •	• GA039	GA019	G400
18 2	• GA108	060Y9 10	<ul> <li>GA080</li> </ul>	GA060	-GA0400	GA020	G400
Cq 10	<sup>6</sup> GA109	• GA091	GA081	GA061	• GA041	GA021	+ GA00
G4720	GA110	GA092	GA082	GA062	• GA042	GA022	6A005
64127	• GA111	GA093	GA083	GA063	• GA043	GA023	- GA006
	• GA112	GA094	GA084	GA064 •	• GA044	GA024	- G400
GRA3A	• GA433	GA419	GA407	GA065	• GA045	GA025	GA008
		GA420	GA408	GA066	• GA046	GA026	6000
		G	• GA409	GA067 •	• GA047	GA027	GAON
		A427	• GA410	GA068	• GA048	GA028	6A011
2		 15	• GA406	GA069	GA0491	GA029	6A012
2		GA418	GA411	GA070	<ul> <li>GA050</li> </ul>	GA030	GA013 -
		GA421	GA412	GA071	<ul> <li>GA051</li> </ul>	GA031	GAO14
G	GA430	GA422	GA413	GA072 •	• GA052	GA032	GA015
A435	GA431	GA423	GA414	GA073 •	• GA053	GA033	6A016
GA	00432 198	1	GA415	GA074	GA054	· GA034	-PON-
GA	eeu.	GNA25 G	GA416				
GA	1 -		GA417				
GA	1				Ť		
8 23	GA102 •	14					
						•	_
1							
I							

Lode Mining Claim Map of the **GA031** Lode Claim, attached to and made a part of the Location Notice

Map Scale: 1 ''' = 2000'

The Claim is located in: Section(s) 10, T7S, R18E, G&SRM, Pinal County, Arizona.

TIE: The Location Monument of this claim is approximately 14323 feet East and 2398 feet South from the NW corner of Section 8, T7S, R18E, G&SRM, Pinal County, Arizona. Witness Post for N Endline is 80' NW. The claim is 1500' long x 600' wide.

Monuments are  $1-1/2" \times 1-1/2" \times 5'$  wood posts projecting at least four feet above the ground. Location monuments are generally set 50' inside the North or South endline along the center of each claim unless otherwise depicted.

. ?

5

AMC

5

00

2015

JAN 15

P 2:

history

When recorded return to: Kennecott Exploration Company 224 North 2200 West Salt Lake City, UT 84116 Attn: Land Department

#### ARIZONA NOTICE OF LOCATION (LODE CLAIM)

NOTICE IS HEREBY GIVEN THAT KENNECOTT EXPLORATION COMPANY, whose mailing address is 224 North 2200 West, Salt Lake City, Utah 84116 by its undersigned officer, makes this location of the <u>GA032 Lode Mining Claim</u>, in Pinal County, Arizona.

The	general course	of the claim is f	rom the North to	South, and said claim is within the:
	Quarter	Section	Township	Range
	NE	10	<b>7S</b>	18E
	G&SRM, Pir	al County, Arizo	ona.	

This claim is 1500 feet in length and 600 feet in width. This Notice of Location is posted on the centerline of the claim. The claim runs from the location monument on which this notice is posted 50 feet in a northerly direction to the North end line and 1450 feet in a southerly direction to the South end line. The claim boundaries are marked by six monuments, one at each corner and one at the center of each endline. The location monument on which this notice is posted is situated within Section 10, Township 7S, Range 18E, Pinal County, Arizona, G&SRM, and is approximately 14890 feet East and 948 feet South from the NW corner of Section 8, Township 7S, Range 18E, G&SRM, Pinal County, Arizona.

The undersigned claims the ground as depicted on the map that is attached to a copy of this Notice of Location filed in the office of the County Recorder, Pinal County, Arizona.

The claim has been monumented in accordance with State and Federal law. Corner, end centers and location monuments are posts,  $1-1/2'' \times 1-1/2'' \times 5'$  projecting at least 4' above the ground.

Located, dated and posted on the ground the 9th day of November, 2015.

EDer

By: Erik Best, its Operating Officer

			α			Ę
	LEAURD .	CAU/5		GE045	GA403	GA400
0	GA086	GA076	• GA056	G403	GA404	GA401
0	GA087	GA077	GA057	G403>	GA405	GA402
0	GA088	GA078	GA058	• GA038	GA018	- G400
0	GA089	GA079	GA059 •	• GA039	GA019	6400
16	GA090	GA080	GA060	GA0400	GA020	G400
0	GA091	GA081	GA061	• GA041	GA021	- 6400¢
0	GA092	GA082	GA062 •	• GA042	GA022	6A005
0	GA093	GA083	GA063	• GA043	• GA023	- GA006
0	GA094	GA084	GA064 •	• GA044	GA024	- G400
0	GA419	GA407	GA065	• GA045	GA025	6A008
0	GA420	GA408	GA066	• GA046	GA026	4009
1 · · · ·	G	GA409	GA067	GA047	GA027	GAON
	A427	GA410	GA068	GA048	GA028	GA011
15		• GA406	GA069	-GA049-	GA029	GA012
	GA418	• GA411	GA070	- GA050	GA030	GA013 -
0	GA421	GA412	GA071	<ul> <li>GA051</li> </ul>	• GA031	GAO1A.
3	GA422	GA413	GA072 •	- GA052	GA032	GA015
0	GA423	GA414	GA073 •	GA053	GA033	64016
ğ	20 CA424	GA415	- GA074 -	- GA054	· GA034	-P017 -
GNUS	GNA25	• GA416				COLUMN TWO IS NOT
	GAA26	GA417				2
-	•GA428			÷		
4						
						i.

Lode Mining Claim Map of the **GA032** Lode Claim, attached to and made a part of the Location Notice

Map Scale: 1 ''' = 2000'

The Claim is located in: Section(s) 10, T7S, R18E, G&SRM, Pinal County, Arizona.

TIE: The Location Monument of this claim is approximately 14890 feet East and 948 feet South from the NW corner of Section 8, T7S, R18E, G&SRM, Pinal County, Arizona. The claim is 1500' long x 600' wide.

Monuments are 1-1/2" x 1-1/2" x 5' wood posts projecting at least four feet above the ground. Location monuments are generally set 50' inside the North or South endline along the center of each claim unless otherwise depicted.

5

U

2:47

property.

P 2: 4

When recorded return to: Kennecott Exploration Company 224 North 2200 West Salt Lake City, UT 84116 Attn: Land Department

#### ARIZONA NOTICE OF LOCATION (LODE CLAIM)

NOTICE IS HEREBY GIVEN THAT KENNECOTT EXPLORATION COMPANY, whose mailing address is 224 North 2200 West, Salt Lake City, Utah 84116 by its undersigned officer, makes this location of the <u>GA033 Lode Mining Claim</u>, in Pinal County, Arizona.

The	general course	of the claim is f	rom the North to	South, and said claim is within the:
	Quarter	Section	Township	Range
	NE	10	<b>7S</b>	18E
	G&SRM, Pir	al County, Arizo	ona.	

This claim is 1500 feet in length and 600 feet in width. This Notice of Location is posted on the centerline of the claim. The claim runs from the location monument on which this notice is posted 50 feet in a northerly direction to the North end line and 1450 feet in a southerly direction to the South end line. The claim boundaries are marked by six monuments, one at each corner and one at the center of each endline. The location monument on which this notice is posted is situated within Section 10, Township 7S, Range 18E, Pinal County, Arizona, G&SRM, and is approximately 15458 feet East and 948 feet South from the NW corner of Section 8, Township 7S, Range 18E, G&SRM, Pinal County, Arizona.

The undersigned claims the ground as depicted on the map that is attached to a copy of this Notice of Location filed in the office of the County Recorder, Pinal County, Arizona.

The claim has been monumented in accordance with State and Federal law. Corner, end centers and location monuments are posts,  $1-1/2^{"} \times 1-1/2^{"} \times 5^{'}$  projecting at least 4' above the ground.

Located, dated and posted on the ground the 9th day of November, 2015.

E Ber

By: Erik Best, its Operating Officer

GA077 GA057
GA078 GA058
GA079 GA059
GA090 GA080 GA060
GA091 GA081 GA061
GA092 GA082 GA062
GA093 🖷 GA083 GA063
GA094 - GA084 GA064
GA419 - GA407 CA065
GA420 - GA408 GA066
GA409 GA067
GA410 GA068
GA406 GA069
GA418 - GA411 GA070
GA421 - GA412 - GA071
22445 - GA413 GA072
GA423 - GA414 GA073
20 GA424 GA415 GA074
6784 <sup>9</sup> = GA416
92849 - GA417
•GA428

Lode Mining Claim Map of the **GA033** Lode Claim, attached to and made a part of the Location Notice

The Claim is located in: Section(s) 10, T7S, R18E, G&SRM, Pinal County, Arizona.

TIE: The Location Monument of this claim is approximately 15458 feet East and 948 feet South from the NW corner of Section 8, T7S, R18E, G&SRM, Pinal County, Arizona. The claim is 1500' long x 600' wide.

Monuments are  $1-1/2'' \times 1-1/2'' \times 5'$  wood posts projecting at least four feet above the ground. Location monuments are generally set 50' inside the North or South endline along the center of each claim unless otherwise depicted.

J

E

JAN

When recorded return to: Kennecott Exploration Company 224 North 2200 West Salt Lake City, UT 84116 Attn: Land Department

#### ARIZONA NOTICE OF LOCATION (LODE CLAIM)

NOTICE IS HEREBY GIVEN THAT KENNECOTT EXPLORATION COMPANY, whose mailing address is 224 North 2200 West, Salt Lake City, Utah 84116 by its undersigned officer, makes this location of the <u>GA034 Lode Mining Claim</u>, in Pinal County, Arizona.

The general course of the claim is from the North to South, and said claim is within the:QuarterSectionTownshipRangeNE107S18ENW117S18E

G&SRM, Pinal County, Arizona.

This claim is 1500 feet in length and 600 feet in width. This Notice of Location is posted on the centerline of the claim. The claim runs from the location monument on which this notice is posted 50 feet in a northerly direction to the North end line and 1450 feet in a southerly direction to the South end line. The claim boundaries are marked by six monuments, one at each corner and one at the center of each endline. The location monument on which this notice is posted is situated within Section 11, Township 7S, Range 18E, Pinal County, Arizona, G&SRM, and is approximately 16025 feet East and 948 feet South from the NW corner of Section 8, Township 7S, Range 18E, G&SRM, Pinal County, Arizona.

The undersigned claims the ground as depicted on the map that is attached to a copy of this Notice of Location filed in the office of the County Recorder, Pinal County, Arizona.

The claim has been monumented in accordance with State and Federal law. Corner, end centers and location monuments are posts,  $1-1/2'' \times 1-1/2'' \times 5'$  projecting at least 4' above the ground.

Located, dated and posted on the ground the 9th day of November, 2015.

E Bor

By: Erik Best, its Operating Officer

•
GA087 g GA077
GA088 GA078
GA089 • GA079
0 GA090 GA080
GA091 GA081
GA092 🖷 GA082
GA093 🖷 GA083
GA094 🖷 GA084
GA419 🔸 GA407
GA420 - GA408
G GA409
•24410
907409 15
GA418 - GA411
GA421 - GA412
22445 - GA413
GA423 - GA414
64424 GA415
0040 52449 GA416
TAAD GVAD GA417
14

Lode Mining Claim Map of the **GA034** Lode Claim, attached to and made a part of the Location Notice

Map Scale: 1 ''' = 2000'

The Claim is located in: Section(s) 10, 11 T7S, R18E, G&SRM, Pinal County, Arizona.

TIE: The Location Monument of this claim is approximately 16025 feet East and 948 feet South from the NW corner of Section 8, T7S, R18E, G&SRM, Pinal County, Arizona. The claim is 1500' long x 600' wide.

Monuments are 1-1/2" x 1-1/2" x 5' wood posts projecting at least four feet above the ground. Location monuments are generally set 50' inside the North or South endline along the center of each claim unless otherwise depicted.

D 22

F

MC

4 Ω Β

0

0

S

When recorded return to: Kennecott Exploration Company 224 North 2200 West Salt Lake City, UT 84116 Attn: Land Department

#### ARIZONA NOTICE OF LOCATION (LODE CLAIM)

NOTICE IS HEREBY GIVEN THAT KENNECOTT EXPLORATION COMPANY, whose mailing address is 224 North 2200 West, Salt Lake City, Utah 84116 by its undersigned officer, makes this location of the <u>GA035 Lode Mining Claim</u>, in Pinal County, Arizona.

Quarter	Section	Township	Range
SW	9	75	18E

This claim is 1200 feet in length and 180 feet in width. This Notice of Location is posted on the centerline of the claim. The claim runs from the location monument on which this notice is posted 1150 feet in a northerly direction to the North end line and 50 feet in a southerly direction to the South end line. The claim boundaries are marked by six monuments, one at each corner and one at the center of each endline. The location monument on which this notice is posted within Section 9, Township 7S, Range 18E, Pinal County, Arizona, G&SRM, and is approximately 5431 feet East and 2597 feet South from the NW corner of Section 8, Township 7S, Range 18E, G&SRM, Pinal County, Arizona. Witness Post for SE Corner is 1250' NE. Witness Post for SW Corner is 1430' NE. Witness Post for S Endline is 1300' NE.

The undersigned claims the ground as depicted on the map that is attached to a copy of this Notice of Location filed in the office of the County Recorder, Pinal County, Arizona.

The claim has been monumented in accordance with State and Federal law. Corner, end centers and location monuments are posts,  $1-1/2^{"} \times 1-1/2^{"} \times 5'$  projecting at least 4' above the ground.

Located, dated and posted on the ground the 12th day of November, 2015.

**KENNECOTT EXPLORATION COMPANY** 

EBE

By: Erik Best, its Operating Officer

2016 JAN 15 P 2: 47

GA076
GA077
GA078
GA079
GA080
GA081
GA082
GA083
GA084
GA407
GA408
GA409
GA410
GA406
GA411
GA412
GA413
GA414
GA415 GA074
GA416
GA417

Lode Mining Claim Map of the **GA035** Lode Claim, attached to and made a part of the Location Notice

Map Scale: 1 ''' = 2000' 💦

The Claim is located in: Section(s) 9, T7S, R18E, G&SRM, Pinal County, Arizona.

TIE: The Location Monument of this claim is approximately 5431 feet East and 2597 feet South from the NW corner of Section 8, T7S, R18E, G&SRM, Pinal County, Arizona. Witness Post for SE Corner is 1250' NE. Witness Post for SW Corner is 1430' NE. Witness Post for S Endline is 1300' NE. The claim is 1200' long x 180' wide.

Monuments are  $1-1/2" \times 1-1/2" \times 5'$  wood posts projecting at least four feet above the ground. Location monuments are generally set 50' inside the North or South endline along the center of each claim unless otherwise depicted.

U

2: 4

P 2: 4

When recorded return to: Kennecott Exploration Company 224 North 2200 West Salt Lake City, UT 84116 Attn: Land Department

#### ARIZONA NOTICE OF LOCATION (LODE CLAIM)

NOTICE IS HEREBY GIVEN THAT KENNECOTT EXPLORATION COMPANY, whose mailing address is 224 North 2200 West, Salt Lake City, Utah 84116 by its undersigned officer, makes this location of the <u>GA036 Lode Mining Claim</u>, in Pinal County, Arizona.

The general course of the claim is from the North to South, and said claim is within the:QuarterSectionTownshipRangeSW97S18EG&SRM, Pinal County, Arizona.

This claim is 1200 feet in length and 600 feet in width. This Notice of Location is posted on the centerline of the claim. The claim runs from the location monument on which this notice is posted 1150 feet in a northerly direction to the North end line and 50 feet in a southerly direction to the South end line. The claim boundaries are marked by six monuments, one at each corner and one at the center of each endline. The location monument on which this notice is posted is situated within Section 9, Township 7S, Range 18E, Pinal County, Arizona, G&SRM, and is approximately 5805 feet East and 2598 feet South from the NW corner of Section 8, Township 7S, Range 18E, G&SRM, Pinal County, Arizona. Witness Post for SW Corner is 1250' NE. Witness Post for SE Corner is 630' NE. Witness Post for S Endline is 1060' NE.

The undersigned claims the ground as depicted on the map that is attached to a copy of this Notice of Location filed in the office of the County Recorder, Pinal County, Arizona.

The claim has been monumented in accordance with State and Federal law. Corner, end centers and location monuments are posts,  $1-1/2'' \times 1-1/2'' \times 5'$  projecting at least 4' above the ground.

Located, dated and posted on the ground the 12th day of November, 2015.

E Bese

By: Erik Best, its Operating Officer

4	GA401	02	G400	G400	G400	GA OQ	64005	G400%	G400+	GAOOB		3	GAOTI	6A012	64013	GAO	GROAD	64016	C-ROTT	2	
	AQ •	• GA402	-8-	. 8	- 8-		-8-				5×8-	GAON	2-8-	-8-	13	GAO14	15	16	1		
2.0221		GA405 •	GA018	GA019	GA020	GA021	GA022	GA023	GA024	GA025	GA026	GA027	GA028	GA029	GA030	• GA031	GA032	GA033	GA034		
	6400	GA03>	GA038	GA039	GA0400	GA041	GA042	GA043	GA044	GA045	GA046	GA047	GA048	-GA049-	GA050	GA051	GA052	GA053	GA054	<b>7</b>	
8 1911	GA056	GA057	GA058	GA059	GA060	GA061	GA062	GA063	GA064 -	GA065	GA066	GA067 -	GA068 🖷	GA069	GA070	GA071 -	GA072 -	GA073 🖷	GA074 -		
1.1411/5	GA076	GA077	GA078	GA079	GA080	GA081	GA082	GA083	GA084	GA407	GA408	GA409	GA410	GA406	GA411	GA412	GA413	GA414	GA415	GA416 GA417	
154085	GA086	GA087	GA088	GA089	06090	GA091 -	GA092 😁	GA093	GA094	GA419 😁	GA420 -	G	427	15	GA418 -	GA421 -	- GA422	GA423		GVA72 97VV9 66428	
	0	GA105	GA106	GA107	GA108	<sup>6</sup> GA109	GA110	GA111	GA112	GA433				- 1			GA430 -	GA431	CP-C	100 00 00 00 00 00 00 00 00 00 00 00 00	
20	CA ,	GA775	G4176	GA11>	र्छ २१	CAL O	S473	64127		ACAASA	1. 58 1.			22	2		G	4435	- GA098	GA101 GA101 GA101 GA102 GA102	

Lode Mining Claim Map of the **GA036** Lode Claim, attached to and made a part of the Location Notice

Map Scale: 1 ''' = 2000'

The Claim is located in: Section(s) 9, T7S, R18E, G&SRM, Pinal County, Arizona.

TIE: The Location Monument of this claim is approximately 5805 feet East and 2598 feet South from the NW corner of Section 8, T7S, R18E, G&SRM, Pinal County, Arizona. Witness Post for SW Corner is 1250 NE. Witness Post for SE Corner is 630' NE. Witness Post for S Endline is 1060' NE. The claim is 1200' long x 600' wide.

Monuments are  $1-1/2'' \times 1-1/2'' \times 5'$  wood posts projecting at least four feet above the ground. Location monuments are generally set 50' inside the North or South endline along the center of each claim upless otherwise depicted.

#### ARIZONA NOTICE OF LOCATION (LODE CLAIM)

NOTICE IS HEREBY GIVEN THAT KENNECOTT EXPLORATION COMPANY, whose mailing address is 224 North 2200 West, Salt Lake City, Utah 84116 by its undersigned officer, makes this location of the <u>GA037 Lode Mining Claim</u>, in Pinal County, Arizona.

The	e general course	of the claim is f	rom the North to	South, and said claim is within the:
	Quarter	Section	Township	Range
	SW	9	<b>7S</b>	18E
	G&SRM, Pir	nal County, Arizo	ona.	

This claim is 1200 feet in length and 600 feet in width. This Notice of Location is posted on the centerline of the claim. The claim runs from the location monument on which this notice is posted 1150 feet in a northerly direction to the North end line and 50 feet in a southerly direction to the South end line. The claim boundaries are marked by six monuments, one at each corner and one at the center of each endline. The location monument on which this notice is posted is situated within Section 9, Township 7S, Range 18E, Pinal County, Arizona, G&SRM, and is approximately 6372 feet East and 3748 feet South from the NW corner of Section 8, Township 7S, Range 18E, G&SRM, Pinal County, Arizona. Witness Post for SW Corner is 630' NE. Witness Post for SE Corner is 130' SW.

The undersigned claims the ground as depicted on the map that is attached to a copy of this Notice of Location filed in the office of the County Recorder, Pinal County, Arizona.

The claim has been monumented in accordance with State and Federal law. Corner, end centers and location monuments are posts,  $1-1/2" \times 1-1/2" \times 5'$  projecting at least 4' above the ground.

Located, dated and posted on the ground the 7th day of November, 2015.

KENNECOTT EXPLORATION COMPANY

E Ber

By: Erik Best, its Operating Officer

5 N 11 5

	(and a		11451	8 44114	1-40135	- 21112 -	
GAT.		GA086	GA076	• GA056	G40.2		GA401
GA775	GA105	GA087	GA077	GA057	GAU3>	GA405	GA402
GATT6	GA106	GA088	GA078	GA058	GA038	GA018	- G400
GATT>	GA107	• GA089	• GA079	GA059	• GA039	GA019	6400
8	GA108	060Y0	• GA080	GA060	GA0400	GA020	- G400
SAT 00	GA109	• GA091	GA081	GA061	• GA041	GA021	- 6400
C4120	GA110	GA092	• GA082	GA062	• GA042	GA022	GA005
64127	GA111	GA093	• GA083	GA063	• GA043	GA023	- G400
	GA112	GA094	• GA084	GA064 •	• GA044	GA024	- G400
-CAA3A	GA433	GA419	<ul> <li>GA407</li> </ul>	GA065	• GA045	GA025	6A008
		GA420	• GA408	GA066	• GA046	GA026	600
		G	• GA409	GA067	• GA047	GA027	GAON
		A427	• GA410	GA068	• GA048	GA028	GA011 -
22		15	• GA406	GA069	GA0491	GA029	6A012
2		GA418	• GA411	GA070	<ul> <li>GA050</li> </ul>	GA030	GA013
l		GA421	• GA412	GA071	• GA051	• GA031	GAO14.
G	GA430 •	GA422	• GA413	GA072	• GA052	GA032	GA015
4435	GA431		GA414	GA073 -	• GA053	GA033	64016
1 0			GA415	GA074 -	GA054	GA034	-POT
GA099	GNU = 60	GRA25 G	• GA416				
GA100	-	GRA26 G	• GA417				2
GA101	1	•GA428			-		
C GA102	•	14			-		
							2
_							27

Lode Mining Claim Map of the **GA037** Lode Claim, attached to and made a part of the Location Notice

Map Scale: 1 ''' = 2000'

The Claim is located in: Section(s) 9, T7S, R18E, G&SRM, Pinal County, Arizona.

TIE: The Location Monument of this claim is approximately 6372 feet East and 3748 feet South from the NW corner of Section 8, T7S, R18E, G&SRM, Pinal County, Arizona. Witness Post for SW Corner is 630 NE. Witness Post for SE Corner is 130' SW. The claim is 1200' long x 600' wide.

Monuments are  $1-1/2'' \ge 1-1/2'' \ge 5''$  wood posts projecting at least four feet above the ground. Location monuments are generally set 50' inside the North or South endline along the center of each claim unless otherwise depicted.

#### ARIZONA NOTICE OF LOCATION (LODE CLAIM)

NOTICE IS HEREBY GIVEN THAT KENNECOTT EXPLORATION COMPANY, whose mailing address is 224 North 2200 West, Salt Lake City, Utah 84116 by its undersigned officer, makes this location of the <u>GA038 Lode Mining Claim</u>, in Pinal County, Arizona.

The general course of the claim is from the North to South, and said claim is within the:QuarterSectionTownshipRangeSW97S18ENW97S18EG&SRM, Pinal County, Arizona.18E

This claim is 1500 feet in length and 600 feet in width. This Notice of Location is posted on the centerline of the claim. The claim runs from the location monument on which this notice is posted 1450 feet in a northerly direction to the North end line and 50 feet in a southerly direction to the South end line. The claim boundaries are marked by six monuments, one at each corner and one at the center of each endline. The location monument on which this notice is posted within Section 9, Township 7S, Range 18E, Pinal County, Arizona, G&SRM, and is approximately 6944 feet East and 3740 feet South from the NW corner of Section 8, Township 7S, Range 18E, G&SRM, Pinal County, Arizona. Witness Post for SW Corner is 130' SW.

The undersigned claims the ground as depicted on the map that is attached to a copy of this Notice of Location filed in the office of the County Recorder, Pinal County, Arizona.

The claim has been monumented in accordance with State and Federal law. Corner, end centers and location monuments are posts,  $1-1/2" \times 1-1/2" \times 5'$  projecting at least 4' above the ground.

Located, dated and posted on the ground the 7th day of November, 2015.

E Bi-

By: Erik Best, its Operating Officer

4		4			10		6	6		0	1	3	0	0	0	0	0	0	4	2			
	GA401	GA402	- G400	6400	- 6400	- 6400	64005	- G400	- G400	6A008	600	GAON	6A011	6A012	6A013	GAO1A.	64015	64016	-10A				
	GA404	GA405 🖷	GA018	GA019	GA020	GA021	GA022	GA023	GA024	GA025	GA026	GA027	GA028	GA029	GA030	• GA031	GA032	GA033	GA034				
	GA02	G403>	GA038	GA039	GA0400	GA041	GA042	GA043	GA044	GA045	GA046	GA047	GA048	-GA049-L	GA050	GA051	GA052	GA053	GA054		<del>,</del>		
œ	GA056	GA057	GA058	GA059	GA060	GA061	GA062	GA063	GA064	GA065	GA066	GA067	GA068	GA069	GA070	GA071	GA072	GA073	GA074				
	GA076	GA077	GA078	GA079	GA080	GA081	GA082	GA083	GA084	GA407	GA408	GA409	GA410	GA406	GA411	GA412	GA413	GA414	GA415	GA416 GA417		i.	
	GA086	GA087	GA088	GA089	060A0	GA091	GA092	GA093 🔸	GA094	GA419 🗧	GA420 -	G	A427	15	GA418	GA42M -	- GA422	GA423	0 64424	GNA26	•GA428		
7	GA104	GA105	GA106	GA107	GA108	<sup>6</sup> GA109	GA110	GA111	GA112	GA433				. 1			GA430 -	GA431	3Pro	- 960Y		• 1	
20	5	GATTS	GATT6	GATT>	8	Ser 10	S412	64127	+	CAA3A				22	2		G	4 <sub>435</sub>	GA098	GA099 GA100		C GATUZ	1

Lode Mining Claim Map of the **GA038** Lode Claim, attached to and made a part of the Location Notice

Map Scale: 1 ''' = 2000'

The Claim is located in: Section(s) 9, T7S, R18E, G&SRM, Pinal County, Arizona.

TIE: The Location Monument of this claim is approximately 6944 feet East and 3740 feet South from the NW corner of Section 8, T7S, R18E, G&SRM, Pinal County, Arizona. Witness Post for SW Corner is 130' SW. The claim is 1500' long x 600' wide.

Monuments are  $1-1/2^{"} \times 1-1/2^{"} \times 5'$  wood posts projecting at least four feet above the ground. Location monuments are generally set 50' inside the North or South endline along the center of each claim unless otherwise depicted.

1

2: 48

### ARIZONA NOTICE OF LOCATION (LODE CLAIM)

NOTICE IS HEREBY GIVEN THAT KENNECOTT EXPLORATION COMPANY, whose mailing address is 224 North 2200 West, Salt Lake City, Utah 84116 by its undersigned officer, makes this location of the <u>GA039 Lode Mining Claim</u>, in Pinal County, Arizona.

The general course of the claim is from the North to South, and said claim is within the:QuarterSectionTownshipRangeSW97S18ENW97S18EG&SRM, Pinal County, Arizona.18E

This claim is 1500 feet in length and 600 feet in width. This Notice of Location is posted on the centerline of the claim. The claim runs from the location monument on which this notice is posted 1450 feet in a northerly direction to the North end line and 50 feet in a southerly direction to the South end line. The claim boundaries are marked by six monuments, one at each corner and one at the center of each endline. The location monument on which this notice is posted is situated within Section 9, Township 7S, Range 18E, Pinal County, Arizona, G&SRM, and is approximately 7504 feet East and 3738 feet South from the NW corner of Section 8, Township 7S, Range 18E, G&SRM, Pinal County, Arizona.

The undersigned claims the ground as depicted on the map that is attached to a copy of this Notice of Location filed in the office of the County Recorder, Pinal County, Arizona.

The claim has been monumented in accordance with State and Federal law. Corner, end centers and location monuments are posts,  $1-1/2" \times 1-1/2" \times 5'$  projecting at least 4' above the ground.

Located, dated and posted on the ground the 7th day of November, 2015.

**KENNECOTT EXPLORATION COMPANY** 

By: Erik Best, its Operating Officer

2016 JAN 15 P 2: 48

	-		T	1	1	1	1	1				-		1	1		1								
10 10174210	GA401	GA402	G400	6400	6400°	6400	GA005	G400	G400	GAOOS	900	GAON	64011	6A012	6A013	GAOTA	GA015	64016	PION.		2				
(5A4U3 🐠 (		GA405 •C	GA018	GA019	GA020	GA021	GA022	GA023	GA024	GA025	GA026	GA027	GA028	GA029	GA030	GA031	GA032	GA033	GA034						
15AU35 •		G403>	• GA038	GA039	•GA0400	• GA041	• GA042	• GA043	• GA044	• GA045	• GA046	• GA047	• GA048	GA0491	GA050	• GA051	• GA052	• GA053	GA054			1			
GAU55	• GA056	GA057	GA058	GA059	GA060	GA061	GA062	GA063	GA064	GA065	GA066	GA067	GA068	GA069	GA070	GA071	GA072	GA073	GA074						
(3AU75	GA076	GA077	GA078	GA079	GA080	GA081	GA082	GA083	GA084	GA407	GA408	GA409	GA410	GA406	GA411	GA412 •	GA413	GA414	GA415	GA416	GA417				
154(185)	GA086	GA087	GA088	• GA089	0604090	GA091	GA092	GA093 🖶	GA094	GA419 🖷	GA420 -	G	A427	15	GA418	GA421	GA422	GA423	9	- GRA25 (	- GRA26 C	-GA428	t		
17	GA104	GA105	GA106	GA107	GA108	<sup>6</sup> GA109	GA110	GA111	• GA112	• GA433		8			• • •		GA430 -	GA431	Change 880	Seo .			GA102 •		
20	S47	GATTS	GATT6	GATT>	82	GAZ 6	C4120	64127		GAA3A				2	2		G	A435	e VS	GA	GA		ଞ 23	-	1.
									Ma	ap So	cale	:1"	" = 2	2000	,  ,  ,  ,  ,  ,  ,  ,  ,  ,  ,  ,  ,	N									

Lode Mining Claim Map of the GA039 Lode Claim, attached to and made a part of the Location Notice

The Claim is located in: Section(s) 9, T7S, R18E, G&SRM, Pinal County, Arizona.

TIE: The Location Monument of this claim is approximately 7504 feet East and 3738 feet South from the NW corner of Section 8, T7S, R18E, G&SRM, Pinal County, Arizona. The claim is 1500' long x 600' wide.

Monuments are 1-1/2" x 1-1/2" x 5' wood posts projecting at least four feet above the ground. monuments are generally set 50' inside the North or South endline along the center of each claim unless. ----otherwise depicted.

5

U N

37

, 1

~

When recorded return to: **Kennecott Exploration Company** 224 North 2200 West Salt Lake City, UT 84116 **Attn: Land Department** 

#### **ARIZONA NOTICE OF LOCATION** (LODE CLAIM)

NOTICE IS HEREBY GIVEN THAT KENNECOTT EXPLORATION COMPANY, whose mailing address is 224 North 2200 West, Salt Lake City, Utah 84116 by its undersigned officer, makes this location of the GA040 Lode Mining Claim, in Pinal County, Arizona.

The general course of the claim is from the North to South, and said claim is within the:

Quarter	Section	<b>Township</b>	Range
NE	9	<b>7S</b>	18E
SE	9	7S	18E
SW	9	<b>7S</b>	18E
NW	9	<b>7S</b>	18E
G&SRM	Pinal County Ariz	002	

G&SRIVI, Pinal County, Arizona.

This claim is 1500 feet in length and 600 feet in width. This Notice of Location is posted on the centerline of the claim. The claim runs from the location monument on which this notice is posted 1450 feet in a northerly direction to the North end line and 50 feet in a southerly direction to the South end line. The claim boundaries are marked by six monuments, one at each corner and one at the center of each endline. The location monument on which this notice is posted is situated within Section 9, Township 7S, Range 18E, Pinal County, Arizona, G&SRM, and is approximately 8072 feet East and 3738 feet South from the NW corner of Section 8, Township 7S, Range 18E, G&SRM, Pinal County, Arizona.

The undersigned claims the ground as depicted on the map that is attached to a copy of this Notice of Location filed in the office of the County Recorder, Pinal County, Arizona.

The claim has been monumented in accordance with State and Federal law. Corner, end centers and location monuments are posts, 1-1/2" x 1-1/2" x 5' projecting at least 4' above the ground.

Located, dated and posted on the ground the 7th day of November, 2015.		3	÷.,
	-13	5	
KENNECOTT EXPLORATION COMPANY	ì		
	÷	വ	
E Ban		σ	1
	14	N	
By: Erik Best, its Operating Officer		Ę	
	E Ben	KENNECOTT EXPLORATION COMPANY	KENNECOTT EXPLORATION COMPANY

<b>CALL</b>	CATU3		CAU/5	EGAUSS	GAU35 •	GA4U3 •	CA400
G47	GA104	GA086	• GA076	GA056	G403	GA404	• GA401
GATTS	GA105	GA087	GA077	GA057	GA03>	GA405	GA402
GATT6	GA106	GA088	GA078	GA058	• GA038	GA018	
GATT>	GA107	GA089	• GA079	GA059	• GA039	GA019	
10 2	GA108	060VD	• GA080	GA060	GA040 <sup>CD</sup>	GA020	- G400
CAZ 60	G4 2 GA109	• GA091	GA081	GA061 •	<ul> <li>GA041</li> </ul>	GA021	6400
64720	GA110	GA092	• GA082	GA062	• GA042	GA022	GA005
GA 127	GA111	GA093 •	• GA083	GA063	• GA043	GA023	- GA006
-1	GA112	GA094 -	• GA084	GA064 •	• GA044	GA024	- G400
GAA3A	GA433	GA419 •	GA407	GA065	• GA045	GA025	GA008
		GA420	<ul> <li>GA408</li> </ul>	GA066	• GA046	GA026	600
		G	• GA409	GA067 •	• GA047	GA027	GAON
		A427	• GA410	GA068	• GA048	GA028	GAOT -
2		15	• GA406	GA069	-GA0491	GA029	6A012 -
2		GA418	• GA411	GA070	<ul> <li>GA050</li> </ul>	GA030	GA013 -
		GA421	GA412	GA071	• GA051	• GA031	GAO14.
G	GA430 -	GA422	• GA413	GA072 •	• GA052	GA032	6A015 -
A435	GA431	GA423	• GA414	GA073 •	• GA053	GA033	64016
GA098	Gh		GA415	GA074	• GA054	GA034	-RONT -
GA099	- ON	GNA25 G	• GA416				
GA100	1 -	GRAZ6 G	• GA417				2
GA101		GA428			1		
C GA102	• 20	14					

# Lode Mining Claim Map of the **GA040** Lode Claim, attached to and made a part of the Location Notice

Map Scale: 1 ''' = 2000'

The Claim is located in: Section(s) 9, T7S, R18E, G&SRM, Pinal County, Arizona.

TIE: The Location Monument of this claim is approximately 8072 feet East and 3738 feet South from the NW corner of Section 8, T7S, R18E, G&SRM, Pinal County, Arizona. The claim is 1500' long x 600' wid

Monuments are  $1-1/2" \times 1-1/2" \times 5'$  wood posts projecting at least four feet above the ground. Location monuments are generally set 50' inside the North or South endline along the center of each claim unless otherwise depicted.

5 5

50

1-1

#### ARIZONA NOTICE OF LOCATION (LODE CLAIM)

NOTICE IS HEREBY GIVEN THAT KENNECOTT EXPLORATION COMPANY, whose mailing address is 224 North 2200 West, Salt Lake City, Utah 84116 by its undersigned officer, makes this location of the <u>GA041 Lode Mining Claim</u>, in Pinal County, Arizona.

The general course of the claim is from the North to South, and said claim is within the:QuarterSectionTownshipRangeNE97S18ESE97S18EG&SRM, Pinal County, Arizona.18E

This claim is 1500 feet in length and 600 feet in width. This Notice of Location is posted on the centerline of the claim. The claim runs from the location monument on which this notice is posted 1450 feet in a northerly direction to the North end line and 50 feet in a southerly direction to the South end line. The claim boundaries are marked by six monuments, one at each corner and one at the center of each endline. The location monument on which this notice is posted is situated within Section 9, Township 7S, Range 18E, Pinal County, Arizona, G&SRM, and is approximately 8639 feet East and 3738 feet South from the NW corner of Section 8, Township 7S, Range 18E, G&SRM, Pinal County, Arizona.

The undersigned claims the ground as depicted on the map that is attached to a copy of this Notice of Location filed in the office of the County Recorder, Pinal County, Arizona.

The claim has been monumented in accordance with State and Federal law. Corner, end centers and location monuments are posts,  $1-1/2'' \times 1-1/2'' \times 5'$  projecting at least 4' above the ground.

Located, dated and posted on the ground the 7th day of November, 2015.

EB

By: Erik Best, its Operating Officer

SATE CATUS	CSUR5	CAU/5	IGAU55	GAU35 •	GA403	
• GA 7 GA 104	GA086	GA076	• GA056	G40.3		GA401
G4775 GA105	GA087	GA077	GA057	GA03>	GA405.	GA402
G4776 GA106	GA088	GA078	GA058	• GA038	GA018	-8-
G4775 GA107	GA089	• GA079	GA059	• GA039	GA019	
C CAT CA108	060Y0	• GA080	GA060	GA0400	- GA020	
G47 GA109	• GA091	GA081	GA061	GA041	GA021	- 6400
G4720 GA110	. GA092	GA082	GA062	• GA042	GA022	6A005
GA 127 GA111	- GA093	GA083	GA063	• GA043	• GA023	- GA006
🛉 GA112	GA094	• GA084	GA064	• GA044	GA024	- G400
ACAN GA433	GA419	GA407	GA065	• GA045	GA025	A008
	GA420	• GA408	GA066	• GA046	• GA026	×.
	G	GA409	GA067	• GA047	GA027	GAOT
	A427	• GA410	GA068	• GA048	GA028	6A011
2	15	<ul> <li>GA406</li> </ul>	GA069	-GA049-	. GA029	GA012 -
2	GA418	• GA411	GA070	• GA050	GA030	GA013 -
	GA421	• GA412	GA071	• GA051	<ul> <li>GA031</li> </ul>	GAO1A.
GA430	GA422	GA413	GA072 •	• GA052	GA032	GA015
GA431	GA423	• GA414	GA073 •	• GA053	GA033	64016
3 8	1	GA415	GA074	GA054	- GA034	- LUON
CANGG 660	GRA25 G	GA416				
1 -		• GA417				2
1 1				÷		
3						
1						

Lode Mining Claim Map of the **GA041** Lode Claim, attached to and made a part of the Location Notice

Map Scale: 1 ''' = 2000'

The Claim is located in: Section(s) 9, T7S, R18E, G&SRM, Pinal County, Arizona.

TIE: The Location Monument of this claim is approximately 8639 feet East and 3738 feet South from the NW corner of Section 8, T7S, R18E, G&SRM, Pinal County, Arizona. The claim is 1500' long x 600' wide.

Monuments are 1-1/2" x 1-1/2" x 5' wood posts projecting at least four feet above the ground. Location monuments are generally set 50' inside the North or South endline along the center of each claim meless otherwise depicted.

10 22

5

pustin

P 2: 40

When recorded return to: Kennecott Exploration Company 224 North 2200 West Salt Lake City, UT 84116 Attn: Land Department

### ARIZONA NOTICE OF LOCATION (LODE CLAIM)

NOTICE IS HEREBY GIVEN THAT KENNECOTT EXPLORATION COMPANY, whose mailing address is 224 North 2200 West, Salt Lake City, Utah 84116 by its undersigned officer, makes this location of the GA042 Lode Mining Claim, in Pinal County, Arizona.

The general course of the claim is from the North to South, and said claim is within the:QuarterSectionTownshipRangeNE97S18ESE97S18EG&SRM, Pinal County, Arizona.18E

This claim is 1500 feet in length and 600 feet in width. This Notice of Location is posted on the centerline of the claim. The claim runs from the location monument on which this notice is posted 1450 feet in a northerly direction to the North end line and 50 feet in a southerly direction to the South end line. The claim boundaries are marked by six monuments, one at each corner and one at the center of each endline. The location monument on which this notice is posted within Section 9, Township 7S, Range 18E, Pinal County, Arizona, G&SRM, and is approximately 9207 feet East and 3738 feet South from the NW corner of Section 8, Township 7S, Range 18E, G&SRM, Pinal County, Arizona.

The undersigned claims the ground as depicted on the map that is attached to a copy of this Notice of Location filed in the office of the County Recorder, Pinal County, Arizona.

The claim has been monumented in accordance with State and Federal law. Corner, end centers and location monuments are posts,  $1-1/2" \times 1-1/2" \times 5'$  projecting at least 4' above the ground.

Located, dated and posted on the ground the 7th day of November, 2015.

EB

By: Erik Best, its Operating Officer

E	_	1	T			1					1	2	1					1			2					
e GA400	GA401	GA402	- G400	6400	6400	- 6400	6A005	- G400	- G400	6A008	600	GAON	GAO11	GA012	GA013	GAO1A.	GA015	64016	- LION		-			-		
GA403 🖷	GA404 😁	GA405 •	GA018	GA019	GA020	GA021	GA022	GA023	GA024	GA025	GA026	GA027	GA028	GA029	GA030	GA031	GA032	GA033	GA034							
GAU35 e		G403>	• GA038	• GA039	GA0400	• GA041	GA042	• GA043	• GA044	• GA045	• GA046	• GA047	GA048	GA0491	• GA050	• GA051	GA052	GA053	GA054			<del>,</del>	_			
CEAUES 8	• GA056	GA057	GA058	GA059	GA060	GA061	GA062	GA063	GA064	GA065	GA066	GA067	GA068	GA069	GA070	GA071	GA072	GA073	GA074							
- GAU75	GA076	GA077	GA078	GA079	GA080	GA081	GA082	GA083	GA084	GA407	GA408	GA409	GA410	• GA406	GA411	GA412	GA413	GA414	GA415	GA416	GA417					
CAUR5	GA086	GA087	GA088	GA089	060A090	GA091	GA092	GA093	GA094	GA419 •	GA420	G	A427	15	GA418	GA42M	GA422	GA423	-	GAA25 C	GAA26 0	•GA428	14			
17 GATUS •	GA104	GA105	GA106	GA107	GA108	GA109	GA110	GA111	GA112	GA433					•••	•	GA430 -	GA431	Gh. 890	eou .						
20	64 y	GATIS	GATT6	G417>	82	Cq 10	G4120	64127	-	GAA3A				22	2		G	A435	GA098	GA099	GA100	- GA101	C GA102	3	1	1
									N	lap S	Scale	e: 1	‴ =	200	0'	AN										

Lode Mining Claim Map of the **GA042** Lode Claim, attached to and made a part of the Location Notice

The Claim is located in: Section(s) 9, T7S, R18E, G&SRM, Pinal County, Arizona.

TIE: The Location Monument of this claim is approximately 9207 feet East and 3738 feet South from the NW corner of Section 8, T7S, R18E, G&SRM, Pinal County, Arizona. The claim is 1500' long x 600' wide.

Monuments are  $1-1/2" \times 1-1/2" \times 5'$  wood posts projecting at least four feet above the ground. Location monuments are generally set 50' inside the North or South endline along the center of each claim inless otherwise depicted.

JAN 15 P 2: 49

AMC43601

. 1

2:40

When recorded return to: Kennecott Exploration Company 224 North 2200 West Salt Lake City, UT 84116 Attn: Land Department

# ARIZONA NOTICE OF LOCATION (LODE CLAIM)

NOTICE IS HEREBY GIVEN THAT KENNECOTT EXPLORATION COMPANY, whose mailing address is 224 North 2200 West, Salt Lake City, Utah 84116 by its undersigned officer, makes this location of the <u>GA043 Lode Mining Claim</u>, in Pinal County, Arizona.

The general course of the claim is from the North to South, and said claim is within the:QuarterSectionTownshipRangeNE97S18ESE97S18E

G&SRM, Pinal County, Arizona.

This claim is 1500 feet in length and 600 feet in width. This Notice of Location is posted on the centerline of the claim. The claim runs from the location monument on which this notice is posted 1450 feet in a northerly direction to the North end line and 50 feet in a southerly direction to the South end line. The claim boundaries are marked by six monuments, one at each corner and one at the center of each endline. The location monument on which this notice is posted is situated within Section 9, Township 7S, Range 18E, Pinal County, Arizona, G&SRM, and is approximately 9775 feet East and 3738 feet South from the NW corner of Section 8, Township 7S, Range 18E, G&SRM, Pinal County, Arizona. Witness Post for N Endline is 50' W.

The undersigned claims the ground as depicted on the map that is attached to a copy of this Notice of Location filed in the office of the County Recorder, Pinal County, Arizona.

The claim has been monumented in accordance with State and Federal law. Corner, end centers and location monuments are posts,  $1-1/2^{"} \times 1-1/2^{"} \times 5'$  projecting at least 4' above the ground.

Located, dated and posted on the ground the 7th day of November, 2015.

E Bro-

By: Erik Best, its Operating Officer

5		4				1	0	6		6		3		0	6			10	L	1	2			
1111745)	GA401	GA402	G400	G400	G400	6400	64005	6400	G400	GAOOB	6001	GAON	GAOTT	GA012	GA013	GRONA .	GN015	GA016	A011		1			
(5A403 😁	1	GA405 -	GA018	GA019	GA020	GA021	GA022	GA023	GA024	GA025	GA026	GA027	GA028	GA029	GA030	• GA031	GA032	GA033	GA034 •					
1 GAU35 •	G403	GA03>	GA038	GA039	GA0400	GA041	GA042	GA043	• GA044	• GA045	• GA046	• GA047	• GA048	GA0491	<ul> <li>GA050</li> </ul>	<ul> <li>GA051</li> </ul>	• GA052	• GA053	GA054			*		
ecaubb 8	GA056	GA057	GA058	GA059	GA060	GA061	GA062	GA063	GA064	GA065	GA066	GA067 •	GA068 •	GA069	GA070	GA071	GA072	GA073	GA074					
CAU/5	· GA076	GA077	GA078	GA079	GA080	GA081	GA082	GA083	GA084	GA407	GA408	GA409	GA410	GA406	GA411	GA412 •	GA413	GA414	GA415	GA416	GA417			
<ul> <li>LSAUKD</li> </ul>	GA086	GA087	GA088	GA089	06040	• GA091	GA092	GA093	GA094	GA419	GA420	G	427	15	GA418	GA421	GA422	GA423		- GRA25 0	- GNA26 0	•GA428	14	
L SATUS	GA104	GA105	GA106	GA107	GA108	<sup>6</sup> GA109	GA110	GA111	GA112	• GA433							GA430 -	GA431	Ghu 86	Pool.			GA102 • 1	
	GA7	GATIS	64776	G477>	र्छ 21	CA7	6×1×30	42/22		CAA3A				22	2		G,	4435	eA G	GA	GA	. GA	8 23	•
									N	lap	Scal	e: 1	<i>'''</i> =	200	0'	AN							freska F P	

Lode Mining Claim Map of the **GA043** Lode Claim, attached to and made a part of the Location Notice

The Claim is located in: Section(s) 9, T7S, R18E, G&SRM, Pinal County, Arizona.

TIE: The Location Monument of this claim is approximately 9775 feet East and 3738 feet South from the NW corner of Section 8, T7S, R18E, G&SRM, Pinal County, Arizona. Witness Post for N Endline is 50' W. The claim is 1500' long x 600' wide.

Monuments are 1-1/2" x 1-1/2" x 5' wood posts projecting at least four feet above the ground. Location monuments are generally set 50' inside the North or South endline along the center of each claiment otherwise depicted.

J

С С

10

2:4

When recorded return to: Kennecott Exploration Company 224 North 2200 West Salt Lake City, UT 84116 Attn: Land Department

#### ARIZONA NOTICE OF LOCATION (LODE CLAIM)

NOTICE IS HEREBY GIVEN THAT KENNECOTT EXPLORATION COMPANY, whose mailing address is 224 North 2200 West, Salt Lake City, Utah 84116 by its undersigned officer, makes this location of the <u>GA044 Lode Mining Claim</u>, in Pinal County, Arizona.

The general course of the claim is from the North to South, and said claim is within the:QuarterSectionTownshipRangeNE97S18ESE97S18EG&SRM, Pinal County, Arizona.18E

This claim is 1500 feet in length and 600 feet in width. This Notice of Location is posted on the centerline of the claim. The claim runs from the location monument on which this notice is posted 1450 feet in a northerly direction to the North end line and 50 feet in a southerly direction to the South end line. The claim boundaries are marked by six monuments, one at each corner and one at the center of each endline. The location monument on which this notice is posted is situated within Section 9, Township 7S, Range 18E, Pinal County, Arizona, G&SRM, and is approximately 10342 feet East and 3738 feet South from the NW corner of Section 8, Township 7S, Range 18E, G&SRM, Pinal County, Arizona.

The undersigned claims the ground as depicted on the map that is attached to a copy of this Notice of Location filed in the office of the County Recorder, Pinal County, Arizona.

The claim has been monumented in accordance with State and Federal law. Corner, end centers and location monuments are posts,  $1-1/2^{"} \times 1-1/2^{"} \times 5'$  projecting at least 4' above the ground.

Located, dated and posted on the ground the 7th day of November, 2015.

F B.

By: Erik Best, its Operating Officer

20	7			8			-a
	GATUS		G/UA2	- GRUED	+ GAU35 +		CA4UU
647	GA104	GA086	• GA076	• GA056	G403	GA404 😁	GA401
GA175	GA105	GA087	GA077	GA057	G403>	GA405 🖷	GA402
GA776	GA106	GA088	GA078	GA058	GA038	GA018	G400
GATT>	GA107	<ul> <li>GA089</li> </ul>	• GA079	GA059	GA039	GA019	G400
5 2	GA108	060A0	• GA080	GA060	GA0400	GA020	G400
8	GA109	GA091	GA081	GA061	GA041	GA021	- GA004
S4720 V	GA110	GA092	• GA082	GA062	GA042	GA022	GA005
SA127	GA111	GA093	• GA083	GA063	GA043	GA023	G400
+	GA112	GA094	<ul> <li>GA084</li> </ul>	GA064	GA044	GA024	- G400+
-CAA3A	GA433	GA419	<ul> <li>GA407</li> </ul>	GA065	GA045	GA025	GA008
		GA420	• GA408	GA066	GA046	GA026	600
		G	• GA409	GA067	GA047	GA027	GAON
		A427	• GA410	GA068	GA048	GA028	GAOTT -
22		15	• GA406	GA069 •	-GA049-L	GA029	6A012
2		GA418	• GA411	GA070	GA050	GA030	GA013
L		GA42M	GA412	GA071 •	GA051	• GA031	GAOTA .
G	GA430 -	GA422	GA413	GA072 •	GA052	GA032	GA015
4435	GA431		GA414	GA073 •	<ul> <li>GA053</li> </ul>	GA033	64016
Ič	*		GA415	GA074	GA054	GA034	- LUON
GA099		GNA25 G	GA416				the second se
. GA100	-	GNA26 G	GA417				2
- GA101	•				÷		
52 GA102	• 1	14		4. x			
- 1							
•							21
-							

Lode Mining Claim Map of the **GA044** Lode Claim, attached to and made a part of the Location Notice

Map Scale: 1 ''' = 2000'

The Claim is located in: Section(s) 9, T7S, R18E, G&SRM, Pinal County, Arizona.

TIE: The Location Monument of this claim is approximately 10342 feet East and 3738 feet South from the NW corner of Section 8, T7S, R18E, G&SRM, Pinal County, Arizona. The claim is 1500' long x 600' wide.

Monuments are  $1-1/2" \ge 1-1/2" \ge 5"$  wood posts projecting at least four feet above the ground. Location monuments are generally set 50' inside the North or South endline along the center of each claim unless otherwise depicted.

J

P 2: 4

2: 40

When recorded return to: Kennecott Exploration Company 224 North 2200 West Salt Lake City, UT 84116 Attn: Land Department

# ARIZONA NOTICE OF LOCATION (LODE CLAIM)

NOTICE IS HEREBY GIVEN THAT KENNECOTT EXPLORATION COMPANY, whose mailing address is 224 North 2200 West, Salt Lake City, Utah 84116 by its undersigned officer, makes this location of the <u>GA045 Lode Mining Claim</u>, in Pinal County, Arizona.

The general course of the claim is from the North to South, and said claim is within the:

Quarter	Section	Township	Range		
SW	10	7S	18E		
NW	10	7S	18E		
G&SRM, Pir	nal County, Arizo	ona.			

This claim is 1500 feet in length and 600 feet in width. This Notice of Location is posted on the centerline of the claim. The claim runs from the location monument on which this notice is posted 1450 feet in a northerly direction to the North end line and 50 feet in a southerly direction to the South end line. The claim boundaries are marked by six monuments, one at each corner and one at the center of each endline. The location monument on which this notice is posted is situated within Section 10, Township 7S, Range 18E, Pinal County, Arizona, G&SRM, and is approximately 10910 feet East and 3738 feet South from the NW corner of Section 8, Township 7S, Range 18E, G&SRM, Pinal County, Arizona.

The undersigned claims the ground as depicted on the map that is attached to a copy of this Notice of Location filed in the office of the County Recorder, Pinal County, Arizona.

The claim has been monumented in accordance with State and Federal law. Corner, end centers and location monuments are posts,  $1-1/2" \times 1-1/2" \times 5'$  projecting at least 4' above the ground.

Located, dated and posted on the ground the 8th day of November, 2015.

FBG

By: Erik Best, its Operating Officer

	GA401	GA402	6400	6400	G400	GA00	64005	G400	G400	GA008	600	GAON	GA011	6A012	GA013	GAO14.	GA015	64016	PLOUT.		2			 
		GA405 +	GA018	GA019	GA020	GA021	GA022	GA023	GA024	GA025	GA026	GA027	GA028	GA029	GA030	GA031	GA032	GA033	GA034					
• 15AD35 •	G402	GA03>	• GA038	• GA039	GA0400	• GA041	• GA042	• GA043	• GA044	GA045	• GA046	• GA047	• GA048	GA0491	GA050	GA051	GA052	• GA053	GA054			**		
CAUP5 8	<ul> <li>GA056</li> </ul>	GA057	GA058	GA059	GA060	GA061 •	GA062 •	GA063 •	GA064 •	GA065	GA066	GA067	GA068	GA069	GA070	GA071	GA072 -	GA073	GA074					
GAU75	GA076	GA077	GA078	GA079	• GA080	GA081	• GA082	• GA083	• GA084	GA407	GA408	GA409	GA410	• GA406	GA411	GA412	GA413	GA414	GA415	GA416	GA417			
C C C C C C C C C C C C C C C C C C C	GA086	GA087	GA088	GA089	060400	• GA091	GA092	GA093	GA094	GA419	GA420	G	427	15	GA418	GA421	GA422	GA423	-	GRA25 C	GA426 0	•GA428	14	
GATUS .	GA104	GA105	GA106	GA107	GA108	G47 GA109	GA110	GA111		• GA433				•			GA430 •	GA431	GNU 86	GA099 - 0040	GA100	GA101 •	GA102 • 1	
HA2	CA7	GA175	GATT6	<112	ন্থ 21	CAZ 60	54 ×20	42/22		ACAASA				22	2		G	4435	GA	GA	GA	GA	8 23	••

# Lode Mining Claim Map of the GA045 Lode Claim, attached to and made a part of the Location Notice

Map Scale: 1 ''' = 2000'

The Claim is located in: Section(s) 10, T7S, R18E, G&SRM, Pinal County, Arizona.

TIE: The Location Monument of this claim is approximately 10910 feet East and 3738 feet South from the NW corner of Section 8, T7S, R18E, G&SRM, Pinal County, Arizona. The claim is 1500' long x 600' wide.

Monuments are 1-1/2" x 1-1/2" x 5' wood posts projecting at least four feet above the ground. Location monuments are generally set 50' inside the North or South endline along the center of each claim unless otherwise depicted.

3 JA 5 U N . 4 10

1

2015

5

U

N

When recorded return to: Kennecott Exploration Company 224 North 2200 West Salt Lake City, UT 84116 Attn: Land Department

#### ARIZONA NOTICE OF LOCATION (LODE CLAIM)

NOTICE IS HEREBY GIVEN THAT KENNECOTT EXPLORATION COMPANY, whose mailing address is 224 North 2200 West, Salt Lake City, Utah 84116 by its undersigned officer, makes this location of the <u>GA046 Lode Mining Claim</u>, in Pinal County, Arizona.

This claim is 1500 feet in length and 600 feet in width. This Notice of Location is posted on the centerline of the claim. The claim runs from the location monument on which this notice is posted 1450 feet in a northerly direction to the North end line and 50 feet in a southerly direction to the South end line. The claim boundaries are marked by six monuments, one at each corner and one at the center of each endline. The location monument on which this notice is posted is situated within Section 10, Township 7S, Range 18E, Pinal County, Arizona, G&SRM, and is approximately 11477 feet East and 3738 feet South from the NW corner of Section 8, Township 7S, Range 18E, G&SRM, Pinal County, Arizona. Witness Post for NE Corner is 300' W.

The undersigned claims the ground as depicted on the map that is attached to a copy of this Notice of Location filed in the office of the County Recorder, Pinal County, Arizona.

The claim has been monumented in accordance with State and Federal law. Corner, end centers and location monuments are posts,  $1-1/2^{"} \times 1-1/2^{"} \times 5'$  projecting at least 4' above the ground.

Located, dated and posted on the ground the 8th day of November, 2015.

FIL

By: Erik Best, its Operating Officer

GA057
GA058 GA059
GA060 GA061
GA062
GA063 GA064
GA065
GA066 GA067
GA068
GA069
GA070
GA071
GA072
GA073
GA074

Lode Mining Claim Map of the **GA046** Lode Claim, attached to and made a part of the Location Notice

Map Scale: 1 ''' = 2000'

The Claim is located in: Section(s) 10, T7S, R18E, G&SRM, Pinal County, Arizona.

TIE: The Location Monument of this claim is approximately 11477 feet East and 3738 feet South from the NW corner of Section 8, T7S, R18E, G&SRM, Pinal County, Arizona. Witness Post for NE Corner is 300' W. The claim is 1500' long x 600' wide.

Monuments are  $1-1/2'' \times 1-1/2'' \times 5'$  wood posts projecting at least four feet above the ground. Location monuments are generally set 50' inside the North or South endline along the center of each claim unless otherwise depicted.

5 7 7

C.

1.1

When recorded return to: Kennecott Exploration Company 224 North 2200 West Salt Lake City, UT 84116 Attn: Land Department

# ARIZONA NOTICE OF LOCATION (LODE CLAIM)

NOTICE IS HEREBY GIVEN THAT KENNECOTT EXPLORATION COMPANY, whose mailing address is 224 North 2200 West, Salt Lake City, Utah 84116 by its undersigned officer, makes this location of the <u>GA047 Lode Mining Claim</u>, in Pinal County, Arizona.

The general course of the claim is from the North to South, and said claim is within the:QuarterSectionTownshipRangeSW107S18ENW107S18EG&SRM, Pinal County, Arizona.SW18E

This claim is 1500 feet in length and 600 feet in width. This Notice of Location is posted on the centerline of the claim. The claim runs from the location monument on which this notice is posted 1450 feet in a northerly direction to the North end line and 50 feet in a southerly direction to the South end line. The claim boundaries are marked by six monuments, one at each corner and one at the center of each endline. The location monument on which this notice is posted is situated within Section 10, Township 7S, Range 18E, Pinal County, Arizona, G&SRM, and is approximately 12045 feet East and 3738 feet South from the NW corner of Section 8, Township 7S, Range 18E, G&SRM, Pinal County, Arizona. Witness Post for NE Corner is 850' W. Witness Post for NW Corner is 300' W. Witness Post for N Endline is 575'W.

The undersigned claims the ground as depicted on the map that is attached to a copy of this Notice of Location filed in the office of the County Recorder, Pinal County, Arizona.

The claim has been monumented in accordance with State and Federal law. Corner, end centers and location monuments are posts,  $1-1/2^{"} \times 1-1/2^{"} \times 5'$  projecting at least 4' above the ground.

Located, dated and posted on the ground the 8th day of November, 2015.

FBar

By: Erik Best, its Operating Officer

U N

5	-	4		2	10		0	6		0		B	0	0	0	0	0	0	6		2				N.
T-MADE	GA401	GA402	- G400	- G400	G400	- 6400	6A005	- G400	- G400	A008	600	GAON	6A011	6A012	6A013-	GAO1A.	GA015	64016	-NO11						
144013 C		GA405	GA018	GA019	GA020	GA021	GA022	GA023	GA024	GA025	GA026	GA027	GA028	GA029	GA030	• GA031	GA032	GA033	GA034						
• 4511451	G40a	GA03>	• GA038	• GA039	GA0400	GA041	GA042	GA043	GA044	GA045	GA046	GA047	GA048	-GA049-	GA050	GA051	GA052	GA053	GA054			7			
8 141151	• GA056	GA057	GA058	GA059	GA060	GA061	GA062	GA063	GA064	GA065	GA066	GA067	GA068	GA069	GA070	GA071	GA072	GA073	GA074						
GAU/5	GA076	GA077	GA078	GA079	GA080	GA081	GA082	GA083	GA084	GA407	GA408	GA409	GA410	GA406	GA411	GA412	GA413	GA414	GA415	GA416	GA417			2	
	GA086	GA087	GA088	• GA089	060YD	GA091	GA092	GA093	GA094	GA419 🔸	GA420	G	427	_ 15	GA418	GA421	- GA422	GA423	-	- GNA25 C	- GRA26 0		4		
	-	GA105	GA106	GA107	GA108	G4 10 GA109	GA110	GA111	GA112	GA433							GA430 -	GA431	P	60%	-	-	02		
20	CA7	GA175	64776	CATT>	8	CAZ 00	C4120	64127	-	ACAA 3A				22	2		G	4435	GA098	GA099	. GA100	GA101	C GA102		

Lode Mining Claim Map of the **GA047** Lode Claim, attached to and made a part of the Location Notice

Map Scale: 1 ''' = 2000'

The Claim is located in: Section(s) 10, T7S, R18E, G&SRM, Pinal County, Arizona.

TIE: The Location Monument of this claim is approximately 12045 feet East and 3738 feet South from the NW corner of Section 8, T7S, R18E, G&SRM, Pinal County, Arizona. Witness Post for NE Corner is 850' W. Witness Post for NW Corner is 300' W. Witness Post for N Endline is 575'W. The claim is 1500' long x 600' wide.

Monuments are  $1-1/2'' \times 1-1/2'' \times 5'$  wood posts projecting at least four feet above the ground. Exaction, monuments are generally set 50' inside the North or South endline along the center of each claim unless otherwise depicted.

5 P 2:

5

When recorded return to: Kennecott Exploration Company 224 North 2200 West Salt Lake City, UT 84116 Attn: Land Department

#### ARIZONA NOTICE OF LOCATION (LODE CLAIM)

NOTICE IS HEREBY GIVEN THAT KENNECOTT EXPLORATION COMPANY, whose mailing address is 224 North 2200 West, Salt Lake City, Utah 84116 by its undersigned officer, makes this location of the <u>GA048 Lode Mining Claim</u>, in Pinal County, Arizona.

The general course of the claim is from the North to South, and said claim is within the:

Quarter	Section	Township	Range
SW	10	<b>7S</b>	18E
NW	10	7S	18E
G&SRM, Pir	al County, Arizo	ona.	

This claim is 1500 feet in length and 600 feet in width. This Notice of Location is posted on the centerline of the claim. The claim runs from the location monument on which this notice is posted 1450 feet in a northerly direction to the North end line and 50 feet in a southerly direction to the South end line. The claim boundaries are marked by six monuments, one at each corner and one at the center of each endline. The location monument on which this notice is posted is situated within Section 10, Township 7S, Range 18E, Pinal County, Arizona, G&SRM, and is approximately 12613 feet East and 3738 feet South from the NW corner of Section 8, Township 7S, Range 18E, G&SRM, Pinal County, Arizona. Witness Post for NW Corner is 850' W. Witness Post for NE Corner is 1400' W. Witness Post for N Endline is 1175' W.

The undersigned claims the ground as depicted on the map that is attached to a copy of this Notice of Location filed in the office of the County Recorder, Pinal County, Arizona.

The claim has been monumented in accordance with State and Federal law. Corner, end centers and location monuments are posts,  $1-1/2'' \times 1-1/2'' \times 5'$  projecting at least 4' above the ground.

Located, dated and posted on the ground the 8th day of November, 2015.

KENNECOTT EXPLORATION COMPANY

E Ban

By: Erik Best, its Operating Officer

P 2: 50

D

CATH!	GATUS		G/11/5	<b>AGAUAA</b>	• GAU35 •	- FUAL)	
-	GA104	GA086	GA076	- GA056	G403		GA401
N	GA105	GA087	GA077	GA057	G403>	GA405	GA402
	GA106	GA088	GA078	GA058	• GA038	GA018	- G400
- 1	GA107	GA089	• GA079	GA059	• GA039	GA019	- G400
8	GA108	060400	• GA080	GA060	GA0400	GA020	G400
CAZ 60	G4 2 GA109	• GA091	GA081	GA061	• GA041	GA021	- GAOQ
C4720 V	GA110	GA092	• GA082	GA062	• GA042	GA022	6A005
	GA111	GA093	• GA083	GA063	• GA043	GA023	- G400
· · · · · · ·	GA112	GA094	• GA084	GA064	<ul> <li>GA044</li> </ul>	GA024	- G400
CARA3A	GA433	GA419	• GA407	GA065	• GA045	GA025	6A008
		GA420	• GA408	GA066	• GA046	GA026	600
		G	GA409	GA067	• GA047	GA027	GAON
		4427	GA410	GA068	GA048	GA028	GA011 -
		15	• GA406	GA069	GA0491	GA029	6A012
		GA418	GA411	GA070	GA050	GA030	GA013
L		GA421	GA412	GA071	• GA051	<ul> <li>GA031</li> </ul>	GAO1A.
1	GA430 -	GA422	GA413	GA072	• GA052	GA032	CLONS
4435	GA431	GA423	GA414	GA073 •	• GA053	GA033	GAO16
1 č	Po	C	GA415	GA074	GA054	GA034	-NON
GA099		GNA25 C	GA416				
GA100	-	-	GA417				2
GA101	1	•GA428			4		
GA102		14		-			
	I						- 
				2. 3			

Lode Mining Claim Map of the **GA048** Lode Claim, attached to and made a part of the Location Notice

Map Scale: 1 ''' = 2000'

The Claim is located in: Section(s) 10, T7S, R18E, G&SRM, Pinal County, Arizona.

TIE: The Location Monument of this claim is approximately 12613 feet East and 3738 feet South from the NW corner of Section 8, T7S, R18E, G&SRM, Pinal County, Arizona. Witness Post for NW Corner is 850' W. Witness Post for NE Corner is 1400' W. Witness Post for N Endline is 1175' W. The claim is 1500' long x 600' wide.

Monuments are  $1-1/2" \times 1-1/2" \times 5'$  wood posts projecting at least four feet above the ground. Exactly monuments are generally set 50' inside the North or South endline along the center of each claim unless otherwise depicted.

AMC 436018

U

2: 50

When recorded return to: Kennecott Exploration Company 224 North 2200 West Salt Lake City, UT 84116 Attn: Land Department

#### ARIZONA NOTICE OF LOCATION (LODE CLAIM)

NOTICE IS HEREBY GIVEN THAT KENNECOTT EXPLORATION COMPANY, whose mailing address is 224 North 2200 West, Salt Lake City, Utah 84116 by its undersigned officer, makes this location of the <u>GA049 Lode Mining Claim</u>, in Pinal County, Arizona.

The general course of the claim is from the North to South, and said claim is within the:

Quarter	Section	Township	Range
NE	10	7S	18E
SE	10	<b>7S</b>	18E
SW	10	7S	18E
NW	10	<b>7S</b>	18E
G&SRM, Pir	al County, Arizo	nna.	

G&SRIVI, Pinal County, Arizona.

This claim is 1500 feet in length and 600 feet in width. This Notice of Location is posted on the centerline of the claim. The claim runs from the location monument on which this notice is posted 1450 feet in a northerly direction to the North end line and 50 feet in a southerly direction to the South end line. The claim boundaries are marked by six monuments, one at each corner and one at the center of each endline. The location monument on which this notice is posted is situated within Section 10, Township 7S, Range 18E, Pinal County, Arizona, G&SRM, and is approximately 13180 feet East and 3738 feet South from the NW corner of Section 8, Township 7S, Range 18E, G&SRM, Pinal County, Arizona. Witness Post for NW Corner is 1400' W.

The undersigned claims the ground as depicted on the map that is attached to a copy of this Notice of Location filed in the office of the County Recorder, Pinal County, Arizona.

The claim has been monumented in accordance with State and Federal law. Corner, end centers and location monuments are posts,  $1-1/2" \times 1-1/2" \times 5'$  projecting at least 4' above the ground.

Located, dated and posted on the ground the 8th day of November, 2015.

**KENNECOTT EXPLORATION COMPANY** 

F Best

By: Erik Best, its Operating Officer

2015

JAN

UT

2: 50

GA086 GA076
GA087 🔰 GA077
GA088 GA078
GA089 • GA079
GA090 GA080
GA091 - GA081
GA092 🖷 GA082
GA093 🖶 GA083
GA094 🖷 GA084
GA419 🖷 GA407
GA420 - GA408
GA409
64410
• GA406
GA418 - GA411
GA421 - GA412
224VD - GA413
GA423 • GA414
0 G4424 GA415
5049 - GA416
51440 - GA417
GA428

Lode Mining Claim Map of the **GA049** Lode Claim, attached to and made a part of the Location Notice

Map Scale: 1 ''' = 2000'

The Claim is located in: Section(s) 10, T7S, R18E, G&SRM, Pinal County, Arizona.

TIE: The Location Monument of this claim is approximately 13180 feet East and 3738 feet South from the NW corner of Section 8, T7S, R18E, G&SRM, Pinal County, Arizona. Witness Post for NW Corner is 1400' W. The claim is 1500' long x 600' wide.

Monuments are  $1-1/2" \times 1-1/2" \times 5'$  wood posts projecting at least four feet above the ground. Location monuments are generally set 50' inside the North or South endline along the center of each claim unless otherwise depicted.

S

U

N

50

11

When recorded return to: Kennecott Exploration Company 224 North 2200 West Salt Lake City, UT 84116 Attn: Land Department

### ARIZONA NOTICE OF LOCATION (LODE CLAIM)

NOTICE IS HEREBY GIVEN THAT KENNECOTT EXPLORATION COMPANY, whose mailing address is 224 North 2200 West, Salt Lake City, Utah 84116 by its undersigned officer, makes this location of the <u>GA050 Lode Mining Claim</u>, in Pinal County, Arizona.

The general course of the claim is from the North to South, and said claim is within the:

Quarter	Section	<u>Township</u>	Range
NE	10	<b>7S</b>	18E
SE	10	7S	18E
G&SRM, Pir	al County, Arizo	ona.	

This claim is 1500 feet in length and 600 feet in width. This Notice of Location is posted on the centerline of the claim. The claim runs from the location monument on which this notice is posted 1450 feet in a northerly direction to the North end line and 50 feet in a southerly direction to the South end line. The claim boundaries are marked by six monuments, one at each corner and one at the center of each endline. The location monument on which this notice is posted is situated within Section 10, Township 7S, Range 18E, Pinal County, Arizona, G&SRM, and is approximately 13748 feet East and 3738 feet South from the NW corner of Section 8, Township 7S, Range 18E, G&SRM, Pinal County, Arizona.

The undersigned claims the ground as depicted on the map that is attached to a copy of this Notice of Location filed in the office of the County Recorder, Pinal County, Arizona.

The claim has been monumented in accordance with State and Federal law. Corner, end centers and location monuments are posts,  $1-1/2^n \times 1-1/2^n \times 5^2$  projecting at least 4' above the ground.

Located, dated and posted on the ground the 8th day of November, 2015.

R

By: Erik Best, its Operating Officer

ZATU3	- 15/11819	(SAU75	BGAU55	+ 15AU35 +	(5A403	10000000000000000000000000000000000000
	GA086	• GA076	• GA056	6402	-	GA401
	GA087	GA077	GA057	G403>	GA405	GA402
GA106	GA088	GA078	GA058	<ul> <li>GA038</li> </ul>	GA018	G400
GA107	GA089	• GA079	GA059	• GA039	GA019	- C400
GA108	060V9	• GA080	GA060	GA0400	- GA020	6400
GA109	• GA091	GA081	GA061	GA041	GA021	- 6400
GA110	GA092	• GA082	GA062	• GA042	GA022	GA005
GA111	GA093	• GA083	GA063	• GA043	GA023	- G400
GA112	GA094	• GA084	GA064	• GA044	GA024	- G400
GA433	GA419	• GA407	GA065	• GA045	GA025	6A008
	GA420	• GA408	GA066	• GA046	GA026	600
	G	GA409	GA067	• GA047	GA027	GAON
	427	• GA410	GA068	<ul> <li>GA048</li> </ul>	GA028	GAOTT -
	15	• GA406	GA069 •	-GA0491	GA029	GA012 -
	GA418	• GA411	GA070	GA050	GA030	6A013-
	GA421	• GA412	GA071	<ul> <li>GA051</li> </ul>	• GA031	GAO14.
GA430 -	GA422	GA413	GA072 •	<ul> <li>GA052</li> </ul>	GA032	GA015
GA431	GA423	GA414	GA073 •	<ul> <li>GA053</li> </ul>	GA033	64016
Ghan 86		GA415	GA074	• GA054	GA034	- LUON
GNOS	- GNA25 G	GA416				- Concentration of the local of
GAUS		GA417				2
B				4		
•	14			_		

Lode Mining Claim Map of the **GA050** Lode Claim, attached to and made a part of the Location Notice

Map Scale: 1 ''' = 2000'

The Claim is located in: Section(s) 10, T7S, R18E, G&SRM, Pinal County, Arizona.

TIE: The Location Monument of this claim is approximately 13748 feet East and 3738 feet South from the NW corner of Section 8, T7S, R18E, G&SRM, Pinal County, Arizona. The claim is 1500' long x 600' wide

Monuments are  $1-1/2'' \ge 1-1/2'' \ge 5''$  wood posts projecting at least four feet above the ground. Location monuments are generally set 50' inside the North or South endline along the center of each claim unless otherwise depicted.

11

2:50

S

D N

50

When recorded return to: Kennecott Exploration Company 224 North 2200 West Salt Lake City, UT 84116 Attn: Land Department

### ARIZONA NOTICE OF LOCATION (LODE CLAIM)

NOTICE IS HEREBY GIVEN THAT KENNECOTT EXPLORATION COMPANY, whose mailing address is 224 North 2200 West, Salt Lake City, Utah 84116 by its undersigned officer, makes this location of the <u>GA051 Lode Mining Claim</u>, in Pinal County, Arizona.

The general course of the claim is from the North to South, and said claim is within the:QuarterSectionTownshipRangeNE107S18ESE107S18EG&SRM, Pinal County, Arizona.SE10

This claim is 1500 feet in length and 600 feet in width. This Notice of Location is posted on the centerline of the claim. The claim runs from the location monument on which this notice is posted 1450 feet in a northerly direction to the North end line and 50 feet in a southerly direction to the South end line. The claim boundaries are marked by six monuments, one at each corner and one at the center of each endline. The location monument on which this notice is posted is situated within Section 10, Township 7S, Range 18E, Pinal County, Arizona, G&SRM, and is approximately 14315 feet East and 3738 feet South from the NW corner of Section 8, Township 7S, Range 18E, G&SRM, Pinal County, Arizona.

The undersigned claims the ground as depicted on the map that is attached to a copy of this Notice of Location filed in the office of the County Recorder, Pinal County, Arizona.

The claim has been monumented in accordance with State and Federal law. Corner, end centers and location monuments are posts,  $1-1/2^{"} \times 1-1/2^{"} \times 5'$  projecting at least 4' above the ground.

Located, dated and posted on the ground the 8th day of November, 2015.

I Ban

By: Erik Best, its Operating Officer

	- mar			8		Calle V. J	5
Anna Star	GA104	GA086	GA076	• GA056	G402	1	GA401
	GA105	GA087	GA077	GA057	0	GA405	GA402
4	GA106	GA088	GA078	GA058	GA038	GA018	- G400
	GA107	GA089	• GA079	GA059	• GA039	GA019	6400
8	GA108	C GA090	<ul> <li>GA080</li> </ul>	GA060	GA0400	GA020	- G400
SAT O	<sup>6</sup> GA109	• GA091	GA081	GA061	• GA041	GA021	· 6400
2 - 1	GA110	GA092 •	GA082	GA062	• GA042	GA022	GA005
64127	GA111	GA093	GA083	GA063	• GA043	GA023	• 6400°
	GA112	GA094 •	GA084	GA064 •	• GA044	GA024	- G400
- AA3A	GA433	GA419	• GA407	GA065	• GA045	GA025	GAOO8
		GA420 -	GA408	GA066	• GA046	GA026	600
2		G	• GA409	GA067	• GA047	GA027	GAON
		A427	<ul> <li>GA410</li> </ul>	GA068	• GA048	GA028	6A011 -
22		15	<ul> <li>GA406</li> </ul>	GA069	-GA049-	GA029	6A012-
2		GA418	• GA411	GA070	• GA050	GA030	GA013
		GA42M	<ul> <li>GA412</li> </ul>	GA071	GA051	<ul> <li>GA031</li> </ul>	GAO14.
	GA430 •	GA422	GA413	GA072	• GA052	GA032	GA015 -
A435	GA431	GA423	• GA414	GA073 •	• GA053	GA033	61048
	3Pue	2	GA415	GA074	GA054	GA034	-NONI
GA099	- Con	GNA25 G	<ul> <li>GA416</li> </ul>				
. GA100	10.0	GA426 G	• GA417				2
GA101	•	GA428			<del>, -</del>		
CA102	•	14					

Lode Mining Claim Map of the **GA051** Lode Claim, attached to and made a part of the Location Notice

Map Scale: 1 ''' = 2000'

The Claim is located in: Section(s) 10, T7S, R18E, G&SRM, Pinal County, Arizona.

TIE: The Location Monument of this claim is approximately 14315 feet East and 3738 feet South from the NW corner of Section 8, T7S, R18E, G&SRM, Pinal County, Arizona. The claim is 1500' long x 600' wide.

Monuments are  $1-1/2'' \times 1-1/2'' \times 5'$  wood posts projecting at least four feet above the ground. Location monuments are generally set 50' inside the North or South endline along the center of each claim unless otherwise depicted.

U J 14 2 50

5

υ

2: 50

When recorded return to: Kennecott Exploration Company 224 North 2200 West Salt Lake City, UT 84116 Attn: Land Department

#### ARIZONA NOTICE OF LOCATION (LODE CLAIM)

NOTICE IS HEREBY GIVEN THAT KENNECOTT EXPLORATION COMPANY, whose mailing address is 224 North 2200 West, Salt Lake City, Utah 84116 by its undersigned officer, makes this location of the <u>GA052 Lode Mining Claim</u>, in Pinal County, Arizona.

Quarter	Section	Township	Range
NE	10	75	18E
SE	10	<b>7</b> S	18E

This claim is 1500 feet in length and 600 feet in width. This Notice of Location is posted on the centerline of the claim. The claim runs from the location monument on which this notice is posted 1450 feet in a northerly direction to the North end line and 50 feet in a southerly direction to the South end line. The claim boundaries are marked by six monuments, one at each corner and one at the center of each endline. The location monument on which this notice is posted is situated within Section 10, Township 7S, Range 18E, Pinal County, Arizona, G&SRM, and is approximately 14883 feet East and 3738 feet South from the NW corner of Section 8, Township 7S, Range 18E, G&SRM, Pinal County, Arizona.

The undersigned claims the ground as depicted on the map that is attached to a copy of this Notice of Location filed in the office of the County Recorder, Pinal County, Arizona.

The claim has been monumented in accordance with State and Federal law. Corner, end centers and location monuments are posts,  $1-1/2^{"} \times 1-1/2^{"} \times 5^{'}$  projecting at least 4' above the ground.

Located, dated and posted on the ground the 8th day of November, 2015.

ER-

By: Erik Best, its Operating Officer

STATE OF	5ATU3		C:4075	C C C C C C C C C C C C C C C C C C C	+ GA035 +	GA403 •	005A400
CA 7	GA104	GA086	• GA076	• GA056	G40.2		GA401
CATTS S	GA105	GA087	GA077	GA057	G403>	GA405	GA402
GA776	GA106	GA088	GA078	GA058	GA038	GA018	- G400
GATT>	GA107	GA089	• GA079	GA059	• GA039	GA019	G400
32	GA108	060A0	• GA080	GA060	GA0400	GA020	G400
Sq 100	G4 2 GA109	• GA091	GA081	GA061	GA041	GA021	· 6400
64720	GA110	GA092	• GA082	GA062	• GA042	GA022	6A005
64127	GA111	GA093	• GA083	GA063	GA043	GA023	G400
*	GA112	GA094	• GA084	GA064	• GA044	GA024	- G400
CAA3A	GA433	GA419	GA407	GA065	• GA045	GA025	ANOO8
		GA420	• GA408	GA066	• GA046	GA026	6004
		G	• GA409	GA067 •	• GA047	GA027	GAON
		A427	• GA410	GA068	• GA048	GA028	6A011
22		15	• GA406	GA069	-GA0491	GA029	GAO12
>		GA418	• GA411	GA070	GA050	GA030	6A013
l		GA42M	• GA412 •	GA071	<ul> <li>GA051</li> </ul>	- GA031	GAO14.
G	GA430	GA422	GA413	GA072	GA052	GA032	GA015
A435	GA431		GA414	GA073 •	<ul> <li>GA053</li> </ul>	GA033	GA016
GA098	-	1	GA415	GA074	• GA054	GA034	-PONT
GA099	GN05 66	GRA25 G	GA416	G			
GA100			GA417				2
GA101	1 1				<del>,</del>		
C GA102	02	14					
•							1252

Lode Mining Claim Map of the **GA052** Lode Claim, attached to and made a part of the Location Notice

Map Scale: 1 ''' = 2000'

The Claim is located in: Section(s) 10, T7S, R18E, G&SRM, Pinal County, Arizona.

TIE: The Location Monument of this claim is approximately 14883 feet East and 3738 feet South from the NW corner of Section 8, T7S, R18E, G&SRM, Pinal County, Arizona. The claim is 1500' long x 600' wide.

Monuments are  $1-1/2'' \times 1-1/2'' \times 5'$  wood posts projecting at least four feet above the ground. Location monuments are generally set 50' inside the North or South endline along the center of each claim unless otherwise depicted.

AMC43602:

2015

JAN 15

P 2:5

When recorded return to: Kennecott Exploration Company 224 North 2200 West Salt Lake City, UT 84116 Attn: Land Department

#### ARIZONA NOTICE OF LOCATION (LODE CLAIM)

NOTICE IS HEREBY GIVEN THAT KENNECOTT EXPLORATION COMPANY, whose mailing address is 224 North 2200 West, Salt Lake City, Utah 84116 by its undersigned officer, makes this location of the <u>GA053 Lode Mining Claim</u>, in Pinal County, Arizona.

The	e general course	of the claim is f	rom the North to	South, and said claim is within the:
	Quarter	Section	Township	Range
	NE	10	7S	18E
	SE	10	<b>7S</b>	18E
	G&SRM, Pir	nal County, Arizo	ona.	

This claim is 1500 feet in length and 600 feet in width. This Notice of Location is posted on the centerline of the claim. The claim runs from the location monument on which this notice is posted 1450 feet in a northerly direction to the North end line and 50 feet in a southerly direction to the South end line. The claim boundaries are marked by six monuments, one at each corner and one at the center of each endline. The location monument on which this notice is posted is situated within Section 10, Township 7S, Range 18E, Pinal County, Arizona, G&SRM, and is approximately 15450 feet East and 3738 feet South from the NW corner of Section 8, Township 7S, Range 18E, G&SRM, Pinal County, Arizona.

The undersigned claims the ground as depicted on the map that is attached to a copy of this Notice of Location filed in the office of the County Recorder, Pinal County, Arizona.

The claim has been monumented in accordance with State and Federal law. Corner, end centers and location monuments are posts,  $1-1/2^{"} \times 1-1/2^{"} \times 5'$  projecting at least 4' above the ground.

Located, dated and posted on the ground the 8th day of November, 2015.

R

By: Erik Best, its Operating Officer

CALIFY GALUS		CAU/2	GGUAD	GAU35 •	GA403	• GA400
G47 GA104	GA086	GA076	• GA056	6403	GA404	• GA401
G4775 GA105	GA087	GA077	GA057	GA03>	GA405	GA402
G4776 GA106	GA088	GA078	GA058	<ul> <li>GA038</li> </ul>	GA018	-8-
G477 GA107	• GA089	GA079	GA059	<ul> <li>GA039</li> </ul>	GA019	
C CA GA108	60 GA090	GA080	GA060	GA0400	GA020	
G47 GA109	• GA091	GA081	GA061	• GA041	GA021	- GA00
G4720 GA110	GA092	GA082	GA062 •	• GA042	GA022	6A005
G4727 GA111	GA093	GA083	GA063 •	• GA043	GA023	- G400
🛉 GA112	GA094	GA084	GA064 •	• GA044	GA024	- GA00
ACAD GA433	GA419 -	GA407	GA065	• GA045	GA025	ADOB
	GA420	GA408	GA066	• GA046	GA026	600
	G	GA409	GA067	• GA047	GA027	GNOT
	A427	GA410	GA068	GA048	GA028	GAO11
22	15	GA406	GA069	GA0491	GA029	GAON2
2	GA418	GA411	GA070	• GA050	GA030	GAO13
	GA421	GA412	GA071	• GA051	<ul> <li>GA031</li> </ul>	GAOTA .
GA430	- GA422	GA413	GA072	• GA052	GA032	GA015 -
C431	GA423	GA414	GA073	GA053	GA033	6A016 -
CA432 C	1	GA415	GA074	GA054	GA034	-P011
-04 -04	- GRA25 G	GA416				4
-		GA417				
	GA428			÷		
• Caloz •	14					7.5
-						


Lode Mining Claim Map of the **GA053** Lode Claim, attached to and made a part of the Location Notice

Map Scale: 1 ''' = 2000'

The Claim is located in: Section(s) 10, T7S, R18E, G&SRM, Pinal County, Arizona.

TIE: The Location Monument of this claim is approximately 15450 feet East and 3738 feet South from the NW corner of Section 8, T7S, R18E, G&SRM, Pinal County, Arizona. The claim is 1500' long x 600' wide.

Monuments are  $1-1/2'' \ge 1-1/2'' \ge 5''$  wood posts projecting at least four feet above the ground. Location monuments are generally set 50' inside the North or South endline along the center of each claim unless. otherwise depicted.



сл П

N

CT

When recorded return to: Kennecott Exploration Company 224 North 2200 West Salt Lake City, UT 84116 Attn: Land Department

#### ARIZONA NOTICE OF LOCATION (LODE CLAIM)

NOTICE IS HEREBY GIVEN THAT KENNECOTT EXPLORATION COMPANY, whose mailing address is 224 North 2200 West, Salt Lake City, Utah 84116 by its undersigned officer, makes this location of the <u>GA054 Lode Mining Claim</u>, in Pinal County, Arizona.

The general course of the claim is from the North to South, and said claim is within the:

Quarter	Section	Township	Range
NE	10	7S	18E
SE	10	7S	18E
SW	11	7S	18E
NW	11	7S	18E
GR.SPM Dir	al County Arizo	cno	

G&SRM, Pinal County, Arizona.

This claim is 1500 feet in length and 600 feet in width. This Notice of Location is posted on the centerline of the claim. The claim runs from the location monument on which this notice is posted 1450 feet in a northerly direction to the North end line and 50 feet in a southerly direction to the South end line. The claim boundaries are marked by six monuments, one at each corner and one at the center of each endline. The location monument on which this notice is posted is situated within Section 11, Township 7S, Range 18E, Pinal County, Arizona, G&SRM, and is approximately 16018 feet East and 3738 feet South from the NW corner of Section 8, Township 7S, Range 18E, G&SRM, Pinal County, Arizona.

The undersigned claims the ground as depicted on the map that is attached to a copy of this Notice of Location filed in the office of the County Recorder, Pinal County, Arizona.

The claim has been monumented in accordance with State and Federal law. Corner, end centers and location monuments are posts,  $1-1/2^{"} \times 1-1/2^{"} \times 5'$  projecting at least 4' above the ground.

Located, dated and posted on the ground the 8th day of November, 2015.

#### **KENNECOTT EXPLORATION COMPANY**

E B.

By: Erik Best, its Operating Officer

4	-	4	0	8	18	d	6	6	-	9	-	3	6	6	9	0	0	0	6		2			
	GA401	GA402	G400	6400	6400	- 6400	64005	G4006	- G400	6A008	6005	GAON	GAO11	6A012	GA013	GAO14.	GA015	64016	NONT					
CUV VII		GA405 •	GA018	GA019	GA020	GA021	GA022	GA023	GA024	GA025	GA026	GA027	GA028	GA029	GA030	• GA031	GA032	GA033	GA034					
	GAD5	GA03>	• GA038	• GA039	GA0400	• GA041	• GA042	• GA043	• GA044	• GA045	• GA046	• GA047	• GA048	GA0491	GA050	• GA051	• GA052	GA053	CA054			÷	_	
8	• GA056	GA057	GA058	GA059	GA060	GA061	GA062	GA063	GA064	GA065	GA066	GA067	GA068	GA069	GA070	GA071	GA072 -	GA073	GA074					
12011/5	GA076	GA077	GA078	GA079	GA080	GA081	GA082	GA083	GA084	GA407	GA408	GA409	GA410	GA406	GA411	GA412 •	GA413	GA414	GA415	GA416	GA417			
	GA086	GA087	GA088	• GA089	060 BA090	GA091	GA092	GA093	GA094	GA419	GA420	G	427	15	GA418	GA421	GA422	GA423		10	- GAA26 (	•GA428	14	
	1	GA105	GA106	GA107	GA108	<sup>6</sup> GA109	GA110	GA111	GA112	GA433							GA430 -	GA431	Chu		-	1	. • .	
	8	GAT75	GATT6	G417>	8 2	CAZ 00	S4129	64127	•	ALA SA				22	2		G	4435	GA098	GA099	· GA100	- GA101	C GA102	

Lode Mining Claim Map of the **GA054** Lode Claim, attached to and made a part of the Location Notice

Map Scale: 1 ''' = 2000'

The Claim is located in: Section(s) 10, 11, T7S, R18E, G&SRM, Pinal County, Arizona.

TIE: The Location Monument of this claim is approximately 16018 feet East and 3738 feet South from the NW corner of Section 8, T7S, R18E, G&SRM, Pinal County, Arizona. The claim is 1500' long x 600' wide.

Monuments are 1-1/2" x 1-1/2" x 5' wood posts projecting at least four feet above the ground. Location monuments are generally set 50' inside the North or South endline along the center of each claim unless otherwise depicted.

J

J

сı Ö

. 1

AMC43602

S

S

D 2:5

When recorded return to: Kennecott Exploration Company 224 North 2200 West Salt Lake City, UT 84116 Attn: Land Department

### ARIZONA NOTICE OF LOCATION (LODE CLAIM)

NOTICE IS HEREBY GIVEN THAT KENNECOTT EXPLORATION COMPANY, whose mailing address is 224 North 2200 West, Salt Lake City, Utah 84116 by its undersigned officer, makes this location of the <u>GA055 Lode Mining Claim</u>, in Pinal County, Arizona.

The	e general course	of the claim is f	rom the North to	South, and said claim is	within the:
	Quarter	Section	Township	Range	
	SW	9	7S	18E	
	G&SRM, Pir	al County, Arizo	ona.		

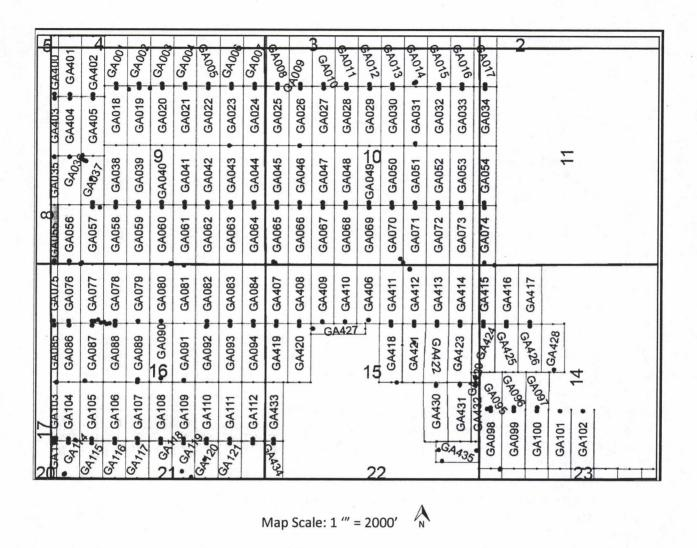
This claim is 1500 feet in length and 180 feet in width. This Notice of Location is posted on the centerline of the claim. The claim runs from the location monument on which this notice is posted 50 feet in a northerly direction to the North end line and 1450 feet in a southerly direction to the South end line. The claim boundaries are marked by six monuments, one at each corner and one at the center of each endline. The location monument on which this notice is posted within Section 9, Township 7S, Range 18E, Pinal County, Arizona, G&SRM, and is approximately 5439 feet East and 5298 feet South from the NW corner of Section 8, Township 7S, Range 18E, G&SRM, Pinal County, Arizona. Witness Post for NE Corner is 1250' NE. Witness Post for NW Corner is 1430' NE. Witness Post for N Endline is 1300' NE.

The undersigned claims the ground as depicted on the map that is attached to a copy of this Notice of Location filed in the office of the County Recorder, Pinal County, Arizona.

The claim has been monumented in accordance with State and Federal law. Corner, end centers and location monuments are posts,  $1-1/2^{"} \times 1-1/2^{"} \times 5'$  projecting at least 4' above the ground.

Located, dated and posted on the ground the 10th day of November, 2015.

By: Erik Best, its Operating Officer



Lode Mining Claim Map of the **GA055** Lode Claim, attached to and made a part of the Location Notice

The Claim is located in: Section(s) 9, T7S, R18E, G&SRM, Pinal County, Arizona.

TIE: The Location Monument of this claim is approximately 5439 feet East and 5298 feet South from the NW corner of Section 8, T7S, R18E, G&SRM, Pinal County, Arizona. Witness Post for NE Corner is 1250' NE. Witness Post for NW Corner is 1430' NE. Witness Post for N Endline is 1300' NE. The claim is 1500' long 180' wide.

Monuments are  $1-1/2'' \ge 1-1/2'' \ge 5''$  wood posts projecting at least four feet above the ground. Location monuments are generally set 50' inside the North or South endline along the center of each claim unless otherwise depicted.

U

5

D 22

GT

When recorded return to: Kennecott Exploration Company 224 North 2200 West Salt Lake City, UT 84116 Attn: Land Department

#### ARIZONA NOTICE OF LOCATION (LODE CLAIM)

NOTICE IS HEREBY GIVEN THAT KENNECOTT EXPLORATION COMPANY, whose mailing address is 224 North 2200 West, Salt Lake City, Utah 84116 by its undersigned officer, makes this location of the <u>GA056 Lode Mining Claim</u>, in Pinal County, Arizona.

The	general course	of the claim is f	rom the North to	South, and said claim is within the:
	Quarter	Section	Township	Range
	SW	9	<b>7</b> S	18E
	G&SRM, Pir	nal County, Arizo	ona.	

This claim is 1500 feet in length and 600 feet in width. This Notice of Location is posted on the centerline of the claim. The claim runs from the location monument on which this notice is posted 50 feet in a northerly direction to the North end line and 1450 feet in a southerly direction to the South end line. The claim boundaries are marked by six monuments, one at each corner and one at the center of each endline. The location monument on which this notice is posted is situated within Section 9, Township 7S, Range 18E, Pinal County, Arizona, G&SRM, and is approximately 5807 feet East and 5299 feet South from the NW corner of Section 8, Township 7S, Range 18E, G&SRM, Pinal County, Arizona. Witness Post for NW Corner is 1250' NE. Witness Post for NE Corner is 630' NE. Witness Post for N Endline is 1060' NE.

The undersigned claims the ground as depicted on the map that is attached to a copy of this Notice of Location filed in the office of the County Recorder, Pinal County, Arizona.

The claim has been monumented in accordance with State and Federal law. Corner, end centers and location monuments are posts,  $1-1/2" \times 1-1/2" \times 5'$  projecting at least 4' above the ground.

Located, dated and posted on the ground the 10th day of November, 2015.

EB

By: Erik Best, its Operating Officer

GA088 GA078 GA089 GA079
GA090
GA091 + G
- 8 -
GA093 • GA083 GA094 • GA084
GA420 GA408
01449 •
•
CCPVD = GA413 GA423 = GA414
-
96045 57845 GA416 96045 97845 GA417 16045 67428

Lode Mining Claim Map of the **GA056** Lode Claim, attached to and made a part of the Location Notice

Map Scale: 1 ''' = 2000'

The Claim is located in: Section(s) 9, T7S, R18E, G&SRM, Pinal County, Arizona.

TIE: The Location Monument of this claim is approximately 5807 feet East and 5299 feet South from the NW corner of Section 8, T7S, R18E, G&SRM, Pinal County, Arizona. Witness Post for NW Corner is 1250' NE. Witness Post for NE Corner is 630' NE. Witness Post for N Endline is 1060' NE. The claim is 1500' long x 600' wide.

Monuments are  $1-1/2'' \ge 1-1/2'' \ge 5''$  wood posts projecting at least four feet above the ground. Location monuments are generally set 50' inside the North or South endline along the center of each claim unless otherwise depicted.

When recorded return to: Kennecott Exploration Company 224 North 2200 West Salt Lake City, UT 84116 Attn: Land Department

# ARIZONA NOTICE OF LOCATION (LODE CLAIM)

NOTICE IS HEREBY GIVEN THAT KENNECOTT EXPLORATION COMPANY, whose mailing address is 224 North 2200 West, Salt Lake City, Utah 84116 by its undersigned officer, makes this location of the <u>GA057 Lode Mining Claim</u>, in Pinal County, Arizona.

The	general course	of the claim is f	rom the North to	South, and said claim is within the:
	Quarter	Section	Township	Range
	SW	9	7S	18E
	G&SRM, Pir	nal County, Arizo	ona.	

This claim is 1500 feet in length and 600 feet in width. This Notice of Location is posted on the centerline of the claim. The claim runs from the location monument on which this notice is posted 50 feet in a northerly direction to the North end line and 1450 feet in a southerly direction to the South end line. The claim boundaries are marked by six monuments, one at each corner and one at the center of each endline. The location monument on which this notice is posted is situated within Section 9, Township 7S, Range 18E, Pinal County, Arizona, G&SRM, and is approximately 6375 feet East and 3849 feet South from the NW corner of Section 8, Township 7S, Range 18E, G&SRM, Pinal County, Arizona. Witness Post for NW Corner is 630' NE. Witness Post for NE Corner is 130' SW. Witness Post for SE Corner is 580' W. Witness Post for S Endline is 290' W.

The undersigned claims the ground as depicted on the map that is attached to a copy of this Notice of Location filed in the office of the County Recorder, Pinal County, Arizona.

The claim has been monumented in accordance with State and Federal law. Corner, end centers and location monuments are posts,  $1-1/2" \times 1-1/2" \times 5'$  projecting at least 4' above the ground.

Located, dated and posted on the ground the 7th day of November, 2015.

E Ber

By: Erik Best, its Operating Officer

GA086 - GA076
GA077
GA078
GA079
GA080
GA081
GA082
GA083
GA084
GA407
GA408
GA409
GA410
GA406
GA411
GA412
GA413
GA414
GA415
GA416 GA417

Lode Mining Claim Map of the **GA057** Lode Claim, attached to and made a part of the Location Notice

Map Scale: 1 ''' = 2000'

The Claim is located in: Section(s) 9, T7S, R18E, G&SRM, Pinal County, Arizona.

TIE: The Location Monument of this claim is approximately 6375 feet East and 3849 feet South from the NW corner of Section 8, T7S, R18E, G&SRM, Pinal County, Arizona. Witness Post for NW Corner is 630' NE. Witness Post for NE Corner is 130' SW. Witness Post for SE Corner is 580' W. Witness Post for S Endline is 290' W. The claim is 1500' long x 600' wide.

Monuments are  $1-1/2'' \times 1-1/2'' \times 5'$  wood posts projecting at least four feet above the ground. Exactly monuments are generally set 50' inside the North or South endline along the center of each claim unless otherwise depicted.

1 1

D

HC HC

5

5

02

00

promine

5

U

2: 52

When recorded return to: Kennecott Exploration Company 224 North 2200 West Salt Lake City, UT 84116 Attn: Land Department

#### ARIZONA NOTICE OF LOCATION (LODE CLAIM)

NOTICE IS HEREBY GIVEN THAT KENNECOTT EXPLORATION COMPANY, whose mailing address is 224 North 2200 West, Salt Lake City, Utah 84116 by its undersigned officer, makes this location of the <u>GA058 Lode Mining Claim</u>, in Pinal County, Arizona.

The general course of the claim is from the North to South, and said claim is within the:QuarterSectionTownshipRangeSW97S18EG&SRM, Pinal County, Arizona.

This claim is 1500 feet in length and 600 feet in width. This Notice of Location is posted on the centerline of the claim. The claim runs from the location monument on which this notice is posted 50 feet in a northerly direction to the North end line and 1450 feet in a southerly direction to the South end line. The claim boundaries are marked by six monuments, one at each corner and one at the center of each endline. The location monument on which this notice is posted is situated within Section 9, Township 7S, Range 18E, Pinal County, Arizona, G&SRM, and is approximately 6942 feet East and 3849 feet South from the NW corner of Section 8, Township 7S, Range 18E, G&SRM, Pinal County, Arizona. Witness Post for SE Corner is 1050' W. Witness Post for NW Corner is 130' SW. Witness Post for SW Corner is 580' W. Witness Post for S Endline is 845' W.

The undersigned claims the ground as depicted on the map that is attached to a copy of this Notice of Location filed in the office of the County Recorder, Pinal County, Arizona.

The claim has been monumented in accordance with State and Federal law. Corner, end centers and location monuments are posts,  $1-1/2^{"} \times 1-1/2^{"} \times 5'$  projecting at least 4' above the ground.

Located, dated and posted on the ground the 7th day of November, 2015.

EB

By: Erik Best, its Operating Officer

	GA086	GA076	GA056	GAU35 •		CA400
4776 GA105 4776 GA105 4776 GA106 4775 GA106 64709 64709 GA109 4720 GA109	GAURO	GAU/6	GA056	-	NOV VU	
$G_{47}$ GA105 $G_{47}$ GA106 $G_{477}$ GA107 $G_{777}$ GA108 $G_{777}$ GA108 $G_{777}$ GA109 $G_{777}$ GA109 $G_{777}$ GA109 $G_{777}$ GA110 $G_{777}$ GA110	4			6403°	64404	GA401
Sq <sub>7/6</sub> GA106 Sq <sub>7/5</sub> GA107 Sq <sub>7/5</sub> GA108 Sq <sub>7/2</sub> GA110 Sq <sub>2/2</sub> GA110	GA087	GA077	GA057	GA03>	GA405	GA402
G4775 GA107	GA088	GA078	GA058	• GA038	GA018	- G400
GA108 GA109 GA109 GA109 GA110	• GA089	GA079	GA059 •	• GA039	GA019	G400
G4720 GA109 G4720 GA110 G4220 GA110	060A0	GA080	GA060	•GA040 <sup>CD</sup>	- GA020	6400
0	• GA091	GA081	GA061	• GA041	GA021	- 6400K
	GA092	GA082	GA062	• GA042	GA022	6A005
111VA 1/2/	. GA093	GA083	GA063	• GA043	GA023	- G400
🛉 GA112	GA094	GA084	GA064	• GA044	GA024	- G400
ACARD CA433	GA419	GA407	GA065	• GA045	GA025	6A008
	GA420	GA408	GA066	• GA046	GA026	600
	G	GA409	GA067	• GA047	GA027	GAON
	A427	GA410	GA068	• GA048	GA028	GA011 -
2	15	• GA406	GA069	-GA0491	GA029	6A012 -
	GA418	GA411	GA070	<ul> <li>GA050</li> </ul>	GA030	GA013-
	GA421	GA412	GA071	<ul> <li>GA051</li> </ul>	• GA031	GAO14.
GA430	• GA422 •	GA413	GA072 •	• GA052	GA032	GA015 -
GA431	• GA423 •	GA414	GA073 •	<ul> <li>GA053</li> </ul>	GA033	64016
GA098	1	GA415	GA074	GA054	GA034	AO17
	- GRA25 GP	GA416				
1 -	- GRAZO GP	GA417				2
GA101	GA428			÷		
5 GA102 .	4					

Lode Mining Claim Map of the **GA058** Lode Claim, attached to and made a part of the Location Notice

Map Scale: 1 ''' = 2000'

The Claim is located in: Section(s) 9, T7S, R18E, G&SRM, Pinal County, Arizona.

TIE: The Location Monument of this claim is approximately 6942 feet East and 3849 feet South from the NW corner of Section 8, T7S, R18E, G&SRM, Pinal County, Arizona. Witness Post for SE Corner is 1050 W. Witness Post for NW Corner is 130' SW. Witness Post for SW Corner is 580' W. Witness Post for S Endline is 845' W. The claim is 1500' long x 600' wide.

Monuments are  $1-1/2'' \times 1-1/2'' \times 5'$  wood posts projecting at least four feet above the ground. Loss tion monuments are generally set 50' inside the North or South endline along the center of each claim otherwise depicted.

U

When recorded return to: Kennecott Exploration Company 224 North 2200 West Salt Lake City, UT 84116 Attn: Land Department

# ARIZONA NOTICE OF LOCATION (LODE CLAIM)

NOTICE IS HEREBY GIVEN THAT KENNECOTT EXPLORATION COMPANY, whose mailing address is 224 North 2200 West, Salt Lake City, Utah 84116 by its undersigned officer, makes this location of the <u>GA059 Lode Mining Claim</u>, in Pinal County, Arizona.

The	e general course	of the claim is f	rom the North to	South, and said claim is within the:
	Quarter	Section	Township	Range
	SW	9	7S	18E
	G&SRM, Pir	nal County, Arizo	ona.	

This claim is 1500 feet in length and 600 feet in width. This Notice of Location is posted on the centerline of the claim. The claim runs from the location monument on which this notice is posted 50 feet in a northerly direction to the North end line and 1450 feet in a southerly direction to the South end line. The claim boundaries are marked by six monuments, one at each corner and one at the center of each endline. The location monument on which this notice is posted is situated within Section 9, Township 7S, Range 18E, Pinal County, Arizona, G&SRM, and is approximately 7510 feet East and 3849 feet South from the NW corner of Section 8, Township 7S, Range 18E, G&SRM, Pinal County, Arizona. Witness Post for SW Corner is 1050' W. Witness Post for SE Corner is 530' E. Witness Post for S Endline is 790' E.

The undersigned claims the ground as depicted on the map that is attached to a copy of this Notice of Location filed in the office of the County Recorder, Pinal County, Arizona.

The claim has been monumented in accordance with State and Federal law. Corner, end centers and location monuments are posts,  $1-1/2^{"} \times 1-1/2^{"} \times 5'$  projecting at least 4' above the ground.

Located, dated and posted on the ground the 7th day of November, 2015.

KENNECOTT EXPLORATION COMPANY

E Bei-

By: Erik Best, its Operating Officer

5

U

N

52

5			1		1 ~		6	10		6	1	R			0	6			L		>			
	GA401	GA402	G400	G400	G400	- 6400	GA005	- GA00	- G400	6A008	6000	GAON	GAO11	6A012	GA013	GAO1A.	GA015	64016	-NONT					
	GA404	GA405 •	GA018	GA019	GA020	GA021	GA022	GA023	GA024	GA025	GA026	GA027	GA028	GA029	GA030	GA031	GA032	GA033	GA034					
	GAU35		GA038	GA039	GA0400	GA041	GA042	GA043	GA044	GA045	GA046	GA047	GA048	GA0491	GA050	GA051	GA052	GA053	GA054			+	=	
α		- 8	- 8	GA059	GA060	GA061	GA062 -	GA063 -	GA064	GA065	GA066	GA067	GA068	GA069	GA070	GA071 -	GA072 -	GA073 -	GA074 -					
	GA076	GA077	GA078	GA079	GA080	GA081	GA082	GA083	GA084	GA407	GA408	GA409	GA410	GA406	GA411	GA412	GA413	GA414	GA415	GA416	GA417			
	GA086	GA087	GA088	GA089	060A0	GA091	GA092 🖷	GA093 🖶	GA094	GA419 🖷	GA420 -	G	A427	15	GA418	GA421	- GA422	GA423	0 64424	- GNA25	- GRA26 (		4	
1	GA104	GA105	GA106	GA107	GA108	<sup>6</sup> GA109	GA110	GA111	GA112	GA433							GA430 -	GA431	3ho - 198		1	-	1.	
20	5	GA775	GA776	GA77>	8 2	CA7 00	C4720	64127		CAA3A				2:	2		G	A435	GA098	GA099	GA100	GA101	52 GA102	

Lode Mining Claim Map of the **GA059** Lode Claim, attached to and made a part of the Location Notice

Map Scale: 1 ''' = 2000'

The Claim is located in: Section(s) 9, T7S, R18E, G&SRM, Pinal County, Arizona.

TIE: The Location Monument of this claim is approximately 7510 feet East and 3849 feet South from the NW corner of Section 8, T7S, R18E, G&SRM, Pinal County, Arizona. Witness Post for SW Corner is 1050' W. Witness Post for SE Corner is 530' E. Witness Post for S Endline is 790' E. The claim is 1500' long x 600' wide.

Monuments are  $1-1/2" \times 1-1/2" \times 5'$  wood posts projecting at least four feet above the ground. Location monuments are generally set 50' inside the North or South endline along the center of each claim unless otherwise depicted.

2011

U

2: 52

. با When recorded return to: Kennecott Exploration Company 224 North 2200 West Salt Lake City, UT 84116 Attn: Land Department

## ARIZONA NOTICE OF LOCATION (LODE CLAIM)

NOTICE IS HEREBY GIVEN THAT KENNECOTT EXPLORATION COMPANY, whose mailing address is 224 North 2200 West, Salt Lake City, Utah 84116 by its undersigned officer, makes this location of the <u>GA060 Lode Mining Claim</u>, in Pinal County, Arizona.

The general course of the claim is from the North to South, and said claim is within the:

	Quarter	Section	Township	Range
	SE	9	<b>7S</b>	18E
- F	SW	9	<b>7S</b>	18E
	G&SRM, Pir	al County, Arizo	ona.	

This claim is 1500 feet in length and 600 feet in width. This Notice of Location is posted on the centerline of the claim. The claim runs from the location monument on which this notice is posted 50 feet in a northerly direction to the North end line and 1450 feet in a southerly direction to the South end line. The claim boundaries are marked by six monuments, one at each corner and one at the center of each endline. The location monument on which this notice is posted is situated within Section 9, Township 7S, Range 18E, Pinal County, Arizona, G&SRM, and is approximately 8077 feet East and 3849 feet South from the NW corner of Section 8, Township 7S, Range 18E, G&SRM, Pinal County, Arizona. Witness Post for SW Corner is 530' E.

The undersigned claims the ground as depicted on the map that is attached to a copy of this Notice of Location filed in the office of the County Recorder, Pinal County, Arizona.

The claim has been monumented in accordance with State and Federal law. Corner, end centers and location monuments are posts,  $1-1/2'' \times 1-1/2'' \times 5'$  projecting at least 4' above the ground.

Located, dated and p	osted on the ground the 7th day of Novembe	r, 2015.	2015	i-
	KENNECOTT EXPLORATION COMPANY	P		
	TR		5	
	Elers		σ	1
	By: Erik Best, its Operating Officer	11	<sup>1</sup> 2	
			52	, 1

E		14					0	6		6	-	R			0	6		6	L	2
	GA401	GA402	G400	- C400	G400	- 6400	GA005	- G4006	- G400	GAOO8	6000	GAON	GAOTT -	6A012	GAON3 -	GAO14.	GA015 -	64016	-N017	4
	GA404	-	GA018	GA019	GA020	GA021	GA022	GA023	GA024	GA025	GA026	GA027	GA028	GA029	GA030	<ul> <li>GA031</li> </ul>	GA032	GA033	GA034	2
	Game	GA03>	GA038	GA039	GA0400	GA041	GA042	GA043	GA044	GA045	GA046	GA047	GA048	GA0491	GA050	GA051	GA052	GA053	GA054	7
0	GA056	GA057	GA058	GA059	GA060 -	GA061	GA062	GA063	GA064	GA065	GA066	GA067	GA068	GA069 -	GA070	GA071	GA072 -	GA073 -	GA074	
	GA076	GA077	GA078	GA079	GA080	GA081	GA082	GA083	GA084	GA407	GA408	GA409	GA410	GA406	GA411	GA412	GA413	GA414	GA415	GA416 GA417
	GA086	GA087	GA088	GA089	06 GA090	GA091	GA092	GA093	GA094	GA419 🖷	GA420 -	G	A427	15	GA418	GA421	GA422	GA423	1 0 GA424	550 400 500 500 500 500 500 500 500 500
17	GA104	GA105	GA106	GA107	GA108	<sup>6</sup> GA109	GA110	GA111	GA112	GA433				1			GA430 -	GA431	SP.C	100 00 00 00 00 00 00 00 00 00 00 00 00
20	8	GA775	GATT6	GATT>	ै ठ २	GAZ C	S4120	SA127	-	-GAA3A				22	2	l	G	A435	GA098	Galog Galog Galog Galog Galog

Lode Mining Claim Map of the **GA060** Lode Claim, attached to and made a part of the Location Notice

Map Scale: 1 ''' = 2000'

The Claim is located in: Section(s) 9, T7S, R18E, G&SRM, Pinal County, Arizona.

TIE: The Location Monument of this claim is approximately 8077 feet East and 3849 feet South from the NW corner of Section 8, T7S, R18E, G&SRM, Pinal County, Arizona. Witness Post for SW Corner is 530' E. Witness Post for S Endline is 250' E. The claim is 1500' long x 600' wide.

Monuments are 1-1/2" x 1-1/2" x 5' wood posts projecting at least four feet above the ground. Location monuments are generally set 50' inside the North or South endline along the center of each claim unless otherwise depicted.

D 2:

52

11

When recorded return to: Kennecott Exploration Company 224 North 2200 West Salt Lake City, UT 84116 Attn: Land Department

#### ARIZONA NOTICE OF LOCATION (LODE CLAIM)

NOTICE IS HEREBY GIVEN THAT KENNECOTT EXPLORATION COMPANY, whose mailing address is 224 North 2200 West, Salt Lake City, Utah 84116 by its undersigned officer, makes this location of the <u>GA061 Lode Mining Claim</u>, in Pinal County, Arizona.

The general course	of the claim is f	rom the North to	South, and said claim is within the	:
Quarter	Section	Township	Range	
SE	9	<b>7S</b>	18E	
G&SRM, Pir	nal County, Arizo	ona.		Ξ.

This claim is 1500 feet in length and 600 feet in width. This Notice of Location is posted on the centerline of the claim. The claim runs from the location monument on which this notice is posted 50 feet in a northerly direction to the North end line and 1450 feet in a southerly direction to the South end line. The claim boundaries are marked by six monuments, one at each corner and one at the center of each endline. The location monument on which this notice is posted is situated within Section 9, Township 7S, Range 18E, Pinal County, Arizona, G&SRM, and is approximately 8645 feet East and 3849 feet South from the NW corner of Section 8, Township 7S, Range 18E, G&SRM, Pinal County, Arizona.

The undersigned claims the ground as depicted on the map that is attached to a copy of this Notice of Location filed in the office of the County Recorder, Pinal County, Arizona.

The claim has been monumented in accordance with State and Federal law. Corner, end centers and location monuments are posts,  $1-1/2" \times 1-1/2" \times 5'$  projecting at least 4' above the ground.

Located, dated and posted on the ground the 7th day of November, 2015.

KENNECOTT EXPLORATION COMPANY

EB .-

By: Erik Best, its Operating Officer

1				œ			4	E
CALL CALUS	-		CA075	CADES	GAU35		GA4UU	T
	-	000000	0/040	00040	03°	GA404	GAAUT	-
GA775 GA105	•	GA087	GA077	GA057	G403>	GA405	GA402	1
G4776 GA106		GA088	GA078	GA058	• GA038	GA018	- G400	Ι.
GA775 GA107		GA089	GA079	GA059	• GA039	GA019	6400	
0 G4 GA108		060A00	GA080	GA060	GA0400	GA020	G400	1
G471 GA109		GA091	GA081	GA061	• GA041	GA021	- 6400	1
G4720 GA110		GA092 🖷	GA082	GA062 •	• GA042	GA022	6A005	
GA127 GA111		GA093 🖶	GA083	GA063	• GA043	GA023	- G400	1
GA112		GA094 🖷	GA084	GA064	• GA044	GA024	- G400	Ι.
ACAND GA433		GA419 🔸	GA407	GA065	GA045	GA025	6 AOOR	
		GA420 =	GA408	GA066	GA046	GA026	600k	1
		G	GA409	GA067	• GA047	GA027	-	R
		4427	GA410	GA068	• GA048	GA028	GA011	1
22	15		GA406	GA069	-GA0491	GA029	6A012 -	
2		GA418	GA411	GA070	• GA050	GA030	GA013	
		GA421	GA412 •	GA071	GA051	• GA031	GAO14.	T
GA430		- GA422	GA413	GA072 -	• GA052	GA032	64015	
GA431	Ċ	GA423 •	GA414	GA073	GA053	GA033	GA016	
GA098 And	I Q	0 04424	GA415	GA074	GA054	GA034	AONT .	
Ψ-	GAOS	- GRA25	GA416					1
1.	GAOS	- GRA26	GA417					>
		•GA428			÷			
52 GA102 .	4		2 1 60					
			5					
							****	
								- 1

Lode Mining Claim Map of the **GA061** Lode Claim, attached to and made a part of the Location Notice

Map Scale: 1 ''' = 2000'

The Claim is located in: Section(s) 9, T7S, R18E, G&SRM, Pinal County, Arizona.

TIE: The Location Monument of this claim is approximately 8645 feet East and 3849 feet South from the NW corner of Section 8, T7S, R18E, G&SRM, Pinal County, Arizona. The claim is 1500' long x 600' wide-

Monuments are  $1-1/2'' \ge 1-1/2'' \ge 50'$  wood posts projecting at least four feet above the ground. Location monuments are generally set 50' inside the North or South endline along the center of each claim Unless otherwise depicted.

52

J

2: 52

When recorded return to: Kennecott Exploration Company 224 North 2200 West Salt Lake City, UT 84116 Attn: Land Department

#### ARIZONA NOTICE OF LOCATION (LODE CLAIM)

NOTICE IS HEREBY GIVEN THAT KENNECOTT EXPLORATION COMPANY, whose mailing address is 224 North 2200 West, Salt Lake City, Utah 84116 by its undersigned officer, makes this location of the <u>GA062 Lode Mining Claim</u>, in Pinal County, Arizona.

The ge	eneral course	of the claim is f	rom the North to	South, and said claim is within the:
	Quarter	Section	Township	Range
	SE	9	7S	18E
	G&SRM, Pir	al County, Arizo	ona.	

This claim is 1500 feet in length and 600 feet in width. This Notice of Location is posted on the centerline of the claim. The claim runs from the location monument on which this notice is posted 50 feet in a northerly direction to the North end line and 1450 feet in a southerly direction to the South end line. The claim boundaries are marked by six monuments, one at each corner and one at the center of each endline. The location monument on which this notice is posted within Section 9, Township 7S, Range 18E, Pinal County, Arizona, G&SRM, and is approximately 9213 feet East and 3849 feet South from the NW corner of Section 8, Township 7S, Range 18E, G&SRM, Pinal County, Arizona.

The undersigned claims the ground as depicted on the map that is attached to a copy of this Notice of Location filed in the office of the County Recorder, Pinal County, Arizona.

The claim has been monumented in accordance with State and Federal law. Corner, end centers and location monuments are posts,  $1-1/2" \times 1-1/2" \times 5'$  projecting at least 4' above the ground.

Located, dated and posted on the ground the 7th day of November, 2015.

F Ber

By: Erik Best, its Operating Officer

A		1			1~	1 .	6	10			-	B		6	0				T	2
	GA401	GA402	- G400	6400	6400	- 6400	64005	G400	- G400	GA008	600		64011	6A012	GA013	GRO1A.	64015	64016	NO17	
20202	-	GA405 -	GA018	GA019	GA020	GA021	GA022	GA023	GA024	GA025	GA026	GA027	GA028	GA029	GA030	• GA031	GA032	GA033	GA034	
- 71.42 P	G40.2	GA03>	• GA038	• GA039	GA0400	• GA041	• GA042	• GA043	GA044	GA045	GA046	GA047	GA048	GA0491	GA050	GA051	GA052	GA053	GA054	÷
8 44114-10	• GA056	GA057	GA058	GA059	GA060	GA061	GA062	GA063	GA064 -	GA065	GA066	GA067	GA068	GA069	GA070	GA071	GA072	GA073	GA074	
1241175	GA076	GA077	GA078	GA079	GA080	GA081	GA082	GA083	GA084	GA407	GA408	GA409	GA410	GA406	GA411	GA412 •	GA413	GA414	GA415	GA416 GA417
CHURFI	GA086	GA087	GA088	• GA089	0604090	GA091	GA092	GA093	GA094	GA419 🖷	GA420 -	G	A427	15	GA418 -	GA421	GA422	GA423	-	92749 92449 64428
17 17	U	GA105	GA106	GA107	GA108	<sup>6</sup> GA109	GA110	GA111	GA112	GA433				÷		- 2	GA430 -	GA431	Gho. 860	604 • • •
20	CA,	GATTS S	GATT6	GA17>	ন্থ হ	SAT O	C4120	64127		CAA3A				22	2		G	4435	GA098	GA102 GA102 GA102 GA102 GA102

Lode Mining Claim Map of the **GA062** Lode Claim, attached to and made a part of the Location Notice

Map Scale: 1 ''' = 2000'

The Claim is located in: Section(s) 9, T7S, R18E, G&SRM, Pinal County, Arizona.

TIE: The Location Monument of this claim is approximately 9213 feet East and 3849 feet South from the NW corner of Section 8, T7S, R18E, G&SRM, Pinal County, Arizona. The claim is 1500' long x 600' wide.

Monuments are  $1-1/2'' \times 1-1/2'' \times 5'$  wood posts projecting at least four feet above the ground. Location monuments are generally set 50' inside the North or South endline along the center of each claim unless otherwise depicted.

5

5 7 7

50

14

N

When recorded return to: Kennecott Exploration Company 224 North 2200 West Salt Lake City, UT 84116 Attn: Land Department

#### ARIZONA NOTICE OF LOCATION (LODE CLAIM)

NOTICE IS HEREBY GIVEN THAT KENNECOTT EXPLORATION COMPANY, whose mailing address is 224 North 2200 West, Salt Lake City, Utah 84116 by its undersigned officer, makes this location of the <u>GA063 Lode Mining Claim</u>, in Pinal County, Arizona.

The general course of the claim is from the North to South, and said claim is within the:QuarterSectionTownshipRangeSE97S18EG&SRM, Pinal County, Arizona.

This claim is 1500 feet in length and 600 feet in width. This Notice of Location is posted on the centerline of the claim. The claim runs from the location monument on which this notice is posted 50 feet in a northerly direction to the North end line and 1450 feet in a southerly direction to the South end line. The claim boundaries are marked by six monuments, one at each corner and one at the center of each endline. The location monument on which this notice is posted is situated within Section 9, Township 7S, Range 18E, Pinal County, Arizona, G&SRM, and is approximately 9780 feet East and 3849 feet South from the NW corner of Section 8, Township 7S, Range 18E, G&SRM, Pinal County, Arizona.

The undersigned claims the ground as depicted on the map that is attached to a copy of this Notice of Location filed in the office of the County Recorder, Pinal County, Arizona.

The claim has been monumented in accordance with State and Federal law. Corner, end centers and location monuments are posts,  $1-1/2^{"} \times 1-1/2^{"} \times 5'$  projecting at least 4' above the ground.

Located, dated and posted on the ground the 7th day of November, 2015.

**KENNECOTT EXPLORATION COMPANY** 

E Bin

By: Erik Best, its Operating Officer

5	GA401	02	6400	GAOOP	G400	GAOO	64005	6400	G400+	64008		R GP	GAOTI	6A012	64013	GAOTA	64015	64016	LION.		2			
# GA400	₽ GA	GA402	8-		-8-	-8-					× -	GAON .	2-8-	-				-8-						
GA403	GA404	GA405	GA018	GA019	GA020	GA021	GA022	GA023	GA024	GA025	GA026	GA027	GA028	GA029	GA030	GA031	GA032	GA033	GA034					
15A035 0	G403	G403>	• GA038	• GA039	•GA0400	• GA041	GA042	GA043	GA044	GA045	GA046	GA047	GA048	GA049-1	GA050	GA051	GA052	GA053	GA054			++	-	
IGAUND R	GA056	GA057	GA058	GA059	GA060	GA061	GA062	GA063	GA064	GA065	GA066	GA067	GA068	GA069	GA070	GA071	GA072	GA073	GA074	÷ X				
GAU/5	GA076	GA077	GA078	GA079	GA080	GA081	GA082	GA083	GA084	GA407	GA408	GA409	GA410	GA406	GA411	GA412 •	GA413	GA414	GA415	GA416	GA417			
<ul> <li>15AU85</li> </ul>	GA086	GA087	GA088	GA089	0604090	GA091	GA092	GA093	GA094	GA419 🔸	GA420 -	G	427	15	GA418	GA421	- GA422	GA423		- GAA25 C		GA428	14	
LGATUS -	GA104	GA105	GA106	GA107	GA108	<sup>6</sup> GA109	GA110	GA111	GA112	GA433							GA430 •	GA431	Ghu 86	PO-	1 -	1	•	
SATT	CAT.	GA175	GATT6	SA11>	82	CAT 6	64720	64127		CAA3A		. 6		22	2	L	G	4 <sub>435</sub>	GA098	GA099	. GA100	. GA101	C GA102	

Lode Mining Claim Map of the **GA063** Lode Claim, attached to and made a part of the Location Notice

Map Scale: 1 ''' = 2000'

The Claim is located in: Section(s) 9, T7S, R18E, G&SRM, Pinal County, Arizona.

TIE: The Location Monument of this claim is approximately 9780 feet East and 3849 feet South from the NW corner of Section 8, T7S, R18E, G&SRM, Pinal County, Arizona. The claim is 1500' long x 600' wide.

Monuments are  $1-1/2'' \ge 1-1/2'' \ge 50'$  inside the North or South endline along the center of each claim unless otherwise depicted.

AMC 4 3 6 0 3

J

D 22

S

14

When recorded return to: Kennecott Exploration Company 224 North 2200 West Salt Lake City, UT 84116 Attn: Land Department

## ARIZONA NOTICE OF LOCATION (LODE CLAIM)

NOTICE IS HEREBY GIVEN THAT KENNECOTT EXPLORATION COMPANY, whose mailing address is 224 North 2200 West, Salt Lake City, Utah 84116 by its undersigned officer, makes this location of the <u>GA064 Lode Mining Claim</u>, in Pinal County, Arizona.

The general course of the claim is from the North to South, and said claim is within the:QuarterSectionTownshipRangeSE97S18EG&SRM, Pinal County, Arizona.

This claim is 1500 feet in length and 600 feet in width. This Notice of Location is posted on the centerline of the claim. The claim runs from the location monument on which this notice is posted 50 feet in a northerly direction to the North end line and 1450 feet in a southerly direction to the South end line. The claim boundaries are marked by six monuments, one at each corner and one at the center of each endline. The location monument on which this notice is posted is situated within Section 9, Township 7S, Range 18E, Pinal County, Arizona, G&SRM, and is approximately 10348 feet East and 3849 feet South from the NW corner of Section 8, Township 7S, Range 18E, G&SRM, Pinal County, Arizona.

The undersigned claims the ground as depicted on the map that is attached to a copy of this Notice of Location filed in the office of the County Recorder, Pinal County, Arizona.

The claim has been monumented in accordance with State and Federal law. Corner, end centers and location monuments are posts,  $1-1/2^{"} \times 1-1/2^{"} \times 5'$  projecting at least 4' above the ground.

Located, dated and posted on the ground the 8th day of November, 2015.

**KENNECOTT EXPLORATION COMPANY** 

TE Br-

By: Erik Best, its Operating Officer

2:2

SAT GATUS		CAUR5	CINACI	CCUAD	- COURE I	13A4U.5	
• G47 GA104	104	GA086	GA076	• GA056	6402		GA401
G4775 GA105	105	GA087	GA077	GA057	G403>	GA405	GA402
G4776 GA106	106	GA088	GA078	GA058	• GA038	GA018	G400
G417> GA107	107	• GA089	GA079	GA059	• GA039	GA019	6400
C G4 GA108	108	060A0	GA080	GA060	GA0400	. GA020	- G400
64709 GA109	109	GA091	GA081	GA061	• GA041	GA021	- GA00
G4720 GA110	110	GA092	GA082	GA062	• GA042	GA022	GA005
GA 127 GA111	111	GA093	GA083	GA063	• GA043	• GA023	- G400
🛉 GA112	112	GA094	GA084	GA084	GA044	GA024	- G400
VCVUD GA433	133	GA419	GA407	GA065	• GA045	GA025	6A008
		GA420 -	GA408	GA066	• GA046	GA026	6000
		G	GA409	GA067 •	• GA047	GA027	GAON
		A427	GA410	GA068	• GA048	GA028	GAOTI -
22		15	GA406	GA069	-GA0491	GA029	6A012
>		GA418	GA411	GA070	<ul> <li>GA050</li> </ul>	- GA030	GA013-
		GA421	GA412 •	GA071	<ul> <li>GA051</li> </ul>	• GA031	GAO14.
GA430	130	• GA422	GA413	GA072 •	<ul> <li>GA052</li> </ul>	GA032	GA015 -
CEA GA431	31	GA423 -	GA414	GA073 •	<ul> <li>GA053</li> </ul>	GA033	64016
₹ 8 8	Ghan 86	<u> </u>	GA415	GA074	GA054	GA034	AONT .
T	GNOS	- GNA25 C	GA416				
1.00	GAOS	- GRA26 0	GA417				
		-GA428			7		
C GA102 •		+					
							-
•							

Lode Mining Claim Map of the **GA064** Lode Claim, attached to and made a part of the Location Notice

The Claim is located in: Section(s) 9, T7S, R18E, G&SRM, Pinal County, Arizona.

TIE: The Location Monument of this claim is approximately 10348 feet East and 3849 feet South from the NW corner of Section 8, T7S, R18E, G&SRM, Pinal County, Arizona. The claim is 1500' long x 600' wide.

Monuments are  $1-1/2'' \times 1-1/2'' \times 5'$  wood posts projecting at least four feet above the ground. Location monuments are generally set 50' inside the North or South endline along the center of each claim unless otherwise depicted.

-	1
	S
4	A
	all was
1	
	dition with
	1 100
	5
	J
4	is
	сл С
	LJ.

J

U

223

11

When recorded return to: Kennecott Exploration Company 224 North 2200 West Salt Lake City, UT 84116 Attn: Land Department

# ARIZONA NOTICE OF LOCATION (LODE CLAIM)

NOTICE IS HEREBY GIVEN THAT KENNECOTT EXPLORATION COMPANY, whose mailing address is 224 North 2200 West, Salt Lake City, Utah 84116 by its undersigned officer, makes this location of the <u>GA065 Lode Mining Claim</u>, in Pinal County, Arizona.

The	general course	of the claim is f	rom the North to	South, and said claim is within the:
	Quarter	Section	Township	Range
	SW	10	7S	18E
	G&SRM, Pir	al County, Arizo	ona.	

This claim is 1500 feet in length and 600 feet in width. This Notice of Location is posted on the centerline of the claim. The claim runs from the location monument on which this notice is posted 50 feet in a northerly direction to the North end line and 1450 feet in a southerly direction to the South end line. The claim boundaries are marked by six monuments, one at each corner and one at the center of each endline. The location monument on which this notice is posted is situated within Section 10, Township 7S, Range 18E, Pinal County, Arizona, G&SRM, and is approximately 10915 feet East and 3849 feet South from the NW corner of Section 8, Township 7S, Range 18E, G&SRM, Pinal County, Arizona. Witness Post for SE Corner is 365' W.

The undersigned claims the ground as depicted on the map that is attached to a copy of this Notice of Location filed in the office of the County Recorder, Pinal County, Arizona.

The claim has been monumented in accordance with State and Federal law. Corner, end centers and location monuments are posts,  $1-1/2" \times 1-1/2" \times 5'$  projecting at least 4' above the ground.

Located, dated and posted on the ground the 8th day of November, 2015.

EB.

By: Erik Best, its Operating Officer

SAT N	L GATUS	<ul> <li>15AU85</li> </ul>	CAU/5	DIGAUSS	- GAU35 +	GA403	•• (-A400
GA7	GA104	GA086	GA076	GA056	G40.3	-	GA401
GATTS S	GA105	GA087	GA077	GA057	GA03>	GA405	GA402
GATT6	GA106	GA088	GA078	GA058	<ul> <li>GA038</li> </ul>	GA018	G400
GA11>	GA107	GA089	• GA079	GA059	• GA039	GA019	6400
8	GA108	0604090	• GA080	GA060	GA0400	GA020	6400
CAT CO	GA109	• GA091	GA081	GA061	• GA041	GA021	- GA00
6443	GA110	GA092	• GA082	GA062	• GA042	GA022	GA005
64127	GA111	GA093	• GA083	GA063	• GA043	GA023	- 6400°
+	GA112	GA094 •	• GA084	GA064 •	• GA044	GA024	- G400
GRA3A	GA433	GA419	• GA407	GA065	• GA045	GA025	GAOOS -
		GA420	• GA408	GA066	• GA046	GA026	600
		G	• GA409	GA067 •	• GA047	GA027	GAON
		4427	• GA410	GA068	• GA048	- GA028	GA011 -
22		15	• GA406	GA069 •	-GA0491	GA029	6A012 -
>		GA418	• GA411	GA070	<ul> <li>GA050</li> </ul>	GA030	GA013 -
L		GA421	• GA412	GA071	<ul> <li>GA051</li> </ul>	<ul> <li>GA031</li> </ul>	GAO14.
G	GA430	GA422	• GA413	GA072 -	• GA052	GA032	GA015
4435	GA431		GA414	GA073	• GA053	GA033	64016
GA098	Chr. 86		GA415	GA074	• GA054	- GA034	1001
GA099		GAA25 G	GA416				
GA100		GNA26 G	GA417				
GA101	1	GA428			7		
C GA102	. • 1	14			-		
2							

Lode Mining Claim Map of the **GA065** Lode Claim, attached to and made a part of the Location Notice

Map Scale: 1 ''' = 2000'

The Claim is located in: Section(s) 10, T7S, R18E, G&SRM, Pinal County, Arizona.

TIE: The Location Monument of this claim is approximately 10915 feet East and 3849 feet South from the NW corner of Section 8, T7S, R18E, G&SRM, Pinal County, Arizona. Witness Post for SE Corner is 365' W. Witness Post for S Endline is 55' NW. The claim is 1500' long x 600' wide.

Monuments are  $1-1/2'' \times 1-1/2'' \times 5'$  wood posts projecting at least four feet above the ground. Exactly monuments are generally set 50' inside the North or South endline along the center of each claim unless otherwise depicted.

P 2: 53

D 2:

5

. 1

When recorded return to: Kennecott Exploration Company 224 North 2200 West Salt Lake City, UT 84116 Attn: Land Department

## ARIZONA NOTICE OF LOCATION (LODE CLAIM)

NOTICE IS HEREBY GIVEN THAT KENNECOTT EXPLORATION COMPANY, whose mailing address is 224 North 2200 West, Salt Lake City, Utah 84116 by its undersigned officer, makes this location of the <u>GA066 Lode Mining Claim</u>, in Pinal County, Arizona.

The general course of the claim is from the North to South, and said claim is within the:QuarterSectionTownshipRangeSW107S18EG&SRM, Pinal County, Arizona.

This claim is 1500 feet in length and 600 feet in width. This Notice of Location is posted on the centerline of the claim. The claim runs from the location monument on which this notice is posted 50 feet in a northerly direction to the North end line and 1450 feet in a southerly direction to the South end line. The claim boundaries are marked by six monuments, one at each corner and one at the center of each endline. The location monument on which this notice is posted is situated within Section 10, Township 7S, Range 18E, Pinal County, Arizona, G&SRM, and is approximately 11483 feet East and 3849 feet South from the NW corner of Section 8, Township 7S, Range 18E, G&SRM, Pinal County, Arizona. Witness Post for SW Corner is 365' W. Witness Post for SE Corner is 900' W. Witness Post for S Endline is 650' W.

The undersigned claims the ground as depicted on the map that is attached to a copy of this Notice of Location filed in the office of the County Recorder, Pinal County, Arizona.

The claim has been monumented in accordance with State and Federal law. Corner, end centers and location monuments are posts,  $1-1/2^{"} \times 1-1/2^{"} \times 5'$  projecting at least 4' above the ground.

Located, dated and posted on the ground the 8th day of November, 2015.

EBer

By: Erik Best, its Operating Officer

SATT	CATU3		GAU/5	15-AUbb	• GE0 35 •	GA403 •	004451
GA7	GA104	GA086	• GA076	• GA056	G403		GA401
GA775	GA105	GA087	GA077	GA057	GA03>	GA405	GA402
GATT6	GA106	GA088	GA078	GA058	• GA038	GA018	G400
×112	GA107	GA089	GA079	GA059	• GA039	GA019	6400
21	GA108	060A0	GA080	GA060	GA0400	GA020	G400
SAZ 6	G4 Z GA109	• GA091	GA081	GA061	<ul> <li>GA041</li> </ul>	GA021	- 6400
54450 C	GA110	GA092	GA082	GA062	• GA042	- GA022	GA005
4122	GA111	GA093	GA083	GA063	• GA043	GA023	- GA00
	GA112	GA094	GA084	GA064	• GA044	GA024	- GA00
CAA3A	GA433	GA419	GA407	GA065	• GA045	GA025	6A008
		GA420	GA408	GAD66	• GA046	GA026	6005
		G	GA409	GA067 •	• GA047	GA027	GAON
		427	GA410	GA068	• GA048	GA028	GAOTI -
22		15	• GA406	GA069	-GA0491	GA029	6A012 -
>	0	GA418	GA411	GA070	• GA050	GA030	6A013
L		GA421	GA412 •	GA071	• GA051	<ul> <li>GA031</li> </ul>	GAO14.
G,	GA430 -	- GA422	GA413	GA072 •	• GA052	GA032	64015
9435	GA431	GA423	GA414	GA073	• GA053	GA033	GA016
GA098	Che		GA415	GA074	GA054	GA034	- LOU
GA099	e ou	GNA25 G	GA416				
GA100		GRA26 G	GA417	2			2
GA101	1				77		
C GA102	1.	14			_		
1							
-							

Lode Mining Claim Map of the **GA066** Lode Claim, attached to and made a part of the Location Notice

Map Scale: 1 ''' = 2000'

The Claim is located in: Section(s) 10, T7S, R18E, G&SRM, Pinal County, Arizona.

TIE: The Location Monument of this claim is approximately 11483 feet East and 3849 feet South from the NW corner of Section 8, T7S, R18E, G&SRM, Pinal County, Arizona. Witness Post for SW Corner is 365 W. Witness Post for SE Corner is 900' W. Witness Post for S Endline is 650' W. The claim is 1500' long x 600' wilde.

Monuments are  $1-1/2" \times 1-1/2" \times 5'$  wood posts projecting at least four feet above the ground. Location monuments are generally set 50' inside the North or South endline along the center of each claim unless otherwise depicted.

P 2: 5L

When recorded return to: Kennecott Exploration Company 224 North 2200 West Salt Lake City, UT 84116 Attn: Land Department

#### ARIZONA NOTICE OF LOCATION (LODE CLAIM)

NOTICE IS HEREBY GIVEN THAT KENNECOTT EXPLORATION COMPANY, whose mailing address is 224 North 2200 West, Salt Lake City, Utah 84116 by its undersigned officer, makes this location of the <u>GA067 Lode Mining Claim</u>, in Pinal County, Arizona.

In	e general course	of the claim is f	rom the North to	South, and said claim is within the:
	Quarter	Section	<b>Township</b>	Range
	SW	10	7S	18E
	G&SRM, Pir	al County, Arizo	ona.	

This claim is 1500 feet in length and 600 feet in width. This Notice of Location is posted on the centerline of the claim. The claim runs from the location monument on which this notice is posted 50 feet in a northerly direction to the North end line and 1450 feet in a southerly direction to the South end line. The claim boundaries are marked by six monuments, one at each corner and one at the center of each endline. The location monument on which this notice is posted is situated within Section 10, Township 7S, Range 18E, Pinal County, Arizona, G&SRM, and is approximately 12050 feet East and 3849 feet South from the NW corner of Section 8, Township 7S, Range 18E, G&SRM, Pinal County, Arizona. Witness Post for SW Corner is 900' W. Witness Post for SE Corner is 1850' E. Witness Post for S Endline is 2150' SE.

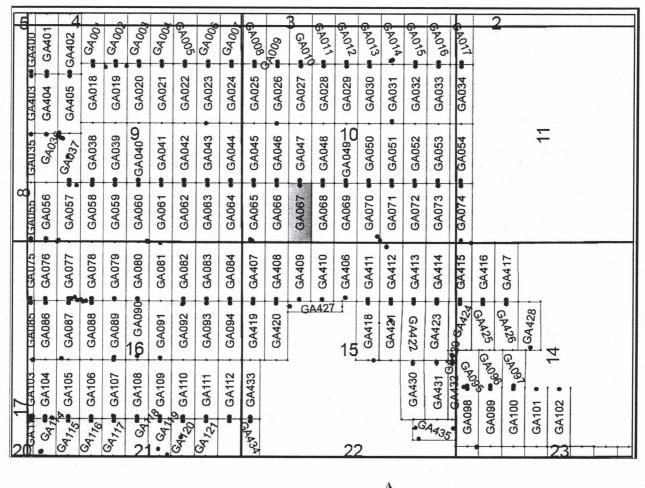
The undersigned claims the ground as depicted on the map that is attached to a copy of this Notice of Location filed in the office of the County Recorder, Pinal County, Arizona.

The claim has been monumented in accordance with State and Federal law. Corner, end centers and location monuments are posts,  $1-1/2^{"} \times 1-1/2^{"} \times 5^{'}$  projecting at least 4' above the ground.

Located, dated and posted on the ground the 8th day of November, 2015.

E Ber

By: Erik Best, its Operating Officer



Lode Mining Claim Map of the **GA067** Lode Claim, attached to and made a part of the Location Notice

Map Scale: 1 ''' = 2000'

The Claim is located in: Section(s) 10, T7S, R18E, G&SRM, Pinal County, Arizona.

TIE: The Location Monument of this claim is approximately 12050 feet East and 3849 feet South from the NW corner of Section 8, T7S, R18E, G&SRM, Pinal County, Arizona. Witness Post for SW Corner is 900' W. Witness Post for SE Corner is 1850' E. Witness Post for S Endline is 2150' SE. The claim is 1500' long x 600' wide.

Monuments are  $1-1/2'' \ge 1-1/2'' \ge 5''$  wood posts projecting at least four feet above the ground. Location monuments are generally set 50' inside the North or South endline along the center of each claim unless otherwise depicted.

. 1

2: 50

P

MC4360

300

U

N

When recorded return to: Kennecott Exploration Company 224 North 2200 West Salt Lake City, UT 84116 Attn: Land Department

#### ARIZONA NOTICE OF LOCATION (LODE CLAIM)

NOTICE IS HEREBY GIVEN THAT KENNECOTT EXPLORATION COMPANY, whose mailing address is 224 North 2200 West, Salt Lake City, Utah 84116 by its undersigned officer, makes this location of the <u>GA068 Lode Mining Claim</u>, in Pinal County, Arizona.

The general course of the claim is from the North to South, and said claim is within the:QuarterSectionTownshipRangeSW107S18EG&SRM, Pinal County, Arizona.

This claim is 1500 feet in length and 600 feet in width. This Notice of Location is posted on the centerline of the claim. The claim runs from the location monument on which this notice is posted 50 feet in a northerly direction to the North end line and 1450 feet in a southerly direction to the South end line. The claim boundaries are marked by six monuments, one at each corner and one at the center of each endline. The location monument on which this notice is posted is situated within Section 10, Township 7S, Range 18E, Pinal County, Arizona, G&SRM, and is approximately 12618 feet East and 3849 feet South from the NW corner of Section 8, Township 7S, Range 18E, G&SRM, Pinal County, Arizona. Witness Post for SW Corner is 1850' E. Witness Post for SE Corner is 1250' SE. Witness Post for S Endline is 1560' SE.

The undersigned claims the ground as depicted on the map that is attached to a copy of this Notice of Location filed in the office of the County Recorder, Pinal County, Arizona.

The claim has been monumented in accordance with State and Federal law. Corner, end centers and location monuments are posts,  $1-1/2" \times 1-1/2" \times 5'$  projecting at least 4' above the ground.

Located, dated and posted on the ground the 7th day of November, 2015.

EB-

By: Erik Best, its Operating Officer

	LTATILLA		4/11A21	CC1251	• 12 H 35 •		HIDD-I
CA7	GA104	GA086	GA076	• GA056	G403		GA401
CATTS	GA105	GA087	GA077	GA057	GA03>	GA405	GA402
GATT6	GA106	GA088	GA078	GA058	• GA038	GA018	- GA00,
GATT>	GA107	• GA089	• GA079	GA059	• GA039	GA019	6400
50 2	GA108	060A090	• GA080	GA060	GA0400	GA020	6400
CA7 00	<sup>6</sup> GA109	• GA091	GA081	GA061	• GA041	GA021	· 6400
C4120	GA110	GA092	GA082	GA062	• GA042	GA022	6A005
64127	GA111	GA093	GA083	GA063	• GA043	GA023	• G400
-	GA112	GA094	GA084	GA064 •	• GA044	GA024	- GA00
-GAA3A	GA433	GA419	GA407	GA065	• GA045	GA025	GAOO8
5		GA420	GA408	GA066	• GA046	GA026	600
		G	• GA409	GA067	• GA047	GA027	GNON
		A427	<ul> <li>GA410</li> </ul>	GAD68	GA048	GA028	GA011 -
22	•	15	• GA406	GA069 •	-GA049-	GA029	6A012
2		GA418	GA411	GA070	• GA050	GA030	GA013
l		GA42M	GA412	GA071	• GA051	• GA031	GAO14.
G	GA430 -	GA422	GA413	GA072 •	• GA052	GA032	GA015 -
A435		GA423	GA414	GA073 •	• GA053	GA033	64016
GA098	GPC	9	GA415	GA074	GA054	GA034	-N017
GA099	e ou	GNA25 C	GA416				Concession of the local division of the loca
GA100	1 -		• GA417				2
GA101					7		
C GA102	02 •	4					
1							
T							

Lode Mining Claim Map of the **GA068** Lode Claim, attached to and made a part of the Location Notice

Map Scale: 1 ''' = 2000'

The Claim is located in: Section(s) 10, T7S, R18E, G&SRM, Pinal County, Arizona.

TIE: The Location Monument of this claim is approximately 12618 feet East and 3849 feet South from the NW corner of Section 8, T7S, R18E, G&SRM, Pinal County, Arizona. Witness Post for SW Corner is 1850 E. Witness Post for SE Corner is 1250' SE. Witness Post for S Endline is 1560' SE. The claim is 1500' long x 600 wide.

Monuments are  $1-1/2'' \times 1-1/2'' \times 5'$  wood posts projecting at least four feet above the ground. Location monuments are generally set 50' inside the North or South endline along the center of each claim unless otherwise depicted.

S

When recorded return to: Kennecott Exploration Company 224 North 2200 West Salt Lake City, UT 84116 Attn: Land Department

## ARIZONA NOTICE OF LOCATION (LODE CLAIM)

NOTICE IS HEREBY GIVEN THAT KENNECOTT EXPLORATION COMPANY, whose mailing address is 224 North 2200 West, Salt Lake City, Utah 84116 by its undersigned officer, makes this location of the <u>GA069 Lode Mining Claim</u>, in Pinal County, Arizona.

Quarter	Section	Township	Range
SE	10	<b>7</b> S	18E
SW	10	<b>7</b> S	18E

This claim is 1500 feet in length and 600 feet in width. This Notice of Location is posted on the centerline of the claim. The claim runs from the location monument on which this notice is posted 50 feet in a northerly direction to the North end line and 1450 feet in a southerly direction to the South end line. The claim boundaries are marked by six monuments, one at each corner and one at the center of each endline. The location monument on which this notice is posted is situated within Section 10, Township 7S, Range 18E, Pinal County, Arizona, G&SRM, and is approximately 13186 feet East and 3849 feet South from the NW corner of Section 8, Township 7S, Range 18E, G&SRM, Pinal County, Arizona. Witness Post for SE Corner is 500' NE. Witness Post for SW Corner is 1250' SE. Witness Post for S Endline is 800' NE.

The undersigned claims the ground as depicted on the map that is attached to a copy of this Notice of Location filed in the office of the County Recorder, Pinal County, Arizona.

The claim has been monumented in accordance with State and Federal law. Corner, end centers and location monuments are posts,  $1-1/2^{"} \times 1-1/2^{"} \times 5^{'}$  projecting at least 4' above the ground.

Located, dated and posted on the ground the 8th day of November, 2015.

**KENNECOTT EXPLORATION COMPANY** 

EIS

By: Erik Best, its Operating Officer

N

5

SULAS		GAU/5	<b>BIGAUED</b>	+ GAU35 +	(-AAII:3 .	
GA104	GA086	GA076	• GA056	G402	1	GA401
GA105	GA087	GA077	GA057	G403>	GA405	GA402
GA106	GA088	GA078	GA058	GA038	GA018	G400
GA107	GA089	• GA079	GA059	<ul> <li>GA039</li> </ul>	- GA019	G400
108	060A090	• GA080	GA060	GA0400	GA020	- G400
G4 2 GA109	• GA091	GA081	GA061	• GA041	GA021	- GA00
GA110	GA092	• GA082	GA062	• GA042	- GA022	64005
GA111	GA093	• GA083	GA063	• GA043	GA023	• G400
GA112	GA094	GA084	GA064 •	• GA044	GA024	- G400
GA433	GA419	GA407	GA065	• GA045	GA025	6A008
	GA420	• GA408	GA066	• GA046	GA026	600
	G	• GA409	GA067	• GA047	GA027	GNOT
	427	GA410	GA068	• GA048	GA028	CHO11
	15	GA406	GAD69	GA0491	GA029	6A012
	GA418	GA411	GA070	GA050	GA030	GA013 -
	GA421	GA412	GA071	• GA051	<ul> <li>GA031</li> </ul>	GAO14.
GA430 -	GA422	GA413	GA072	GA052	GA032	GA015
GA431	GA423	GA414	GA073	GA053	GA033	64016
GNU 86		GA415	GA074	GA054	GA034	- LOUT
GP000	GRA25 Q	GA416				2
1604		03412		7		
· • ·	14		a a	_		
			2 C			
			8			

Lode Mining Claim Map of the **GA069** Lode Claim, attached to and made a part of the Location Notice

Map Scale: 1 ''' = 2000'

The Claim is located in: Section(s) 10, T7S, R18E, G&SRM, Pinal County, Arizona.

TIE: The Location Monument of this claim is approximately 13186 feet East and 3849 feet South from the NW corner of Section 8, T7S, R18E, G&SRM, Pinal County, Arizona. Witness Post for SE Corner is 500' NE. Witness Post for SW Corner is 1250' SE. Witness Post for S Endline is 800' NE. The claim is 1500' long x 600' wide.

Monuments are  $1-1/2'' \times 1-1/2'' \times 5'$  wood posts projecting at least four feet above the ground. Location monuments are generally set 50' inside the North or South endline along the center of each claim unless otherwise depicted.

S

ŧ

U

N

S

14

When recorded return to: Kennecott Exploration Company 224 North 2200 West Salt Lake City, UT 84116 Attn: Land Department

# ARIZONA NOTICE OF LOCATION (LODE CLAIM)

NOTICE IS HEREBY GIVEN THAT KENNECOTT EXPLORATION COMPANY, whose mailing address is 224 North 2200 West, Salt Lake City, Utah 84116 by its undersigned officer, makes this location of the <u>GA070 Lode Mining Claim</u>, in Pinal County, Arizona.

The	general course	of the claim is f	rom the North to	South, and said	claim is within the:
	Quarter	Section	Township	Range	
	SE	10	7S	18E	
	G&SRM, Pir	nal County, Arizo	ona.		

This claim is 1500 feet in length and 600 feet in width. This Notice of Location is posted on the centerline of the claim. The claim runs from the location monument on which this notice is posted 50 feet in a northerly direction to the North end line and 1450 feet in a southerly direction to the South end line. The claim boundaries are marked by six monuments, one at each corner and one at the center of each endline. The location monument on which this notice is posted is situated within Section 10, Township 7S, Range 18E, Pinal County, Arizona, G&SRM, and is approximately 13753 feet East and 3849 feet South from the NW corner of Section 8, Township 7S, Range 18E, G&SRM, Pinal County, Arizona. Witness Post for SE Corner is 45' N. Witness Post for SW Corner is 500' NE. Witness Post for S Endline is 201' NE.

The undersigned claims the ground as depicted on the map that is attached to a copy of this Notice of Location filed in the office of the County Recorder, Pinal County, Arizona.

The claim has been monumented in accordance with State and Federal law. Corner, end centers and location monuments are posts,  $1-1/2^{"} \times 1-1/2^{"} \times 5^{'}$  projecting at least 4' above the ground.

Located, dated and posted on the ground the 8th day of November, 2015.

**KENNECOTT EXPLORATION COMPANY** 

F 15.2

By: Erik Best, its Operating Officer

GA086 • GA075
🕇 GA077
GA088 GA078
GA089 • GA079
GA090 GA080
GA081
GA092 - GA082
🕶 GA083
🕶 GA084
🖶 GA407
GA408
GA409
6410
GA406
<ul> <li>GA411</li> </ul>
GA412
<ul> <li>GA413</li> </ul>
<ul> <li>GA414</li> </ul>
64415 GA415
52449 - GA416
21440 - GA417
•GA428
1

Lode Mining Claim Map of the **GA070** Lode Claim, attached to and made a part of the Location Notice

Map Scale: 1 ''' = 2000'

The Claim is located in: Section(s) 10, T7S, R18E, G&SRM, Pinal County, Arizona.

TIE: The Location Monument of this claim is approximately 13753 feet East and 3849 feet South from the NW corner of Section 8, T7S, R18E, G&SRM, Pinal County, Arizona. Witness Post for SE Corner is 45' N. Witness Post for SW Corner is 500' NE. Witness Post for S Endline is 201' NE. The claim is 1500' long x 600' wide.

Monuments are  $1-1/2'' \ge 1-1/2'' \ge 5''$  wood posts projecting at least four feet above the ground. Location monuments are generally set 50' inside the North or South endline along the center of each claim unless otherwise depicted.

S

When recorded return to: Kennecott Exploration Company 224 North 2200 West Salt Lake City, UT 84116 Attn: Land Department

# ARIZONA NOTICE OF LOCATION (LODE CLAIM)

NOTICE IS HEREBY GIVEN THAT KENNECOTT EXPLORATION COMPANY, whose mailing address is 224 North 2200 West, Salt Lake City, Utah 84116 by its undersigned officer, makes this location of the <u>GA071 Lode Mining Claim</u>, in Pinal County, Arizona.

The general course of the claim is from the North to South, and said claim is within the:QuarterSectionTownshipRangeSE107S18EG&SRM, Pinal County, Arizona.

This claim is 1500 feet in length and 600 feet in width. This Notice of Location is posted on the centerline of the claim. The claim runs from the location monument on which this notice is posted 50 feet in a northerly direction to the North end line and 1450 feet in a southerly direction to the South end line. The claim boundaries are marked by six monuments, one at each corner and one at the center of each endline. The location monument on which this notice is posted is situated within Section 10, Township 7S, Range 18E, Pinal County, Arizona, G&SRM, and is approximately 14321 feet East and 3849 feet South from the NW corner of Section 8, Township 7S, Range 18E, G&SRM, Pinal County, Arizona. Witness Post for SW Corner is 45' N.

The undersigned claims the ground as depicted on the map that is attached to a copy of this Notice of Location filed in the office of the County Recorder, Pinal County, Arizona.

The claim has been monumented in accordance with State and Federal law. Corner, end centers and location monuments are posts,  $1-1/2^{"} \times 1-1/2^{"} \times 5^{'}$  projecting at least 4' above the ground.

Located, dated and posted on the ground the 8th day of November, 2015.

**KENNECOTT EXPLORATION COMPANY** 

EB

By: Erik Best, its Operating Officer

U N сл Г

	L GATU3		LGAU/5	<b>JCAUSS</b>	• GEU35 •	GA403	CA400
CA Z	GA104	GA086	GA076	• GA056	G403		GA401
CATS S	GA105	GA087	GA077	GA057	GA03>	GA405	GA402
GATT6	GA106	GA088	GA078	GA058	• GA038	GA018	- G400
×112	GA107	• GA089	GA079	GA059	• GA039	GA019	- 6400
69	GA108	-060YD	GA080	GA060	-GA0400	GA020	G400
CAT .	<sup>6</sup> GA109	• GA091	GA081	GA061	• GA041	- GA021	- 6400
C4450	GA110	GA092	GA082	GA062	• GA042	GA022	GA005
64123	GA111	GA093	GA083	GA063	• GA043	GA023	- G400
+	GA112	GA094	GA084	GA064 •	• GA044	GA024	- G400
- AA3A	GA433	GA419 🐽	GA407	GA065	• GA045	GA025	6A00b
		GA420 -	GA408	GA066	• GA046	GA026	800b
		G	GA409	GA067	• GA047	GA027	GAON
		427	GA410	GA068	GA048	GA028	GAO11
22		_ 15	GA406	GA069	GA0491	GA029	6A012 -
		GA418 -	GA411	GA070	GA050	GA030	CLOUD
L		GA421	GA412 •	GA071	• GA051	• GA031	GAO14
G,	GA430 -	- GA422	GA413	GA072	• GA052	GA032	CLOUP
4435	GA431	GA423	GA414	GA073	GA053	GA033	GAO16
GA098	GRU		GA415	GA074	GA054	GA034	-POT
GA099	eou eou	-GNA25 G	GA416				
GA100	1		GA417				2
GA101	1	•GA428			Ť		
C GA102		14					
3			1				

Lode Mining Claim Map of the **GA071** Lode Claim, attached to and made a part of the Location Notice

Map Scale: 1 ''' = 2000'

The Claim is located in: Section(s) 10, T7S, R18E, G&SRM, Pinal County, Arizona.

TIE: The Location Monument of this claim is approximately 14321 feet East and 3849 feet South from the NW corner of Section 8, T7S, R18E, G&SRM, Pinal County, Arizona. Witness Post for SW Corner is 45' A. The claim is 1500' long x 600' wide.

Monuments are  $1-1/2^{"} \times 1-1/2^{"} \times 5'$  wood posts projecting at least four feet above the ground. Location monuments are generally set 50' inside the North or South endline along the center of each claim unless otherwise depicted.

When recorded return to: Kennecott Exploration Company 224 North 2200 West Salt Lake City, UT 84116 Attn: Land Department

# ARIZONA NOTICE OF LOCATION (LODE CLAIM)

NOTICE IS HEREBY GIVEN THAT KENNECOTT EXPLORATION COMPANY, whose mailing address is 224 North 2200 West, Salt Lake City, Utah 84116 by its undersigned officer, makes this location of the <u>GA072 Lode Mining Claim</u>, in Pinal County, Arizona.

The general course of the claim is from the North to South, and said claim is within the:QuarterSectionTownshipRangeSE107S18EG&SRM, Pinal County, Arizona.

This claim is 1500 feet in length and 600 feet in width. This Notice of Location is posted on the centerline of the claim. The claim runs from the location monument on which this notice is posted 50 feet in a northerly direction to the North end line and 1450 feet in a southerly direction to the South end line. The claim boundaries are marked by six monuments, one at each corner and one at the center of each endline. The location monument on which this notice is posted is situated within Section 10, Township 7S, Range 18E, Pinal County, Arizona, G&SRM, and is approximately 14888 feet East and 3849 feet South from the NW corner of Section 8, Township 7S, Range 18E, G&SRM, Pinal County, Arizona.

The undersigned claims the ground as depicted on the map that is attached to a copy of this Notice of Location filed in the office of the County Recorder, Pinal County, Arizona.

The claim has been monumented in accordance with State and Federal law. Corner, end centers and location monuments are posts,  $1-1/2'' \times 1-1/2'' \times 5'$  projecting at least 4' above the ground.

Located, dated and posted on the ground the 8th day of November, 2015.

EB

By: Erik Best, its Operating Officer

D N CT

A	T -	1			1 ~						1	R					1_	1		1	2			
	GA401	GA402	- G400	6400	G400	- 6400	6A005	G400	G400	6A008	6005	GAON	GAO11	6A012	GA013	GAO14.	64015	GAONG	A011					
		GA405	GA018	GA019	GA020	GA021	GA022	GA023	GA024	GA025	GA026	GA027	GA028	GA029	GA030	GA031	GA032	GA033	GA034					
• 14AU 35 •	G402	GA03>	• GA038	• GA039	GA0400	• GA041	• GA042	• GA043	• GA044	• GA045	• GA046	• GA047	• GA048	-GA0491	GA050	GA051	GA052	GA053	GA054			11		
8 44114-1	• GA056	GA057	GA058	GA059	GA060	GA061	GA062	GA063	GA064	GA065	GA066	GA067	GA068	GA069	GA070	GA071	GA072	GA073	GA074					
- GAU75	GA076	GA077	GA078	GA079	GA080	GA081	GA082	GA083	GA084	GA407	GA408	GA409	GA410	GA406	GA411	GA412 •	GA413	GA414	GA415	GA416	GA417			
15AU85	GA086	GA087	GA088	GA089	060A0	GA091	GA092	GA093	GA094	GA419 🖷	GA420 -	G	427	15	GA418	GA421	- GA422	GA423	9	- GRA25		GA428	14	
17	-	GA105	GA106	GA107	GA108	<sup>6</sup> GA109	GA110	• GA111	GA112	• GA433							GA430 -	GA431	3bo - 200	Pool.	1	1 1	GA102 •	
20	CA 7	GATTS	GATT6	GA11>	8	Sq Z	64130	6×127		CAA3A				22	2		G	4435	GA	GA	GA	GA	ર્ઝ 23	 
									M	ap S	Scale	e: 1	<i>'''</i> =	200	0'	AN								

Lode Mining Claim Map of the **GA072** Lode Claim, attached to and made a part of the Location Notice

The Claim is located in: Section(s) 10, T7S, R18E, G&SRM, Pinal County, Arizona.

TIE: The Location Monument of this claim is approximately 14888 feet East and 3849 feet South from the NW corner of Section 8, T7S, R18E, G&SRM, Pinal County, Arizona. The claim is 1500' long x 600' wide:

Monuments are  $1-1/2'' \times 1-1/2'' \times 5'$  wood posts projecting at least four feet above the ground. Location monuments are generally set 50' inside the North or South endline along the center of each claim unless otherwise depicted.

11

2: 54

J

P 2: 55

When recorded return to: Kennecott Exploration Company 224 North 2200 West Salt Lake City, UT 84116 Attn: Land Department

#### ARIZONA NOTICE OF LOCATION (LODE CLAIM)

NOTICE IS HEREBY GIVEN THAT KENNECOTT EXPLORATION COMPANY, whose mailing address is 224 North 2200 West, Salt Lake City, Utah 84116 by its undersigned officer, makes this location of the GA073 Lode Mining Claim, in Pinal County, Arizona.

The general course of the claim is from the North to South, and said claim is within the:QuarterSectionTownshipRangeSE107S18EG&SRM, Pinal County, Arizona.

This claim is 1500 feet in length and 600 feet in width. This Notice of Location is posted on the centerline of the claim. The claim runs from the location monument on which this notice is posted 50 feet in a northerly direction to the North end line and 1450 feet in a southerly direction to the South end line. The claim boundaries are marked by six monuments, one at each corner and one at the center of each endline. The location monument on which this notice is posted is situated within Section 10, Township 7S, Range 18E, Pinal County, Arizona, G&SRM, and is approximately 15456 feet East and 3849 feet South from the NW corner of Section 8, Township 7S, Range 18E, G&SRM, Pinal County, Arizona.

The undersigned claims the ground as depicted on the map that is attached to a copy of this Notice of Location filed in the office of the County Recorder, Pinal County, Arizona.

The claim has been monumented in accordance with State and Federal law. Corner, end centers and location monuments are posts,  $1-1/2'' \times 1-1/2'' \times 5'$  projecting at least 4' above the ground.

Located, dated and posted on the ground the 8th day of November, 2015.

E

By: Erik Best, its Operating Officer

न		Δ					10	1.			1	B				T		1	I	1	2			 	
C AAU	GA401	GA402	- 6400	6400	G400,	- 6400	64005	G400	- G400	6A008	600	GAON	CAO11	GA012	GA013	GAO14.	64015	64016	1001	and the second data				8	
(-;AAI13 -		GA405	GA018	GA019	GA020	GA021	GA022	GA023	GA024	GA025	GA026	GA027	GA028	GA029	GA030	• GA031	GA032	GA033	GA034						
(5AU35 •	G402	GA03>	• GA038	• GA039	-GA0400	GA041	GA042	GA043	GA044	GA045	GA046	GA047	GA048	GA0491	GA050	GA051	GA052	GA053	GA054			*	_		
8	• GA056	GA057	GA058	GA059	GA060	GA061	GA062	GA063	GA064	GA065	GA066	GA067	GA068	GA069	GA070	GA071	GA072	GA073	GA074						
- (3AU75	GA076	GA077	GA078	GA079	GA080	GA081	GA082	GA083	GA084	GA407	GA408	GA409	GA410	GA406	GA411	GA412 •	GA413	GA414	GA415	GA416	GA417				
- 15AU85	GA086	GA087	GA088	GA089	060A0	GA091	GA092	GA093	GA094	GA419 🔸	GA420 -	G	427	15	GA418 -	GA421	- GA422	GA423	-	- GRA25 C	- GRA26 0	•GA428	14		
17 - GATUS -	GA104	GA105	GA106	GA107	GA108	G4 Z GA109	GA110	• GA111	GA112	• GA433					<b>8</b> 4		GA430 -	GA431	GP~ € 860	Second .			GA102 • 1		
20	CA 7	GA115	64776	SA11>	୪ 21	CALG.	64730	64 12y		GRA3A				22	2		G,	4435	GA	GA GA	GA .	GA .	§ 23		
									Ma	ap S	cale	:1"	" = 2	2000	)'	AN									

Lode Mining Claim Map of the **GA073** Lode Claim, attached to and made a part of the Location Notice

The Claim is located in: Section(s) 10, T7S, R18E, G&SRM, Pinal County, Arizona.

TIE: The Location Monument of this claim is approximately 15456 feet East and 3849 feet South from the NW corner of Section 8, T7S, R18E, G&SRM, Pinal County, Arizona. The claim is 1500' long x 600' wide.

Monuments are  $1-1/2" \times 1-1/2" \times 5'$  wood posts projecting at least four feet above the ground. Location . monuments are generally set 50' inside the North or South endline along the center of each claim unless otherwise depicted.

5

D 12:

55

. 1

U

2:55

When recorded return to: Kennecott Exploration Company 224 North 2200 West Salt Lake City, UT 84116 Attn: Land Department

# ARIZONA NOTICE OF LOCATION (LODE CLAIM)

NOTICE IS HEREBY GIVEN THAT KENNECOTT EXPLORATION COMPANY, whose mailing address is 224 North 2200 West, Salt Lake City, Utah 84116 by its undersigned officer, makes this location of the <u>GA074 Lode Mining Claim</u>, in Pinal County, Arizona.

The general course of the claim is from the North to South, and said claim is within the:QuarterSectionTownshipRangeSE117S18ESW117S18EG&SRM, Pinal County, Arizona.SW18E

This claim is 1500 feet in length and 600 feet in width. This Notice of Location is posted on the centerline of the claim. The claim runs from the location monument on which this notice is posted 50 feet in a northerly direction to the North end line and 1450 feet in a southerly direction to the South end line. The claim boundaries are marked by six monuments, one at each corner and one at the center of each endline. The location monument on which this notice is posted is situated within Section 11, Township 7S, Range 18E, Pinal County, Arizona, G&SRM, and is approximately 16024 feet East and 3849 feet South from the NW corner of Section 8, Township 7S, Range 18E, G&SRM, Pinal County, Arizona. Witness Post for SE Corner is 30' W. Witness Post for S Endline is 50' N.

The undersigned claims the ground as depicted on the map that is attached to a copy of this Notice of Location filed in the office of the County Recorder, Pinal County, Arizona.

The claim has been monumented in accordance with State and Federal law. Corner, end centers and location monuments are posts,  $1-1/2'' \times 1-1/2'' \times 5'$  projecting at least 4' above the ground.

Located, dated and posted on the ground the 8th day of November, 2015.

By: Erik Best, its Operating Officer

	-	05 GA402	GA018 - G400	GA019 - G400	GA020 - G400	GA021 - G4004	GA022 - 50049	GA023 - G400	GA024 - G400	GA025 - 80049	GA026 4009	GA027 ALOND	GA028 - 1049	GA029 - 20049	GA030 - 61049	GA031 . 4049	GA032 + 61049	GA033 - 91049	GA034 - LUOY		2			
GA035 + GA403		32 GA405		GA039 GA	GA0400 GA	GA041 GA	GA042 GA	GA043 GA	GA044 GA	GA045 GA	GA046 GA	GA047 GA	GA048 GA	GA049-1 GA	GA050 GA	GA051 - GA	GA052 GA	GA053 GA	GA054 - GAI			7		
	9	GA057 G4037	GA058 - GA	GA059 🖶 GA	GA060 - GA(	GA061 - GA	GA062 🕶 GA	GA063 🗝 GA	GA064 🔸 GA	GA065 🖷 GA	GA066 🖷 GA	GA067 🖷 GA	GA068 🖷 GA	GA069 - GA0	GA070 🖶 GA	GA071 🖶 GA	GA072 🖶 GA	GA073 🖶 GA	GA074 - GA					
GAU/5 PG	-	GA077 G	GA078 G	GA079 G	GA080 G	GA081 G	GA082 G	GA083 G	GA084 G	GA407 G	GA408 G	GA409 G	GA410 G	GA406 G	GA411 G	GA412 GA412 G	GA413 G	GA414 G	GA415 G	GA416	GA417			
	GA086	GA087	GA088	• GA089	01 GA090	GA091	GA092	GA093	GA094	GA419 🖷	GA420	G	427	15	GA418	GA421	- GA422	- 1		-GRA25 C	- GRA26	-GA428	14	
	Z GA104	S GA105	3 GA106	GA107	GA108	G42 GA109	GA110	GA111	GA112	GA433				ł	<b>•</b> • •		GA430 -	GA431	Ghn € 860	500 B	GA100 - 6049	GA101 •	GA102 • 1	
E AT	CA1	GA175	GATIG.	CH17>	ର୍ଚ୍ଚ 21	CAZ 60	54,43	6×122		2434				22	2			4435	Ó	Ŭ	ð	0 ·	3 23	

# Lode Mining Claim Map of the **GA074** Lode Claim, attached to and made a part of the Location Notice

Map Scale: 1 ''' = 2000'

The Claim is located in: Section(s) 11, T7S, R18E, G&SRM, Pinal County, Arizona.

TIE: The Location Monument of this claim is approximately 16024 feet East and 3849 feet South from the NW corner of Section 8, T7S, R18E, G&SRM, Pinal County, Arizona. Witness Post for SE Corner is 30' W. Witness Post for S Endline is 50' N. The claim is 1500' long x 600' wide.

Monuments are  $1-1/2'' \ge 1-1/2'' \ge 5''$  wood posts projecting at least four feet above the ground. Location monuments are generally set 50' inside the North or South endline along the center of each claim unless otherwise depicted.

J

U

2:55

When recorded return to: Kennecott Exploration Company 224 North 2200 West Salt Lake City, UT 84116 Attn: Land Department

# ARIZONA NOTICE OF LOCATION (LODE CLAIM)

NOTICE IS HEREBY GIVEN THAT KENNECOTT EXPLORATION COMPANY, whose mailing address is 224 North 2200 West, Salt Lake City, Utah 84116 by its undersigned officer, makes this location of the <u>GA075 Lode Mining Claim</u>, in Pinal County, Arizona.

The general course of the claim is from the North to South, and said claim is within the:QuarterSectionTownshipRangeNW167S18EG&SRM, Pinal County, Arizona.

This claim is 1500 feet in length and 180 feet in width. This Notice of Location is posted on the centerline of the claim. The claim runs from the location monument on which this notice is posted 1450 feet in a northerly direction to the North end line and 50 feet in a southerly direction to the South end line. The claim boundaries are marked by six monuments, one at each corner and one at the center of each endline. The location monument on which this notice is posted within Section 16, Township 7S, Range 18E, Pinal County, Arizona, G&SRM, and is approximately 5435 feet East and 6637 feet South from the NW corner of Section 8, Township 7S, Range 18E, G&SRM, Pinal County, Arizona.

The undersigned claims the ground as depicted on the map that is attached to a copy of this Notice of Location filed in the office of the County Recorder, Pinal County, Arizona.

The claim has been monumented in accordance with State and Federal law. Corner, end centers and location monuments are posts,  $1-1/2^{"} \times 1-1/2^{"} \times 5^{'}$  projecting at least 4' above the ground.

Located, dated and posted on the ground the 8th day of November, 2015.

**KENNECOTT EXPLORATION COMPANY** 

E B-

By: Erik Best, its Operating Officer

5	-	4		2		-	6	6		0		B	0	0	0	0		6	1	1	2			
111742	GA401	GA402	- G400	G400	G400	- 640a	6A005	G400	G400	A008	600	GAON	GAOIN	GA012	GA013	GAONA	GA015	GAO16	-PONT		K,			÷
(3A4113 😁		GA405	GA018	GA019	GA020	GA021	GA022	GA023	GA024	GA025	GA026	GA027	GA028	GA029	GA030	GA031	GA032	GA033	GA034					
GAU35 •	G40.2	G403>	• GA038	• GA039	•GA040 <sup>O</sup>	GA041	GA042	GA043	GA044	GA045	GA046	GA047	GA048	-GA0491	GA050	GA051	GA052	GA053	GA054			11		
ICAUPD 8	• GA056	GA057	GA058	GA059	GA060	GA061	GA062	GA063	GA064	GA065	GA066	GA067	GA068	GA069	GA070	GA071	GA072 -	GA073 -	GA074					
200 CFA8X742 200	GA076	GA077	GA078	GA079	GA080	GA081	GA082	GA083	GA084	GA407	GA408	GA409	GA410	GA406	GA411	GA412 •	GA413	GA414	GA415	GA416	GA417			
CRUR5	GA086	GA087	GA088	GA089	060A0	GA091	GA092	GA093	GA094	GA419 🔸	GA420	G	427	 15	GA418 -	GA421	• GA422	GA423	-	- GAA25 (	- GAA26 (	•GA428		
L GATUS	GA104	GA105	GA106	GA107	GA108	<sup>6</sup> GA109	GA110	• GA111	• GA112	• GA433	<b>-</b>			L			GA430 -	GA431	GPU 860	-00-9-	GA100	2		
	CA.	GA715	GATT6	6477>	ন্থ হ	CA Z	54 ×20	64127		CAA3A				22	2		G,	4435	GA	GA	GA	8 8	3	1

# Lode Mining Claim Map of the **GA075** Lode Claim, attached to and made a part of the Location Notice

Map Scale: 1 ''' = 2000'

The Claim is located in: Section(s) 16, T7S, R18E, G&SRM, Pinal County, Arizona.

TIE: The Location Monument of this claim is approximately 5435 feet East and 6637 feet South from the NW corner of Section 8, T7S, R18E, G&SRM, Pinal County, Arizona. The claim is 1500' long x 180' wide.

Monuments are  $1-1/2'' \ge 1-1/2'' \ge 5''$  wood posts projecting at least four feet above the ground. Location monuments are generally set 50' inside the North or South endline along the center of each claim unless otherwise depicted.

11

23 25

AMC43604

5

J

U

2:55

14

When recorded return to: Kennecott Exploration Company 224 North 2200 West Salt Lake City, UT 84116 Attn: Land Department

# ARIZONA NOTICE OF LOCATION (LODE CLAIM)

NOTICE IS HEREBY GIVEN THAT KENNECOTT EXPLORATION COMPANY, whose mailing address is 224 North 2200 West, Salt Lake City, Utah 84116 by its undersigned officer, makes this location of the <u>GA076 Lode Mining Claim</u>, in Pinal County, Arizona.

The general course of the claim is from the North to South, and said claim is within the:QuarterSectionTownshipRangeNW167S18EG&SRM, Pinal County, Arizona.

This claim is 1500 feet in length and 600 feet in width. This Notice of Location is posted on the centerline of the claim. The claim runs from the location monument on which this notice is posted 1450 feet in a northerly direction to the North end line and 50 feet in a southerly direction to the South end line. The claim boundaries are marked by six monuments, one at each corner and one at the center of each endline. The location monument on which this notice is posted within Section 16, Township 7S, Range 18E, Pinal County, Arizona, G&SRM, and is approximately 5803 feet East and 6639 feet South from the NW corner of Section 8, Township 7S, Range 18E, G&SRM, Pinal County, Arizona.

The undersigned claims the ground as depicted on the map that is attached to a copy of this Notice of Location filed in the office of the County Recorder, Pinal County, Arizona.

The claim has been monumented in accordance with State and Federal law. Corner, end centers and location monuments are posts,  $1-1/2" \times 1-1/2" \times 5'$  projecting at least 4' above the ground.

Located, dated and posted on the ground the 8th day of November, 2015.

**KENNECOTT EXPLORATION COMPANY** 

EB

By: Erik Best, its Operating Officer

4	01	4	0,	00	0	0	GP	0	10	GP P		B	GP	GP	49	GP	GP	GP			2				
002420	GA401	GA402	G400	G400	G400	- GA00	64005	G400	6400	A008	6000	GAON	GAO11	GA012	GA013	GAO14.	GA015	64016	A011						
(3A4U3 🐽		GA405 -	GA018	GA019	GA020	GA021	GA022	GA023	GA024	GA025	GA026	GA027	GA028	GA029	GA030	• GA031	GA032	GA033	GA034						
+ (5AU35 +	G40.5	GA03>	• GA038	• GA039	GA0400	• GA041	• GA042	• GA043	• GA044	• GA045	• GA046	• GA047	• GA048	GA0491	• GA050	• GA051	• GA052	• GA053	GA054						
B GAUPP 8	• GA056	GA057	GA058	GA059	GA060	GA061 •	GA062 •	GA063 •	GA064 •	GA065	GA066	GA067 -	GA068	GA069	GA070	GA071	GA072 -	GA073	GA074						
GAU75	GA076	GA077	GA078	GA079	GA080	GA081	GA082	GA083	GA084	GA407	GA408	GA409	GA410	GA406	GA411	GA412 •	GA413	GA414	GA415	GA416	GA417				
CAUR5	GA086	GA087	GA088	GA089	060Y0	GA091	GA092	GA093	GA094	GA419	GA420	G	427	 15	GA418	GA421	- GA422	GA423	S	- GRA25 (	- GRA26 0	GA428	4		
17 GATUS	GA104	GA105	• GA106	GA107	3A108	G4 2 GA109	GA110	GA111	GA112	GA433				-			GA430 -	GA431	Ghan € 198	e out		1 1	. 20		
20	CA7	CA775	CATT6	CATT>	82	CAZ 6	S4720	64127	-8	ALAA3A				22	2	_	G	A435	GA098	GA099	GA100	GA101	CQ102	-	•
									N	deN	Sca	le: 1	<i>'''</i> =	= 200	20'	A									

Lode Mining Claim Map of the **GA076** Lode Claim, attached to and made a part of the Location Notice

The Claim is located in: Section(s) 16, T7S, R18E, G&SRM, Pinal County, Arizona.

TIE: The Location Monument of this claim is approximately 5803 feet East and 6639 feet South from the NW corner of Section 8, T7S, R18E, G&SRM, Pinal County, Arizona. The claim is 1500' long x 600' wide.

Monuments are  $1-1/2'' \times 1-1/2'' \times 5'$  wood posts projecting at least four feet above the ground. Location monuments are generally set 50' inside the North or South endline along the center of each claim unless otherwise depicted.

2

J

2: 55

14

MC436

10

5

When recorded return to: Kennecott Exploration Company 224 North 2200 West Salt Lake City, UT 84116 Attn: Land Department

# ARIZONA NOTICE OF LOCATION (LODE CLAIM)

NOTICE IS HEREBY GIVEN THAT KENNECOTT EXPLORATION COMPANY, whose mailing address is 224 North 2200 West, Salt Lake City, Utah 84116 by its undersigned officer, makes this location of the <u>GA077 Lode Mining Claim</u>, in Pinal County, Arizona.

The	general course	of the claim is f	rom the North to	South, and said claim is within the:
	Quarter	Section	Township	Range
	NW	16	75	18E
	G&SRM, Pir	nal County, Arizo	ona.	

This claim is 1500 feet in length and 600 feet in width. This Notice of Location is posted on the centerline of the claim. The claim runs from the location monument on which this notice is posted 1450 feet in a northerly direction to the North end line and 50 feet in a southerly direction to the South end line. The claim boundaries are marked by six monuments, one at each corner and one at the center of each endline. The location monument on which this notice is posted is situated within Section 16, Township 7S, Range 18E, Pinal County, Arizona, G&SRM, and is approximately 6370 feet East and 6639 feet South from the NW corner of Section 8, Township 7S, Range 18E, G&SRM, Pinal County, Arizona. Witness Post for NE Corner is 580' W. Witness Post for N Endline is 290' W.

The undersigned claims the ground as depicted on the map that is attached to a copy of this Notice of Location filed in the office of the County Recorder, Pinal County, Arizona.

The claim has been monumented in accordance with State and Federal law. Corner, end centers and location monuments are posts,  $1-1/2" \times 1-1/2" \times 5'$  projecting at least 4' above the ground.

Located, dated and posted on the ground the 8th day of November, 2015.

**KENNECOTT EXPLORATION COMPANY** 

ER

By: Erik Best, its Operating Officer

U

2: 55

5		4				Ĺ	6	1 10		6		ß	10		0	6		10	L	1	2				
	GA401	GA402	G400	G400	G400	6400	64005	6400	G400	-N008	6005	GAON	GAOTT -	GA012	GA013	GRONA.	GA015	GAO16	-NO11						
(5A4U3 🗮 (5A400	GA404 -	GA405	GA018	GA019	GA020	- GA021	GA022	GA023	GA024	GA025	GA026	GA027	GA028	GA029	GA030	• GA031	GA032	GA033	GA034						
1 GAUS5 0	G403	G403>	GA038	GA039	GA0400	GA041	• GA042	• GA043	• GA044	• GA045	GA046	• GA047	<ul> <li>GA048</li> </ul>	GA0491	<ul> <li>GA050</li> </ul>	<ul> <li>GA051</li> </ul>	• GA052	<ul> <li>GA053</li> </ul>	• GA054			÷			
BIGAUDD 8	• GA056	GA057	GA058	GA059	GA060	GA061	GA062	GA063	GA064	GA065	GA066	GA067	GA068	GA069	GA070	GA071	GA072 •	GA073 •	GA074						
- 15AU75	<ul> <li>GA076</li> </ul>	GA077	GA078	• GA079	• GA080	GA081	• GA082	• GA083	• GA084	• GA407	• GA408	• GA409	GA410	• GA406	GA411	• GA412 •	GA413	GA414	GA415	GA416	GA417			-	
- CAURD	GA086 •	GA087	GA088	GA089	060400	GA091	GA092	GA093	GA094	GA419	GA420	G	427	15	GA418	GA421	GA422	GA423	<u> </u>	GNA25 (	GNA26 0	GA428	14		
1 ( SATU3 -	GA104	GA105	• GA106	GA107	GA108	GA109	GA110	GA111	• GA112	• GA433							GA430 -	GA431	3P~ 86	e out			GA102 • 1		
	CA 7	GATIS .	GATI6	G477>	र्छ २	SAZ 6	C4120	64127		GAA3A				22	2		-G	4435	GA	GA	GA	GA	8 23		
									N	1ap :	Scal	e: 1	<i>'''</i> =	200	0'	AN									

Lode Mining Claim Map of the **GA077** Lode Claim, attached to and made a part of the Location Notice

The Claim is located in: Section(s) 16, T7S, R18E, G&SRM, Pinal County, Arizona.

TIE: The Location Monument of this claim is approximately 6370 feet East and 6639 feet South from the NW corner of Section 8, T7S, R18E, G&SRM, Pinal County, Arizona. Witness Post for NE Corner is 580' W. Witness Post for N Endline is 290' W. The claim is 1500' long x 600' wide.

Monuments are  $1-1/2" \ge 1-1/2" \ge 50$  wood posts projecting at least four feet above the ground. Location monuments are generally set 50' inside the North or South endline along the center of each claim unless otherwise depicted.

D 2

S

. 1

J

U

N

5

4

When recorded return to: Kennecott Exploration Company 224 North 2200 West Salt Lake City, UT 84116 Attn: Land Department

# ARIZONA NOTICE OF LOCATION (LODE CLAIM)

NOTICE IS HEREBY GIVEN THAT KENNECOTT EXPLORATION COMPANY, whose mailing address is 224 North 2200 West, Salt Lake City, Utah 84116 by its undersigned officer, makes this location of the <u>GA078 Lode Mining Claim</u>, in Pinal County, Arizona.

The	general course	of the claim is f	rom the North to	South, and said claim is within the:
	Quarter	Section	Township	Range
	NW	16	75	18E
	G&SRM, Pir	al County, Arizo	ona.	

This claim is 1500 feet in length and 600 feet in width. This Notice of Location is posted on the centerline of the claim. The claim runs from the location monument on which this notice is posted 1450 feet in a northerly direction to the North end line and 50 feet in a southerly direction to the South end line. The claim boundaries are marked by six monuments, one at each corner and one at the center of each endline. The location monument on which this notice is posted is situated within Section 16, Township 7S, Range 18E, Pinal County, Arizona, G&SRM, and is approximately 6938 feet East and 6639 feet South from the NW corner of Section 8, Township 7S, Range 18E, G&SRM, Pinal County, Arizona. Witness Post for NE Corner is 1050' W. Witness Post for NW Corner is 580' W. Witness Post for SE Corner is 800' W. Witness Post for N Endline is 845' W.

The undersigned claims the ground as depicted on the map that is attached to a copy of this Notice of Location filed in the office of the County Recorder, Pinal County, Arizona.

The claim has been monumented in accordance with State and Federal law. Corner, end centers and location monuments are posts,  $1-1/2" \times 1-1/2" \times 5'$  projecting at least 4' above the ground.

Located, dated and posted on the ground the 8th day of November, 2015.

**KENNECOTT EXPLORATION COMPANY** 

TE B.

By: Erik Best, its Operating Officer

E		4			10		0	6		6		B			0	6		6	L	2				
	GA401	GA402	- G400	- 6400	6400	- 6400	GA005	- 6400°	- G400	A008	600	GNON	GA011	GA012-	GA013	GAO14.	64015	64016	1004					
- c.uev.,	-	GA405	GA018	GA019	GA020	GA021	GA022	GA023	GA024	GA025	GA026	GA027	GA028	GA029	GA030	GA031	GA032	GA033	GA034					
- 11.11 A	G402	G403>	GA038	GA039	GA0400	GA041	GA042	GA043	GA044	GA045	GA046	GA047	GA048	-GA0491	GA050	GA051	GA052	GA053	GA054		7			
8	• GA056	GA057	GA058	GA059	GA060	GA061	GA062	GA063	GA064	GA065	GA066	GA067	GA068	GA069	GA070	GA071	GA072	GA073 -	GA074					
1-21175	GA076	GA077	GA078	GA079	GA080	GA081	GA082	GA083	GA084	GA407	GA408	GA409	GA410	GA406	GA411	GA412 •	GA413	GA414	GA415	GA416 GA417				
1-4085	GA086	GA087	GA088	GA089	060A00	GA091	GA092	GA093	GA094	GA419 🖷	GA420	G	427	15	GA418	GA421	GA422	GA423	0 CA424	GRA25		14		
17 	0	GA105	GA106	GA107	GA108	<sup>6</sup> GA109	GA110	GA111	GA112	GA433	umerer Bennere B			•			GA430 -	GA431	GNU	1000 B	00 - 60%	•		
20	CA7	GA775	G4776	G411>	र्छ 21	C410	54120 C	12/22	-	ACAASA				22	2		G	A435	GA098	GA099	• GA100 • GA101	C GA102	- 1	•

Lode Mining Claim Map of the **GA078** Lode Claim, attached to and made a part of the Location Notice

Map Scale: 1 ''' = 2000'

The Claim is located in: Section(s) 16, T7S, R18E, G&SRM, Pinal County, Arizona.

TIE: The Location Monument of this claim is approximately 6938 feet East and 6639 feet South from the NW corner of Section 8, T7S, R18E, G&SRM, Pinal County, Arizona. Witness Post for NE Corner is 1050 W. Witness Post for NW Corner is 580' W. Witness Post for SE Corner is 800' W. Witness Post for N Endline is 845' W. The claim is 1500' long x 600' wide.

Monuments are  $1-1/2'' \ge 1-1/2'' \ge 5''$  wood posts projecting at least four feet above the ground. Location monuments are generally set 50' inside the North or South endline along the center of each claim unless otherwise depicted.

When recorded return to: Kennecott Exploration Company 224 North 2200 West Salt Lake City, UT 84116 Attn: Land Department

# ARIZONA NOTICE OF LOCATION (LODE CLAIM)

NOTICE IS HEREBY GIVEN THAT KENNECOTT EXPLORATION COMPANY, whose mailing address is 224 North 2200 West, Salt Lake City, Utah 84116 by its undersigned officer, makes this location of the <u>GA079 Lode Mining Claim</u>, in Pinal County, Arizona.

The g	eneral course	of the claim is f	rom the North to	South, and said claim is	within the:
	Quarter	Section	Township	Range	
	NW	16	<b>7S</b>	18E	
	G&SRM, Pir	nal County, Arizo	ona.		

This claim is 1500 feet in length and 600 feet in width. This Notice of Location is posted on the centerline of the claim. The claim runs from the location monument on which this notice is posted 1450 feet in a northerly direction to the North end line and 50 feet in a southerly direction to the South end line. The claim boundaries are marked by six monuments, one at each corner and one at the center of each endline. The location monument on which this notice is posted is situated within Section 16, Township 7S, Range 18E, Pinal County, Arizona, G&SRM, and is approximately 7505 feet East and 6639 feet South from the NW corner of Section 8, Township 7S, Range 18E, G&SRM, Pinal County, Arizona. Witness Post for NW Corner is 1050' W. Witness Post for NE Corner is 530' E. Witness Post for SW Corner is 800' W. Witness Post for SE Corner is 1215' W. Witness Post for N Endline is 790' E. Witness Post for S Endline is 950' W.

The undersigned claims the ground as depicted on the map that is attached to a copy of this Notice of Location filed in the office of the County Recorder, Pinal County, Arizona.

The claim has been monumented in accordance with State and Federal law. Corner, end centers and location monuments are posts, 1-1/2" x 1-1/2" x 5' projecting at least 4' above the ground.

Located, dated and posted on the ground the 8th day of November, 2015.

**KENNECOTT EXPLORATION COMPANY** 

EB

By: Erik Best, its Operating Officer

S

U

с З

11

5	GA401	GA402	G400	G400	G400	GA00	64005	G400	G400	6A008	600	GAON	GAOTI	6A012	6A013	GAO14.	GA015	GAO16	- PONT		2				
	GA404	GA405 +	GA018	GA019	GA020	GA021	GA022	GA023	GA024	GA025	GA026	GA027	GA028	GA029	GA030	GA031	GA032	GA033	GA034 •						
1-0125	G402	GA03>	• GA038	• GA039	GA0400	• GA041	• GA042	• GA043	• GA044	• GA045	GA046	• GA047	• GA048	-GA049-	GA050	• GA051	GA052	GA053	GA054			<del>,</del>			
8	• GA056	GA057	GA058	GA059	GA060	GA061	GA062	GA063	GA064	GA065	GA066	GA067	GA068	GA069	GA070	GA071	GA072 -	GA073	GA074						
4/11751	• GA076	GA077	GA078	GA079	GA080	GA081	GA082	GA083	GA084	GA407	• GA408	GA409	GA410	GA406	GA411	GA412	GA413	GA414	GA415	GA416	GA417				
	GA086	GA087	GA088	GA089	060A0	GA091	GA092	GA093	GA094	GA419	GA420	G	427	15	GA418	GA421	GA422	GA423		GRA25	GRA26 C	•GA428	14		
		GA105	• GA106	GA107	GA108	G4 2 GA109	GA110	GA111	GA112	GA433	<b>-</b>			ŀ			GA430 -	GA431	GPU 860	Seov.	1 -	•	• 1		
	Gq7	GATIS .	GATIG.	GA11>	ঠ 21	SAZ 6	6413	64127		CAA3A			1	22	2		G,	4435	GA098	. GA099	GA100		20102 23	-	

# Lode Mining Claim Map of the **GA079** Lode Claim, attached to and made a part of the Location Notice

Map Scale: 1 ''' = 2000' N

The Claim is located in: Section(s) 16, T7S, R18E, G&SRM, Pinal County, Arizona.

TIE: The Location Monument of this claim is approximately 7505 feet East and 6639 feet South from the NW corner of Section 8, T7S, R18E, G&SRM, Pinal County, Arizona. Witness Post for NW Corner is 1050 W. Witness Post for NE Corner is 530' E. Witness Post for SW Corner is 800' W. Witness Post for SE Corner is 1215' W. Witness Post for N Endline is 790' E. Witness Post for S Endline is 950' W. The claim is 1500' long x 600' wide.

Monuments are  $1-1/2'' \ge 1-1/2'' \ge 5''$  wood posts projecting at least four feet above the ground. Logation monuments are generally set 50' inside the North or South endline along the center of each claim unless otherwise depicted.

173 ; -

N

When recorded return to: Kennecott Exploration Company 224 North 2200 West Salt Lake City, UT 84116 Attn: Land Department

#### ARIZONA NOTICE OF LOCATION (LODE CLAIM)

NOTICE IS HEREBY GIVEN THAT KENNECOTT EXPLORATION COMPANY, whose mailing address is 224 North 2200 West, Salt Lake City, Utah 84116 by its undersigned officer, makes this location of the <u>GA080 Lode Mining Claim</u>, in Pinal County, Arizona.

The general course of the claim is from the North to South, and said claim is within the:QuarterSectionTownshipRangeNE167S18ENW167S18EG&SRM, Pinal County, Arizona.18E

This claim is 1500 feet in length and 600 feet in width. This Notice of Location is posted on the centerline of the claim. The claim runs from the location monument on which this notice is posted 1450 feet in a northerly direction to the North end line and 50 feet in a southerly direction to the South end line. The claim boundaries are marked by six monuments, one at each corner and one at the center of each endline. The location monument on which this notice is posted is situated within Section 16, Township 7S, Range 18E, Pinal County, Arizona, G&SRM, and is approximately 8073 feet East and 6639 feet South from the NW corner of Section 8, Township 7S, Range 18E, G&SRM, Pinal County, Arizona. Witness Post for NW Corner is 530' E. Witness Post for SW Corner is 1215' W. Witness Post for SE Corner is 1640' W. Witness Post for N Endline is 250' E. Witness Post for S Endline is 1370' W.

The undersigned claims the ground as depicted on the map that is attached to a copy of this Notice of Location filed in the office of the County Recorder, Pinal County, Arizona.

The claim has been monumented in accordance with State and Federal law. Corner, end centers and location monuments are posts, 1-1/2" x 1-1/2" x 5' projecting at least 4' above the ground.

Located, dated and posted on the ground the 8th day of November, 2015.

KENNECOTT EXPLORATION COMPANY

ES.

By: Erik Best, its Operating Officer

UT

υ

2:50

		n nun	CCUALT	GAU35 •	GA4U3 💏	•• GA4UU
GA104	GA086 •	GA076	GA056	G403	GA404 😁	GA401
GA105	GA087	GA077	GA057	GAO3>	GA405	GA402
GA106	GA088	GA078	GA058	GA038	GA018	G400
G4775 GA107	GA089	• GA079	GA059	• GA039	GA019	G400
GA108	060A090	GA080	GA060	GA0400	GA020	G400
G475 GA109	GA091	GA081	GA061	• GA041	GA021	. GA004
G4720 GA110	GA092	• GA082	GA062	• GA042	GA022	GA005
G4727 GA111	GA093	GA083	GA063	• GA043	GA023	- G400
• GA112	GA094	• GA084	GA064	• GA044	GA024	- GA00+
vcvv GA433	GA419	GA407	GA065	• GA045	GA025	6A008
	GA420	GA408	GA066	• GA046	GA026	600
	G	• GA409	GA067 -	• GA047	GA027	GAON
	A427	<ul> <li>GA410</li> </ul>	GA068	• GA048	GA028	GAOT -
	15	• GA406	GA069	GA0491	GA029	6A012
	GA418	GA411	GA070	• GA050	GA030	6A013
•	GA421	GA412	GA071	• GA051	<ul> <li>GA031</li> </ul>	GAO14.
GA430 -	GA422	GA413	GA072	• GA052	GA032	GA015
	GA423	GA414	GA073	• GA053	GA033	GAO16
Ghan 80	9	GA415	GA074	GA054	GA034	- NOA
No.	GNA25 0	• GA416				
	GRA26 0	• GA417				2
•	•GA428			-		
GA102 •	4					Ì
		1	5			
		a				

Lode Mining Claim Map of the **GA080** Lode Claim, attached to and made a part of the Location Notice

Map Scale: 1 ''' = 2000'

The Claim is located in: Section(s) 16, T7S, R18E, G&SRM, Pinal County, Arizona.

TIE: The Location Monument of this claim is approximately 8073 feet East and 6639 feet South from the NW corner of Section 8, T7S, R18E, G&SRM, Pinal County, Arizona. Witness Post for NW Corner is 530 E Witness Post for SW Corner is 1215' W. Witness Post for SE Corner is 1640' W. Witness Post for N Endline is 250' E. Witness Post for S Endline is 1370' W. The claim is 1500' long x 600' wide.

Monuments are 1-1/2" x 1-1/2" x 5' wood posts projecting at least four feet above the ground. Location monuments are generally set 50' inside the North or South endline along the center of each claim unless otherwise depicted.

U

л С

5

When recorded return to: Kennecott Exploration Company 224 North 2200 West Salt Lake City, UT 84116 Attn: Land Department

# ARIZONA NOTICE OF LOCATION (LODE CLAIM)

NOTICE IS HEREBY GIVEN THAT KENNECOTT EXPLORATION COMPANY, whose mailing address is 224 North 2200 West, Salt Lake City, Utah 84116 by its undersigned officer, makes this location of the <u>GA081 Lode Mining Claim</u>, in Pinal County, Arizona.

The	general course	of the claim is f	rom the North to	South, and said claim is within the:
	Quarter	Section	Township	Range
	NE	16	<b>7S</b>	18E
	G&SRM, Pir	nal County, Arizo	ona.	

This claim is 1500 feet in length and 600 feet in width. This Notice of Location is posted on the centerline of the claim. The claim runs from the location monument on which this notice is posted 1450 feet in a northerly direction to the North end line and 50 feet in a southerly direction to the South end line. The claim boundaries are marked by six monuments, one at each corner and one at the center of each endline. The location monument on which this notice is posted is situated within Section 16, Township 7S, Range 18E, Pinal County, Arizona, G&SRM, and is approximately 8640 feet East and 5189 feet South from the NW corner of Section 8, Township 7S, Range 18E, G&SRM, Pinal County, Arizona. Witness Post for SW Corner is 1640' W. Witness Post for SE Corner is 270' SE. Witness Post for S Endline is 1850' W.

The undersigned claims the ground as depicted on the map that is attached to a copy of this Notice of Location filed in the office of the County Recorder, Pinal County, Arizona.

The claim has been monumented in accordance with State and Federal law. Corner, end centers and location monuments are posts,  $1-1/2^{"} \times 1-1/2^{"} \times 5'$  projecting at least 4' above the ground.

Located, dated and posted on the ground the 10th day of November, 2015.

KENNECOTT EXPLORATION COMPANY

By: Erik Best, its Operating Officer

H	400 001	GA401	402	G400	G400	G400	GA OOL	GA005	G400	G400+	GAOOB		GAON	GAOTI	64012	GA013	GAONA	GAO15	64016	CN011		2				
	🐳 GA400	0	• GA402			-8-	-8-	-8-		-8-		<b>*</b>	-	7-8-	-8-	-8-										
	GA4U3		GA405	GA018	GA019	GA020	GA021	GA022	GA023	GA024	GA025	GA026	GA027	GA028	GA029	GA030	• GA031	GA032	GA033	GA034						
	GA035 •	G403	G403>	<ul> <li>GA038</li> </ul>	<ul> <li>GA039</li> </ul>	GA0400	• GA041	• GA042	• GA043	• GA044	• GA045	• GA046	• GA047	• GA048	-GA0491	GA050	GA051	GA052	• GA053	GA054			÷			
C	SCAUSS -	• GA056	GA057	GA058	GA059	GA060	GA061	GA062	GA063	GA064	GA065	GA066	GA067	GA068	GA069	GA070	GA071	GA072	GA073	GA074						
	CAU/5	GA076	GA077	GA078	GA079	GA080	GA081	GA082	GA083	GA084	GA407	GA408	GA409	GA410	GA406	GA411	GA412 •	GA413	GA414	GA415	GA416	GA417				
	GAUR5	GA086	GA087	GA088	GA089	060A0	• GA091	GA092	GA093	GA094	GA419 🖷	GA420	G	427	15	GA418	GA421	GA422	GA423		- GRA25 0	- GRA26 C	•GA428	4		
17	GATU3	GA104	GA105	• GA106	GA107	GA108	G4 Z GA109	GA110	GA111	GA112	GA433	******			•			GA430 -	GA431	Ghn ■ 860	Second .	1	1 .	•		
2	T PS	CA7	64775	GATIG	G411>	र्छ २१	CAZ 60	C4120	4122		CAA3A				22	2		G	4435	GA098	GA099	GA100	GA101	C GA102	•	

Lode Mining Claim Map of the **GA081** Lode Claim, attached to and made a part of the Location Notice

Map Scale: 1 ''' = 2000'

The Claim is located in: Section(s) 16, T7S, R18E, G&SRM, Pinal County, Arizona.

TIE: The Location Monument of this claim is approximately 8640 feet East and 5189 feet South from the NW, corner of Section 8, T7S, R18E, G&SRM, Pinal County, Arizona. Witness Post for SW Corner is 1640. W. Witness Post for SE Corner is 270' SE. Witness Post for S Endline is 1850' W. The claim is 1500' long x 600-wide.

Monuments are  $1-1/2'' \ge 1-1/2'' \ge 5''$  wood posts projecting at least four feet above the ground. Location monuments are generally set 50' inside the North or South endline along the center of each claim unless otherwise depicted.

AMC4360

S

N

5 P 2

S

1 1

When recorded return to: Kennecott Exploration Company 224 North 2200 West Salt Lake City, UT 84116 Attn: Land Department

# ARIZONA NOTICE OF LOCATION (LODE CLAIM)

NOTICE IS HEREBY GIVEN THAT KENNECOTT EXPLORATION COMPANY, whose mailing address is 224 North 2200 West, Salt Lake City, Utah 84116 by its undersigned officer, makes this location of the <u>GA082 Lode Mining Claim</u>, in Pinal County, Arizona.

The g	eneral course	of the claim is f	rom the North to	South, and said clain	n is within the:
	Quarter	Section	Township	Range	
	NE	16	<b>7S</b>	18E	
	G&SRM, Pir	nal County, Arizo	ona.		

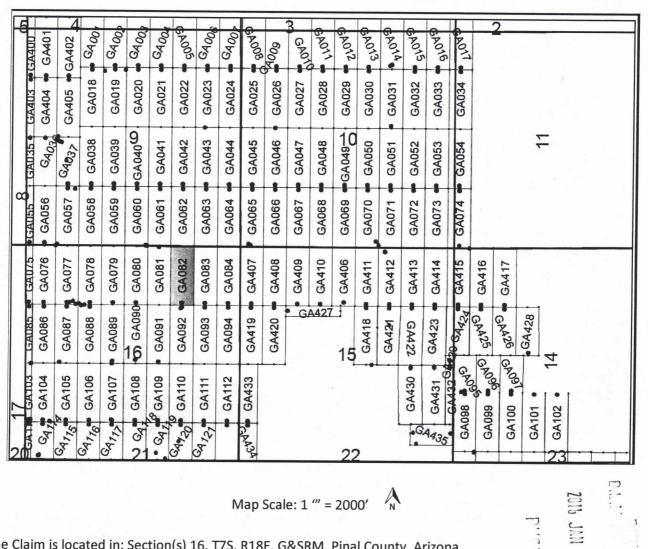
This claim is 1500 feet in length and 600 feet in width. This Notice of Location is posted on the centerline of the claim. The claim runs from the location monument on which this notice is posted 1450 feet in a northerly direction to the North end line and 50 feet in a southerly direction to the South end line. The claim boundaries are marked by six monuments, one at each corner and one at the center of each endline. The location monument on which this notice is posted is situated within Section 16, Township 7S, Range 18E, Pinal County, Arizona, G&SRM, and is approximately 9208 feet East and 6639 feet South from the NW corner of Section 8, Township 7S, Range 18E, G&SRM, Pinal County, Arizona. Witness Post for SW Corner is 270' SE.

The undersigned claims the ground as depicted on the map that is attached to a copy of this Notice of Location filed in the office of the County Recorder, Pinal County, Arizona.

The claim has been monumented in accordance with State and Federal law. Corner, end centers and location monuments are posts,  $1-1/2^{"} \times 1-1/2^{"} \times 5^{'}$  projecting at least 4' above the ground.

Located, dated and posted on the ground the 7th day of November, 2015.

By: Erik Best, its Operating Officer



# Lode Mining Claim Map of the GA082 Lode Claim. attached to and made a part of the Location Notice

The Claim is located in: Section(s) 16, T7S, R18E, G&SRM, Pinal County, Arizona.

TIE: The Location Monument of this claim is approximately 9208 feet East and 6639 feet South from the NW corner of Section 8, T7S, R18E, G&SRM, Pinal County, Arizona. Witness Post for SW Corner is 270' SE. The claim is 1500' long x 600' wide.

Monuments are 1-1/2" x 1-1/2" x 5' wood posts projecting at least four feet above the ground. Location monuments are generally set 50' inside the North or South endline along the center of each claim unless otherwise depicted.

ū

When recorded return to: Kennecott Exploration Company 224 North 2200 West Salt Lake City, UT 84116 Attn: Land Department

#### ARIZONA NOTICE OF LOCATION (LODE CLAIM)

NOTICE IS HEREBY GIVEN THAT KENNECOTT EXPLORATION COMPANY, whose mailing address is 224 North 2200 West, Salt Lake City, Utah 84116 by its undersigned officer, makes this location of the <u>GA083 Lode Mining Claim</u>, in Pinal County, Arizona.

The general course of the claim is from the North to South, and said claim is within the:QuarterSectionTownshipRangeNE167S18EG&SRM, Pinal County, Arizona.

This claim is 1500 feet in length and 600 feet in width. This Notice of Location is posted on the centerline of the claim. The claim runs from the location monument on which this notice is posted 1450 feet in a northerly direction to the North end line and 50 feet in a southerly direction to the South end line. The claim boundaries are marked by six monuments, one at each corner and one at the center of each endline. The location monument on which this notice is posted within Section 16, Township 7S, Range 18E, Pinal County, Arizona, G&SRM, and is approximately 9776 feet East and 6639 feet South from the NW corner of Section 8, Township 7S, Range 18E, G&SRM, Pinal County, Arizona.

The undersigned claims the ground as depicted on the map that is attached to a copy of this Notice of Location filed in the office of the County Recorder, Pinal County, Arizona.

The claim has been monumented in accordance with State and Federal law. Corner, end centers and location monuments are posts,  $1-1/2^{"} \times 1-1/2^{"} \times 5'$  projecting at least 4' above the ground.

Located, dated and posted on the ground the 7th day of November, 2015.

**KENNECOTT EXPLORATION COMPANY** 

EBE

By: Erik Best, its Operating Officer

S

T

5

A		1			1	1.	6	1 10			1	R			0				IL	1	2		
, UID770	GA401	GA402	- G400	- G400	G400	- GA00	6005	- G400	- G400	6A008	6005	GAON	GAOT	GAO12	GA013	GROVA.	GRONS.	GAO16	101				×.
	GA404	GA405 🔸	GA018	GA019	GA020	. GA021	GA022	GA023	GA024	GA025	GA026	GA027	GA028	GA029	GA030	<ul> <li>GA031</li> </ul>	GA032	GA033	GA034				
GAU35 •	G403	G403>	• GA038	• GA039	•GA0400	• GA041	• GA042	• GA043	• GA044	• GA045	• GA046	• GA047	• GA048	GA0491	• GA050	• GA051	• GA052	• GA053	GA054			<del>,</del>	
64055 8	• GA056	GA057	GA058	GA059	GA060	GA061	GA062	GA063	GA064	GA065	GA066	GA067	GA068	GA069	GA070	GA071	GA072	GA073	GA074				
15AU75	• GA076	GA077	GA078	GA079	GA080	GA081	GA082	GA083	GA084	GA407	GA408	GA409	GA410	GA406	GA411	GA412	GA413	GA414	GA415	GA416	GA417		
5.4085	GA086	GA087	GA088	GA089	060A0	GA091	GA092	GA093	GA094	GA419	GA420	G	427	15	GA418	GA421	GA422	GA423	20 GA424	- GRA25	- GRA26	GA428	
17 - GATUS -	GA104	GA105	GA106	GA107	GA108	<sup>6</sup> GA109	GA110	GA111	GA112	GA433	j			L			GA430 •	GA431	GP~ 86	Seov.		• • • •	
20	CA,	CA175	GA176	SATT>	୪ 21	CA ZO	54×20	5×122		CAA3A				22	2		-G	4435	GA098	GA099	GA100	GA101	
									N	1ap :	Scal	e: 1	‴ =	200	0'	AN							

Lode Mining Claim Map of the **GA083** Lode Claim, attached to and made a part of the Location Notice

The Claim is located in: Section(s) 16, T7S, R18E, G&SRM, Pinal County, Arizona.

TIE: The Location Monument of this claim is approximately 9776 feet East and 6639 feet South from the NW corner of Section 8, T7S, R18E, G&SRM, Pinal County, Arizona. The claim is 1500' long x 600' wide

Monuments are  $1-1/2'' \times 1-1/2'' \times 5'$  wood posts projecting at least four feet above the ground. Location monuments are generally set 50' inside the North or South endline along the center of each claim unless otherwise depicted.

1 1

2:57

S

-

When recorded return to: Kennecott Exploration Company 224 North 2200 West Salt Lake City, UT 84116 Attn: Land Department

# ARIZONA NOTICE OF LOCATION (LODE CLAIM)

NOTICE IS HEREBY GIVEN THAT KENNECOTT EXPLORATION COMPANY, whose mailing address is 224 North 2200 West, Salt Lake City, Utah 84116 by its undersigned officer, makes this location of the <u>GA084 Lode Mining Claim</u>, in Pinal County, Arizona.

The general course	of the claim is f	rom the North to	South, and said claim is within the:
Quarter	Section	Township	Range
NE	16	<b>7S</b>	18E
G&SRM, Pi	nal County, Arizo	ona.	

This claim is 1500 feet in length and 600 feet in width. This Notice of Location is posted on the centerline of the claim. The claim runs from the location monument on which this notice is posted 1450 feet in a northerly direction to the North end line and 50 feet in a southerly direction to the South end line. The claim boundaries are marked by six monuments, one at each corner and one at the center of each endline. The location monument on which this notice is posted is situated within Section 16, Township 7S, Range 18E, Pinal County, Arizona, G&SRM, and is approximately 10343 feet East and 6639 feet South from the NW corner of Section 8, Township 7S, Range 18E, G&SRM, Pinal County, Arizona.

The undersigned claims the ground as depicted on the map that is attached to a copy of this Notice of Location filed in the office of the County Recorder, Pinal County, Arizona.

The claim has been monumented in accordance with State and Federal law. Corner, end centers and location monuments are posts,  $1-1/2'' \times 1-1/2'' \times 5'$  projecting at least 4' above the ground.

Located, dated and posted on the ground the 7th day of November, 2015.

FBro

By: Erik Best, its Operating Officer

JAN 15 N 5

A		1	1			1.	1_		Γ.		1	R	1	1		1	T	1	11	1	2			 
	GA401	GA402	G400	G400	G400	GA00	64005	G400	G400	6A008	600	GAON	GAOTT	GA012	GA013	GAONA.	GA015	GAO16	-NOT					
GA403	GA404 +	GA405 +	GA018	GA019	GA020	GA021	GA022	GA023	GA024	GA025	GA026	GA027	GA028	GA029	GA030	GA031	GA032 •	GA033 •	GA034 •					
GA035 •	G403	GAO3>	GA038	• GA039	•GA0400	• GA041	• GA042	GA043	• GA044	GA045	GA046	• GA047	• GA048	GA0491	GA050	GA051	GA052	GA053	GA054			<del>,</del>		
S CAUPS	• GA056	GA057	GA058	GA059	GA060	GA061	GA062	GA063	GA064	GA065	GA066	GA067	GA068	GA069	GA070	GA071	GA072	GA073	GA074					
GAU/5	• GA076	GA077	GA078	GA079	GA080	GA081	• GA082	GA083	GA084	GA407	GA408	GA409	GA410	GA406	GA411	GA412	GA413	GA414	GA415	GA416	GA417			
15AU85	GA086	GA087	GA088	GA089	060A0	GA091	GA092	GA093	GA094	GA419	GA420	G	427	15	GA418	GA421	GA422	GA423	20 64424	- GRA25		•GA428	14	
17 - 5A103	GA104	GA105	GA106	GA107	GA108	<sup>6</sup> GA109	GA110	GA111	GA112	GA433				1			GA430 •	GA431	Ghan 860	Seou"		•	• 1	
20	CA 7	GA175	G4776	64712	र्छ २	CA7 00	64/20	64127	-	CAA3A				22	2		G	4435	GA098	GA099	. GA100	- GA101	C GA102	
									N	1ap	Scal	e: 1	<i>'''</i> =	200	0'	A								

Lode Mining Claim Map of the **GA084** Lode Claim, attached to and made a part of the Location Notice

The Claim is located in: Section(s) 16, T7S, R18E, G&SRM, Pinal County, Arizona.

TIE: The Location Monument of this claim is approximately 10343 feet East and 6639 feet South from the NW corner of Section 8, T7S, R18E, G&SRM, Pinal County, Arizona. The claim is 1500' long x 600' wide

Monuments are  $1-1/2'' \times 1-1/2'' \times 5'$  wood posts projecting at least four feet above the ground. Location monuments are generally set 50' inside the North or South endline along the center of each claim unless otherwise depicted.

σ

2: 59

. 4

0

-----

5

0

S

U

2:50

When recorded return to: Kennecott Exploration Company 224 North 2200 West Salt Lake City, UT 84116 Attn: Land Department

# ARIZONA NOTICE OF LOCATION (LODE CLAIM)

NOTICE IS HEREBY GIVEN THAT KENNECOTT EXPLORATION COMPANY, whose mailing address is 224 North 2200 West, Salt Lake City, Utah 84116 by its undersigned officer, makes this location of the <u>GA085 Lode Mining Claim</u>, in Pinal County, Arizona.

The general course of the claim is from the North to South, and said claim is within the:QuarterSectionTownshipRangeSW167S18ENW167S18EG&SRM, Pinal County, Arizona.SW16

This claim is 1500 feet in length and 180 feet in width. This Notice of Location is posted on the centerline of the claim. The claim runs from the location monument on which this notice is posted 50 feet in a northerly direction to the North end line and 1450 feet in a southerly direction to the South end line. The claim boundaries are marked by six monuments, one at each corner and one at the center of each endline. The location monument on which this notice is posted is situated within Section 16, Township 7S, Range 18E, Pinal County, Arizona, G&SRM, and is approximately 5444 feet East and 6744 feet South from the NW corner of Section 8, Township 7S, Range 18E, G&SRM, Pinal County, Arizona. Witness Post for SW Corner is 60' E. Witness Post for S Endline is 140' E.

The undersigned claims the ground as depicted on the map that is attached to a copy of this Notice of Location filed in the office of the County Recorder, Pinal County, Arizona.

The claim has been monumented in accordance with State and Federal law. Corner, end centers and location monuments are posts,  $1-1/2^{"} \times 1-1/2^{"} \times 5'$  projecting at least 4' above the ground.

Located, dated and posted on the ground the 8th day of November, 2015.

EBar

By: Erik Best, its Operating Officer

ľ	400 400	GA401	402	G400	G400	G400	GAOON	64005	G400	G400	GAOOB	1	GAON	GAOTI	GA012	64013	GAOTA	GA015	64016	A011		2				
	€ GA400	-8-	• GA402			-	-8-	-8-	-8-	-			-	7-8-	-8-	-8-			- 8-	+						
	GA403	GA404	GA405	GA018	GA019	GA020	GA021	GA022	• GA023	GA024	. GA025	GA026	GA027	GA028	GA029	GA030	<ul> <li>GA031</li> </ul>	GA032	GA033	GA034						
	GAU35 0	6402	GA03>	GA038	GA039	GA0400	GA041	GA042	GA043	GA044	GA045	GA046	GA047	GA048	GA049-1	GA050	GA051	GA052	GA053	GA054			4	_		
	x		1.	GA058	GA059	-	61 -	62 -	63	64	)65 <b>•</b>	990	67	-			-	-	1	8						
	<b>CCAUDS</b>	GA056	GA057	GAC	GAG	GA060	GA061	GA062	GA063	GA064	GA065	GA066	GA067	GA068	GA069	GA070	GA071	GA072	GA073	GA074						
	GAU75	GA076	GA077	GA078	GA079	GA080	GA081	GA082	GA083	GA084	GA407	GA408	GA409	GA410	GA406	GA411	GA412	GA413	GA414	GA415	GA416	GA417				
	15/211815 - C	GA086 -	GA087 🐂	GA088	GA089	0604090	GA091	GA092 🔸	GA093 🖷	GA094 -	GA419 🖷	GA420 -	G	A427		GA418 -	GA42M -	• GA		-	- GNA25		•GA428			
	1574	GA	GA	GA	GA	16	• GA	GA	GA	. GA	GA	GA.			15	GĄ	Ğ	GA422 -			25 GP	26 GP	GA	14		
-	GATUS	GA104	GA105	GA106	GA107	GA108	<sup>6</sup> GA109	GA110	GA111	GA112	GA433							GA430	GA431		GN09 6	-			1	
+	SATIN	a an					CA Z	0 -			CAA3A				22		l		A435		GA099	GA100	GA101	C GA102		

Lode Mining Claim Map of the **GA085** Lode Claim, attached to and made a part of the Location Notice

Map Scale: 1 ''' = 2000' 💦

The Claim is located in: Section(s) 16, T7S, R18E, G&SRM, Pinal County, Arizona.

TIE: The Location Monument of this claim is approximately 5444 feet East and 6744 feet South from the NW corner of Section 8, T7S, R18E, G&SRM, Pinal County, Arizona. Witness Post for SW Corner is 60' E. Witness Post for S Endline is 140' E. The claim is 1500' long x 180' wide.

Monuments are  $1-1/2'' \ge 1-1/2'' \ge 5''$  wood posts projecting at least four feet above the ground. Location monuments are generally set 50' inside the North or South endline along the center of each claim unless otherwise depicted.

202

CT

14

2015

S

U

2

1

When recorded return to: Kennecott Exploration Company 224 North 2200 West Salt Lake City, UT 84116 Attn: Land Department

#### ARIZONA NOTICE OF LOCATION (LODE CLAIM)

NOTICE IS HEREBY GIVEN THAT KENNECOTT EXPLORATION COMPANY, whose mailing address is 224 North 2200 West, Salt Lake City, Utah 84116 by its undersigned officer, makes this location of the <u>GA086 Lode Mining Claim</u>, in Pinal County, Arizona.

The general course of the claim is from the North to South, and said claim is within the:QuarterSectionTownshipRangeSW167S18ENW167S18EG&SRM, Pinal County, Arizona.ImageImage

This claim is 1500 feet in length and 600 feet in width. This Notice of Location is posted on the centerline of the claim. The claim runs from the location monument on which this notice is posted 50 feet in a northerly direction to the North end line and 1450 feet in a southerly direction to the South end line. The claim boundaries are marked by six monuments, one at each corner and one at the center of each endline. The location monument on which this notice is posted is situated within Section 16, Township 7S, Range 18E, Pinal County, Arizona, G&SRM, and is approximately 5804 feet East and 6744 feet South from the NW corner of Section 8, Township 7S, Range 18E, G&SRM, Pinal County, Arizona.

The undersigned claims the ground as depicted on the map that is attached to a copy of this Notice of Location filed in the office of the County Recorder, Pinal County, Arizona.

The claim has been monumented in accordance with State and Federal law. Corner, end centers and location monuments are posts,  $1-1/2" \times 1-1/2" \times 5'$  projecting at least 4' above the ground.

Located, dated and posted on the ground the 8th day of November, 2015.

E Ber

By: Erik Best, its Operating Officer

E CATH	GATU3	GAUR5	CIUNED 1	- GAUPP	• GEU 35 •	(5A4U3 •	00440
CA7	GA104	GA086	GA076	GA056	G403		- GA401
G4175	GA105	GA087	GA077	GA057	GAU3>	GA405	GA402
CATT6	GA106	GA088	GA078	GA058	• GA038	GA018	G400
GATT>	GA107	GA089	GA079	GA059	• GA039	GA019	6400
र्छ २१	GA108	060A0	GA080	GA060	GA0400	- GA020	- G400
SAZ 6	6 GA109	GA091	GA081	GA061 •	• GA041	GA021	· 6400
S4720	GA110	GA092	GA082	GA062 •	• GA042	GA022	6A005
64127	GA111	GA093	GA083	GA063	• GA043	GA023	- G400
•	GA112	GA094	GA084	GA064 •	• GA044	GA024	- GA00
CAA3A	GA433	GA419	GA407	GA065 -	• GA045	GA025	6A008
		GA420	GA408	GA066	• GA046	GA026	600
		G	GA409	GA067 •	• GA047	GA027	GAON
		427	GA410	GA068	• GA048	GA028	GAO11
22		15	GA406	GA069	-GA049-	GA029	GAO12
2		GA418	GA411	GA070	<ul> <li>GA050</li> </ul>	GA030	GA013
1		GA42M	GA412 •	GA071	• GA051	• GA031	GAO14.
G	GA430 -	GA422	GA413	GA072 •	• GA052	GA032	GA015 -
A435	GA431	GA423	GA414	GA073	<ul> <li>GA053</li> </ul>	GA033	64016
GA098	3PUL		GA415	GA074	GA054	GA034	-A017
GA099		6	GA416	8			
GA100	-		GA417	÷			2
					11		
C GA102	• 1	F					
-							
•							

Lode Mining Claim Map of the GA086 Lode Claim, attached to and made a part of the Location Notice

Map Scale: 1 ''' = 2000'

The Claim is located in: Section(s) 16, T7S, R18E, G&SRM, Pinal County, Arizona.

TIE: The Location Monument of this claim is approximately 5804 feet East and 6744 feet South from the NW corner of Section 8, T7S, R18E, G&SRM, Pinal County, Arizona. The claim is 1500' long x 600' wide.

5 Monuments are 1-1/2" x 1-1/2" x 5' wood posts projecting at least four feet above the ground. Location monuments are generally set 50' inside the North or South endline along the center of each claim unless otherwise depicted. U

7

. 1

N G

D

MC43605

When recorded return to: Kennecott Exploration Company 224 North 2200 West Salt Lake City, UT 84116 Attn: Land Department

# ARIZONA NOTICE OF LOCATION (LODE CLAIM)

NOTICE IS HEREBY GIVEN THAT KENNECOTT EXPLORATION COMPANY, whose mailing address is 224 North 2200 West, Salt Lake City, Utah 84116 by its undersigned officer, makes this location of the <u>GA087 Lode Mining Claim</u>, in Pinal County, Arizona.

The general course of the claim is from the North to South, and said claim is within the:QuarterSectionTownshipRangeSW167S18ENW167S18EG&SRM, Pinal County, Arizona.Section18E

This claim is 1500 feet in length and 600 feet in width. This Notice of Location is posted on the centerline of the claim. The claim runs from the location monument on which this notice is posted 50 feet in a northerly direction to the North end line and 1450 feet in a southerly direction to the South end line. The claim boundaries are marked by six monuments, one at each corner and one at the center of each endline. The location monument on which this notice is posted is situated within Section 16, Township 7S, Range 18E, Pinal County, Arizona, G&SRM, and is approximately 6372 feet East and 6744 feet South from the NW corner of Section 8, Township 7S, Range 18E, G&SRM, Pinal County, Arizona. Witness Post for SE Corner is 450' NW. Witness Post for S Endline is 160' W.

The undersigned claims the ground as depicted on the map that is attached to a copy of this Notice of Location filed in the office of the County Recorder, Pinal County, Arizona.

The claim has been monumented in accordance with State and Federal law. Corner, end centers and location monuments are posts,  $1-1/2'' \times 1-1/2'' \times 5'$  projecting at least 4' above the ground.

Located, dated and posted on the ground the 8th day of November, 2015.

E Ber

By: Erik Best, its Operating Officer

N UT CT

GA104 GA105 GA105 GA107 GA108 GA108	GA086		CENAL	CEUNE	e cupper	e GA4UU
GA104 GA105 GA106 GA107 GA108 GA108	8-84	GA076			-	
GA105 GA106 GA107 GA108 GA109	-54		GA056	G403	GA404 😁	GA401
GA106 GA107 GA108 GA108		GA077	GA057	GA03>	GA405	GA402
GA107 GA108 PGA109	GA088	GA078	GA058	• GA038	GA018	- G400
GA108	-	GA079	GA059	• GA039	GA019	6400
<sup>2</sup> GA109	060A0	GA080	GA060	GA0400	GA020	G400
	GA091 0	GA081	GA061 •	• GA041	GA021	- 6400
GA110	GA092 • (	GA082	GA062	• GA042	GA022	64005
GA111	GA093 • (	GA083	GA063	• GA043	GA023	G400
GA112	GA094 🕶 (	GA084	GA064 •	• GA044	GA024	G400
46440 GA433	GA419 🕶 (	GA407	GA065 -	• GA045	GA025	6A008
	GA420 - (	GA408	GA066	• GA046	GA026	6004
		GA409	GA067	• GA047	GA027	GNON
	427	GA410	GA068	• GA048	GA028	GAO11
15	•	GA406	GA069	-GA049-	GA029	GA012
	A418	GA411	GA070	GA050	GA030	GAON3
	GA42M - 0	GA412	GA071	GA051	• GA031	GAO14
GA430 •	- GA422	GA413	GA072 -	GA052	GA032	CHONS
		GA414	GA073	GA053	GA033	GAOIG
Gha 860		GA415	GA074 -	GA054	GA034	A011
PO-		GA416		- concentration and the second second		
GAOS.	-	GA417				2
	•GA428			7		

Lode Mining Claim Map of the **GA087** Lode Claim, attached to and made a part of the Location Notice

Map Scale: 1 ''' = 2000'

The Claim is located in: Section(s) 16, T7S, R18E, G&SRM, Pinal County, Arizona.

TIE: The Location Monument of this claim is approximately 6372 feet East and 6744 feet South from the NW corner of Section 8, T7S, R18E, G&SRM, Pinal County, Arizona. Witness Post for SE Corner is 450 W. Witness Post for S Endline is 160' W. The claim is 1500' long x 600' wide.

Monuments are  $1-1/2'' \times 1-1/2'' \times 5'$  wood posts projecting at least four feet above the ground. Education monuments are generally set 50' inside the North or South endline along the center of each claim unless otherwise depicted.

5

S

U

N

11

When recorded return to: Kennecott Exploration Company 224 North 2200 West Salt Lake City, UT 84116 Attn: Land Department

## ARIZONA NOTICE OF LOCATION (LODE CLAIM)

NOTICE IS HEREBY GIVEN THAT KENNECOTT EXPLORATION COMPANY, whose mailing address is 224 North 2200 West, Salt Lake City, Utah 84116 by its undersigned officer, makes this location of the <u>GA088 Lode Mining Claim</u>, in Pinal County, Arizona.

The general course of the claim is from the North to South, and said claim is within the:QuarterSectionTownshipRangeSW167S18ENW167S18EG&SRM, Pinal County, Arizona.Section18E

This claim is 1500 feet in length and 600 feet in width. This Notice of Location is posted on the centerline of the claim. The claim runs from the location monument on which this notice is posted 50 feet in a northerly direction to the North end line and 1450 feet in a southerly direction to the South end line. The claim boundaries are marked by six monuments, one at each corner and one at the center of each endline. The location monument on which this notice is posted is situated within Section 16, Township 7S, Range 18E, Pinal County, Arizona, G&SRM, and is approximately 6939 feet East and 6744 feet South from the NW corner of Section 8, Township 7S, Range 18E, G&SRM, Pinal County, Arizona. Witness Post for SE Corner is 270' E. Witness Post for NE Corner is 800' W. Witness Post for SW Corner is 450' NW. Witness Post for S Endline is 560' E.

The undersigned claims the ground as depicted on the map that is attached to a copy of this Notice of Location filed in the office of the County Recorder, Pinal County, Arizona.

The claim has been monumented in accordance with State and Federal law. Corner, end centers and location monuments are posts,  $1-1/2^{"} \times 1-1/2^{"} \times 5^{'}$  projecting at least 4' above the ground.

Located, dated and posted on the ground the 8th day of November, 2015.

E Beis

By: Erik Best, its Operating Officer

	GA401	402	G400	G400	G400	GA OQ	64005	G400	G400	GAOOB		GAON	GAOT	6A012	64013	GAOTA	GA015	64016	CAO17		2			
. (3A400	-8-	<ul> <li>GA402</li> </ul>	-		-	- 8		-	-8-			-		8	-8-		-	-8-						
GA403	GA404	GA405	GA018	GA019	GA020	GA021	GA022	GA023	GA024	GA025	GA026	GA027	GA028	GA029	GA030	GA031	GA032	GA033	GA034					
1 GAU35 4	G40.2	GAO3>	GA038	• GA039	GA0400	GA041	• GA042	GA043	• GA044	• GA045	• GA046	• GA047	• GA048	GA0491	GA050	• GA051	• GA052	• GA053	GA054			<del>,</del>	=	
DIGAUSS	<ul> <li>GA056</li> </ul>	GA057	GA058	GA059	GA060	GA061	GA062	GA063	GA064	GA065	GA066	GA067 •	GA068 -	GA069 •	GA070	GA071	GA072	GA073 •	GA074			je s <sub>i</sub>		r Ver k
6/0/5	• GA076	GA077	GA078	• GA079	GA080	GA081	GA082	GA083	GA084	GA407	GA408	GA409	GA410	GA406	GA411	GA412	GA413	GA414	GA415	GA416	GA417			
	GA086 •	GA087	GA088	GA089	060A0	• GA091	GA092	GA093	GA094	GA419 -	GA420	G	4427	15	GA418	GA421	GA422	GA423	-	GAA25 0	GNA26 0	•GA428	14	
LGATU3	GA104	GA105	GA106	GA107	GA108	G47 GA109	GA110	• GA111	• GA112	• GA433							GA430 •	GA431	GPU 860	500 PO	GA100 - 6049	-	GA102 • 1	
	GA7	64175	64176	G477>	8 21	CA ZO	C4130	CA 127		CAA3A				22	,		-G,	4435	GA	GA	GA	GA101	8 23	 

Lode Mining Claim Map of the **GA088** Lode Claim, attached to and made a part of the Location Notice

The Claim is located in: Section(s) 16, T7S, R18E, G&SRM, Pinal County, Arizona.

TIE: The Location Monument of this claim is approximately 6939 feet East and 6744 feet South from the NW corner of Section 8, T7S, R18E, G&SRM, Pinal County, Arizona. Witness Post for SE Corner is 270' E. Witness Post for NE Corner is 800' W. Witness Post for SW Corner is 450' NW. Witness Post for S Endline is 560' E. The claim is 1500' long x 600' wide.

14

5.5

Monuments are  $1-1/2'' \times 1-1/2'' \times 5'$  wood posts projecting at least four feet above the ground. Location monuments are generally set 50' inside the North or South endline along the center of each claim unless otherwise depicted.

J

U

сı Ö

14

When recorded return to: Kennecott Exploration Company 224 North 2200 West Salt Lake City, UT 84116 Attn: Land Department

#### ARIZONA NOTICE OF LOCATION (LODE CLAIM)

NOTICE IS HEREBY GIVEN THAT KENNECOTT EXPLORATION COMPANY, whose mailing address is 224 North 2200 West, Salt Lake City, Utah 84116 by its undersigned officer, makes this location of the <u>GA089 Lode Mining Claim</u>, in Pinal County, Arizona.

The general course of the claim is from the North to South, and said claim is within the:QuarterSectionTownshipRangeSW167S18ENW167S18EG&SRM, Pinal County, Arizona.18E

This claim is 1500 feet in length and 600 feet in width. This Notice of Location is posted on the centerline of the claim. The claim runs from the location monument on which this notice is posted 50 feet in a northerly direction to the North end line and 1450 feet in a southerly direction to the South end line. The claim boundaries are marked by six monuments, one at each corner and one at the center of each endline. The location monument on which this notice is posted is situated within Section 16, Township 7S, Range 18E, Pinal County, Arizona, G&SRM, and is approximately 7507 feet East and 8194 feet South from the NW corner of Section 8, Township 7S, Range 18E, G&SRM, Pinal County, Arizona. Witness Post for SW Corner is 270' E. Witness Post for NW Corner is 800' W. Witness Post for NE Corner is 1215' W. Witness Post for N Endline is 950' W.

The undersigned claims the ground as depicted on the map that is attached to a copy of this Notice of Location filed in the office of the County Recorder, Pinal County, Arizona.

The claim has been monumented in accordance with State and Federal law. Corner, end centers and location monuments are posts,  $1-1/2'' \times 1-1/2'' \times 5'$  projecting at least 4' above the ground.

Located, dated and posted on the ground the 13th day of November, 2015.

By: Erik Best, its Operating Officer

GA401	SA402	G400,	G400	G400	GAOON	64005	G400	G400	64008	600	GAON	GAOT	6A012	GA013	GAONA	6A015	GAONG	C-AO17	The second s	2				
GA404	GA405 • G	GA018	GA019	GA020	GA021	GA022	GA023	GA024	GA025	GA026	GA027	GA028	GA029	GA030	GA031	GA032	GA033	GA034						
6403	G403>	GA038	• GA039	•GA0400	• GA041	• GA042	• GA043	• GA044	• GA045	• GA046	• GA047	• GA048	GA0491	GA050	GA051	GA052	• GA053	GA054			4			
GAUDO	GA057	GA058	GA059	GA060	GA061 •	GA062 •	GA063	GA064 •	GA065	GA066	GA067 •	GA068	GA069	GA070	GA071	GA072	GA073	GA074		3				
GAU/D	GA077	GA078	• GA079	• GA080	GA081	• GA082	• GA083	GA084	• GA407	• GA408	• GA409	GA410	• GA406	GA411	GA412	GA413	GA414	GA415	GA416	GA417				
GAUGO	GA087	GA088	GA089	060A0	GA091	GA092	GA093	GA094	GA419	GA420	G	427		GA418	GA421	GA422	GA423	04424	GAA25 0	GAA26 0	GA428	4		
	1	• GA106	GA107	GA108	<sup>6</sup> GA109	GA110	GA111	GA112	GA433						•	GA430 -	GA431	GPU 86	PO-	1		1•1		
1 AN	3115	64176	×112	821	C47	5420	4122		GAA3A				22	2		G,	4 <sub>435</sub>	GAC	GAG	. GA1	. GA1	¥9 23	• 1	
	GAUDE GAUDE GAUDE GAUDE GAUDE GAUDE	GA105 GA087 • GA077 GA057 • G403 GA405 • G	GA105 GA087 GA077 GA057 GA057 GA036 GA04 GA018 GA106 GA088 GA078 GA078 GA058 GA018 GA018	GA105     GA087     GA077     GA057     GA03     GA044       GA105     GA087     GA077     GA057     GA25     GA405     G       GA106     GA088     GA078     GA078     GA058     GA018     G       GA107     GA089     GA079     GA059     GA039     GA019	GA105     GA087     GA077     GA057     GA035     GA404       GA105     GA087     GA077     GA057     GA057     GA055     GA005       GA106     GA088     GA078     GA058     GA058     GA018     GA018       GA107     GA089     GA079     GA059     GA039     GA019       GA108     GA090     GA080     GA050     GA050     GA020	GA105     GA087     GA070     GAU30     GA404       GA105     GA087     GA077     GA057     GA057     GA05     GA405       GA106     GA088     GA078     GA058     GA038     GA018       GA107     GA089     GA079     GA058     GA038     GA018       GA107     GA089     GA079     GA058     GA039     GA019       GA108     O     GA090     GA080     GA060     GA039     GA019       GA108     O     GA090     GA080     GA061     GA030     GA039       GA108     O     GA090     GA080     GA060     GA040     GA039	GA105     GA087     GA077     GA057     GA03     GA404       GA105     GA087     GA077     GA057     GA05     GA405     G       GA106     GA088     GA078     GA058     GA038     GA018       GA107     GA088     GA079     GA059     GA039     GA019       GA107     GA089     GA079     GA059     GA039     GA019       GA108     GA090     GA079     GA059     GA039     GA019       GA109     GA090     GA080     GA060     GA039     GA020       GA109     GA091     GA081     GA061     GA021       GA109     GA092     GA082     GA062     GA041     GA021	GA105     GA087     GA075     GA035     GA404       GA105     GA087     GA077     GA057     GA033     GA405     G       GA105     GA088     GA078     GA058     GA038     GA018     G       GA107     GA088     GA079     GA058     GA038     GA018       GA107     GA089     GA079     GA059     GA039     GA019       GA107     GA080     GA079     GA059     GA039     GA019       GA108     O     GA090     GA080     GA060     GA039     GA020       GA109     GA091     GA081     GA061     GA041     GA021       GA110     GA092     GA083     GA063     GA043     GA022       GA111     GA093     GA083     GA063     GA063     GA053     GA023	$GA104$ $GA004$ $GA016$ $GA087$ $GA07$ $GA057$ $GA03$ $GA404$ $GA05$ $GA105$ $GA087$ $GA077$ $GA057$ $GA038$ $GA055$ $GA056$ $GA107$ $GA088$ $GA078$ $GA058$ $GA038$ $GA018$ $GA019$ $GA107$ $GA089$ $GA079$ $GA059$ $GA039$ $GA019$ $GA020$ $GA107$ $GA080$ $GA079$ $GA050$ $GA039$ $GA019$ $GA020$ $GA108$ $\overline{OO}$ $GA090$ $GA080$ $GA060$ $GA040$ $GA020$ $^{2}GA109$ $GA091$ $GA081$ $GA061$ $GA041$ $GA021$ $^{2}GA109$ $GA092$ $GA081$ $GA061$ $GA042$ $GA022$ $^{2}GA110$ $GA092$ $GA082$ $GA062$ $GA042$ $GA022$ $^{2}GA111$ $GA093$ $GA083$ $GA063$ $GA043$ $GA023$ $^{2}GA112$ $GA094$ $GA084$ $GA044$ $GA024$ $GA024$	GA105       GA087       GA077       GA057       GA033       GA404       GA         GA105       GA087       GA077       GA057 $G_{02}^{A}$ GA055       GA405       G         GA106       GA088       GA078       GA058       GA038       GA018       GA018       GA018       GA019       GA021       GA020       GA021       GA022       GA022       GA023       GA033       GA033       GA033       GA033       GA	GA105       GA087       GA017       GA057       GA057       GA057       GA055       GA044         GA105       GA087       GA077       GA057       GA058       GA055       GA055       GA055       GA055       GA018         GA107       GA088       GA078       GA059       GA039       GA019       GA019         GA107       GA089       GA079       GA059       GA039       GA019         GA107       GA080       GA079       GA059       GA039       GA019         GA109       GA090       GA080       GA060       GA041       GA020         GA110       GA092       GA081       GA061       GA043       GA021         GA110       GA093       GA083       GA063       GA043       GA023         GA110       GA093       GA083       GA063       GA043       GA023         GA110       GA093       GA083       GA063       GA043       GA023         GA111       GA093       GA083       GA065       GA043       GA023         GA112       GA093       GA083       GA065       GA045       GA024         GA133       GA093       GA095       GA045       GA025       GA025	GA105     GA087     GA075     GA057     GA035     GA035     GA015     GA015       GA105     GA087     GA077     GA057     GA038     GA019     GA02       GA107     GA088     GA078     GA058     GA058     GA019     GA02       GA107     GA088     GA079     GA079     GA058     GA038     GA019     GA02       GA107     GA080     GA079     GA059     GA038     GA019     GA02       GA107     GA080     GA079     GA050     GA050     GA039     GA039       GA109     GA090     GA080     GA060     GA041     GA020     G402 <sup>7</sup> GA109     GA091     GA081     GA061     GA041     GA021     G402 <sup>7</sup> GA110     GA093     GA081     GA061     GA043     GA023     G402 <sup>7</sup> GA111     GA093     GA083     GA063     GA043     GA023     G402       GA111     GA093     GA083     GA065     GA043     GA023     G402       GA112     GA093     GA083     GA065     GA045     GA023     G402       GA133     GA199     GA084     GA065     GA045     GA025     G400       GA133     GA109 <td>GA105       GA087       GA077       GA057       GA03       GA065       GA065         GA105       GA088       GA077       GA058       GA058       GA058       GA055       GA055         GA106       GA088       GA077       GA058       GA059       GA039       GA019       GA02         GA107       GA089       GA079       GA059       GA039       GA019       GA019       GA02         GA107       GA080       GA079       GA059       GA039       GA019       GA019       GA02         GA109       GA090       GA080       GA059       GA039       GA039       GA020       G400         GA109       GA091       GA081       GA061       GA042       GA021       G400         GA110       GA092       GA082       GA063       GA043       GA022       G0040         GA111       GA093       GA083       GA063       GA043       GA023       G400         GA111       GA093       GA083       GA065       GA043       GA023       G400         GA111       GA093       GA084       GA065       GA045       GA023       G400         GA112       GA094       GA084       GA045       GA025<td>GA105       GA087       GA077       GA057       GA03       GA03       GA065       GA014       GA001         GA105       GA087       GA077       GA058       GA058       GA015       GA005       GA002         GA106       GA088       GA077       GA058       GA039       GA019       GA02         GA107       GA080       GA079       GA059       GA039       GA019       GA02         GA107       GA080       GA079       GA059       GA039       GA019       GA03         GA109       GA091       GA080       GA051       GA039       GA03       GA02         GA110       GA092       GA081       GA063       GA041       GA021       G400         GA110       GA092       GA083       GA063       GA043       GA023       G400         GA111       GA092       GA083       GA065       GA043       GA023       G400         GA111       GA093       GA084       GA083       GA065       GA023       G003         GA111       GA093       GA084       GA083       GA065       GA043       GA025       G003         GA112       GA093       GA084       GA084       GA026       G026</td><td>CA105       CA088       CA077       CA057       CA033       CA016       CA088       CA077       CA057       CA033       CA015       CA016       CA018       CA012         CA106       GA088       GA077       GA058       GA057       S4<math>\sigma_{37}</math>       GA018       GA02         GA106       GA088       GA077       GA059       GA039       GA019       GA019       GA019       GA019         GA107       GA080       GA079       GA059       GA039       GA019       GA019       GA019       GA020         GA109       GA091       GA081       GA051       GA020       GA021       G400         GA110       GA092       GA081       GA063       GA043       GA022       G400         GA110       GA093       GA083       GA063       GA043       GA023       G400         GA112       GA094       GA083       GA065       GA045       GA025       G004         GA112       GA094       GA083       GA065       GA045       GA025       G00         GA112       GA094       GA083       GA065       GA045       GA025       G00         GA433       GA419       GA084       GA065       GA045       G</td><td>GA105     GA087     GA077     GA057     GA057     GA038     GA018     GA007       GA105     GA087     GA077     GA058     GA038     GA018     GA02       GA105     GA088     GA077     GA058     GA038     GA018     GA02       GA107     GA088     GA078     GA059     GA039     GA019     GA02       GA107     GA080     GA079     GA059     GA039     GA019     GA02       GA10     GA091     GA080     GA061     GA039     GA020     G400       GA110     GA092     GA081     GA061     GA041     GA021     G400       GA111     GA093     GA081     GA061     GA041     GA023     G400       GA111     GA093     GA081     GA061     GA041     GA023     G400       GA111     GA093     GA083     GA062     GA045     GA025     G400       GA111     GA093     GA083     GA065     GA045     GA025     G400       GA112     GA094     GA065     GA045     GA025     G400       GA112     GA093     GA066     GA045     GA025     G00       GA120     GA093     GA066     GA045     GA025     G00       GA120</td><td>GA105       GA087       GA077       GA057       GA057       GA038       GA018       GA007         GA105       GA087       GA077       GA057       GA038       GA018       GA02         GA106       GA088       GA077       GA058       GA038       GA019       GA02         GA107       GA088       GA078       GA059       GA038       GA019       GA02         GA107       GA089       GA078       GA059       GA039       GA019       GA02         GA109       GA080       GA078       GA059       GA039       GA039       GA02         GA109       GA091       GA081       GA059       GA041       GA021       G400         GA110       GA091       GA081       GA065       GA042       GA023       G400         GA111       GA093       GA081       GA065       GA043       GA023       G400         GA111       GA093       GA081       GA065       GA045       GA023       G005         GA112       GA094       GA065       GA045       GA024       G402       G005         GA112       GA084       GA065       GA045       GA025       G005         GA123       GA09</td><td>GA105         GA087         GA077         GA057         GA057         GA05         GA05</td><td>GA105       GA087       GA077       GA057       GA059       GA059       GA059       GA059       GA059       GA059       GA059       GA059       GA050       GA050       GA050       GA050       GA050       GA051       GA05       GA050       GA051       GA05       GA051       GA05       GA05       GA05       GA05       GA05       GA050       GA051       GA05       GA051       GA050       GA051       GA051       GA051       GA051       GA051       GA051       GA050       GA051       GA051       GA050       GA051       GA051&lt;</td><td>GA105       GA087       GA077       GA057       <math>a_{403}^{2}</math>       GA405       GA401         GA106       GA088       GA077       GA058       GA039       GA018       GA007         GA106       GA088       GA077       GA058       GA039       GA018       GA007         GA107       GA088       GA079       GA059       GA039       GA019       GA02         GA107       GA080       GA080       GA079       GA059       GA039       GA019       GA02         GA109       GA090       GA080       GA080       GA081       GA059       GA039       GA03       GA03         GA110       GA091       GA081       GA065       GA041       GA021       G402         GA111       GA093       GA083       GA065       GA045       GA023       G402         GA111       GA093       GA083       GA065       GA045       GA023       G402         GA112       GA093       GA083       GA065       GA045       GA02       G402         GA112       GA093       GA083       GA065       GA045       GA02       G402         GA113       GA084       GA084       GA045       GA025       G402       G40</td><td>GA105       GA087       GA077       GA057       <math>94_{02}</math>       GA018       GA002         GA105       GA087       GA077       GA058       GA057       <math>94_{02}</math>       GA055       GA057         GA105       GA088       GA077       GA058       GA039       GA019       GA02         GA107       GA088       GA079       GA059       GA039       GA019       GA02         GA101       GA089       GA079       GA059       GA039       GA019       GA02         GA109       GA080       GA081       GA061       GA039       GA021       GA02         GA110       GA093       GA081       GA063       GA041       GA023       GA02         GA110       GA093       GA083       GA063       GA043       GA023       GA02         GA111       GA093       GA083       GA063       GA043       GA023       G400         GA112       GA093       GA083       GA063       GA043       GA023       G400         GA112       GA093       GA083       GA044       GA023       G400       G400         GA113       GA093       GA084       GA045       GA023       G400       G400         GA133</td><td>GA105       GA087       GA057       GA057       GA0405       GA016         GA106       GA088       GA077       GA057       GA053       GA015       GA020         GA106       GA088       GA078       GA058       GA039       GA018       GA02         GA107       GA089       GA078       GA059       GA039       GA018       GA02         GA108       GA081       GA051       GA059       GA039       GA019       GA02         GA109       GA090       GA081       GA051       GA033       GA031       GA021       GA02         GA110       GA093       GA081       GA061       GA043       GA021       GA02       GA02         GA111       GA093       GA081       GA061       GA063       GA043       GA021       GA02         GA111       GA093       GA033       GA063       GA043       GA021       GA02         GA112       GA093       GA051       GA053       GA043       GA021       GA02         GA112       GA033       GA053       GA043       GA021       GA02       GA02         GA112       GA056       GA053       GA043       GA021       GA02       GA02       GA02</td><td>GA105       GA087       GA058       GA057       <t< td=""><td>GA105       GA007       GA077       GA057       GA057       GA05       GA05</td></t<></td></td>	GA105       GA087       GA077       GA057       GA03       GA065       GA065         GA105       GA088       GA077       GA058       GA058       GA058       GA055       GA055         GA106       GA088       GA077       GA058       GA059       GA039       GA019       GA02         GA107       GA089       GA079       GA059       GA039       GA019       GA019       GA02         GA107       GA080       GA079       GA059       GA039       GA019       GA019       GA02         GA109       GA090       GA080       GA059       GA039       GA039       GA020       G400         GA109       GA091       GA081       GA061       GA042       GA021       G400         GA110       GA092       GA082       GA063       GA043       GA022       G0040         GA111       GA093       GA083       GA063       GA043       GA023       G400         GA111       GA093       GA083       GA065       GA043       GA023       G400         GA111       GA093       GA084       GA065       GA045       GA023       G400         GA112       GA094       GA084       GA045       GA025 <td>GA105       GA087       GA077       GA057       GA03       GA03       GA065       GA014       GA001         GA105       GA087       GA077       GA058       GA058       GA015       GA005       GA002         GA106       GA088       GA077       GA058       GA039       GA019       GA02         GA107       GA080       GA079       GA059       GA039       GA019       GA02         GA107       GA080       GA079       GA059       GA039       GA019       GA03         GA109       GA091       GA080       GA051       GA039       GA03       GA02         GA110       GA092       GA081       GA063       GA041       GA021       G400         GA110       GA092       GA083       GA063       GA043       GA023       G400         GA111       GA092       GA083       GA065       GA043       GA023       G400         GA111       GA093       GA084       GA083       GA065       GA023       G003         GA111       GA093       GA084       GA083       GA065       GA043       GA025       G003         GA112       GA093       GA084       GA084       GA026       G026</td> <td>CA105       CA088       CA077       CA057       CA033       CA016       CA088       CA077       CA057       CA033       CA015       CA016       CA018       CA012         CA106       GA088       GA077       GA058       GA057       S4<math>\sigma_{37}</math>       GA018       GA02         GA106       GA088       GA077       GA059       GA039       GA019       GA019       GA019       GA019         GA107       GA080       GA079       GA059       GA039       GA019       GA019       GA019       GA020         GA109       GA091       GA081       GA051       GA020       GA021       G400         GA110       GA092       GA081       GA063       GA043       GA022       G400         GA110       GA093       GA083       GA063       GA043       GA023       G400         GA112       GA094       GA083       GA065       GA045       GA025       G004         GA112       GA094       GA083       GA065       GA045       GA025       G00         GA112       GA094       GA083       GA065       GA045       GA025       G00         GA433       GA419       GA084       GA065       GA045       G</td> <td>GA105     GA087     GA077     GA057     GA057     GA038     GA018     GA007       GA105     GA087     GA077     GA058     GA038     GA018     GA02       GA105     GA088     GA077     GA058     GA038     GA018     GA02       GA107     GA088     GA078     GA059     GA039     GA019     GA02       GA107     GA080     GA079     GA059     GA039     GA019     GA02       GA10     GA091     GA080     GA061     GA039     GA020     G400       GA110     GA092     GA081     GA061     GA041     GA021     G400       GA111     GA093     GA081     GA061     GA041     GA023     G400       GA111     GA093     GA081     GA061     GA041     GA023     G400       GA111     GA093     GA083     GA062     GA045     GA025     G400       GA111     GA093     GA083     GA065     GA045     GA025     G400       GA112     GA094     GA065     GA045     GA025     G400       GA112     GA093     GA066     GA045     GA025     G00       GA120     GA093     GA066     GA045     GA025     G00       GA120</td> <td>GA105       GA087       GA077       GA057       GA057       GA038       GA018       GA007         GA105       GA087       GA077       GA057       GA038       GA018       GA02         GA106       GA088       GA077       GA058       GA038       GA019       GA02         GA107       GA088       GA078       GA059       GA038       GA019       GA02         GA107       GA089       GA078       GA059       GA039       GA019       GA02         GA109       GA080       GA078       GA059       GA039       GA039       GA02         GA109       GA091       GA081       GA059       GA041       GA021       G400         GA110       GA091       GA081       GA065       GA042       GA023       G400         GA111       GA093       GA081       GA065       GA043       GA023       G400         GA111       GA093       GA081       GA065       GA045       GA023       G005         GA112       GA094       GA065       GA045       GA024       G402       G005         GA112       GA084       GA065       GA045       GA025       G005         GA123       GA09</td> <td>GA105         GA087         GA077         GA057         GA057         GA05         GA05</td> <td>GA105       GA087       GA077       GA057       GA059       GA059       GA059       GA059       GA059       GA059       GA059       GA059       GA050       GA050       GA050       GA050       GA050       GA051       GA05       GA050       GA051       GA05       GA051       GA05       GA05       GA05       GA05       GA05       GA050       GA051       GA05       GA051       GA050       GA051       GA051       GA051       GA051       GA051       GA051       GA050       GA051       GA051       GA050       GA051       GA051&lt;</td> <td>GA105       GA087       GA077       GA057       <math>a_{403}^{2}</math>       GA405       GA401         GA106       GA088       GA077       GA058       GA039       GA018       GA007         GA106       GA088       GA077       GA058       GA039       GA018       GA007         GA107       GA088       GA079       GA059       GA039       GA019       GA02         GA107       GA080       GA080       GA079       GA059       GA039       GA019       GA02         GA109       GA090       GA080       GA080       GA081       GA059       GA039       GA03       GA03         GA110       GA091       GA081       GA065       GA041       GA021       G402         GA111       GA093       GA083       GA065       GA045       GA023       G402         GA111       GA093       GA083       GA065       GA045       GA023       G402         GA112       GA093       GA083       GA065       GA045       GA02       G402         GA112       GA093       GA083       GA065       GA045       GA02       G402         GA113       GA084       GA084       GA045       GA025       G402       G40</td> <td>GA105       GA087       GA077       GA057       <math>94_{02}</math>       GA018       GA002         GA105       GA087       GA077       GA058       GA057       <math>94_{02}</math>       GA055       GA057         GA105       GA088       GA077       GA058       GA039       GA019       GA02         GA107       GA088       GA079       GA059       GA039       GA019       GA02         GA101       GA089       GA079       GA059       GA039       GA019       GA02         GA109       GA080       GA081       GA061       GA039       GA021       GA02         GA110       GA093       GA081       GA063       GA041       GA023       GA02         GA110       GA093       GA083       GA063       GA043       GA023       GA02         GA111       GA093       GA083       GA063       GA043       GA023       G400         GA112       GA093       GA083       GA063       GA043       GA023       G400         GA112       GA093       GA083       GA044       GA023       G400       G400         GA113       GA093       GA084       GA045       GA023       G400       G400         GA133</td> <td>GA105       GA087       GA057       GA057       GA0405       GA016         GA106       GA088       GA077       GA057       GA053       GA015       GA020         GA106       GA088       GA078       GA058       GA039       GA018       GA02         GA107       GA089       GA078       GA059       GA039       GA018       GA02         GA108       GA081       GA051       GA059       GA039       GA019       GA02         GA109       GA090       GA081       GA051       GA033       GA031       GA021       GA02         GA110       GA093       GA081       GA061       GA043       GA021       GA02       GA02         GA111       GA093       GA081       GA061       GA063       GA043       GA021       GA02         GA111       GA093       GA033       GA063       GA043       GA021       GA02         GA112       GA093       GA051       GA053       GA043       GA021       GA02         GA112       GA033       GA053       GA043       GA021       GA02       GA02         GA112       GA056       GA053       GA043       GA021       GA02       GA02       GA02</td> <td>GA105       GA087       GA058       GA057       <t< td=""><td>GA105       GA007       GA077       GA057       GA057       GA05       GA05</td></t<></td>	GA105       GA087       GA077       GA057       GA03       GA03       GA065       GA014       GA001         GA105       GA087       GA077       GA058       GA058       GA015       GA005       GA002         GA106       GA088       GA077       GA058       GA039       GA019       GA02         GA107       GA080       GA079       GA059       GA039       GA019       GA02         GA107       GA080       GA079       GA059       GA039       GA019       GA03         GA109       GA091       GA080       GA051       GA039       GA03       GA02         GA110       GA092       GA081       GA063       GA041       GA021       G400         GA110       GA092       GA083       GA063       GA043       GA023       G400         GA111       GA092       GA083       GA065       GA043       GA023       G400         GA111       GA093       GA084       GA083       GA065       GA023       G003         GA111       GA093       GA084       GA083       GA065       GA043       GA025       G003         GA112       GA093       GA084       GA084       GA026       G026	CA105       CA088       CA077       CA057       CA033       CA016       CA088       CA077       CA057       CA033       CA015       CA016       CA018       CA012         CA106       GA088       GA077       GA058       GA057       S4 $\sigma_{37}$ GA018       GA02         GA106       GA088       GA077       GA059       GA039       GA019       GA019       GA019       GA019         GA107       GA080       GA079       GA059       GA039       GA019       GA019       GA019       GA020         GA109       GA091       GA081       GA051       GA020       GA021       G400         GA110       GA092       GA081       GA063       GA043       GA022       G400         GA110       GA093       GA083       GA063       GA043       GA023       G400         GA112       GA094       GA083       GA065       GA045       GA025       G004         GA112       GA094       GA083       GA065       GA045       GA025       G00         GA112       GA094       GA083       GA065       GA045       GA025       G00         GA433       GA419       GA084       GA065       GA045       G	GA105     GA087     GA077     GA057     GA057     GA038     GA018     GA007       GA105     GA087     GA077     GA058     GA038     GA018     GA02       GA105     GA088     GA077     GA058     GA038     GA018     GA02       GA107     GA088     GA078     GA059     GA039     GA019     GA02       GA107     GA080     GA079     GA059     GA039     GA019     GA02       GA10     GA091     GA080     GA061     GA039     GA020     G400       GA110     GA092     GA081     GA061     GA041     GA021     G400       GA111     GA093     GA081     GA061     GA041     GA023     G400       GA111     GA093     GA081     GA061     GA041     GA023     G400       GA111     GA093     GA083     GA062     GA045     GA025     G400       GA111     GA093     GA083     GA065     GA045     GA025     G400       GA112     GA094     GA065     GA045     GA025     G400       GA112     GA093     GA066     GA045     GA025     G00       GA120     GA093     GA066     GA045     GA025     G00       GA120	GA105       GA087       GA077       GA057       GA057       GA038       GA018       GA007         GA105       GA087       GA077       GA057       GA038       GA018       GA02         GA106       GA088       GA077       GA058       GA038       GA019       GA02         GA107       GA088       GA078       GA059       GA038       GA019       GA02         GA107       GA089       GA078       GA059       GA039       GA019       GA02         GA109       GA080       GA078       GA059       GA039       GA039       GA02         GA109       GA091       GA081       GA059       GA041       GA021       G400         GA110       GA091       GA081       GA065       GA042       GA023       G400         GA111       GA093       GA081       GA065       GA043       GA023       G400         GA111       GA093       GA081       GA065       GA045       GA023       G005         GA112       GA094       GA065       GA045       GA024       G402       G005         GA112       GA084       GA065       GA045       GA025       G005         GA123       GA09	GA105         GA087         GA077         GA057         GA057         GA05         GA05	GA105       GA087       GA077       GA057       GA059       GA059       GA059       GA059       GA059       GA059       GA059       GA059       GA050       GA050       GA050       GA050       GA050       GA051       GA05       GA050       GA051       GA05       GA051       GA05       GA05       GA05       GA05       GA05       GA050       GA051       GA05       GA051       GA050       GA051       GA051       GA051       GA051       GA051       GA051       GA050       GA051       GA051       GA050       GA051       GA051<	GA105       GA087       GA077       GA057 $a_{403}^{2}$ GA405       GA401         GA106       GA088       GA077       GA058       GA039       GA018       GA007         GA106       GA088       GA077       GA058       GA039       GA018       GA007         GA107       GA088       GA079       GA059       GA039       GA019       GA02         GA107       GA080       GA080       GA079       GA059       GA039       GA019       GA02         GA109       GA090       GA080       GA080       GA081       GA059       GA039       GA03       GA03         GA110       GA091       GA081       GA065       GA041       GA021       G402         GA111       GA093       GA083       GA065       GA045       GA023       G402         GA111       GA093       GA083       GA065       GA045       GA023       G402         GA112       GA093       GA083       GA065       GA045       GA02       G402         GA112       GA093       GA083       GA065       GA045       GA02       G402         GA113       GA084       GA084       GA045       GA025       G402       G40	GA105       GA087       GA077       GA057 $94_{02}$ GA018       GA002         GA105       GA087       GA077       GA058       GA057 $94_{02}$ GA055       GA057         GA105       GA088       GA077       GA058       GA039       GA019       GA02         GA107       GA088       GA079       GA059       GA039       GA019       GA02         GA101       GA089       GA079       GA059       GA039       GA019       GA02         GA109       GA080       GA081       GA061       GA039       GA021       GA02         GA110       GA093       GA081       GA063       GA041       GA023       GA02         GA110       GA093       GA083       GA063       GA043       GA023       GA02         GA111       GA093       GA083       GA063       GA043       GA023       G400         GA112       GA093       GA083       GA063       GA043       GA023       G400         GA112       GA093       GA083       GA044       GA023       G400       G400         GA113       GA093       GA084       GA045       GA023       G400       G400         GA133	GA105       GA087       GA057       GA057       GA0405       GA016         GA106       GA088       GA077       GA057       GA053       GA015       GA020         GA106       GA088       GA078       GA058       GA039       GA018       GA02         GA107       GA089       GA078       GA059       GA039       GA018       GA02         GA108       GA081       GA051       GA059       GA039       GA019       GA02         GA109       GA090       GA081       GA051       GA033       GA031       GA021       GA02         GA110       GA093       GA081       GA061       GA043       GA021       GA02       GA02         GA111       GA093       GA081       GA061       GA063       GA043       GA021       GA02         GA111       GA093       GA033       GA063       GA043       GA021       GA02         GA112       GA093       GA051       GA053       GA043       GA021       GA02         GA112       GA033       GA053       GA043       GA021       GA02       GA02         GA112       GA056       GA053       GA043       GA021       GA02       GA02       GA02	GA105       GA087       GA058       GA057       GA057 <t< td=""><td>GA105       GA007       GA077       GA057       GA057       GA05       GA05</td></t<>	GA105       GA007       GA077       GA057       GA057       GA05       GA05

Lode Mining Claim Map of the **GA089** Lode Claim, attached to and made a part of the Location Notice

The Claim is located in: Section(s) 16, T7S, R18E, G&SRM, Pinal County, Arizona.

TIE: The Location Monument of this claim is approximately 7507 feet East and 8194 feet South from the NW corner of Section 8, T7S, R18E, G&SRM, Pinal County, Arizona. Witness Post for SW Corner is 220° E. Witness Post for NW Corner is 800' W. Witness Post for NE Corner is 1215' W. Witness Post for N Endline is 950' W. The claim is 1500' long x 600' wide.

Monuments are  $1-1/2'' \times 1-1/2'' \times 5'$  wood posts projecting at least four feet above the ground. Use a monuments are generally set 50' inside the North or South endline along the center of each claim unless, otherwise depicted.

U

w

00

. 1

When recorded return to: Kennecott Exploration Company 224 North 2200 West Salt Lake City, UT 84116 **Attn: Land Department** 

#### **ARIZONA NOTICE OF LOCATION** (LODE CLAIM)

NOTICE IS HEREBY GIVEN THAT KENNECOTT EXPLORATION COMPANY, whose mailing address is 224 North 2200 West, Salt Lake City, Utah 84116 by its undersigned officer, makes this location of the GA090 Lode Mining Claim, in Pinal County, Arizona.

The general course of the claim is from the North to South, and said claim is within the:

Quarter	Section	Township	Range
NE	16	75	18E
SE	16	75	18E
SW	16	<b>7</b> S	18E
NW	16	<b>7S</b>	18E
G&SRM Pin	al County Arizo	na	

Rivi, Pinal County, Arizona.

This claim is 1500 feet in length and 600 feet in width. This Notice of Location is posted on the centerline of the claim. The claim runs from the location monument on which this notice is posted 50 feet in a northerly direction to the North end line and 1450 feet in a southerly direction to the South end line. The claim boundaries are marked by six monuments, one at each corner and one at the center of each endline. The location monument on which this notice is posted is situated within Section 16, Township 7S, Range 18E, Pinal County, Arizona, G&SRM, and is approximately 8074 feet East and 8194 feet South from the NW corner of Section 8, Township 7S, Range 18E, G&SRM, Pinal County, Arizona. Witness Post for NW Corner is 1215' W. Witness Post for NE Corner is 1640' W. Witness Post for N Endline is 1370' W.

The undersigned claims the ground as depicted on the map that is attached to a copy of this Notice of Location filed in the office of the County Recorder, Pinal County, Arizona.

The claim has been monumented in accordance with State and Federal law. Corner, end centers and location monuments are posts, 1-1/2" x 1-1/2" x 5' projecting at least 4' above the ground. S

Located, dated and posted on the ground the 13th day of November, 2015.

E ISa

By: Erik Best, its Operating Officer

5	GA401	402	G400,	G400	G400	G400	64005	6400	G400	GAOOB		C GAON	64011	GAO12	GA013	GAO14.	64015	64016	FION P		2			
		GA405 - GA402	GA018	GA019	GA020	GA021 - 6	GA022 - 9	GA023 - G	GA024 - G	GA025 💂 g	GA026 - 4009	GA027 -00	GA028	GA029 - 2	GA030 - 6	GA031	GA032 - G	GA033 • 9	GA034					
1 - 210.35			• GA038	• GA039	•GA0400	• GA041	• GA042	• GA043	• GA044	• GA045	• GA046	• GA047	GA048	GA049_1	GA050	• GA051 •	GA052	GA053	GA054			*		
8 1112	• GA056	GA057	GA058	GA059	GA060	GA061	GA062	GA063	GA064	GA065	GA066	GA067	GA068	GA069	GA070	GA071	GA072	GA073	GA074	×				
11411/5	GA076	GA077	GA078	GA079	GA080	GA081	GA082	GA083	GA084	GA407	GA408	GA409	GA410	GA406	GA411	GA412 •	GA413	GA414	GA415	GA416	GA417			
- 15AUR5	GA086	GA087	GA088	GA089	00 GA090	• GA091	GA092	GA093	GA094	GA419	GA420	G	427	15	GA418	GA421	GA422	GA423	0 64424	- GRA25 (	- GRA26 (	•GA428	14	
	GA104	GA105	GA106	GA107	GA108	<sup>6</sup> GA109	GA110	GA111	GA112	• GA433				• • •		-	GA430 -	GA431	3P 86	GA099 - COND		GA101 •	GA102 • 1	
	G47	GATTS	64116	SATT>	ষ্ঠ 21	SAZ 60	54×30	5×122		CAA3A				22	2		G,	4435	GA	GA	GA	GA	8	

Lode Mining Claim Map of the **GA090** Lode Claim, attached to and made a part of the Location Notice

Map Scale: 1 ''' = 2000'

The Claim is located in: Section(s) 16, T7S, R18E, G&SRM, Pinal County, Arizona.

TIE: The Location Monument of this claim is approximately 8074 feet East and 8194 feet South from the NW corner of Section 8, T7S, R18E, G&SRM, Pinal County, Arizona. Witness Post for NW Corner is 1215' W. Witness Post for NE Corner is 1640' W. Witness Post for N Endline is 1370' W. The claim is 1500' long x 600' wide.

Monuments are  $1-1/2" \times 1-1/2" \times 5'$  wood posts projecting at least four feet above the ground. Location monuments are generally set 50' inside the North or South endline along the center of each claim  $\frac{1}{100}$  otherwise depicted.

сл С Ш

00

. 1

MC436061

S

J

300 190

When recorded return to: Kennecott Exploration Company 224 North 2200 West Salt Lake City, UT 84116 Attn: Land Department

# ARIZONA NOTICE OF LOCATION (LODE CLAIM)

NOTICE IS HEREBY GIVEN THAT KENNECOTT EXPLORATION COMPANY, whose mailing address is 224 North 2200 West, Salt Lake City, Utah 84116 by its undersigned officer, makes this location of the <u>GA091 Lode Mining Claim</u>, in Pinal County, Arizona.

The general course of the claim is from the North to South, and said claim is within the:QuarterSectionTownshipRangeNE167S18ESE167S18EG&SRM, Pinal County, Arizona.18E

This claim is 1500 feet in length and 600 feet in width. This Notice of Location is posted on the centerline of the claim. The claim runs from the location monument on which this notice is posted 50 feet in a northerly direction to the North end line and 1450 feet in a southerly direction to the South end line. The claim boundaries are marked by six monuments, one at each corner and one at the center of each endline. The location monument on which this notice is posted is situated within Section 16, Township 7S, Range 18E, Pinal County, Arizona, G&SRM, and is approximately 8642 feet East and 8194 feet South from the NW corner of Section 8, Township 7S, Range 18E, G&SRM, Pinal County, Arizona. Witness Post for NW Corner is 1640' W. Witness Post for NE Corner is 270' SE. Witness Post for N Endline is 1850' W.

The undersigned claims the ground as depicted on the map that is attached to a copy of this Notice of Location filed in the office of the County Recorder, Pinal County, Arizona.

The claim has been monumented in accordance with State and Federal law. Corner end centers and location monuments are posts, 1-1/2" x 1-1/2" x 5' projecting at least 4' above the ground.

Located, dated and posted on the ground the 13th day of November, 2015.

5 Ber

By: Erik Best, its Operating Officer

EGATINE GATUS		C/UK5	<b>GGUAD</b>	+ GEUAEL +	GA403	004400
G47 GA104	GA086	GA076	<ul> <li>GA056</li> </ul>	G402		GA401
G4775 GA105	GA087	GA077	GA057	GA03>	GA405	GA402
G4776 GA106	GA088	GA078	GA058	GA038	GA018	- G400
G4177 GA107	• GA089	GA079	GA059	GA039	- GA019	G400
C G4 GA108	60 GA090	GA080	GA060	GA0400	- GA020	G400
• C47 GA109	GA091	GA081	GA061	GA041	. GA021	- GA00
64720 GA110	GA092	GA082	GA062	GA042	GA022	6A005
64127 GA111	GA093	GA083	GA063	GA043	GA023	- G400
🕈 GA112	GA094	GA084	GA064	GA044	GA024	- G400
VENU GA433	GA419 -	GA407	GA065	GA045	GA025	6A008
	GA420 -	GA408	GA066	• GA046	GA026	600
	G	GA409	GA067	GA047	GA027	GAON
	427	GA410	GA068	GA048	- GA028	6A011 -
22	15	GA406	GA069	GA0491	GA029	6A012-
2	GA418	GA411	GA070	GA050	GA030	GA013
	GA421	GA412	GA071	GA051	• GA031	GAO14.
GA430	- GA422	GA413	GA072	GA052	GA032	GA015 .
6431	GA423 •	GA414	GA073 •	GA053	GA033	64016
Gha €60		GA415	GA074	- GA054	GA034	- 10A
PO-	- GNA25 G	GA416				
-	- GNA26 G	GA417				2
GA101 •	•GA428			11		
		_			ł.,	

Lode Mining Claim Map of the **GA091** Lode Claim, attached to and made a part of the Location Notice

Map Scale: 1 ''' = 2000'

The Claim is located in: Section(s) 16, T7S, R18E, G&SRM, Pinal County, Arizona.

TIE: The Location Monument of this claim is approximately 8642 feet East and 8194 feet South from the NW corner of Section 8, T7S, R18E, G&SRM, Pinal County, Arizona. Witness Post for NW Corner is 1600' W. Witness Post for NE Corner is 270' SE. Witness Post for N Endline is 1850' W. The claim is 1500' long x 600' wide.

Monuments are 1-1/2" x 1-1/2" x 5' wood posts projecting at least four feet above the ground. Location monuments are generally set 50' inside the North or South endline along the center of each claim unless otherwise depicted.

ភា

U

ų

00

When recorded return to: Kennecott Exploration Company 224 North 2200 West Salt Lake City, UT 84116 Attn: Land Department

#### ARIZONA NOTICE OF LOCATION (LODE CLAIM)

NOTICE IS HEREBY GIVEN THAT KENNECOTT EXPLORATION COMPANY, whose mailing address is 224 North 2200 West, Salt Lake City, Utah 84116 by its undersigned officer, makes this location of the <u>GA092 Lode Mining Claim</u>, in Pinal County, Arizona.

The general course of the claim is from the North to South, and said claim is within the:

Quarter	Section	Township	Kange
NE	16	<b>7S</b>	18E
SE	16	<b>7S</b>	18E
G&SRM, Pin	al County, Arizo	ona.	

This claim is 1500 feet in length and 600 feet in width. This Notice of Location is posted on the centerline of the claim. The claim runs from the location monument on which this notice is posted 50 feet in a northerly direction to the North end line and 1450 feet in a southerly direction to the South end line. The claim boundaries are marked by six monuments, one at each corner and one at the center of each endline. The location monument on which this notice is posted is situated within Section 16, Township 7S, Range 18E, Pinal County, Arizona, G&SRM, and is approximately 9210 feet East and 6744 feet South from the NW corner of Section 8, Township 7S, Range 18E, G&SRM, Pinal County, Arizona. Witness Post for NW Corner is 270' SE.

The undersigned claims the ground as depicted on the map that is attached to a copy of this Notice of Location filed in the office of the County Recorder, Pinal County, Arizona.

The claim has been monumented in accordance with State and Federal law. Corner, end centers and location monuments are posts,  $1-1/2" \times 1-1/2" \times 5'$  projecting at least 4' above the ground.

Located, dated and posted on the ground the 7th day of November, 2015.

EBIE

By: Erik Best, its Operating Officer

SATUS	15AUB5	GAU/5	ecauta 8	15AU35 •	GA403	CA400
GA104	GA086	GA076	• GA056	G403	GA404	GA401
GA105	GA087	GA077	GA057	GA03>	GA405	GA402
GA106	GA088	GA078	GA058	GA038	GA018	G400
GA107 •	GA089	GA079	GA059	• GA039	- GA019	G400
	06080	GA080	GA060	GA0400	. GA020	6400
<sup>6</sup> GA109	GA091	GA081	GA061 •	• GA041	. GA021	6400
GA110	GA092	GA082	GA062	• GA042	GA022	6A005
GA111	GA093	GA083	GA063	• GA043	GA023	G400
GA112	GA094	GA084	GA064 •	• GA044	GA024	G400
GA433	GA419 🔸	GA407	GA065	• GA045	GA025	6A008
	GA420 -	GA408	GA066	• GA046	GA026	800k
	G	GA409	GA067	• GA047	GA027	GAON
	A427	GA410	GA068	• GA048	GA028	GAO11
15		GA406	GA069	GA0491	GA029	GAO12
	GA418 -	GA411	GA070	GA050	GA030	GA013
	GA421 -	GA412	GA071	• GA051	• GA031	GAONA.
GA430 - 7	• GA422	GA413	GA072 -	• GA052	GA032	GA015
GA431 - (	GA423 -	GA414	GA073	• GA053	GA033	64016
GNU 86	04424	GA415	GA074	GA054	GA034	PLON
GP006	GAA25	GA416				2
GAOS	- GNA26	GA417				
4	•GA428					

Lode Mining Claim Map of the **GA092** Lode Claim, attached to and made a part of the Location Notice

Map Scale: 1 ''' = 2000'

The Claim is located in: Section(s) 16, T7S, R18E, G&SRM, Pinal County, Arizona.

TIE: The Location Monument of this claim is approximately 9210 feet East and 6744 feet South from the NW corner of Section 8, T7S, R18E, G&SRM, Pinal County, Arizona. Witness Post for NW Corner is 270' SE The claim is 1500' long x 600' wide.

Monuments are  $1-1/2'' \times 1-1/2'' \times 5'$  wood posts projecting at least four feet above the ground. Location monuments are generally set 50' inside the North or South endline along the center of each claim unless otherwise depicted.

00

When recorded return to: Kennecott Exploration Company 224 North 2200 West Salt Lake City, UT 84116 Attn: Land Department

#### ARIZONA NOTICE OF LOCATION (LODE CLAIM)

NOTICE IS HEREBY GIVEN THAT KENNECOTT EXPLORATION COMPANY, whose mailing address is 224 North 2200 West, Salt Lake City, Utah 84116 by its undersigned officer, makes this location of the <u>GA093 Lode Mining Claim</u>, in Pinal County, Arizona.

The general course of the claim is from the North to South, and said claim is within the:QuarterSectionTownshipRangeNE167S18ESE167S18EG&SRM, Pinal County, Arizona.18E

This claim is 1500 feet in length and 600 feet in width. This Notice of Location is posted on the centerline of the claim. The claim runs from the location monument on which this notice is posted 50 feet in a northerly direction to the North end line and 1450 feet in a southerly direction to the South end line. The claim boundaries are marked by six monuments, one at each corner and one at the center of each endline. The location monument on which this notice is posted is situated within Section 16, Township 7S, Range 18E, Pinal County, Arizona, G&SRM, and is approximately 9777 feet East and 6744 feet South from the NW corner of Section 8, Township 7S, Range 18E, G&SRM, Pinal County, Arizona.

The undersigned claims the ground as depicted on the map that is attached to a copy of this Notice of Location filed in the office of the County Recorder, Pinal County, Arizona.

The claim has been monumented in accordance with State and Federal law. Corner, end centers and location monuments are posts,  $1-1/2" \times 1-1/2" \times 5'$  projecting at least 4' above the ground.

Located, dated and posted on the ground the 7th day of November, 2015. KENNECOTT EXPLORATION COMPANY

By: Erik Best, its Operating Officer

	5	GA401	02	G400	G400	G400	GAOON	64005	G400	G400+	GAOOS		3 0	GAOTI	GAO12	GA013	GAOTA	GAONS	GAO16	LION S		2			
	CA400	GA.	GA402	-8-	-	- 8-	8		8			<b>5</b> .8-	GAON	7-8-	8	13	14	-8-	16	11					
	GA403	GA404	GA405 •	GA018	GA019	- GA020	GA021	GA022	GA023	GA024	GA025	GA026	. GA027	GA028	GA029	GA030	• GA031	GA032	GA033	GA034					
	GAU35 •	G40,3	GA03>	<ul> <li>GA038</li> </ul>	• GA039	GA0400	• GA041	• GA042	• GA043	• GA044	• GA045	• GA046	• GA047	• GA048	GA0491	• GA050	• GA051	GA052	• GA053	GA054			~	_	
C	CAUP5	• GA056	GA057	GA058	GA059	GA060	GA061	GA062	GA063	GA064	GA065	GA066	GA067	GA068	GA069	GA070	GA071	GA072	GA073	GA074					
	GAU/5	<ul> <li>GA076</li> </ul>	GA077	GA078	• GA079	GA080	GA081	GA082	GA083	GA084	GA407	• GA408	GA409	GA410	GA406	GA411	GA412	GA413	GA414	GA415	GA416	GA417			
	CAUR5	GA086	GA087	GA088	GA089	060A090	GA091	GA092	GA093	GA094	GA419	GA420	G	427	15	GA418	GA421	GA422	GA423	0 0424	- GRA25 (		•GA428	4	
17	- GATUS	GA104	GA105	GA106	GA107	GA108	<sup>6</sup> GA109	GA110	GA111	GA112	GA433		3		1			GA430 •	GA431	96 Prod	000	-		•	
2	GATT	CA 7	GA175	GA776	GA11>	8 2	CAT CO	64,20	121 43		CAA3A				22	>	L	G	A435	GA098	GA099	GA100	GA101	C GA102	 •

Lode Mining Claim Map of the **GA093** Lode Claim, attached to and made a part of the Location Notice

Map Scale: 1 ''' = 2000'

The Claim is located in: Section(s) 16, T7S, R18E, G&SRM, Pinal County, Arizona.

TIE: The Location Monument of this claim is approximately 9777 feet East and 6744 feet South from the NW corner of Section 8, T7S, R18E, G&SRM, Pinal County, Arizona. The claim is 1500' long x 600' wide

Monuments are  $1-1/2" \times 1-1/2" \times 5'$  wood posts projecting at least four feet above the ground. Exaction monuments are generally set 50' inside the North or South endline along the center of each claim unless otherwise depicted.

. 1

300 00

AMCU

w

00

5

-

When recorded return to: Kennecott Exploration Company 224 North 2200 West Salt Lake City, UT 84116 Attn: Land Department

#### ARIZONA NOTICE OF LOCATION (LODE CLAIM)

NOTICE IS HEREBY GIVEN THAT KENNECOTT EXPLORATION COMPANY, whose mailing address is 224 North 2200 West, Salt Lake City, Utah 84116 by its undersigned officer, makes this location of the <u>GA094 Lode Mining Claim</u>, in Pinal County, Arizona.

The general course of the claim is from the North to South, and said claim is within the:QuarterSectionTownshipRangeNE167518ESE167518EG&SRM, Pinal County, Arizona.18E

This claim is 1500 feet in length and 600 feet in width. This Notice of Location is posted on the centerline of the claim. The claim runs from the location monument on which this notice is posted 50 feet in a northerly direction to the North end line and 1450 feet in a southerly direction to the South end line. The claim boundaries are marked by six monuments, one at each corner and one at the center of each endline. The location monument on which this notice is posted is situated within Section 16, Township 7S, Range 18E, Pinal County, Arizona, G&SRM, and is approximately 10345 feet East and 6744 feet South from the NW corner of Section 8, Township 7S, Range 18E, G&SRM, Pinal County, Arizona.

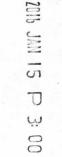
The undersigned claims the ground as depicted on the map that is attached to a copy of this Notice of Location filed in the office of the County Recorder, Pinal County, Arizona.

The claim has been monumented in accordance with State and Federal law. Corner, end centers and location monuments are posts,  $1-1/2^{"} \times 1-1/2^{"} \times 5'$  projecting at least 4' above the ground.

Located, dated and posted on the ground the 7th day of November, 2015.

E Bo-

By: Erik Best, its Operating Officer



Lode Mining Claim Map of the **GA094** Lode Claim, attached to and made a part of the Location Notice

Map Scale: 1 ''' = 2000'

The Claim is located in: Section(s) 16, T7S, R18E, G&SRM, Pinal County, Arizona.

TIE: The Location Monument of this claim is approximately 10345 feet East and 6744 feet South from the NW corner of Section 8, T7S, R18E, G&SRM, Pinal County, Arizona. The claim is 1500' long x 600' wide

Monuments are  $1-1/2'' \times 1-1/2'' \times 5'$  wood posts projecting at least four feet above the ground. Location monuments are generally set 50' inside the North or South endline along the center of each claim unless otherwise depicted.

. 1

3:00

U

w

0

When recorded return to: Kennecott Exploration Company 224 North 2200 West Salt Lake City, UT 84116 Attn: Land Department

# ARIZONA NOTICE OF LOCATION (LODE CLAIM)

NOTICE IS HEREBY GIVEN THAT KENNECOTT EXPLORATION COMPANY, whose mailing address is 224 North 2200 West, Salt Lake City, Utah 84116 by its undersigned officer, makes this location of the <u>GA095 Lode Mining Claim</u>, in Pinal County, Arizona.

The general course of the claim is from the North to South, and said claim is within the:QuarterSectionTownshipRangeSW147S18EG&SRM, Pinal County, Arizona.

This claim is 940 feet in length and 600 feet in width. This Notice of Location is posted on the centerline of the claim. The claim runs from the location monument on which this notice is posted 890 feet in a northerly direction to the North end line and 50 feet in a southerly direction to the South end line. The claim boundaries are marked by six monuments, one at each corner and one at the center of each endline. The location monument on which this notice is posted is situated within Section 14, Township 7S, Range 18E, Pinal County, Arizona, G&SRM, and is approximately 16205 feet East and 8751 feet South from the NW corner of Section 8, Township 7S, Range 18E, G&SRM, Pinal County, Arizona. Witness Post for SW Corner is 200' E.

The undersigned claims the ground as depicted on the map that is attached to a copy of this Notice of Location filed in the office of the County Recorder, Pinal County, Arizona.

The claim has been monumented in accordance with State and Federal law. Corner, end centers and location monuments are posts,  $1-1/2'' \times 1-1/2'' \times 5'$  projecting at least 4' above the ground.

Located, dated and posted on the ground the 6th day of November, 2015.

**KENNECOTT EXPLORATION COMPANY** 

E Ber

By: Erik Best, its Operating Officer

GAURS     GAURS     GAUSS     GAUSS     GAUSS       GA086     GA076     GA056     GA056       GA087     GA077     GA057       GA088     GA078     GA058       GA089     GA079     GA058       GA089     GA079     GA058       GA089     GA079     GA058       GA091     GA079     GA050       GA092     GA081     GA061       GA093     GA083     GA063       GA093     GA083     GA066       GA093     GA083     GA066       GA093     GA083     GA066       GA093     GA083     GA066       GA094     GA083     GA066       GA093     GA083     GA066       GA094     GA083     GA066       GA093     GA083     GA066       GA094     GA084     GA066       GA419     GA409     GA066       GA420     GA410     GA067       GA421     GA413     GA071       GA423     GA414     GA073       GA423     GA413     GA073       GA423     GA413     GA073

Lode Mining Claim Map of the **GA095** Lode Claim, attached to and made a part of the Location Notice

Map Scale: 1 ''' = 2000'

The Claim is located in: Section(s) 14, T7S, R18E, G&SRM, Pinal County, Arizona.

TIE: The Location Monument of this claim is approximately 16205 feet East and 8751 feet South from the NW corner of Section 8, T7S, R18E, G&SRM, Pinal County, Arizona. Witness Post for SW Corner is 200' E. The claim is 940' long x 600' wide.

Monuments are  $1-1/2" \times 1-1/2" \times 5'$  wood posts projecting at least four feet above the ground. Location monuments are generally set 50' inside the North or South endline along the center of each claim unless otherwise depicted.

JAN

J

J

μ Ο

. 1

When recorded return to: Kennecott Exploration Company 224 North 2200 West Salt Lake City, UT 84116 Attn: Land Department

### ARIZONA NOTICE OF LOCATION (LODE CLAIM)

NOTICE IS HEREBY GIVEN THAT KENNECOTT EXPLORATION COMPANY, whose mailing address is 224 North 2200 West, Salt Lake City, Utah 84116 by its undersigned officer, makes this location of the <u>GA096 Lode Mining Claim</u>, in Pinal County, Arizona.

The general course of the claim is from the North to South, and said claim is within the:QuarterSectionTownshipRangeSW147S18EG&SRM, Pinal County, Arizona.

This claim is 940 feet in length and 600 feet in width. This Notice of Location is posted on the centerline of the claim. The claim runs from the location monument on which this notice is posted 890 feet in a northerly direction to the North end line and 50 feet in a southerly direction to the South end line. The claim boundaries are marked by six monuments, one at each corner and one at the center of each endline. The location monument on which this notice is posted is situated within Section 14, Township 7S, Range 18E, Pinal County, Arizona, G&SRM, and is approximately 16778 feet East and 8747 feet South from the NW corner of Section 8, Township 7S, Range 18E, G&SRM, Pinal County, Arizona.

The undersigned claims the ground as depicted on the map that is attached to a copy of this Notice of Location filed in the office of the County Recorder, Pinal County, Arizona.

The claim has been monumented in accordance with State and Federal law. Corner, end centers and location monuments are posts,  $1-1/2'' \times 1-1/2'' \times 5'$  projecting at least 4' above the ground.

Located, dated and posted on the ground the 6th day of November, 2015.

KENNECOTT EXPLORATION COMPANY

EIST

By: Erik Best, its Operating Officer

D 19:0

GA057 • <sup>4</sup> 8 <sub>37</sub> GA058 • GA038 GA059 • GA039 GA060 • GA040 <sup>6</sup>
8 8 8
GA061 - GA041
GA062 🖷 GA042
GA063 🖷 GA043
GA064 🔸 GA044
GA065 🖷 GA045
GA066 🖷 GA046
GA067 - GA047
GA068 - GA048
GA069 GA049-
GA070 - GA050
GA071 - GA051
GA072 - GA052
GA073 - GA053
GA074 - GA054
11

Lode Mining Claim Map of the **GA096** Lode Claim, attached to and made a part of the Location Notice

Map Scale: 1 ''' = 2000'

The Claim is located in: Section(s) 14, T7S, R18E, G&SRM, Pinal County, Arizona.

TIE: The Location Monument of this claim is approximately 16778 feet East and 8747 feet South from the NW corner of Section 8, T7S, R18E, G&SRM, Pinal County, Arizona. The claim is 940' long x 600' wide.

Monuments are 1-1/2" x 1-1/2" x 5' wood posts projecting at least four feet above the ground. Location monuments are generally set 50' inside the North or South endline along the center of each claim unless otherwise depicted.

201

NOTICE IS HEREBY GIVEN THAT KENNECOTT EXPLORATION COMPANY, whose mailing address is 224 North 2200 West, Salt Lake City, Utah 84116 by its undersigned officer, makes this location of

The general course of the claim is from the North to South, and said claim is within the: Quarter Section Township Range SW 14 **7**S 18E G&SRM, Pinal County, Arizona.

**ARIZONA NOTICE OF LOCATION** (LODE CLAIM)

When recorded return to:

224 North 2200 West Salt Lake City, UT 84116 **Attn: Land Department** 

Kennecott Exploration Company

the GA097 Lode Mining Claim, in Pinal County, Arizona.

This claim is 940 feet in length and 600 feet in width. This Notice of Location is posted on the centerline of the claim. The claim runs from the location monument on which this notice is posted 890 feet in a northerly direction to the North end line and 50 feet in a southerly direction to the South end line. The claim boundaries are marked by six monuments, one at each corner and one at the center of each endline. The location monument on which this notice is posted is situated within Section 14, Township 7S, Range 18E, Pinal County, Arizona, G&SRM, and is approximately 17351 feet East and 8747 feet South from the NW corner of Section 8, Township 7S, Range 18E, G&SRM, Pinal County, Arizona.

The undersigned claims the ground as depicted on the map that is attached to a copy of this Notice of Location filed in the office of the County Recorder, Pinal County, Arizona.

The claim has been monumented in accordance with State and Federal law. Corner, end centers and location monuments are posts, 1-1/2" x 1-1/2" x 5' projecting at least 4' above the ground.

Located, dated and posted on the ground the 6th day of November, 2015.

**KENNECOTT EXPLORATION COMPANY** 

EB

By: Erik Best, its Operating Officer

77

w  $\bigcirc$ 

14

20			8			-5
		C/NAC	GRUPP	GA035 •		CA4UU
	64000	GAU/0	GA056	6403	GA404	GA401
4775 GA105	GA087	GA077	GA057	G403>	GA405 🖷	GA402
GA106 GA106	GA088	GA078	GA058	• GA038	GA018	- G400
"477" GA107	GA089	GA079	GA059	• GA039	GA019	G400
C GAT GA108	060A090	. GA080	GA060	GA0400	- GA020	6400
• G42 GA109	GA091	GA081	GA061	• GA041	GA021	- 6400
47-20 GA110	GA092	GA082	GA062	• GA042	GA022	GA005
"4127 GA111	GA093	GA083	GA063	• GA043	GA023	G400
	GA094	GA084	GA064 -	• GA044	GA024	- G400+
vcvv- GA433	GA419	GA407	GA065	GA045	GA025	GAOOD
	GA420	GA408	GA066	GA046	GA026	800b
	G	GA409	GA067	GA047	GA027	GAON
	427	GA410	GA068	GA048	GA028	6A017
22	15	GA406	GA069	GA0491	GA029	GAO12
	GA418	GA411	GA070	GA050	GA030	6A013
	GA421	GA412 •	GA071	GA051	• GA031	GAOTA.
GA430	- GA422	GA413	GA072 -	GA052	GA032	64015
56431 GA431	GA423	GA414	GA073	GA053	GA033	64016
GNUS 860	1	GA415	GA074	GA054	GA034	-PONT
GA099 CA040	-GNA25 (	GA416				
GA100	- GRA26	GA417				2
GA101 • 14	-GA428			<del>,</del>		
						-

Lode Mining Claim Map of the **GA097** Lode Claim, attached to and made a part of the Location Notice

Map Scale: 1 ''' = 2000'

The Claim is located in: Section(s) 14, T7S, R18E, G&SRM, Pinal County, Arizona.

TIE: The Location Monument of this claim is approximately 17351 feet East and 8747 feet South from the NW corner of Section 8, T7S, R18E, G&SRM, Pinal County, Arizona. The claim is 940' long x 600' wide.

Monuments are  $1-1/2'' \times 1-1/2'' \times 5'$  wood posts projecting at least four feet above the ground. Location monuments are generally set 50' inside the North or South endline along the center of each claim untess otherwise depicted.

# AMC43606

 $\bigcirc$ 

C

5

00

0

8

in

ŵ

0

1 1

When recorded return to: Kennecott Exploration Company 224 North 2200 West Salt Lake City, UT 84116 Attn: Land Department

### ARIZONA NOTICE OF LOCATION (LODE CLAIM)

NOTICE IS HEREBY GIVEN THAT KENNECOTT EXPLORATION COMPANY, whose mailing address is 224 North 2200 West, Salt Lake City, Utah 84116 by its undersigned officer, makes this location of the <u>GA098 Lode Mining Claim</u>, in Pinal County, Arizona.

The general course	e of the claim is f	rom the North to	South, and said claim is within the:
Quarter	Section	Township	Range
SW	14	<b>7S</b>	18E
G&SRM, P	inal County, Arizo	ona.	

This claim is 1500 feet in length and 600 feet in width. This Notice of Location is posted on the centerline of the claim. The claim runs from the location monument on which this notice is posted 50 feet in a northerly direction to the North end line and 1450 feet in a southerly direction to the South end line. The claim boundaries are marked by six monuments, one at each corner and one at the center of each endline. The location monument on which this notice is posted is situated within Section 14, Township 7S, Range 18E, Pinal County, Arizona, G&SRM, and is approximately 16211 feet East and 8854 feet South from the NW corner of Section 8, Township 7S, Range 18E, G&SRM, Pinal County, Arizona. Witness Post for NW Corner is 200' E. Witness Post for SW Corner is 500' E. Witness Post for S Endline is 230' E.

The undersigned claims the ground as depicted on the map that is attached to a copy of this Notice of Location filed in the office of the County Recorder, Pinal County, Arizona.

The claim has been monumented in accordance with State and Federal law. Corner, end centers and location monuments are posts, 1-1/2" x 1-1/2" x 5' projecting at least 4' above the ground.

Located, dated and posted on the ground the 6th day of November, 2015.

EBE

By: Erik Best, its Operating Officer

न		4					1	1				ß			0				I	1	2				
- (- A A HIT	GA401	GA402	6400	G400	G400	6400	GA005	G400	G400	6A008	600	GAON	GAO11	6A012	GA01'3	GAO14	GLOU9	64016	-AOTI						
(-A4113	1.1	GA405 🖷	GA018	GA019	GA020	GA021	GA022	GA023	GA024	GA025	GA026	GA027	GA028	GA029	GA030	GA031	GA032	GA033	GA034						
GAU35 •		G403>	GA038	• GA039	GA0400	GA041	GA042	GA043	GA044	GA045	GA046	GA047	GA048	-GA0491	GA050	GA051	GA052	GA053	GA054			7	-		
CAUP5	• GA056	GA057	GA058	GA059	GA060	GA061	GA062	GA063	GA064	GA065	GA066	GA067	GA068	GA069 🖷	GA070	GA071	GA072 -	GA073 -	GA074 -						
GAU/5	GA076	GA077	GA078	GA079	GA080	GA081	GA082	GA083	GA084	GA407	GA408	GA409	GA410	GA406	GA411	GA412 *	GA413	GA414	GA415	GA416	GA417	-			
CSUR5	GA086	GA087	GA088	GA089	0604090	GA091	GA092	GA093	GA094	GA419	GA420	G	427	15	GA418	GA421	- GA422	GA423	-	10	- GRA26	•GA428	14		
1 (52103	GA104	GA105	• GA106	• GA107	• GA108	G4 2 GA109	GA110	GA111	1.11	GA433				Ļ			GA430 -	GA431	GPU 86	102		-	I •		
20	CA I	64775	64116	C417>	ন্থ হা	C410	64450 102/450	121	GA 122	-NA34	12			22	2		G,	4435	GA098	GA099	. GA100	GA101	52 GA102	1	-
									M	ap S	cale	:1'	‴ = 2	2000	)'	AN									

Lode Mining Claim Map of the **GA098** Lode Claim, attached to and made a part of the Location Notice

The Claim is located in: Section(s) 14, T7S, R18E, G&SRM, Pinal County, Arizona.

TIE: The Location Monument of this claim is approximately 16211 feet East and 8854 feet South from the NW corner of Section 8, T7S, R18E, G&SRM, Pinal County, Arizona. Witness Post for NW Corner is 200° E. Witness Post for SW Corner is 500' E. Witness Post for S Endline is 230' E. The claim is 1500' long x 600' wide.

Monuments are  $1-1/2'' \ge 1-1/2'' \ge 5''$  wood posts projecting at least four feet above the ground. Location monuments are generally set 50' inside the North or South endline along the center of each claim unless otherwise depicted.

S

AMC436069

When recorded return to: Kennecott Exploration Company 224 North 2200 West Salt Lake City, UT 84116 Attn: Land Department

### ARIZONA NOTICE OF LOCATION (LODE CLAIM)

NOTICE IS HEREBY GIVEN THAT KENNECOTT EXPLORATION COMPANY, whose mailing address is 224 North 2200 West, Salt Lake City, Utah 84116 by its undersigned officer, makes this location of the <u>GA099 Lode Mining Claim</u>, in Pinal County, Arizona.

The	e general course	of the claim is f	rom the North to	South, and said claim is within the:
	Quarter	Section	Township	Range
	SW	14	75	18E
	G&SRM, Pir	al County, Arizo	ona.	

This claim is 1500 feet in length and 600 feet in width. This Notice of Location is posted on the centerline of the claim. The claim runs from the location monument on which this notice is posted 50 feet in a northerly direction to the North end line and 1450 feet in a southerly direction to the South end line. The claim boundaries are marked by six monuments, one at each corner and one at the center of each endline. The location monument on which this notice is posted is situated within Section 14, Township 7S, Range 18E, Pinal County, Arizona, G&SRM, and is approximately 16779 feet East and 8854 feet South from the NW corner of Section 8, Township 7S, Range 18E, G&SRM, Pinal County, Arizona.

The undersigned claims the ground as depicted on the map that is attached to a copy of this Notice of Location filed in the office of the County Recorder, Pinal County, Arizona.

The claim has been monumented in accordance with State and Federal law. Corner, end centers and location monuments are posts, 1-1/2" x 1-1/2" x 5' projecting at least 4' above the ground.

Located, dated and posted on the ground the 6th day of November, 2015.

KENNECOTT EXPLORATION COMPANY

1 1

w

 $\bigcirc$ 

E Ban

By: Erik Best, its Operating Officer

N 47						
SATIN GATUS		CAU/5	AGAUAA 8	• 14A1135 •	(- <u>A</u> AN3 -	TD THEY TE
CA75 GA104	GA086	• GA076	<ul> <li>GA056</li> </ul>	G402		GA401
G4775 GA105	GA087	GA077	GA057	G403>	GA405 😁	GA402
G4776 GA106	GA088	GA078	GA058	• GA038	GA018	G400
GA107 GA107	<ul> <li>GA089</li> </ul>	GA079	GA059	• GA039	GA019	G400
C G4 GA108	060400	GA080	GA060	GA0400	GA020	G400
647 GA109	• GA091	GA081	GA061	• GA041	GA021	G400
64110 GA110	GA092	GA082	GA062	• GA042	GA022	6 POOP
"4127 GA111	- GA093	GA083	GA063	• GA043	GA023	G400
	GA094	GA084	GA064	• GA044	GA024	G400
ACATO GA433	GA419	GA407	GA065	GA045	GA025	GAODA
	GA420	GA408	GA066	GA046	GA026	600
	G	GA409	GA067	GA047	GA027	GROV
	427	GA410	GA068	GA048	GA028	GAO11
22	15	GA406	GA069	-GA0491	GA029	6A012
	GA418	GA411	GA070	GA050	GA030	GA013
	GA421	GA412 •	GA071	GA051	GA031	GAO14.
6A430	• GA422	GA413	GA072	GA052	GA032	GA015
55 GA431	GA423	GA414	GA073	GA053	GA033	64016
88		GA415	GA074	GA054	GA034	A011
GA099 COND	- GNA25 G	GA416				
		GA417				2
2				7		
C GA102	14					

Lode Mining Claim Map of the **GA099** Lode Claim, attached to and made a part of the Location Notice

Map Scale: 1 ''' = 2000'

The Claim is located in: Section(s) 14, T7S, R18E, G&SRM, Pinal County, Arizona.

TIE: The Location Monument of this claim is approximately 16779 feet East and 8854 feet South from the NW corner of Section 8, T7S, R18E, G&SRM, Pinal County, Arizona. The claim is 1500' long x 600' wide

Monuments are  $1-1/2'' \ge 1-1/2'' \ge 5''$  wood posts projecting at least four feet above the ground. Location monuments are generally set 50' inside the North or South endline along the center of each claim unless otherwise depicted.

When recorded return to: Kennecott Exploration Company 224 North 2200 West Salt Lake City, UT 84116 Attn: Land Department

### ARIZONA NOTICE OF LOCATION (LODE CLAIM)

NOTICE IS HEREBY GIVEN THAT KENNECOTT EXPLORATION COMPANY, whose mailing address is 224 North 2200 West, Salt Lake City, Utah 84116 by its undersigned officer, makes this location of the <u>GA100 Lode Mining Claim</u>, in Pinal County, Arizona.

The general course of the claim is from the North to South, and said claim is within the:QuarterSectionTownshipRangeSW147S18EG&SRM, Pinal County, Arizona.

This claim is 1500 feet in length and 600 feet in width. This Notice of Location is posted on the centerline of the claim. The claim runs from the location monument on which this notice is posted 50 feet in a northerly direction to the North end line and 1450 feet in a southerly direction to the South end line. The claim boundaries are marked by six monuments, one at each corner and one at the center of each endline. The location monument on which this notice is posted is situated within Section 14, Township 7S, Range 18E, Pinal County, Arizona, G&SRM, and is approximately 17346 feet East and 8854 feet South from the NW corner of Section 8, Township 7S, Range 18E, G&SRM, Pinal County, Arizona.

The undersigned claims the ground as depicted on the map that is attached to a copy of this Notice of Location filed in the office of the County Recorder, Pinal County, Arizona.

The claim has been monumented in accordance with State and Federal law. Corner, end centers and location monuments are posts,  $1-1/2^{"} \times 1-1/2^{"} \times 5^{'}$  projecting at least 4' above the ground.

Located, dated and posted on the ground the 6th day of November, 2015.

E Be-

By: Erik Best, its Operating Officer

U w 0

ADD OUT	GA401	GA402	G400	G400	G400	GA OQ	GAOOS	G400	G400+	GAOOB		ChON.	64011	64012	GAONS	GADIA	64015	64016	-PONT		2			
GA403		GA405 + GA	GA018 •	GA019	GA020 -	GA021 -	GA022 + 9	GA023 •	GA024 -	GA025 🚽 o	GA026 -009	GA027 -	GA028	GA029 - 7	GA030 🕈 \varsigma	GA031 .	GA032 • G	GA033 • 9	GA034 - 1					
1 GAU35 +	G40a	GAO3>	• GA038	• GA039	•GA0400	• GA041	• GA042	• GA043	• GA044	• GA045	GA046	• GA047	• GA048	GA0491	• GA050	GA051	GA052	GA053	GA054			+		
CAU55	• GA056	GA057	GA058	GA059	GA060	GA061	GA062	GA063	GA064 •	GA065	GA066	GA067	GA068	GA069	GA070	GA071	GA072 -	GA073 -	GA074					
GAU75	GA076	GA077	GA078	• GA079	<ul> <li>GA080</li> </ul>	GA081	GA082	• GA083	• GA084	<ul> <li>GA407</li> </ul>	• GA408	<ul> <li>GA409</li> </ul>	GA410	• GA406	GA411	GA412	GA413	GA414	GA415	GA416	GA417			
15AUB5	GA086	GA087	GA088	GA089	060A0	• GA091	GA092	GA093	GA094	GA419 •	GA420	G	427	15	GA418	GA421	GA422	GA423	04424	GAA25 0	GNA26 0		14	
CATUS -	GA104	GA105	GA106	GA107	GA108	<sup>60</sup> GA109	GA110	GA111	• GA112	GA433							GA430 -	GA431	GPU3 860	GA099 CA099	State	61		
THE	SAY.	GATIS	GA776	417>	321	CALO	54 × 30	42/22	GA 122	CAA3A				22	,		G,	4435	GA	GAL	GA:	GA101	GA102	 • •

Lode Mining Claim Map of the **GA100** Lode Claim, attached to and made a part of the Location Notice

Map Scale: 1 ''' = 2000'

The Claim is located in: Section(s) 14, T7S, R18E, G&SRM, Pinal County, Arizona.

TIE: The Location Monument of this claim is approximately 17346 feet East and 8854 feet South from the NW corner of Section 8, T7S, R18E, G&SRM, Pinal County, Arizona. The claim is 1500' long x 600' wide.

Monuments are  $1-1/2'' \ge 1-1/2'' \ge 50'$  inside the North or South endline along the center of each claim unless otherwise depicted.

 $\bigcirc$ 

w

 $\bigcirc$ 

When recorded return to: Kennecott Exploration Company 224 North 2200 West Salt Lake City, UT 84116 Attn: Land Department

#### ARIZONA NOTICE OF LOCATION (LODE CLAIM)

NOTICE IS HEREBY GIVEN THAT KENNECOTT EXPLORATION COMPANY, whose mailing address is 224 North 2200 West, Salt Lake City, Utah 84116 by its undersigned officer, makes this location of the <u>GA101 Lode Mining Claim</u>, in Pinal County, Arizona.

The	e general course	of the claim is f	rom the North to	South, and said of	claim is within the:
	Quarter	Section	Township	Range	
	SW	14	75	18E	
	G&SRM, Pir	nal County, Arizo	ona.		

This claim is 1500 feet in length and 600 feet in width. This Notice of Location is posted on the centerline of the claim. The claim runs from the location monument on which this notice is posted 50 feet in a northerly direction to the North end line and 1450 feet in a southerly direction to the South end line. The claim boundaries are marked by six monuments, one at each corner and one at the center of each endline. The location monument on which this notice is posted is situated within Section 14, Township 7S, Range 18E, Pinal County, Arizona, G&SRM, and is approximately 17914 feet East and 8854 feet South from the NW corner of Section 8, Township 7S, Range 18E, G&SRM, Pinal County, Arizona.

The undersigned claims the ground as depicted on the map that is attached to a copy of this Notice of Location filed in the office of the County Recorder, Pinal County, Arizona.

The claim has been monumented in accordance with State and Federal law. Corner, end centers and location monuments are posts,  $1-1/2^{"} \times 1-1/2^{"} \times 5^{'}$  projecting at least 4' above the ground.

Located, dated and posted on the ground the 6th day of November, 2015.

EB-

By: Erik Best, its Operating Officer

GAU35     G       GA035     G       GA039     G       GA040     G       GA041     G       GA041     G       GA042     G       GA043     G       GA044     G       GA045     G       GA044     G       GA045     G       GA046     G       GA047     G       GA048     G       GA041     G       GA045     G       GA046     G       GA047     G       GA047     G       GA051     G       GA053     G       GA053     G	2	17			0			ť
GA104       GA086       GA076       GA056 $S_{402}^{10}$ G         GA105       GA087       GA077       GA058       GA077       GA057 $S_{402}^{10}$ G         GA107       GA088       GA078       GA058       GA038       GA038       G         GA107       GA089       GA078       GA059       GA038       GA039       G         GA107       GA089       GA080       GA080       GA060       GA030       GA039       G         GA109       GA081       GA081       GA081       GA081       GA041       GA041       GA041         GA110       GA092       GA081       GA081       GA043       GA043       GA043       GA043         GA111       GA092       GA081       GA081       GA043       GA043       GA043         GA111       GA092       GA081       GA043       GA043       GA043       GA043         GA112       GA094       GA081       GA043       GA043       GA045       GA045         GA112       GA093       GA043       GA043       GA043       GA044       GA044       GA043         GA133       GA133       GA143       GA043       GA043       G	THE	T.		C/UV5		GAU35 •		• GA400
	SAT.	000000	GA086	GA076	• GA056	G403	GA404	GA401
GA106       GA088       GA078       GA058       GA038       GA038       GA058       GA038       GA038       GA038       GA038       GA038       GA038       GA038       GA038       GA039       GA041       GA041       GA041       GA043       GA043 <t< th=""><th>GA775</th><td>N</td><td>GA087</td><td>GA077</td><td>GA057</td><td>G403&gt;</td><td>GA405</td><td>GA402</td></t<>	GA775	N	GA087	GA077	GA057	G403>	GA405	GA402
	GATT6		GA088	GA078	GA058	• GA038	GA018	G400
GA108 $\overrightarrow{O}$ GA090       GA080       GA061       GA061       GA041         GA110       GA092       GA081       GA061       GA041         GA110       GA092       GA083       GA083       GA043       GA043         GA111       GA093       GA083       GA083       GA043       GA043       GA044         GA112       GA093       GA083       GA083       GA043       GA044       GA044         GA112       GA094       GA084       GA083       GA045       GA045       GA045         GA112       GA094       GA084       GA084       GA047       GA046       GA046       GA046         GA112       GA019       GA017       GA066       GA045       GA045       GA046       GA046       GA046         GA420       GA418       GA410       GA068       GA046       GA047       GA047       GA046       GA046       GA046       GA047       GA047       GA048       GA0416       GA0416       GA041	GATT>		GA089	GA079	GA059	• GA039	GA019	6400
$^{\circ}$ GA109       GA091       GA081       GA061       GA061       GA041         GA110       GA092       GA082       GA082       GA043       GA043         GA111       GA093       GA083       GA083       GA044       GA043         GA111       GA093       GA083       GA083       GA043       GA043         GA112       GA093       GA083       GA084       GA045       GA045         GA112       GA094       GA083       GA047       GA045       GA045         GA419       GA019       GA086       GA045       GA045       GA045         GA419       GA019       GA019       GA046       GA045       GA045         GA413       GA410       GA056       GA045       GA045       GA045         GA420       GA418       GA410       GA046       GA045       GA045         GA421       GA411       GA070       GA051       GA051       GA055         GA431       GA431       GA413       GA073       GA053       GA055         GA431       GA423       GA415       GA074       GA053       GA053         GA431       GA423       GA415       GA073       GA053       GA053 <th>8</th> <th>GA108</th> <th></th> <th>GA080</th> <th>GA060</th> <th>•GA0400</th> <th>GA020</th> <th>6400</th>	8	GA108		GA080	GA060	•GA0400	GA020	6400
GA110       GA092       GA082       GA062       GA042       GA042         GA111       GA093       GA083       GA063       GA043       GA043         GA112       GA094       GA083       GA063       GA045       GA045         GA112       GA094       GA084       GA064       GA045       GA045         GA112       GA019       GA084       GA066       GA045       GA045         GA13       GA419       GA010       GA066       GA046       GA046         GA418       GA410       GA066       GA046       GA047       GA047         GA431       GA411       GA071       GA046       GA051       -         GA431       GA413       GA071       GA051       -       -         GA431       GA413       GA071       GA051       -       -         GA431       GA431       GA073       GA053       -	SA7	<sup>6</sup> GA109	GA091	GA081	GA061	• GA041	GA021	- GA00
GA111       GA093       GA083       GA083       GA043       GA043         GA112       GA094       GA084       GA083       GA043       GA043         GA133       GA19       GA084       GA065       GA045       GA045         GA33       GA19       GA008       GA065       GA045       GA045         GA433       GA419       GA008       GA065       GA045       GA045         GA420       GA409       GA066       GA045       GA045       GA045         GA430       GA410       GA068       GA049       GA049       GA049         GA431       GA418       GA410       GA069       GA049       GA049       GA049         GA431       GA418       GA411       GA071       GA051       GA051       GA051       GA051         GA431       GA431       GA432       GA412       GA073       GA053       GA053 <t< th=""><th>G4720</th><th>0</th><th>GA092</th><th>GA082</th><th>GA062</th><th>• GA042</th><th>GA022</th><th>6A005</th></t<>	G4720	0	GA092	GA082	GA062	• GA042	GA022	6A005
GA112       GA094       GA084       GA084       GA044       GA044         GA419       GA419       GA407       GA065       GA045       GA045         GA420       GA408       GA066       GA046       GA046       GA046       GA046         GA420       GA408       GA068       GA046       GA046       GA047       GA046       GA047       GA046       GA047       GA047       GA047       GA047       GA048       GA047       GA046       GA047       GA048       GA050       GA050       GA050       GA050       GA050       GA050       GA050       GA050       GA050       GA051       GA050       GA051       GA051       GA051       GA050       GA053       GA05	GA 727	-	GA093	GA083	GA063	• GA043	GA023	- GA00
$ \begin{array}{ c c c c c c c c c c c c c c c c c c c$	GA 122		GA094	GA084	GA064	• GA044	GA024	- G400-
GA420       GA408       GA066       GA046         GA420       GA409       GA067       GA046         F       GA410       GA068       GA048         F       GA410       GA068       GA048         F       GA410       GA068       GA048         F       GA410       GA068       GA048         GA431       GA418       GA411       GA051         GA431       GA431       GA431       GA051         GA431       GA431       GA433       GA051         GA098       G043       GA414       GA073       GA053         GA098       G043       GA416       GA053       GA053         GA098       G043       GA416       GA054       GA053         GA098       G043       GA416       GA053       GA053         GA098       G043       GA416       GA053       GA053         GA009       GVVD       GA416       GA054       GA053         GA101       GA10       GA053       GA054       GA053         GA101       GA12       GA16       GA053       GA053         GA100       GA12       GA416       GA054       GA054 <t< th=""><th>CAA3A</th><th></th><th>GA419</th><th>GA407</th><th>GA065</th><th>• GA045</th><th>GA025</th><th>GA008</th></t<>	CAA3A		GA419	GA407	GA065	• GA045	GA025	GA008
A409     GA409     GA067     GA047       A70     GA410     GA068     GA048       A71     GA410     GA068     GA048       GA410     GA068     GA048     GA048       GA410     GA068     GA048     GA048       GA430     ZZPV9     GA412     GA071     GA050       GA431     GA431     GA412     GA071     GA051       GA431     GA431     GA413     GA073     GA054       GA098     6043     GA415     GA073     GA053       GA098     6043     GA415     GA074     GA053       GA098     6045     GA415     GA074     GA054       GA101     GA102     GA415     GA074     GA053       GA101     GA101     GA17     GA054     GA054       GA101     GA101     GA428     GA415     GA054       GA101     GA101     GA428     GA415     GA054	i.e.		GA420	GA408	GA066	• GA046	GA026	600b
GA410       GA410       GA068       GA048         GA418       GA416       GA066       GA048         GA418       GA411       GA070       GA050         GA430       ZZPVD       GA411       GA071       GA050         GA431       GA431       GA413       GA071       GA050         GA431       GA423       GA413       GA071       GA050         GA099       60010       CA423       GA414       GA073       GA053         GA099       60010       GA426       GA415       GA074       GA053       GA054         GA099       6010       GA426       GA415       GA074       GA053       GA054         GA099       6011       GA426       GA415       GA074       GA053       GA054         GA100       6010       G010       GA17       GA074       GA054       GA054         GA101       GA102       GA428       GA17       GA054       GA054       GA054         GA101       GA102       GA12       GA074       GA054       GA054       GA054       GA054         GA102       GA105       GA156       GA156       GA054       GA054       GA054       GA054       GA054			G	GA409	GA067 •	• GA047	GA027	GAON
$\begin{array}{c ccccccccccccccccccccccccccccccccccc$			A427	GA410	GA068	• GA048	GA028	GA011 -
$\begin{array}{c c c c c c c c c c c c c c c c c c c $	22			GA406	-	GA0491	GA029	GAO12
GA421       GA421       GA071       GA051         GA430       ZZVU5       GA412       GA071       GA051         GA30       ZZVU5       GA413       GA072       GA052         GA031       GA431       GA423       GA414       GA073       GA053         GA038       GA431       GA423       GA414       GA073       GA053         GA039       G045       GA415       GA074       GA053       GA054         GA099       G040       G740       GA415       GA074       GA054       11         GA100       G040       G7428       GA417       GA17       GA17       11         GA101       G010       G0428       GA428       GA417       GA17       11         GA101       G0428       GA428       GA417       GA17       11       11	2		GA418	GA411		<ul> <li>GA050</li> </ul>	GA030	GA013 -
6A430       724VD       6A413       GA072       GA052         6A31       6A433       GA414       GA073       GA053         6A31       6A423       GA414       GA073       GA053         6A098       6040       6A415       GA074       GA053         6A099       6040       62445       GA415       GA074       GA054         GA099       9040       57840       GA415       GA014       GA054         GA100       16040       67426       GA417       11         GA101       16       64428       14       11         GA101       14       14       11       11			GA421	GA412	GA071	• GA051	• GA031	GAO14.
	G		GA422	GA413	GA072 •	• GA052	GA032	GA015 -
GA038       6042       GA054	A435	GA4	GA423	GA414	GA073 •	<ul> <li>GA053</li> </ul>	GA033	64016
$\begin{array}{c ccccccccccccccccccccccccccccccccccc$	GA	₹ 8	20 CA424	GA415	GA074	GA054	GA034	- LUON
GA100 160 <sup>40</sup> 32 <sup>449</sup> GA417 GA101 66428 GA102 14	GAI	Ψ-	GAA25 G	GA416				
GA101 CA428 GA102 14	GA			GA417				2
			•GA428		<i>p</i> .	1		
		102	<u>+</u>					
	•							
	1						- 1 - 1 - 1	

Lode Mining Claim Map of the **GA101** Lode Claim, attached to and made a part of the Location Notice

Map Scale: 1 ''' = 2000'

The Claim is located in: Section(s) 14, T7S, R18E, G&SRM, Pinal County, Arizona.

TIE: The Location Monument of this claim is approximately 17914 feet East and 8854 feet South from the NW corner of Section 8, T7S, R18E, G&SRM, Pinal County, Arizona. The claim is 1500' long x 600' wide.

Monuments are 1-1/2" x 1-1/2" x 5' wood posts projecting at least four feet above the ground. Location monuments are generally set 50' inside the North or South endline along the center of each-claim unless otherwise depicted.

U

ŵ

202

1

When recorded return to: Kennecott Exploration Company 224 North 2200 West Salt Lake City, UT 84116 Attn: Land Department

### ARIZONA NOTICE OF LOCATION (LODE CLAIM)

NOTICE IS HEREBY GIVEN THAT KENNECOTT EXPLORATION COMPANY, whose mailing address is 224 North 2200 West, Salt Lake City, Utah 84116 by its undersigned officer, makes this location of the <u>GA102 Lode Mining Claim</u>, in Pinal County, Arizona.

The general course of the claim is from the North to South, and said claim is within the:QuarterSectionTownshipRangeSE147S18ESW147S18EG&SRM, Pinal County, Arizona.Section18E

This claim is 1500 feet in length and 600 feet in width. This Notice of Location is posted on the centerline of the claim. The claim runs from the location monument on which this notice is posted 50 feet in a northerly direction to the North end line and 1450 feet in a southerly direction to the South end line. The claim boundaries are marked by six monuments, one at each corner and one at the center of each endline. The location monument on which this notice is posted is situated within Section 14, Township 7S, Range 18E, Pinal County, Arizona, G&SRM, and is approximately 18482 feet East and 8854 feet South from the NW corner of Section 8, Township 7S, Range 18E, G&SRM, Pinal County, Arizona.

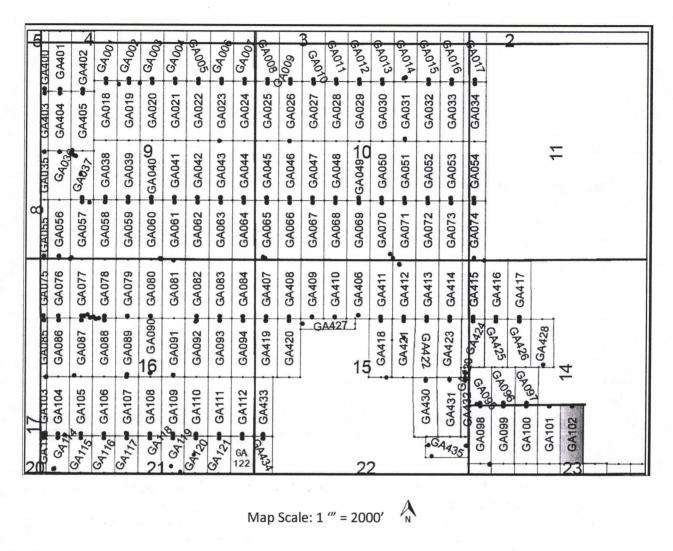
The undersigned claims the ground as depicted on the map that is attached to a copy of this Notice of Location filed in the office of the County Recorder, Pinal County, Arizona.

The claim has been monumented in accordance with State and Federal law. Corner, end centers and location monuments are posts,  $1-1/2" \times 1-1/2" \times 5'$  projecting at least 4' above the ground.

Located, dated and posted on the ground the 6th day of November, 2015.

EBG

By: Erik Best, its Operating Officer



### Lode Mining Claim Map of the **GA102** Lode Claim, attached to and made a part of the Location Notice

The Claim is located in: Section(s) 14, T7S, R18E, G&SRM, Pinal County, Arizona.

TIE: The Location Monument of this claim is approximately 18482 feet East and 8854 feet South from the NW corner of Section 8, T7S, R18E, G&SRM, Pinal County, Arizona. The claim is 1500' long x 600' wide.

Monuments are  $1-1/2'' \times 1-1/2'' \times 5'$  wood posts projecting at least four feet above the ground. Tocation monuments are generally set 50' inside the North or South endline along the center of each claim unless otherwise depicted.

U

3:02

11

บา

D W

02

. 1

When recorded return to: Kennecott Exploration Company 224 North 2200 West Salt Lake City, UT 84116 Attn: Land Department

#### ARIZONA NOTICE OF LOCATION (LODE CLAIM)

NOTICE IS HEREBY GIVEN THAT KENNECOTT EXPLORATION COMPANY, whose mailing address is 224 North 2200 West, Salt Lake City, Utah 84116 by its undersigned officer, makes this location of the <u>GA103 Lode Mining Claim</u>, in Pinal County, Arizona.

The	general course	of the claim is f	rom the North to	South, and said claim is within the:
	Quarter	Section	Township	Range
	SW	16	<b>7S</b>	18E
	G&SRM, Pir	nal County, Arizo	ona.	

This claim is 1500 feet in length and 180 feet in width. This Notice of Location is posted on the centerline of the claim. The claim runs from the location monument on which this notice is posted 1450 feet in a northerly direction to the North end line and 50 feet in a southerly direction to the South end line. The claim boundaries are marked by six monuments, one at each corner and one at the center of each endline. The location monument on which this notice is posted is situated within Section 16, Township 7S, Range 18E, Pinal County, Arizona, G&SRM, and is approximately 5454 feet East and 9541 feet South from the NW corner of Section 8, Township 7S, Range 18E, G&SRM, Pinal County, Arizona. Witness Post for NW Corner is 60' E. Witness Post for N Endline is 140' E.

The undersigned claims the ground as depicted on the map that is attached to a copy of this Notice of Location filed in the office of the County Recorder, Pinal County, Arizona.

The claim has been monumented in accordance with State and Federal law. Corner, end centers and location monuments are posts,  $1-1/2" \times 1-1/2" \times 5'$  projecting at least 4' above the ground.

Located, dated and posted on the ground the 8th day of November, 2015.

EB -

By: Erik Best, its Operating Officer

Ga077       Ga057 $^{-003}$ Ga016       Ga028       Ga038       Ga018       Ga02         Ga078       Ga058       Ga038       Ga019       Ga00       Ga019       Ga00         Ga081       Ga059       Ga039       Ga019       Ga00       Ga020       Ga020         Ga081       Ga060       Ga061       Ga040       Ga021       Ga021       Ga00         Ga081       Ga061       Ga061       Ga041       Ga021       Ga00         Ga083       Ga061       Ga041       Ga021       Ga00         Ga083       Ga063       Ga043       Ga023       Ga040         Ga083       Ga064       Ga044       Ga023       Ga00         Ga083       Ga064       Ga045       Ga023       Ga00         Ga083       Ga065       Ga044       Ga025       Ga070         Ga084       Ga065       Ga045       Ga026       Ga07         Ga408       Ga065       Ga045       Ga031 $\sqrt{00^9}$ Ga410       Ga051       Ga053       Ga031 $\sqrt{00^9}$ Ga416       Ga051       Ga053       Ga031 $\sqrt{00^9}$ Ga416       Ga053       Ga053 <td< th=""><th>GA086 GA086</th><th>GA</th></td<>	GA086 GA086	GA
GA001       GAUS       GAUS       GAUS       GAUS       GAUS         GA078       GA058       GA033       GA019       GA02         GA079       GA059       GA033       GA019       GA02         GA081       GA058       GA033       GA019       GA02         GA081       GA051       GA033       GA019       GA02         GA081       GA061       GA033       GA021       G402         GA082       GA063       GA041       GA021       G402         GA083       GA063       GA042       GA023       G402         GA083       GA063       GA043       GA023       G402         GA083       GA064       GA045       GA023       G402         GA084       GA065       GA045       GA024       G402         GA084       GA065       GA045       GA025 $e_0043$ GA08       GA065       GA045       GA025 $e_1006$ GA406       GA065       GA046       GA025 $e_1007$ GA408       GA066       GA046       GA023 $e_1004$ GA416       GA054       GA051 $e_1007$ $e_1005$ GA416 </th <th>2000</th> <th></th>	2000	
GA079       GA059       GA039       GA019       GA05         GA080       GA060       GA039       GA020 $G40_0$ GA081       GA061       GA021 $G40_0$ GA081       GA061       GA021 $G40_0$ GA083       GA063       GA041       GA021 $G40_0$ GA083       GA063       GA043       GA023 $G40_0$ GA083       GA063       GA043       GA023 $G40_0$ GA083       GA063       GA043       GA023 $G40_0$ GA083       GA063       GA044       GA023 $G40_0$ GA084       GA045       GA045       GA026 $G40_0$ GA084       GA045       GA045       GA026 $G40_0$ GA409       GA065       GA045       GA026 $G40_0$ GA410       GA066       GA040       GA023 $e_0^{10}0^{10}$ GA416       GA051       GA051       GA033 $e_1^{10}0^{10}$ GA416       GA053       GA053       G4033 $e_1^{10}0^{10}$ GA416       GA053       GA053       GA033 $e_1^{10}0^{10}$ GA416 </td <td>GA088</td> <td>GA088</td>	GA088	GA088
GA080       GA060       GA040 <sup>CO</sup> GA021 $G40_{00}$ GA081       GA061       GA041       GA021 $G40_{00}$ GA082       GA061       GA041       GA022 $G40_{00}$ GA083       GA063       GA043       GA023 $G40_{00}$ GA083       GA063       GA043       GA024 $G40_{00}$ GA083       GA063       GA043       GA024 $G40_{00}$ GA083       GA065       GA043       GA024 $G40_{00}$ GA083       GA065       GA045       GA025 $G40_{00}$ GA08       GA065       GA045       GA025 $G40_{00}$ GA409       GA065       GA046       GA026 $G40_{00}$ GA409       GA065       GA049       GA026 $G40_{00}$ GA410       GA066       GA049       GA021 $g40_{00}$ GA411       GA071       GA051       GA033 $g_{00}$ GA415       GA073       GA051       GA033 $g_{00}$ GA416       GA073       GA053       GA034 $g_{00}$ GA415       GA074       GA053 $g_{00}$	GA089	GA089
GA061       GA061       GA021       GA021       GA021       GA02         GA062       GA042       GA022 $G_{00}^{4}$ GA063       GA043       GA023 $G_{40}^{0}$ GA065       GA044       GA023 $G_{40}^{0}$ GA065       GA045       GA024 $G_{40}^{0}$ GA065       GA045       GA025 $G_{40}^{0}$ GA067       GA047       GA026 $G_{00}^{4}$ GA067       GA048       GA028 $V_{10}^{4}^{0}$ GA067       GA048       GA028 $G_{00}^{4}^{0}^{0}^{0}^{0}^{0}^{0}^{0}^{0}^{0}^{0$	GA090	16
GA062       GA042       GA042       GA022 $_{G}00^{4}$ GA063       GA043       GA023 $_{G}00^{4}$ GA064       GA044       GA024 $_{G}00^{4}$ GA065       GA045       GA025 $_{G}00^{4}$ GA065       GA045       GA025 $_{G}00^{4}$ GA065       GA045       GA025 $_{G}00^{4}$ GA067       GA046       GA026 $_{G}00^{4}$ GA067       GA048       GA028 $_{V}04^{9}$ GA067       GA048       GA028 $_{V}04^{9}$ GA068       GA049       GA028 $_{V}04^{9}$ GA050       GA049       GA029 $_{G}003$ GA071       GA051       GA031 $_{V}04^{9}$ GA073       GA053       GA033 $_{G}004^{9}$ GA074	3A091	GA109 GA109
GA063       GA043       GA023 $G_{400}$ GA064       GA044       GA024 $G_{400}$ GA065       GA045       GA025 $G_{004}$ GA066       GA046       GA026 $G_{000}$ GA066       GA046       GA026 $G_{000}$ GA066       GA046       GA026 $G_{000}$ GA067       GA047       GA026 $G_{000}$ GA068       GA049       GA028 $\gamma_{100}$ GA069       GA049       GA028 $\sigma_{100}$ GA069       GA049       GA028 $\sigma_{100}$ GA069       GA049       GA028 $\sigma_{100}$ GA071       GA050       GA031 $\sigma_{100}$ GA071       GA051       GA033 $\sigma_{100}$ GA072       GA052       GA033 $\sigma_{100}$ GA073       GA053       GA033 $\sigma_{100}$ GA074       GA053       GA033 $\sigma_{10}$ GA074       GA053       GA053 $\sigma_{10}$ GA074       GA053       GA053 $\sigma_{10}$ GA074       GA054       GA034 $\mu_{10}$ <	3A092	GA092
GA064       GA044       GA024       GA024       GA024         GA065       GA045       GA025 $G400^{0}$ GA066       GA047       GA026 $G00^{0}$ GA066       GA047       GA026 $G00^{0}$ GA067       GA048       GA028 $G00^{1}$ GA067       GA048       GA028 $G00^{1}$ GA069       GA049       GA028 $g00^{1}$ GA050       GA050       GA030 $g10^{1}$ GA070       GA051       GA030 $g10^{1}$ GA071       GA051       GA031 $g10^{1}$ GA073       GA053       GA053 $g10^{1}$ GA073       GA053       GA053 $g10^{1}$ GA074       GA053       GA053 $g10^{1}$	3A093	GA093
GA065       GA045       GA025 $g004^{5}$ GA066       GA046       GA026 $g004^{5}$ GA067       GA046       GA025 $g004^{5}$ GA067       GA048       GA028 $g004^{5}$ GA068       GA048       GA028 $g004^{5}$ GA069       GA049       GA028 $g004^{6}$ GA070       GA050       GA030 $g_{0049}^{6}$ GA071       GA051       GA031 $g_{1049}^{9}$ GA073       GA051       GA033 $g_{1049}^{9}$ GA073       GA053       GA033 $g_{1049}^{9}$ GA074       GA053       GA033 $g_{1049}^{9}$ GA074       GA053       GA034 $g_{10049}^{9}$ GA074       GA053       GA033 $g_{1049}^{9}$ GA074       GA053       GA033 $g_{10049}^{9}$	SA094	GA094
GA066       GA046       GA026       GA026         GA067       GA047       GA028       GA029         GA068       GA048       GA028 $_{10040}^{10}$ GA069       GA049       GA028 $_{10040}^{10}$ GA069       GA049       GA029 $_{21049}^{10}$ GA071       GA050       GA031 $_{10040}^{10}$ GA071       GA051       GA031 $_{91049}^{10}$ GA073       GA053       GA033 $_{91049}^{10}$ GA074       GA054       GA033 $_{91049}^{10}$ GA074       GA053       GA033 $_{91049}^{10}$ GA074       GA054       GA034 $_{10049}^{10}$ GA074       GA054       GA054 $_{10049}^{10}$	3A419	GA419
GA067       GA047       GA027 $G_{V047}^{0}$ GA068       GA048       GA028 $G_{V046}^{0}$ GA069       GA049 $G_{0010}^{-1}$ $G_{0030}^{-1}$ $G_{0040}^{-1}$ GA070       GA050       GA030 $G_{V046}^{-1}$ $G_{0031}^{-1}$ $g_{0049}^{-1}$ GA071       GA051       GA031 $g_{V049}^{-1}$ $G_{0033}^{-1}$ $g_{V049}^{-1}$ GA072       GA053       GA053       GA033 $g_{0049}^{-1}$ $g_{0049}^{-1}$ GA073       GA054       GA033 $g_{0049}^{-1}$ $g_{0073}^{-1}$ $g_{0073}^{-1}$ GA074       GA054       GA033 $g_{0033}^{-1}$ $g_{0073}^{-1}$ $g_{0073}^{-1}$ GA074       GA054       GA034 $g_{0073}^{-1}$ $g_{0073}^{-1}$ $g_{0073}^{-1}$	3A420	GA420
GA068       GA048       GA028 $_{V}0^{45}$ GA069       GA049       GA029 $_{V}0^{45}$ GA070       GA070       GA050       GA030 $_{V}0^{45}$ GA071       GA051       GA031 $_{V}0^{45}$ GA072       GA051       GA033 $_{9}0^{45}$ GA073       GA053       GA033 $_{9}0^{45}$ GA074       GA053       GA033 $_{9}0^{45}$ GA074       GA053       GA033 $_{9}0^{45}$ GA074       GA053       GA034 $_{10}0^{45}$	G/	G
GA069 $GA049 - C$ $GA029$ $GA029$ $C004^{6}$ GA070 $GA050$ $GA031$ $e_{V}00^{6}$ GA071 $GA051$ $GA031$ $e_{V}00^{6}$ GA072 $GA052$ $GA032$ $e_{V}00^{6}$ GA073 $GA053$ $GA032$ $e_{V}00^{6}$ GA074 $GA053$ $GA033$ $e_{V}00^{6}$ GA074 $GA054$ $GA034$ $L_{V}00^{6}$ GA074 $GA054$ $GA034$ $L_{V}00^{6}$	427	427
GA070 GA050 GA030 CA030 CA030 CA030 CA030 CA031 CA032 CA032 CA033 CA033 CA033 CA033 CA033 CA034		15
GA071       GA051       GA031 $_{P_{V}0V}^{P}$ GA072       GA052       GA033 $_{S_{V}0V}^{P}$ GA073       GA053       GA033 $_{S_{V}0V}^{P}$ GA074       GA054       GA034 $_{L}007$ GA074       GA054       GA034 $_{L}007$	SA418	GA418
GA072 = GA052 GA032 - GV0 <sup>45</sup> GA073 = GA053 GA033 - GV0 <sup>46</sup> - GA074 = GA054 - GA034 - LV0 <sup>46</sup> 11	SA424	GA42M
GA073 - GA053 GA033 - glov <sup>49</sup> - GA074 - GA054 - LVO <sup>49</sup> - 11	GA42	GA422
• GA074 • GA054 • GA034 • LVOV	5A423	GA431 - GA423
1	64424	
<u> </u>	- GRA25	GRA25 GROS
<u>+</u>	- GRAZ6	
	GA428	

## Lode Mining Claim Map of the **GA103** Lode Claim, attached to and made a part of the Location Notice

Map Scale: 1 ''' = 2000'

The Claim is located in: Section(s) 16, T7S, R18E, G&SRM, Pinal County, Arizona.

TIE: The Location Monument of this claim is approximately 5454 feet East and 9541 feet South from the NW corner of Section 8, T7S, R18E, G&SRM, Pinal County, Arizona. Witness Post for NW Corner is 60' For Witness Post for N Endline is 140' E. The claim is 1500' long x 180' wide.

Monuments are  $1-1/2" \times 1-1/2" \times 5'$  wood posts projecting at least four feet above the ground. Location monuments are generally set 50' inside the North or South endline along the center of each claim unless otherwise depicted.

w

D

w

When recorded return to: Kennecott Exploration Company 224 North 2200 West Salt Lake City, UT 84116 Attn: Land Department

### ARIZONA NOTICE OF LOCATION (LODE CLAIM)

NOTICE IS HEREBY GIVEN THAT KENNECOTT EXPLORATION COMPANY, whose mailing address is 224 North 2200 West, Salt Lake City, Utah 84116 by its undersigned officer, makes this location of the <u>GA104 Lode Mining Claim</u>, in Pinal County, Arizona.

The general course of the claim is from the North to South, and said claim is within the:QuarterSectionTownshipRangeSW167S18EG&SRM, Pinal County, Arizona.

This claim is 1500 feet in length and 600 feet in width. This Notice of Location is posted on the centerline of the claim. The claim runs from the location monument on which this notice is posted 1450 feet in a northerly direction to the North end line and 50 feet in a southerly direction to the South end line. The claim boundaries are marked by six monuments, one at each corner and one at the center of each endline. The location monument on which this notice is posted is situated within Section 16, Township 7S, Range 18E, Pinal County, Arizona, G&SRM, and is approximately 5810 feet East and 9540 feet South from the NW corner of Section 8, Township 7S, Range 18E, G&SRM, Pinal County, Arizona. Witness Post for SE Corner is 115' W.

The undersigned claims the ground as depicted on the map that is attached to a copy of this Notice of Location filed in the office of the County Recorder, Pinal County, Arizona.

The claim has been monumented in accordance with State and Federal law. Corner, end centers and location monuments are posts,  $1-1/2^{"} \times 1-1/2^{"} \times 5'$  projecting at least 4' above the ground.

Located, dated and posted on the ground the 8th day of November, 2015.

KENNECOTT EXPLORATION COMPANY

Z.

By: Erik Best, its Operating Officer

SUTA-	GAUR5	CA075	ecauta 8	GA035 •		CA4UU
G47 GA104	GA086	GA076	• GA056	GAO3	GA404	GA401
GA105	GA087	GA077	GA057	GAO3>	GA405	GA402
GA106	GA088	GA078	GA058	• GA038	GA018	G400
GA107	• GA089	GA079	GA059	• GA039	GA019	G400
GA108	060VD	GA080	GA060	GA0400	GA020	G400
CA109	• GA091	GA081	GA061	• GA041	GA021	6400
GA110	GA092	GA082	GA062	• GA042	GA022	GA005
GA111	GA093	GA083	GA063 •	• GA043	GA023	G400
GA112	GA094	GA084	GA064	• GA044	GA024	G400
GA433	GA419	GA407	GA065	• GA045	GA025	GA008
	GA420	GA408	GA066	• GA046	GA026	4009
	G	GA409	GA067	• GA047	GA027	GAON
	A427	GA410	GA068	• GA048	GA028	6A011 -
- 1	15	GA406	GA069	GA0491	GA029	GA012
	GA418	GA411	GA070	<ul> <li>GA050</li> </ul>	GA030	6A013 -
	GA424	GA412	GA071	<ul> <li>GA051</li> </ul>	<ul> <li>GA031</li> </ul>	GRONA.
GA430 •	GA422	GA413	GA072 •	<ul> <li>GA052</li> </ul>	GA032	GA015
GA431	GA423	GA414	GA073 •	<ul> <li>GA053</li> </ul>	GA033	6A016
Chan 88	St	GA415	GA074	<ul> <li>GA054</li> </ul>	- GA034	-PONT
GNOS	-GNA25 C	GA416				
GAU	GNA26 C	GA417				2
	GA428			4		
-	4		- - -	-		
		2				
			5			

### Lode Mining Claim Map of the **GA104** Lode Claim, attached to and made a part of the Location Notice

The Claim is located in: Section(s) 16, T7S, R18E, G&SRM, Pinal County, Arizona.

TIE: The Location Monument of this claim is approximately 5810 feet East and 9540 feet South from the NW corner of Section 8, T7S, R18E, G&SRM, Pinal County, Arizona. Witness Post for SE Corner is 115' W. The claim is 1500' long x 600' wide.

Monuments are  $1-1/2'' \ge 1-1/2'' \ge 5''$  wood posts projecting at least four feet above the ground. Exactly monuments are generally set 50' inside the North or South endline along the center of each claim otherwise depicted.

14

20 20

S

U W

0

When recorded return to: Kennecott Exploration Company 224 North 2200 West Salt Lake City, UT 84116 Attn: Land Department

### ARIZONA NOTICE OF LOCATION (LODE CLAIM)

NOTICE IS HEREBY GIVEN THAT KENNECOTT EXPLORATION COMPANY, whose mailing address is 224 North 2200 West, Salt Lake City, Utah 84116 by its undersigned officer, makes this location of the GA105 Lode Mining Claim, in Pinal County, Arizona.

T	ne general course	of the claim is f	rom the North to	South, and said claim	is within the:
	Quarter	Section	Township	Range	
	SW	16	<b>7S</b>	18E	
	G&SRM, Pir	nal County, Arizo	ona.		

This claim is 1500 feet in length and 600 feet in width. This Notice of Location is posted on the centerline of the claim. The claim runs from the location monument on which this notice is posted 1450 feet in a northerly direction to the North end line and 50 feet in a southerly direction to the South end line. The claim boundaries are marked by six monuments, one at each corner and one at the center of each endline. The location monument on which this notice is posted is situated within Section 16, Township 7S, Range 18E, Pinal County, Arizona, G&SRM, and is approximately 6377 feet East and 9540 feet South from the NW corner of Section 8, Township 7S, Range 18E, G&SRM, Pinal County, Arizona. Witness Post for NE Corner is 450' NW. Witness Post for SW Corner is 115' W. Witness Post for N Endline is 160' W.

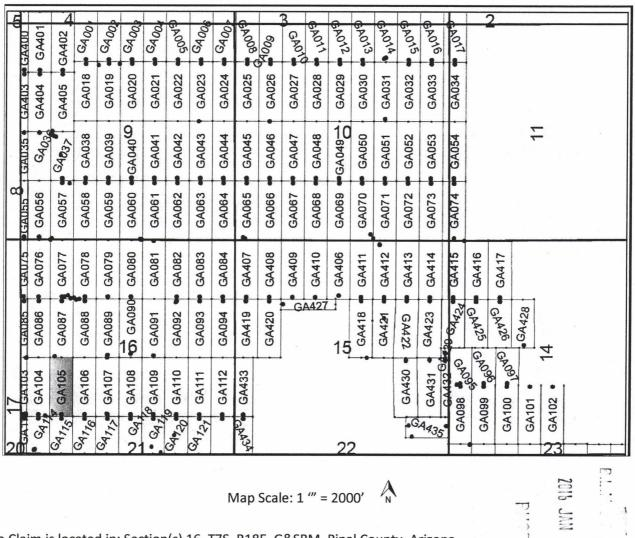
The undersigned claims the ground as depicted on the map that is attached to a copy of this Notice of Location filed in the office of the County Recorder, Pinal County, Arizona.

The claim has been monumented in accordance with State and Federal law. Corner, end centers and location monuments are posts, 1-1/2" x 1-1/2" x 5' projecting at least 4' above the ground.

Located, dated and posted on the ground the 8th day of November, 2015.

Z IS

By: Erik Best, its Operating Officer



Lode Mining Claim Map of the **GA105** Lode Claim, attached to and made a part of the Location Notice

The Claim is located in: Section(s) 16, T7S, R18E, G&SRM, Pinal County, Arizona.

TIE: The Location Monument of this claim is approximately 6377 feet East and 9540 feet South from the NW corner of Section 8, T7S, R18E, G&SRM, Pinal County, Arizona. Witness Post for NE Corneriis 450 NW. Witness Post for SW Corner is 115' W. Witness Post for N Endline is 160' W. The claim is 1500' long x 600 wide.

Monuments are  $1-1/2" \times 1-1/2" \times 5'$  wood posts projecting at least four feet above the ground. Location monuments are generally set 50' inside the North or South endline along the center of each claim unless otherwise depicted.

When recorded return to: Kennecott Exploration Company 224 North 2200 West Salt Lake City, UT 84116 Attn: Land Department

### ARIZONA NOTICE OF LOCATION (LODE CLAIM)

NOTICE IS HEREBY GIVEN THAT KENNECOTT EXPLORATION COMPANY, whose mailing address is 224 North 2200 West, Salt Lake City, Utah 84116 by its undersigned officer, makes this location of the <u>GA106 Lode Mining Claim</u>, in Pinal County, Arizona.

Quarter	Section	Township	Range
SW	16	75	18E

This claim is 1500 feet in length and 600 feet in width. This Notice of Location is posted on the centerline of the claim. The claim runs from the location monument on which this notice is posted 1450 feet in a northerly direction to the North end line and 50 feet in a southerly direction to the South end line. The claim boundaries are marked by six monuments, one at each corner and one at the center of each endline. The location monument on which this notice is posted is situated within Section 16, Township 7S, Range 18E, Pinal County, Arizona, G&SRM, and is approximately 6945 feet East and 9540 feet South from the NW corner of Section 8, Township 7S, Range 18E, G&SRM, Pinal County, Arizona. Witness Post for NE Corner is 270' E. Witness Post for NW Corner is 450' NW. Witness Post for N Endline is 560' E.

The undersigned claims the ground as depicted on the map that is attached to a copy of this Notice of Location filed in the office of the County Recorder, Pinal County, Arizona.

The claim has been monumented in accordance with State and Federal law. Corner, end centers and location monuments are posts,  $1-1/2'' \times 1-1/2'' \times 5'$  projecting at least 4' above the ground.

Located, dated and posted on the ground the 8th day of November, 2015.

KENNECOTT EXPLORATION COMPANY

E /Sra

By: Erik Best, its Operating Officer

U

C UU	GA401	• GA402	6400	6400	G400	G400	COONS	G400	G400	GAOOD	900b	C GAO	GAOTI	6A012	64013	GAONA	GAOIS	64016	C.NOTI		2			
GA403 000	-1-	GA405 + C	GA018	GA019	GA020	GA021	GA022	GA023	GA024	GA025	GA026	GA027	GA028	GA029	GA030	GA031	GA032	GA033	GA034	_				
1 GA035 +	G403	GA03>	GA038	GA039	GA0400	GA041	• GA042	• GA043	• GA044	• GA045	• GA046	• GA047	GA048	-GA049-	GA050	GA051	GA052	GA053	GA054			4		
<b>EGAUPP</b>	- GA056	GA057	GA058	GA059	GA060	GA061	GA062	GA063	GA064 •	GA065	GA066	GA067	GA068	GA069	GA070	GA071	GA072	GA073	GA074					
570AD	GA076	GA077	GA078	• GA079	GA080	GA081	• GA082	• GA083	• GA084	GA407	GA408	GA409	GA410	GA406	GA411	GA412 •	GA413	GA414	GA415	GA416	GA417			
CRUED	GA086	GA087	GA088	GA089	060Y0	• GA091	GA092	GA093	GA094	GA419	GA420	G/	427	15	GA418	GA421	GA422	GA423		- GNA25	- GNA26	•GA428	<del>\</del>	
	CA104	GA105	GA106	GA107	GA108	<sup>6</sup> GA109	GA110	-		GA433				•			GA430 •	GA431	GPU- 86	GA099 .0049		•	02 • 14	
	5	5115	91/10	<11/200	8 21	CA ZO	02/40	421 12		ACA				22			-G,	435	GAI	GA	GA100	GA101	C GA102	 

Lode Mining Claim Map of the **GA106** Lode Claim, attached to and made a part of the Location Notice

Map Scale: 1 ''' = 2000'

The Claim is located in: Section(s) 16, T7S, R18E, G&SRM, Pinal County, Arizona.

TIE: The Location Monument of this claim is approximately 6945 feet East and 9540 feet South from the NW corner of Section 8, T7S, R18E, G&SRM, Pinal County, Arizona. Witness Post for NE Corner is 270' E. Witness Post for NW Corner is 450' NW. Witness Post for N Endline is 560' E. The claim is 1500' long x 600' wide.

Monuments are  $1-1/2'' \times 1-1/2'' \times 5'$  wood posts projecting at least four feet above the ground. Location monuments are generally set 50' inside the North or South endline along the center of each claim unless otherwise depicted.

1 1

60 8 9

When recorded return to: Kennecott Exploration Company 224 North 2200 West Salt Lake City, UT 84116 Attn: Land Department

### ARIZONA NOTICE OF LOCATION (LODE CLAIM)

NOTICE IS HEREBY GIVEN THAT KENNECOTT EXPLORATION COMPANY, whose mailing address is 224 North 2200 West, Salt Lake City, Utah 84116 by its undersigned officer, makes this location of the <u>GA107 Lode Mining Claim</u>, in Pinal County, Arizona.

The general course of the claim is from the North to South, and said claim is within the:QuarterSectionTownshipRangeSW167S18EG&SRM, Pinal County, Arizona.

This claim is 1500 feet in length and 600 feet in width. This Notice of Location is posted on the centerline of the claim. The claim runs from the location monument on which this notice is posted 1450 feet in a northerly direction to the North end line and 50 feet in a southerly direction to the South end line. The claim boundaries are marked by six monuments, one at each corner and one at the center of each endline. The location monument on which this notice is posted is situated within Section 16, Township 7S, Range 18E, Pinal County, Arizona, G&SRM, and is approximately 7512 feet East and 9540 feet South from the NW corner of Section 8, Township 7S, Range 18E, G&SRM, Pinal County, Arizona. Witness Post for NW Corner is 270' E. Witness Post for S Endline is 60' NW.

The undersigned claims the ground as depicted on the map that is attached to a copy of this Notice of Location filed in the office of the County Recorder, Pinal County, Arizona.

The claim has been monumented in accordance with State and Federal law. Corner, end centers and location monuments are posts,  $1-1/2^{"} \times 1-1/2^{"} \times 5^{'}$  projecting at least 4' above the ground.

Located, dated and posted on the ground the 8th day of November, 2015.

E B.

By: Erik Best, its Operating Officer

	GA056       GA057       GA058       GA058       GA058       GA061       GA061       GA062       GA063       GA064       GA065       GA066		GA404 GA404 GA405 GA405 GA405 GA018 GA018 GA019 GA020 GA021 GA021 GA022 GA022 GA022 GA022 GA022 GA023 GA025 GA028	GA401 GA402 GA402 GA402 G400 G400 G400 G400 G400 G400 G400 G
GA105 GA087 GA106 GA089 GA107 GA089 GA107 GA089 GA109 GA091 GA110 GA093 GA111 GA093 GA112 GA093 GA112 GA094 GA123 GA13 GA133 GA19 GA133 GA19 GA18 GA18 GA18 GA13 GA13 GA13 GA13 GA13 GA13 GA13 GA13	GA057 GA058 GA059 GA060 GA061 GA062 GA063 GA063 GA065 GA065 GA065 GA065 GA065 GA065 GA066	S4035 G4038 GA039 GA041 GA041 GA043 GA043 GA043 GA045 GA045 GA045 GA045 GA045	GA405 GA405 GA018 GA019 GA019 GA020 GA021 GA021 GA021 GA022 GA023 GA023 GA023 GA023 GA024 GA025 GA028	6402 6400 6400 6400 6400 6400 6400 6400
GA106 GA088 GA107 GA089 GA109 GA091 GA110 GA092 GA111 GA093 GA112 GA093 GA112 GA093 GA112 GA094 GA112 GA094 GA133 GA19 GA430 GA430 GA431 GA431 GA431 GA431 GA433 GA431 GA433 GA431 GA433	GA058 GA059 GA060 GA061 GA061 GA062 GA063 GA064 GA065 GA065 GA065 GA066 GA066 GA066	GA038 GA039 GA040 GA041 GA042 GA043 GA043 GA045 GA045 GA045 GA045 GA045	GA018 GA019 GA020 GA021 GA023 GA028 GA028 GA028 GA028	6400 6400 6400 6400 6400 6400 6400 6400
GA107 GA089 GA108 01 GA081 GA110 GA091 GA111 GA093 GA112 GA094 GA112 GA094 GA112 GA094 GA133 GA19 GA433 GA19 GA430 GA430 GA431 GA431 GA431 GA433 GA431 GA433 GA430 GA431 GA433 GA433 GA430 GA431 GA433 GA433 GA433 GA433 GA430 GA433 GA3 GA433 GA3 GA3 GA3 GA3 GA3 GA3 GA3 GA3 GA3 G	GA059 GA060 GA061 GA063 GA063 GA063 GA065 GA065 GA066 GA066 GA066 GA066	GA039 3A040 00 GA041 GA042 GA043 GA045 GA045 GA045 GA045 GA045	GA019 GA020 GA021 GA023 GA028 GA028 GA028 GA028	6400 6400 6400 6400 6400 6400 6400 6400
GA108 0 GA090 GA110 GA092 GA111 GA093 GA111 GA093 GA112 GA094 GA112 GA094 GA133 GA19 GA433 GA419 GA430 GA431 GA431 GA431 GA431 GA433 GA431 GA433 GA431 GA433 GA433	GA060 GA061 GA062 GA063 GA064 GA065 GA065 GA065 GA065 GA066 GA066	3A040 0 3A040 0 6A041 6A042 6A043 6A043 6A043 6A045 6A045 6A045 6A045 6A045 6A046 6A045 6A046 6A066 6A046 6A06 6A0	GA020 GA021 GA023 GA023 GA028 GA028 GA028	6400 6400 6400 6400 6400 6400 6400 6400
Ga110 Ga091 Ga111 Ga093 Ga111 Ga093 Ga112 Ga094 Ga419 Ga433 Ga419 Ga420 Ga420 Ga431 Ga431 Ga431 Ga431 Ga431 Ga431 Ga433		GA041 GA042 GA043 GA044 GA045 GA045 GA045 GA046 GA046	GA021 GA022 GA023 GA024 GA025 GA027 GA028	6400 6400 6400 6400 6400 6400 6400 6400
Ga110 Ga092 Ga112 Ga093 Ga112 Ga094 Ga112 Ga094 Ga419 Ga419 Ga430 Ga430 Ga430 Ga430 Ga431 Ga431 Ga430 Ga430 Ga430 Ga430 Ga430 Ga430 Ga430 Ga430 Ga430 Ga430 Ga430 Ga430 Ga430 Ga430 Ga431 Ga433 Ga420 Ga70 Ga70 Ga70 Ga70 Ga70 Ga70 Ga70 Ga7		GA042 GA043 GA044 GA045 GA045 GA045 GA047 GA047	GA022 GA023 GA024 GA025 GA025 GA027 GA028	60049 6400 6400 6400 6400 9004 9004 9004
GA111 GA093 GA112 GA094 GA133 GA112 GA094 GA133 GA119 GA419 GA433 GA419 GA420 GA420 GA430 GA431 GA421 GA423 GA431 GA423 GA423 GA431 GA423 GA423 GA433 GA431 GA433		GA043 GA044 GA045 GA046 GA046 GA047	GA023 GA024 GA025 GA025 GA028	6400 6400 80049 80049 91049
GA112 GA094 GA433 GA419 GA420 GA420 GA420 GA430 GA430 GA431 GA431 GA431 GA431 GA431 GA433 GA431 GA433		GA044 GA045 GA046 GA046 GA047	GA024 GA025 GA026 GA028 GA028	6400 80049 91049
GA433 GA419 GA420 GA420 GA430 GA430 GA430 GA430 GA430 GA430 GA430 GA430 GA430 GA430 GA430 GA430 GA430 GA430 GA430 GA420 GA430 GA40 GA430 GA430 GA430 GA430 GA GA GA430 GA GA GA GA GA GA GA GA GA GA GA GA GA		GA045 GA046 GA047	GA025 GA026 GA027 GA028	GAOTO GAOTO BOOD
GA427 GA427 BIAPS CA430 CA40 CA430 C		GA046 GA047	GA026 GA027 GA028	GAOID
GA427 GA427 GA421 GA431 GA431 GA431 GA431 GA431 GA431 GA431 GA433 GA4 GAA33 GA		GA047	GA027 GA028	GAON
GA431 GA431 GA431 GA431 GA433 GA43 GA GA GA433 GA GA GA GA GA GA GA GA GA GA GA GA GA			GA028	Sho. 1
64429 64429 64429 64421 64430 64423 64423 64423		GA048	>>>>>>>>>>>>>>>>>>>>>>>>>>>>>>>>>>>>>>>	
GA418 GA420 GA420 GA430 GA431 GA423 GA431 GA423	GA069	GA0491	GA029	6A012
GA421 GA421 GA421 GA421 GA430 CA430 GA423 GA423 GA423 CA432 GA423 CA432 GA423 CA432 GA423 CA432 GA43 CA432 GA43 CA432 GA43 CA432 GA43 CA433 CA432 GA43 CA433 CA33 CA	GA070	GA050	GA030	6A013
GA430 • 72779 • GA431 • GA423 • CA432 <sup>G4450</sup> S442 •	GA071	GA051	• GA031	GAO14.
GA431 GA423 GA423 GA423	GA072 -	GA052	GA032	GA015
CANTO CARA	GA073	GA053	GA033	6A016
1024	- GA074 -	GA054	GA034	-N017
-00				
GAUS .				
GA101 • 14		÷		
G GA102 •				

Lode Mining Claim Map of the **GA107** Lode Claim, attached to and made a part of the Location Notice

Map Scale: 1 ''' = 2000'

The Claim is located in: Section(s) 16, T7S, R18E, G&SRM, Pinal County, Arizona.

TIE: The Location Monument of this claim is approximately 7512 feet East and 9540 feet South from the NW corner of Section 8, T7S, R18E, G&SRM, Pinal County, Arizona. Witness Post for NW Corner is 270 E. Witness Post for S Endline is 60' NW. The claim is 1500' long x 600' wide.

Monuments are  $1-1/2'' \ge 1-1/2'' \ge 50'$  wood posts projecting at least four feet above the ground. Location monuments are generally set 50' inside the North or South endline along the center of each claim unless otherwise depicted.

UT

MC436078

S

U

w

0

. 4

When recorded return to: Kennecott Exploration Company 224 North 2200 West Salt Lake City, UT 84116 Attn: Land Department

### ARIZONA NOTICE OF LOCATION (LODE CLAIM)

NOTICE IS HEREBY GIVEN THAT KENNECOTT EXPLORATION COMPANY, whose mailing address is 224 North 2200 West, Salt Lake City, Utah 84116 by its undersigned officer, makes this location of the <u>GA108 Lode Mining Claim</u>, in Pinal County, Arizona.

The general course of the claim is from the North to South, and said claim is within the:QuarterSectionTownshipRangeSE167S18ESW167S18EG&SRM, Pinal County, Arizona.Section18E

This claim is 1500 feet in length and 600 feet in width. This Notice of Location is posted on the centerline of the claim. The claim runs from the location monument on which this notice is posted 1450 feet in a northerly direction to the North end line and 50 feet in a southerly direction to the South end line. The claim boundaries are marked by six monuments, one at each corner and one at the center of each endline. The location monument on which this notice is posted is situated within Section 16, Township 7S, Range 18E, Pinal County, Arizona, G&SRM, and is approximately 8080 feet East and 9540 feet South from the NW corner of Section 8, Township 7S, Range 18E, G&SRM, Pinal County, Arizona. Witness Post for S Endline is 30' N.

The undersigned claims the ground as depicted on the map that is attached to a copy of this Notice of Location filed in the office of the County Recorder, Pinal County, Arizona.

The claim has been monumented in accordance with State and Federal law. Corner, end centers and location monuments are posts, 1-1/2" x 1-1/2" x 5' projecting at least 4' above the ground.

Located, dated and posted on the ground the 8th day of November, 2015.

EB-

By: Erik Best, its Operating Officer

5	GA401	GA402		G400	G400	GA00	GAOOS	G400	G400+	GAOOD	4003	m GAON	GAOTI	GAON'2	GAOTO	GAOTA	GROAD	GAOIG	C.NOTI		2				
			GA018	GA019	GA020	GA021 -	GA022 -	GA023	GA024	GA025	GA026	GA027	GA028	GA029	GA030 +	GA031	GA032 +	GA033 🕈 9	GA034 -						
1-01/35	GAD.	GA03>	• GA038	• GA039	GA0400	• GA041	• GA042	• GA043	• GA044	• GA045	GA046	• GA047	GA048	GA0491	GA050	GA051 -	GA052	GA053	GA054				<u>,                                     </u>		
8 ATTAN 8	• GA056	GA057	GA058	GA059	GA060	GA061	GA062	GA063	GA064 -	GA065	GA066	GA067	GA068	GA069	GA070	GA071	GA072	GA073	GA074						
11401/b	GA076	GA077	GA078	<ul> <li>GA079</li> </ul>	• GA080	GA081	• GA082	• GA083	• GA084	• GA407	GA408	GA409	GA410	GA406	GA411	GA412 •	GA413	GA414	GA415	GA416	GA417				
	GA086	GA087	GA088	GA089	060A0	• GA091	GA092	GA093	GA094	GA419	GA420	G	427	15	GA418	GA421	GA422	GA423	98 ANYO CHA22	- GRA25			4		
SATU3	GA104	GA105	GA106	GA107	GA108	<sup>6</sup> GA109	GA110	-	1 1 1 1 1 1 1 1 1 1 1 1 1 1 1 1 1 1 1	• GA433					•	•	GA430 -			GN09 660			02 • 14		
	S47	CATTS	64176	CA17>	े ठ २1	Sq 10	02× 43	42/ 20	•	ASA	1			22		L.	G,	1435	GA098	. GA099	- GA100	GA101	C GA102	1	1

Lode Mining Claim Map of the **GA108** Lode Claim, attached to and made a part of the Location Notice

Map Scale: 1 ''' = 2000'

The Claim is located in: Section(s) 16, T7S, R18E, G&SRM, Pinal County, Arizona.

TIE: The Location Monument of this claim is approximately 8080 feet East and 9540 feet South from the NW corner of Section 8, T7S, R18E, G&SRM, Pinal County, Arizona. Witness Post for S Endline is 30' N. The claim is 1500' long x 600' wide.

Monuments are  $1-1/2'' \ge 1-1/2'' \ge 5''$  wood posts projecting at least four feet above the ground. Location monuments are generally set 50' inside the North or South endline along the center of each claim unless otherwise depicted.

UT

J U U

 $\bigcirc$ 

1

When recorded return to: Kennecott Exploration Company 224 North 2200 West Salt Lake City, UT 84116 Attn: Land Department

### ARIZONA NOTICE OF LOCATION (LODE CLAIM)

NOTICE IS HEREBY GIVEN THAT KENNECOTT EXPLORATION COMPANY, whose mailing address is 224 North 2200 West, Salt Lake City, Utah 84116 by its undersigned officer, makes this location of the <u>GA109 Lode Mining Claim</u>, in Pinal County, Arizona.

The general course of the claim is from the North to South, and said claim is within the:QuarterSectionTownshipRangeSE167S18EG&SRM, Pinal County, Arizona.

This claim is 1500 feet in length and 600 feet in width. This Notice of Location is posted on the centerline of the claim. The claim runs from the location monument on which this notice is posted 1450 feet in a northerly direction to the North end line and 50 feet in a southerly direction to the South end line. The claim boundaries are marked by six monuments, one at each corner and one at the center of each endline. The location monument on which this notice is posted is situated within Section 16, Township 7S, Range 18E, Pinal County, Arizona, G&SRM, and is approximately 8648 feet East and 9540 feet South from the NW corner of Section 8, Township 7S, Range 18E, G&SRM, Pinal County, Arizona.

The undersigned claims the ground as depicted on the map that is attached to a copy of this Notice of Location filed in the office of the County Recorder, Pinal County, Arizona.

The claim has been monumented in accordance with State and Federal law. Corner, end centers and location monuments are posts, 1-1/2" x 1-1/2" x 5' projecting at least 4' above the ground.

Located, dated and posted on the ground the 8th day of November, 2015.

By: Erik Best, its Operating Officer

	GA401	• GA402	6400	G400	G400	6400	GAOOS	G400	G400	GAOOB	600	GAON.	GAO11	GA012	GAONS	GRO14.	GAOIS	64016	C-A011		2			
GA403 ••		GA405 -	GA018	GA019	- GA020	GA021	GA022	GA023	GA024	GA025	GA026	GA027	GA028	GA029	GA030	GA031	GA032	GA033	GA034					
1 GAU35 +	G402	G403>	• GA038	• GA039	-GA0400	• GA041	• GA042	• GA043	• GA044	• GA045	GA046	GA047	GA048	GA0491	GA050	GA051	GA052	GA053	GA054 ·			*	=	
	• GA056	GA057	GA058	GA059	GA060	GA061 -	GA062 •	GA063	GA064	GA065	GA066	GA067	GA068	GA069	GA070	GA071	GA072 -	GA073	GA074					
54075	GA076	GA077	GA078	• GA079	• GA080	GA081	• GA082	• GA083	• GA084	• GA407	GA408	GA409	GA410	GA406	GA411	GA412 •	GA413	GA414	GA415	GA416	GA417	_		
CRURD	GA086	GA087	GA088	GA089	06090	• GA091	GA092	GA093	GA094	GA419	GA420	GA	427	15	GA418	GA421	• GA422	GA431 • GA423 •	1424	GNA25	- GNA26	•GA428	<del></del>	
Ц.	GA104	GA105	GA106	GA107	C G4 GA108	<sup>6</sup> GA109	GA110			GA433	***********			-			GA430 •	GA431 -	GN0- 86	GN090 66			02 . 14	
TAPE	S.	5115	9/160	1/100	र्छ 21	CAZ	2440	12/22		A3A				22		L	GA	435	GA098	GA099	GA100	GA101	C GA102	 

Lode Mining Claim Map of the **GA109** Lode Claim, attached to and made a part of the Location Notice

Map Scale: 1 ''' = 2000'

The Claim is located in: Section(s) 16, T7S, R18E, G&SRM, Pinal County, Arizona.

TIE: The Location Monument of this claim is approximately 8648 feet East and 9540 feet South from the NW corner of Section 8, T7S, R18E, G&SRM, Pinal County, Arizona. The claim is 1500' long x 600' wide

Monuments are  $1-1/2'' \ge 1-1/2'' \ge 5''$  wood posts projecting at least four feet above the ground. Location monuments are generally set 50' inside the North or South endline along the center of each claim unless otherwise depicted.

2016 JAN 15

AMC436080

When recorded return to: Kennecott Exploration Company 224 North 2200 West Salt Lake City, UT 84116 Attn: Land Department

### ARIZONA NOTICE OF LOCATION (LODE CLAIM)

NOTICE IS HEREBY GIVEN THAT KENNECOTT EXPLORATION COMPANY, whose mailing address is 224 North 2200 West, Salt Lake City, Utah 84116 by its undersigned officer, makes this location of the <u>GA110 Lode Mining Claim</u>, in Pinal County, Arizona.

The general course of the claim is from the North to South, and said claim is within the:QuarterSectionTownshipRangeSE167S18EG&SRM, Pinal County, Arizona.

This claim is 1500 feet in length and 600 feet in width. This Notice of Location is posted on the centerline of the claim. The claim runs from the location monument on which this notice is posted 1450 feet in a northerly direction to the North end line and 50 feet in a southerly direction to the South end line. The claim boundaries are marked by six monuments, one at each corner and one at the center of each endline. The location monument on which this notice is posted is situated within Section 16, Township 7S, Range 18E, Pinal County, Arizona, G&SRM, and is approximately 9215 feet East and 9540 feet South from the NW corner of Section 8, Township 7S, Range 18E, G&SRM, Pinal County, Arizona. Witness Post for S Endline is 30' N.

The undersigned claims the ground as depicted on the map that is attached to a copy of this Notice of Location filed in the office of the County Recorder, Pinal County, Arizona.

The claim has been monumented in accordance with State and Federal law. Corner, end centers and location monuments are posts, 1-1/2" x 1-1/2" x 5' projecting at least 4' above the ground.

Located, dated and posted on the ground the 8th day of November, 2015.

By: Erik Best, its Operating Officer

A		4			1~		0	6				B		0		0		6	1	1	2					
0 (1741)	GA401	GA402	- G400	G400	- G400	- G400	GA005	- GA00	- GA00	GA008	6000	GAON	GA011	GA012 -	GA013	GAO14.	GA015 -	64016	-N011							
(5A4U3 e		GA405	GA018	GA019	GA020	GA021	GA022	GA023	GA024	GA025	GA026	GA027	GA028	GA029	GA030	<ul> <li>GA031</li> </ul>	GA032	GA033	GA034							
GA035 +		G403>	GA038	GA039	GA0400	GA041	GA042	GA043	GA044	GA045	GA046	GA047	GA048	-GA049-	GA050	GA051	GA052	GA053	GA054			~	_			
etatinh +	-	GA057	GA058	GA059	GA060	GA061	GA062	GA063	GA064	GA065	GA066	GA067	GA068	GA069	GA070	GA071	GA072	GA073	GA074							
(3AU/5		GA077	GA078	GA079	GA080	GA081	GA082	GA083	GA084	GA407	GA408	GA409	GA410	GA406	GA411	GA412	GA413	GA414	GA415	GA416	GA417					
LEAURD &	GA086	GA087	GA088	GA089	060A0	GA091	GA092	GA093	GA094	GA419	GA420	G	A427	15	GA418	GA421	GA422	GA423	9	- GNA25 (	- GRA26 (	GA428	14			
7	0	GA105	GA106	GA107	3A108	GA109	GA110	GA111	GA112	GA433							GA430 -	GA431	CPCC	Seo -			I • 1			
20	CA7	GATTS S	G4776	G477>	32	Cq 7	C4720	C4127	•	ACAA3A				22	2	1	G	A <sub>435</sub>	GA098	GA099	GA100	GA101	C GA102			
																Δ									P.L.	
									Ma	ap S	cale	:1"	" = 2	2000	)'	N								9116		

Lode Mining Claim Map of the **GA110** Lode Claim, attached to and made a part of the Location Notice

The Claim is located in: Section(s) 16, T7S, R18E, G&SRM, Pinal County, Arizona.

TIE: The Location Monument of this claim is approximately 9215 feet East and 9540 feet South from the NW corner of Section 8, T7S, R18E, G&SRM, Pinal County, Arizona. Witness Post for S Endline is 30' N. The claim is 1500' long x 600' wide.

Monuments are  $1-1/2" \times 1-1/2" \times 5'$  wood posts projecting at least four feet above the ground. Location monuments are generally set 50' inside the North or South endline along the center of each claim unless otherwise depicted.

When recorded return to: Kennecott Exploration Company 224 North 2200 West Salt Lake City, UT 84116 Attn: Land Department

### ARIZONA NOTICE OF LOCATION (LODE CLAIM)

NOTICE IS HEREBY GIVEN THAT KENNECOTT EXPLORATION COMPANY, whose mailing address is 224 North 2200 West, Salt Lake City, Utah 84116 by its undersigned officer, makes this location of the GA111 Lode Mining Claim, in Pinal County, Arizona. The general course of the claim is from the North to South, and said claim is within the: G&SRM, Pinal County, Arizona. **7**S 18E

This claim is 1500 feet in length and 600 feet in width. This Notice of Location is posted on the centerline of the claim. The claim runs from the location monument on which this notice is posted 1450 feet in a northerly direction to the North end line and 50 feet in a southerly direction to the South end line. The claim boundaries are marked by six monuments, one at each corner and one at the center of each endline. The location monument on which this notice is posted is situated within Section 16, Township 7S, Range 18E, Pinal County, Arizona, G&SRM, and is approximately 9783 feet East and 9540 feet South from the NW corner of Section 8, Township 7S, Range 18E, G&SRM, Pinal County, Arizona.

The undersigned claims the ground as depicted on the map that is attached to a copy of this Notice of Location filed in the office of the County Recorder, Pinal County, Arizona. The claim has been monumented in accordance with State and Federal law. Corner, end centers and location monuments are posts, 1-1/2" x 1-1/2" x 5' projecting at least 4' above the

10

S

T

w

CL

. 4

D 1995 0

00

Located, dated and posted on the ground the 8th day of November, 2015.

KENNECOTT EXPLORATION COMPANY

EB.

By: Erik Best, its Operating Officer

		TITLE	GA401	GA402	400	6400°	3400	00	540 C	GADO CADO	GAUN		B	GR	GP	GP	GP	6	G	-		2			7
		GAADA -		0 -	8	-					++	Q.	-	GA028					GA033	++8	2017 1 100				
	8	1.	GAm.	. 8	- 8		GA041	GA042	GA043	GA044	• GA045	GA046	• GA047	GA048	GA0491	GA050	GA051	GA052	GA053	GA054 - (	-		1		
	10 A 11 5 5		GA057	-		GA060	GA061	GA062	GA063	GA064	GA065	GA066	GA067	GA068	GA069	GA070	GA071 -	GA072 -	GA073 -	GA074 -					
	e GAU75	GA076	GA077	GA078			GA081	GA082	GA083	GA084	GA407	GA408	GA409	GA410	GA406	GA411	GA412	GA413	GA414	GA415	GA416	GA417			
	CRUES	GA086	GA087	GA088	GA089	060A0	GA091	GA092	GA093	GA094	GA419	GA420	GA	427			•		- 1		GAA25				
-		-	GA105	GA106	GA107	GA108	A 0.	. 123	100	GA433	1				15	-	-	•	4431	GA09	GA096	160%	1.	I	
20		8 3	211S	9/10	<11 kg	8 21	0410	0.720	12/L	GNAST					22		1	GA		GA098	GA099	GA101	C GA102		

Lode Mining Claim Map of the **GA111** Lode Claim, attached to and made a part of the Location Notice

Map Scale: 1 ''' = 2000'

The Claim is located in: Section(s) 16, T7S, R18E, G&SRM, Pinal County, Arizona.

TIE: The Location Monument of this claim is approximately 9783 feet East and 9540 feet South from the NW corner of Section 8, T7S, R18E, G&SRM, Pinal County, Arizona. The claim is 1500' long x 600' wide.

Monuments are  $1-1/2'' \ge 1-1/2'' \ge 5''$  wood posts projecting at least four feet above the ground. Location monuments are generally set 50' inside the North or South endline along the center of each claim unless otherwise depicted.

AMC436082

When recorded return to: Kennecott Exploration Company 224 North 2200 West Salt Lake City, UT 84116 Attn: Land Department

### ARIZONA NOTICE OF LOCATION (LODE CLAIM)

NOTICE IS HEREBY GIVEN THAT KENNECOTT EXPLORATION COMPANY, whose mailing address is 224 North 2200 West, Salt Lake City, Utah 84116 by its undersigned officer, makes this location of the <u>GA112 Lode Mining Claim</u>, in Pinal County, Arizona.

The general course of the claim is from the North to South, and said claim is within the:QuarterSectionTownshipRangeSE167S18EG&SRM, Pinal County, Arizona.

This claim is 1500 feet in length and 600 feet in width. This Notice of Location is posted on the centerline of the claim. The claim runs from the location monument on which this notice is posted 1450 feet in a northerly direction to the North end line and 50 feet in a southerly direction to the South end line. The claim boundaries are marked by six monuments, one at each corner and one at the center of each endline. The location monument on which this notice is posted within Section 16, Township 7S, Range 18E, Pinal County, Arizona, G&SRM, and is approximately 10350 feet East and 9540 feet South from the NW corner of Section 8, Township 7S, Range 18E, G&SRM, Pinal County, Arizona.

The undersigned claims the ground as depicted on the map that is attached to a copy of this Notice of Location filed in the office of the County Recorder, Pinal County, Arizona.

The claim has been monumented in accordance with State and Federal law. Corner, end centers and location monuments are posts,  $1-1/2^{"} \times 1-1/2^{"} \times 5^{'}$  projecting at least 4' above the ground.

Located, dated and posted on the ground the 8th day of November, 2015.

By: Erik Best, its Operating Officer

ū U 1 1 ų 2

$ \begin{array}{c ccccccccccccccccccccccccccccccccccc$	5	GA4UU	GA401	GA402	- G400		-	+8	GAUUT	Gaon	GAON	GAOUO	900g	R GAN	GAOT	ChO1-	GLOND	GAOTA	GROND	GAOTO	AU	241	2				
GA103       GA085       GA075       GA055       GA056       GA051       GA051 <t< td=""><td>CUL VEL</td><td>1</td><td></td><td>GA405 •</td><td>GA018</td><td>GA019</td><td>-</td><td>GA021</td><td>GA022</td><td>GA023</td><td>GA024</td><td></td><td>1</td><td></td><td>GA028</td><td>GA029</td><td>GA030</td><td>GA031</td><td>GA032</td><td>GA033</td><td>GA034</td><td></td><td></td><td></td><td>l.</td><td></td><td></td></t<>	CUL VEL	1		GA405 •	GA018	GA019	-	GA021	GA022	GA023	GA024		1		GA028	GA029	GA030	GA031	GA032	GA033	GA034				l.		
CAULA       CAUCA       CAUCA <t< td=""><td>1 (54035.4</td><td></td><td>20103</td><td>103&gt;</td><td>GA038</td><td>• GA039</td><td>•GA040</td><td>• GA041</td><td>• GA042</td><td>GA043</td><td>GA044</td><td>GA045</td><td>GA046</td><td>GA047</td><td>GA048</td><td>GA0491</td><td>GA050</td><td>GA051</td><td>GA052</td><td>GA053</td><td>GA054 -</td><td></td><td></td><td></td><td>7</td><td></td><td></td></t<>	1 (54035.4		20103	103>	GA038	• GA039	•GA040	• GA041	• GA042	GA043	GA044	GA045	GA046	GA047	GA048	GA0491	GA050	GA051	GA052	GA053	GA054 -				7		
GA104     GA104     GA086       GA104     GA086     GA086       GA105     GA086     GA088       GA107     GA086     GA088       GA107     GA088     GA089       GA107     GA088     GA089       GA107     GA089     GA090       GA110     GA091     G       GA111     GA093     G       GA112     GA093     G       GA111     GA093     G       GA112     GA093     G       GA112     GA093     G       GA112     GA093     G       GA112     GA093     G       GA111     GA093     G       GA112     GA033     G       GA113     GA421     G       GA421     G     G       GA421     GA423     G       GA421     GA423     G       GA423     GA423     G       GA423     GA423     G       GA421     GA423     G       GA423     GA423     G       GA433     GA423     G       GA433     GA423     G       GA433     G     G       GA423     G     G       GA423     G     G		• GA056		1 curs	GA058	GA059	GA060	GA061	GA062	GA063	GA064	GA065	GA066	GA067 -	GA068	-	-	GA071 -	GA072 -	GA073 -	8						
GA104     GA105     GA086       GA105     GA05     GA086       GA107     GA086     GA089       GA107     GA080     GA089       GA107     GA080     GA089       GA110     GA091     GA091       GA111     GA093     GA419       GA111     GA093     GA419       GA111     GA093     GA418       GA111     GA093     GA420       GA431     GA421     GA421       GA431     GA423     GA423       GA433     GA424     GA423       GA433     GA423     GA423       GA433     GA423     GA423       GA433	- GAU/5	GA076	1	- 14	GA078			GA081	GA082	GA083	GA084	GA407	GA408	GA409	GA410	GA406	GA411	GA412	GA413	GA414	GA415	GA416	3A417				
GA104 GA105 GA105 GA107 GA107 GA109 GA110 GA110 GA110 GA110 GA130 GA130 GA130 GA130 GA130 GA130 GA130 GA130 GA130 GA130 GA130 GA130 GA109 GA10 GA10 GA10 GA10 GA112 GA10 GA10 GA12 GA10 GA12 GA10 GA12 GA10 GA10 GA12 GA10 GA12 GA10 GA12 GA10 GA12 GA10 GA12 GA10 GA10 GA10 GA10 GA10 GA10 GA10 GA10	GRUBE	GA086	1 -		GA088	GA089	0 GA090	GA091	GA092	GA093	GA094	GA419	GA420	GA	427	15	GA418	GA421 -	- GA422	GA423			- GRA26	GA428			
			N -	1. 2.2.		GA107	GA108	GA109								19_			•	GA431	Ghua 86	GN09 60	GAOS.		1.	1	

Lode Mining Claim Map of the **GA112** Lode Claim, attached to and made a part of the Location Notice

Map Scale: 1 ''' = 2000'

The Claim is located in: Section(s) 16, T7S, R18E, G&SRM, Pinal County, Arizona.

TIE: The Location Monument of this claim is approximately 10350 feet East and 9540 feet South from the NW corner of Section 8, T7S, R18E, G&SRM, Pinal County, Arizona. The claim is 1500' long x 600' wide.

Monuments are  $1-1/2'' \times 1-1/2'' \times 5'$  wood posts projecting at least four feet above the ground. Location monuments are generally set 50' inside the North or South endline along the center of each claim unless otherwise depicted.

2015

00

S

D W

24

. 1

When recorded return to: Kennecott Exploration Company 224 North 2200 West Salt Lake City, UT 84116 Attn: Land Department

### ARIZONA NOTICE OF LOCATION (LODE CLAIM)

NOTICE IS HEREBY GIVEN THAT KENNECOTT EXPLORATION COMPANY, whose mailing address is 224 North 2200 West, Salt Lake City, Utah 84116 by its undersigned officer, makes this location of the <u>GA113 Lode Mining Claim</u>, in Pinal County, Arizona.

The	general course	of the claim is f	rom the North to	South, and said claim is within the:
	SW	<u>Section</u> 16 al County, Arizo	7S	Range 18E

This claim is 920 feet in length and 180 feet in width. This Notice of Location is posted on the centerline of the claim. The claim runs from the location monument on which this notice is posted 50 feet in a northerly direction to the North end line and 870 feet in a southerly direction to the South end line. The claim boundaries are marked by six monuments, one at each corner and one at the center of each endline. The location monument on which this notice is posted is situated within Section 16, Township 7S, Range 18E, Pinal County, Arizona, G&SRM, and is approximately 5455 feet East and 9641 feet South from the NW corner of Section 8, Township 7S, Range 18E, G&SRM, Pinal County, Arizona. Witness Post for SE Corner is 230' NE. Witness Post for SW Corner is 340' NE. Witness Post for S Endline is 280' NE.

The undersigned claims the ground as depicted on the map that is attached to a copy of this Notice of Location filed in the office of the County Recorder, Pinal County, Arizona.

The claim has been monumented in accordance with State and Federal law. Corner end centers and location monuments are posts,  $1-1/2" \times 1-1/2" \times 5'$  projecting at least 4' above the ground.

Located, dated and posted on the ground the 8th day of November, 2015.

Eden

By: Erik Best, its Operating Officer

LILLY Y. LAN	GA401	GAAD	GADA	CAON.	6400	· GAON	GAOUS	G40h	GAON	GAOUO	6005	GRU.	GAOTI	GAO14	GAOTO	GAO14	GAOTO	GAOTO	C.AOT		2			
- FULA-1	1 -	-	00	GA019	GA020	GA021	GA022	GA023	GA024	GA025	GA026	GA027	GA028	GA029	GA030	GA031	GA032	GA033	GA034					
+ GE0135 +	GAD.	Glos	GA038	• GA039	GA0400	GA041	• GA042	• GA043	• GA044	GA045	GA046	GA047	GA048	-GA0491	GA050	GA051	GA052	GA053	GA054 .					
CCURET	<ul> <li>GA056</li> </ul>	GA057	GA058	GA059	GA060	GA061	GA062	GA063	GA064	GA065	GA066	GA067	GA068	GA069	GA070	GA071 -	GA072 -	GA073 -	GA074 -					
	GA076	GA077	GA078	• GA079	GA080	GA081	GA082	GA083	GA084	GA407	GA408	GA409	GA410	GA406	GA411	GA412 •	GA413	GA414	GA415	GA416	GA417			
	GA086	GA087	GA088	<ul> <li>GA089</li> </ul>	060A0	• GA091	GA092	GA093	GA094	GA419	GA420	GA	427	15	GA418	GA421	GA422	GA423	- 424	- GAA25	GAA26	•GA428		
	GATE GA104	3175 GA105	76 GA106	72 GA107	G4 GA108	0 0		-		GA433				+		1		GA431	GA098 CONS	GA099 GA099	GA100 . 6049	GA101 •	GA102 . 14	
		\$ 0	64176	11/200	21	6	02 1	12/1	5A 3	ACA				22			- GA	435	Ö	Ö	0	G	23	7+

Lode Mining Claim Map of the **GA113** Lode Claim, attached to and made a part of the Location Notice

Map Scale: 1 ''' = 2000'

The Claim is located in: Section(s) 16, T7S, R18E, G&SRM, Pinal County, Arizona.

TIE: The Location Monument of this claim is approximately 5455 feet East and 9641 feet South from the NW corner of Section 8, T7S, R18E, G&SRM, Pinal County, Arizona. Witness Post for SE Corner is 230' NE. Witness Post for SW Corner is 340' NE. Witness Post for S Endline is 280' NE. The claim is 920' long x 180' wide.

11

w

Monuments are  $1-1/2'' \times 1-1/2'' \times 5'$  wood posts projecting at least four feet above the ground. Location monuments are generally set 50' inside the North or South endline along the center of each claim unless otherwise depicted.

5 D

9 2

When recorded return to: Kennecott Exploration Company 224 North 2200 West Salt Lake City, UT 84116 Attn: Land Department

#### ARIZONA NOTICE OF LOCATION (LODE CLAIM)

NOTICE IS HEREBY GIVEN THAT KENNECOTT EXPLORATION COMPANY, whose mailing address is 224 North 2200 West, Salt Lake City, Utah 84116 by its undersigned officer, makes this location of the <u>GA114 Lode Mining Claim</u>, in Pinal County, Arizona.

The general course of the claim is from the North to South, and said claim is within the:Quarter<br/>SWSection<br/>16Township<br/>7SRange<br/>18EG&SRM, Pinal County, Arizona.

This claim is 920 feet in length and 600 feet in width. This Notice of Location is posted on the centerline of the claim. The claim runs from the location monument on which this notice is posted 50 feet in a northerly direction to the North end line and 870 feet in a southerly direction to the South end line. The claim boundaries are marked by six monuments, one at each corner and one at the center of each endline. The location monument on which this notice is posted is situated within Section 16, Township 75, Range 18E, Pinal County, Arizona, G&SRM, and is approximately 5809 feet East and 9645 feet South from the NW corner of Section 8, Township 75, Range 18E, G&SRM, Pinal County, Arizona. Witness Post for NE Corner is 115' W. Witness Post for SW Corner is 230' NE.

The undersigned claims the ground as depicted on the map that is attached to a copy of this Notice of Location filed in the office of the County Recorder, Pinal County, Arizona.

The claim has been monumented in accordance with State and Federal law. Corner, end centers and location monuments are posts,  $1-1/2'' \times 1-1/2'' \times 5'$  projecting at least 4' above the ground.

Located, dated and posted on the ground the 8th day of November, 2015.

KENNECOTT EXPLORATION COMPANY

By: Erik Best, its Operating Officer

5	-		- GAON	GAON	GAON	- GAON	GAOU	G400	Gaon	GAOUD	600k	GPU'	GAOT	GAOTIL	GAOTO	GAOIT	GAOT	GADIO	CAO11		2				
- 211221	GA404		GA018	· GA019	GA020	GA021	GA022	GA023	GA024	GA025	GA026	GA027	GA028	GA029	GA030	GA031	GA032	GA033	GA034 •						
1 GA035 •	6402	G403>	GA038	GA039	GA0400	GA041	• GA042	• GA043	• GA044	• GA045	GA046	GA047	GA048	GA0491	GA050	GA051 -	GA052	GA053	GA054				Ŧ		
	• GA056	GA057	GA058	GA059	GA060	GA061	GA062 •	GA063	GA064	GA065	GA066	GA067	GA068	GA069	GA070	GA071	GA072 -	GA073	GA074 -						
GAU/5	GA076	GA077	GA078	• GA079	• GA080	GA081	• GA082	GA083	GA084	GA407	GA408	GA409	GA410	GA406	GA411	GA412	GA413	GA414	GA415	GA416	GA417				
CIAUR5	GA086	GA087	GA088	GA089	0 GA090	• GA091	GA092	GA093	GA094	GA419	GA420	GA	427	15	GA418	GA42M -	• GA422	GA423	PSAPO GNOD	- GNA25	- GRA26		1		
-		-		GA107	G4 GA108	GA109	GA110		GA112	GA433				-			GA430 •	GA431		1	1 -		2.14	I	
	3	5175	9116 G.	<112	8 21	6470	02/10	12/12	iA 22	A.C.A.				22		L		435	GA098	. GA099	GA100	GA101	C GA102		a e

# Lode Mining Claim Map of the **GA114** Lode Claim, attached to and made a part of the Location Notice

Map Scale: 1 ''' = 2000'

The Claim is located in: Section(s) 16, T7S, R18E, G&SRM, Pinal County, Arizona.

TIE: The Location Monument of this claim is approximately 5809 feet East and 9645 feet South from the NW corner of Section 8, T7S, R18E, G&SRM, Pinal County, Arizona. Witness Post for NE Corner is 115' W. Witness Post for SW Corner is 230' NE. The claim is 920' long x 600' wide.

Monuments are  $1-1/2'' \times 1-1/2'' \times 5'$  wood posts projecting at least four feet above the ground. Location monuments are generally set 50' inside the North or South endline along the center of each claim unless otherwise depicted.

AMC436085

5

U W

2

When recorded return to: Kennecott Exploration Company 224 North 2200 West Salt Lake City, UT 84116 Attn: Land Department

#### ARIZONA NOTICE OF LOCATION (LODE CLAIM)

NOTICE IS HEREBY GIVEN THAT KENNECOTT EXPLORATION COMPANY, whose mailing address is 224 North 2200 West, Salt Lake City, Utah 84116 by its undersigned officer, makes this location of the <u>GA115 Lode Mining Claim</u>, in Pinal County, Arizona.

The general course of the claim is from the North to South, and said claim is within the:QuarterSectionTownshipRangeSW167S18EG&SRM, Pinal County, Arizona.

This claim is 920 feet in length and 600 feet in width. This Notice of Location is posted on the centerline of the claim. The claim runs from the location monument on which this notice is posted 50 feet in a northerly direction to the North end line and 870 feet in a southerly direction to the South end line. The claim boundaries are marked by six monuments, one at each corner and one at the center of each endline. The location monument on which this notice is posted is situated within Section 16, Township 7S, Range 18E, Pinal County, Arizona, G&SRM, and is approximately 6378 feet East and 9646 feet South from the NW corner of Section 8, Township 7S, Range 18E, G&SRM, Pinal County, Arizona. Witness Post for NW Corner is 115' W.

The undersigned claims the ground as depicted on the map that is attached to a copy of this Notice of Location filed in the office of the County Recorder, Pinal County, Arizona.

The claim has been monumented in accordance with State and Federal law. Corner, end centers and location monuments are posts, 1-1/2" x 1-1/2" x 5' projecting at least 4' above the ground.

Located, dated and posted on the ground the 8th day of November, 2015.

KENNECOTT EXPLORATION COMPANY

E Be-

#### By: Erik Best, its Operating Officer

E	GAAUU	GA401	GA402	G400	G400	GAON	G400	GAOUS	GAON	GA00	GAOOD	400g	C GAU'	GAOTI	GAOTE	GLOND	GAONA	GROND	GAONO	104		2				
	GA403 • C	GA404 +	GA405G	GA018	GA019	GA020	GA021 -	GA022 -	GA023 -	GA024	GA025	GA026	GA027	GA028	GA029 -	GA030	GA031 .			GA034 -	1					
t	• GEURE	G403	G403>	GA038	GA039	GA0400	GA041	• GA042	• GA043	• GA044	GA045	GA046	GA047	GA048	GA0491	GA050	GA051 -	GA052	GA053	GA054						
8	CCHARL	GA056	GA057	GA058	GA059	GA060	GA061 •	GA062	GA063	GA064	GA065	GA066	GA067	GA068	GA069	GA070	GA071 -	GA072 -	GA073 -	GA074 -						
14/11/1-1	01000	GAU/0	GA077	GA078	• GA079	GA080	GA081	GA082	GA083	GA084	GA407	GA408	GA409	GA410	GA406	GA411	GA412	GA413	GA414	GA415	GA416	GA417				
	CADOC	00000	GA087	GA088	GA089	060A0	• GA091	GA092	GA093	GA094	GA419	GA420	GA	427	15	GA418	GA421	GA422	GA423	04424	- GAA25	GRA26	•GA428			
CATU3	GA104	-	_	- 1.	GA107	GA108	GA109	GA110	GA111	GA112	GA433				۰ų_	eL		•	GA431 GA423	Ghora 8		1		. 14	1	
CALL	0	C. TY	SITS.	S. Te	<11 km	र्छ 21	CALO S	CAL C	12/1	iA 22	134				22		L		435	GA098	GA099	GA100	- GA101	C GA102		••

Lode Mining Claim Map of the **GA115** Lode Claim, attached to and made a part of the Location Notice

Map Scale: 1 ''' = 2000'

The Claim is located in: Section(s) 16, T7S, R18E, G&SRM, Pinal County, Arizona.

TIE: The Location Monument of this claim is approximately 6378 feet East and 9646 feet South from the NW corner of Section 8, T7S, R18E, G&SRM, Pinal County, Arizona. Witness Post for NW Corner is 115' W. The claim is 920' long x 600' wide.

Monuments are  $1-1/2" \times 1-1/2" \times 5'$  wood posts projecting at least four feet above the ground. Location monuments are generally set 50' inside the North or South endline along the center of each claim unless otherwise depicted.

2016 JAN 15

5 T

30 30

. 4

When recorded return to: Kennecott Exploration Company 224 North 2200 West Salt Lake City, UT 84116 Attn: Land Department

#### ARIZONA NOTICE OF LOCATION (LODE CLAIM)

NOTICE IS HEREBY GIVEN THAT KENNECOTT EXPLORATION COMPANY, whose mailing address is 224 North 2200 West, Salt Lake City, Utah 84116 by its undersigned officer, makes this location of the <u>GA116 Lode Mining Claim</u>, in Pinal County, Arizona.

The general course of the claim is from the North to South, and said claim is within the:QuarterSectionTownshipRangeSW167S18EG&SRM, Pinal County, Arizona.

This claim is 920 feet in length and 600 feet in width. This Notice of Location is posted on the centerline of the claim. The claim runs from the location monument on which this notice is posted 50 feet in a northerly direction to the North end line and 870 feet in a southerly direction to the South end line. The claim boundaries are marked by six monuments, one at each corner and one at the center of each endline. The location monument on which this notice is posted is situated within Section 16, Township 7S, Range 18E, Pinal County, Arizona, G&SRM, and is approximately 6946 feet East and 9646 feet South from the NW corner of Section 8, Township 7S, Range 18E, G&SRM, Pinal County, Arizona.

The undersigned claims the ground as depicted on the map that is attached to a copy of this Notice of Location filed in the office of the County Recorder, Pinal County, Arizona.

The claim has been monumented in accordance with State and Federal law. Corner, end centers and location monuments are posts, 1-1/2" x 1-1/2" x 5' projecting at least 4' above the ground.

Located, dated and posted on the ground the 8th day of November, 2015.

KENNECOTT EXPLORATION COMPANY

EN

By: Erik Best, its Operating Officer

$ \begin{array}{c c c c c c c c c c c c c c c c c c c $				17	1	T		1	1	1	1	1	1	-														
$ \begin{array}{c ccccccccccccccccccccccccccccccccccc$	Γ	4	401	02	40	100	0	3 8	SP	8	8	SP 2	1	-	GP	GP	GP	GP	GP	GP	1		2					
$ \begin{array}{c ccccccccccccccccccccccccccccccccccc$		GA	GA	GA4	0	Ö	Ö	0		3 8	5	000	4000	R	101	1016	010	014	101-	010	101	i						
$ \begin{array}{cccccccccccccccccccccccccccccccccccc$		-			18	19	0	5	2	3	4			-		-8-					+ 8-	-						
$ \begin{array}{cccccccccccccccccccccccccccccccccccc$		A40.	4402	405	GAO	GAO	3A0	3A0	AOS	SA02	A02	A02	A02	A02	A02	A02(	4030	4031	1032	1033	034							
CATILAT         CATUAT         CANDE						-	-	1.	1.	-	0	0	0	0	G	G	G	O	0	ß	0							
CATILAT         CATUAT         CANDE		55	403	ŝ	038	039	99	14	142	43	44	45	46	47	48	10	0		N	6	4	1			-			
CATILAT         CATUAT         CANDE		GAI	Ö	S	GA	GA	3A0	GAC	GAC	GAD	GAO	GAO	GAO	GAO	GAO	A049	3A05	SAOE	3A05	3405	A05				`			
Galos       Galus       Galus <thgalus< th="">       Galus       <th< td=""><th>a</th><td></td><td>-</td><td>-</td><td>-</td><td>-</td><td></td><td>8</td><td>1</td><td>1</td><td>-</td><td>-</td><td>-</td><td>1</td><td></td><td>Ű</td><td></td><td></td><td></td><td></td><td>0</td><td></td><td></td><td></td><td></td><td></td><td></td><td></td></th<></thgalus<>	a		-	-	-	-		8	1	1	-	-	-	1		Ű					0							
GA104     GA086     GA075       GA104     GA086     GA077       GA105     GA086     GA077       GA105     GA087     GA077       GA105     GA086     GA077       GA105     GA086     GA079       GA107     GA086     GA079       GA107     GA086     GA079       GA107     GA089     GA079       GA107     GA089     GA079       GA109     GA091     GA079       GA110     GA083     GA081       GA111     GA093     GA083       GA111     GA093     GA083       GA111     GA093     GA083       GA111     GA093     GA084       GA111     GA093     GA084       GA111     GA093     GA084       GA111     GA093     GA105       GA130     ZZVVD     GA114       GA099     GA131     GA133       GA099     GA131     GA136       GA099     GA131     GA136       GA099		GCU .	A05(	A05	405£	4059	1060	1061	062	063	064	065	066	190	968	690	010	11	12	73	14							
Galoa       Galoa       Galoa       Galoa       Galoa       Galoa       Galoa $Q_{17,5}$ Galoa       Galoa       Galoa       Galoa       Galoa       Galoa       Galoa       Galoa $Q_{17,5}$ Galoa		154	Ű	ิเ	G	Q	Ö	9	G	GA	GA	GA	GA	GA	GAI	GA	GAC	GAC	GAO	GAO	GAO							
Galoa     Galoa     Galoa     Galoa       Galoa     Gouloa     Galoa     Galoa       Galoa     Gouloa<		9	9	11	78	62	0	-	N	0	4			-				•			1.		1	1				
Galoa     Galoa     Galoa     Galoa       Galoa     Gouloa     Galoa     Galoa       Galoa     Gouloa<		CAU CAU	GAU	GA0	3A0	SAOT	3A06	SA08	3A08	A08	A08	A40	A40	A40	4410	4406	4411	412	413	414	415	416	417					. 1
Garan     Garan     Garan       Garan		-	6	-	-8	•	-				0	0	G	Ŭ •	G	Ū.	Ċ	3	S	GA	GA	g	GA					
Garan     Garan     Garan       Garan				087	088	089	A09	16	92	93	8	19	2	GA	427	I	8	5		0	N	9	G	80	1			
Garres     Garres			5	GA	GAI	GA(	16	GAC	GAO	GAO	GAO	GA4	3A4			. ]	SA41	A42	A	A42	the state	NA25	AA26	3A42				
CA4435 CA100 CA101 CA10 CA10	Ľ			-			-	•			-	-				15			13	0		10	6		4			
CA4435 CA100 CA101 CA10 CA10	ATTE	A10		A105	A106	A107	1108	1109	1110	111	112	433							30	31	GRO	Pog	Pos	2	`			
S S S S S S S S S S S S S S S S S S S			- De	-	-	-	Ö	10 d	- 1	-	0	5							GA	GA4		T	1 -	-	1	1		
	T.F.	0	2	175	170	112	S	SAL S	30	N	A							L	GA		~	9089	A10	A10	A10			
	20	•	S	C	6	8	21	ė	\$ 0	\$ 1	22	ACA				22				435	0	0	0	0	1	1	•	

Lode Mining Claim Map of the **GA116** Lode Claim, attached to and made a part of the Location Notice

Map Scale: 1 ''' = 2000'

The Claim is located in: Section(s) 16, T7S, R18E, G&SRM, Pinal County, Arizona.

TIE: The Location Monument of this claim is approximately 6946 feet East and 9646 feet South-from the NW corner of Section 8, T7S, R18E, G&SRM, Pinal County, Arizona. The claim is 920' long x 600' wide.

Monuments are  $1-1/2" \times 1-1/2" \times 5'$  wood posts projecting at least four feet above the ground. Location monuments are generally set 50' inside the North or South endline along the center of each claim unless otherwise depicted.

5

ບົ

AMC436087

ale inter

S

U

00 00

14

When recorded return to: Kennecott Exploration Company 224 North 2200 West Salt Lake City, UT 84116 Attn: Land Department

#### ARIZONA NOTICE OF LOCATION (LODE CLAIM)

NOTICE IS HEREBY GIVEN THAT KENNECOTT EXPLORATION COMPANY, whose mailing address is 224 North 2200 West, Salt Lake City, Utah 84116 by its undersigned officer, makes this location of the <u>GA117 Lode Mining Claim</u>, in Pinal County, Arizona.

The	SW	of the claim is f <u>Section</u> 16 al County, Arizo	7S	South, and said claim is within the: <u>Range</u> 18E
	GOSKIVI, PIL	al County, Arizo	ona.	

This claim is 920 feet in length and 600 feet in width. This Notice of Location is posted on the centerline of the claim. The claim runs from the location monument on which this notice is posted 50 feet in a northerly direction to the North end line and 870 feet in a southerly direction to the South end line. The claim boundaries are marked by six monuments, one at each corner and one at the center of each endline. The location monument on which this notice is posted is situated within Section 16, Township 7S, Range 18E, Pinal County, Arizona, G&SRM, and is approximately 7513 feet East and 9646 feet South from the NW corner of Section 8, Township 7S, Range 18E, G&SRM, Pinal County, Arizona. Witness Post for N Endline is 60' NW.

The undersigned claims the ground as depicted on the map that is attached to a copy of this Notice of Location filed in the office of the County Recorder, Pinal County, Arizona.

The claim has been monumented in accordance with State and Federal law. Corner, end centers and location monuments are posts,  $1-1/2^{"} \times 1-1/2^{"} \times 5^{'}$  projecting at least  $4^{'}$  above the ground.

Located, dated and posted on the ground the 8th day of November, 2015.

KENNECOTT EXPLORATION COMPANY

By: Erik Best, its Operating Officer

GA404     GA403     GA404       GA405     GA405     GA40       GA405     GA405     GA40       GA405     GA019     G4       GA020     G4     G4       GA021     G4     G4       GA022     G00     G4       GA023     G402     G40       GA025     G00     G40       GA026     G00     G40       GA027     G402     G40       GA028     V00     G402       GA031     -V00     G4033       GA033     -G100     G100       GA033     -000     GA033       GA034     -100     GA034       GA033     -900     G100       GA034     -100     G1034       GA034     -100     G1034       GA034     -100     G1034       GA034     -100     G1034	2
GA403         GA404         GA405         GA405         GA405         GA018         GA019         GA019         GA019         GA019         GA019         GA019         GA019         GA021         GA021         GA022         GA023         GA024         GA025         GA026         GA027         GA028         GA029         GA029         GA021         GA023         GA023         GA031         GA033         GA033         GA033	
3     GAU35       GA035     GA035       GA037     GA039       GA039     GA039       GA041     GA041       GA043     GA043       GA044     GA044       GA045     GA045       GA046     GA046       GA047     GA046       GA046     GA046       GA047     GA046       GA046     GA046       GA050     GA051       GA051     GA050       GA053     GA051       GA051     GA053       GA053     GA051       GA055     GA055       GA055     GA055       GA055     GA055       GA055     GA055       GA055     GA055       GA055     GA055	7
EA015h     B       GA056     GA057       GA059     GA059       GA059     GA059       GA061     GA061       GA062     GA063       GA063     GA064       GA065     GA065       GA066     GA065       GA065     GA066       GA066     GA067       GA070     GA071       GA073     GA073       GA074     GA073	
	GA417
GA089 GA089 GA089 GA089 GA090 GA091 GA091 GA093 GA19 GA19 GA18 GA18 GA18 GA18 GA18 GA18 GA18 GA18	GA428
	• 1 <sup>6049</sup>
Image: Second	GA100 6A101 6A102

# Lode Mining Claim Map of the **GA117** Lode Claim, attached to and made a part of the Location Notice

Map Scale: 1 ''' = 2000'

The Claim is located in: Section(s) 16, T7S, R18E, G&SRM, Pinal County, Arizona.

TIE: The Location Monument of this claim is approximately 7513 feet East and 9646 feet South from the NW1 corner of Section 8, T7S, R18E, G&SRM, Pinal County, Arizona. Witness Post for N Endline is 60' NW. The claim is 920' long x 600' wide.

Monuments are  $1-1/2'' \times 1-1/2'' \times 5'$  wood posts projecting at least four feet above the ground. Location monuments are generally set 50' inside the North or South endline along the center of each claim in less otherwise depicted.

When recorded return to: Kennecott Exploration Company 224 North 2200 West Salt Lake City, UT 84116 Attn: Land Department

#### ARIZONA NOTICE OF LOCATION (LODE CLAIM)

NOTICE IS HEREBY GIVEN THAT KENNECOTT EXPLORATION COMPANY, whose mailing address is 224 North 2200 West, Salt Lake City, Utah 84116 by its undersigned officer, makes this location of the <u>GA118 Lode Mining Claim</u>, in Pinal County, Arizona.

Quarter	Section	Township	South, and said claim is within the:
SE	16		Range
SW		75	18E
	16 al County, Arizo	7S	18E

This claim is 920 feet in length and 600 feet in width. This Notice of Location is posted on the centerline of the claim. The claim runs from the location monument on which this notice is posted 50 feet in a northerly direction to the North end line and 870 feet in a southerly direction to the South end line. The claim boundaries are marked by six monuments, one at each corner and one at the center of each endline. The location monument on which this notice is posted is situated within Section 16, Township 7S, Range 18E, Pinal County, Arizona, G&SRM, and is approximately 8081 feet East and 9646 feet South from the NW corner of Section 8, Township 7S, Range 18E, G&SRM, Pinal County, Arizona. Witness Post for N Endline is 30' N.

The undersigned claims the ground as depicted on the map that is attached to a copy of this Notice of Location filed in the office of the County Recorder, Pinal County, Arizona.

The claim has been monumented in accordance with State and Federal law. Corner, end centers and location monuments are posts, 1-1/2" x 1-1/2" x 5' projecting at least 4' above the ground.

Located, dated and posted on the ground the 8th day of November, 2015.

KENNECOTT EXPLORATION COMPANY

EBr

By: Erik Best, its Operating Officer

J

	GA401	GA402	GADA	GA ON	GAON	G400	GAOUS	GAON	GA00	GAOUD	8	BGP	GAOTI	GAOTE	GLOND	GAONA	GAOND	64016	E Po		2				
(5A4113 • 12A4111	-	Ĭ	0	-		GA021 - G		GA023 • G	GA024 - G	GA025 - 0(	GA026 -009	GA027 +, MD	GA028	GA029 - 71	GA030 - CV	GA031 .4V	GA032 + CV	GA033 - 9V	GA034 - 104	4					
1 GAU35 •	GAD.	G4022	GA038	• GA039	GA0400	GA041	• GA042	• GA043	• GA044	GA045	GA046	GA047	GA048	GA0491.	GA050	GA051	GA052	GA053	GA054 -				7		
- CEAUED	• GA056	GA057	GA058	GA059	GA060	GA061	GA062	GA063	GA064	GA065	GA066	GA067	GA068	GA069	GA070	GA071 -	GA072 -	GA073 -	GA074 -						
CAU75	GA076	GA077	GA078	• GA079	• GA080	GA081	• GA082	GA083	GA084	GA407	GA408	GA409	GA410	GA406	GA411	GA412	GA413	GA414	GA415	GA416	GA417				
CONVEN	GA086	GA087	GA088	GA089	060Y9 10	GA091	GA092	GA093	GA094	GA419	GA420	GA	427	15	GA418	GA421	GA422	431 • GA423 •	- 42ª	- GAA25	- GRA26	•GA428			
	CA104	CA105	GA106	GA107	C C4 GA108	GA109	GA110		GA112	GA433								50				-	02 • 14		
	5	64115	9116	<11/20	321	SAZ O	02140	12/20	GA 22	A3A				22		-	GA	435	GA098	. GA099	GA100	GA101	C GA102		•

Lode Mining Claim Map of the GA118 Lode Claim, attached to and made a part of the Location Notice

Map Scale: 1 ''' = 2000'

The Claim is located in: Section(s) 16, T7S, R18E, G&SRM, Pinal County, Arizona.

2016 JAN 15 TIE: The Location Monument of this claim is approximately 8081 feet East and 9646 feet South from the NW corner of Section 8, T7S, R18E, G&SRM, Pinal County, Arizona. Witness Post for N Endline is 30' N. The claim is 920' long x 600' wide. 00

Monuments are 1-1/2" x 1-1/2" x 5' wood posts projecting at least four feet above the ground. Location monuments are generally set 50' inside the North or South endline along the center of each claim unless otherwise depicted.

AMC

436

0

68

U

300

. 1

When recorded return to: Kennecott Exploration Company 224 North 2200 West Salt Lake City, UT 84116 Attn: Land Department

#### ARIZONA NOTICE OF LOCATION (LODE CLAIM)

NOTICE IS HEREBY GIVEN THAT KENNECOTT EXPLORATION COMPANY, whose mailing address is 224 North 2200 West, Salt Lake City, Utah 84116 by its undersigned officer, makes this location of the <u>GA119 Lode Mining Claim</u>, in Pinal County, Arizona.

		South, and said claim is within the:
Section	Township	Range
16		18F
	<u>3ection</u> 16	Section Township

This claim is 920 feet in length and 600 feet in width. This Notice of Location is posted on the centerline of the claim. The claim runs from the location monument on which this notice is posted 50 feet in a northerly direction to the North end line and 870 feet in a southerly direction to the South end line. The claim boundaries are marked by six monuments, one at each corner and one at the center of each endline. The location monument on which this notice is posted is situated within Section 16, Township 7S, Range 18E, Pinal County, Arizona, G&SRM, and is approximately 8648 feet East and 9646 feet South from the NW corner of Section 8, Township 7S, Range 18E, G&SRM, Pinal County, Arizona. Witness Post for SE Corner is 90' NW. Witness Post for S Endline is 160' NW.

The undersigned claims the ground as depicted on the map that is attached to a copy of this Notice of Location filed in the office of the County Recorder, Pinal County, Arizona.

The claim has been monumented in accordance with State and Federal law. Corner, end centers and location monuments are posts,  $1-1/2^{"} \times 1-1/2^{"} \times 5^{'}$  projecting at least 4' above the ground.

Located, dated and posted on the ground the 8th day of November, 2015.

KENNECOTT EXPLORATION COMPANY

EB

By: Erik Best, its Operating Officer

4	-		1	1 2			10	4		6	1	B			10	T		1	IT	1	2			
	GA401	GA402	G400	6400	GAON	GAON	COON	G400	G400	6A000	8000	GAU	GAOTT	GAOTE	CLONS	GAO14	GROND	GAONS	-NOT		2			
GA403	-	GA405	GA018	GA019	GA020	GA021	GA022	GA023	GA024	GA025	GA026	GA027	GA028	GA029	GA030	GA031	GA032	GA033	GA034					
1 GAU35 +	G402	G403>	GA038	• GA039	•GA0400	• GA041	• GA042	GA043	GA044	GA045	GA046	GA047	GA048	GA0491	GA050	GA051 -	GA052	GA053	GA054 ·				7	
<b>BIGAUES</b>	• GA056	GA057	GA058	GA059 •	GA060	GA061	GA062	GA063	GA064	GA065	GA066	GA067	GA068	GA069	GA070	GA071 -	GA072 -	GA073 -	GA074 -					
GAU75	GA076	GA077	GA078	GA079	GA080	GA081	GA082	GA083	GA084	GA407	GA408	GA409	GA410	GA406	GA411	GA412	GA413	GA414	GA415	GA416	GA417			
CAUAL	GA086	GA087	GA088	GA089	O GA090	• GA091	GA092	GA093	GA094	GA419	GA420	GA	427	15	GA418 -				04424		GRA26	•GA428		
	-		- 1	GA107	GA108	2 0	GA110	-		GA433				. 4	- <b>•</b> •		GA430 •	GA431		1			2 . 14	
	3	5115	9176 G.	414	ন্থ হা	3	0-11-30	A	iA 22	461				22		L		435	GA098	GA099	GA100	GA101	C GA102	

Lode Mining Claim Map of the **GA119** Lode Claim, attached to and made a part of the Location Notice

Map Scale: 1 ''' = 2000'

The Claim is located in: Section(s) 16, T7S, R18E, G&SRM, Pinal County, Arizona.

TIE: The Location Monument of this claim is approximately 8648 feet East and 9646 feet South from the NW corner of Section 8, T7S, R18E, G&SRM, Pinal County, Arizona. Witness Post for SE Corner is 90' NW. Witness Post for S Endline is 160' NW. The claim is 920' long x 600' wide.

Monuments are  $1-1/2'' \times 1-1/2'' \times 5'$  wood posts projecting at least four feet above the ground Location monuments are generally set 50' inside the North or South endline along the center of each claim unless otherwise depicted.

201

U

S

U W

O

When recorded return to: Kennecott Exploration Company 224 North 2200 West Salt Lake City, UT 84116 Attn: Land Department

#### ARIZONA NOTICE OF LOCATION (LODE CLAIM)

NOTICE IS HEREBY GIVEN THAT KENNECOTT EXPLORATION COMPANY, whose mailing address is 224 North 2200 West, Salt Lake City, Utah 84116 by its undersigned officer, makes this location of the <u>GA120 Lode Mining Claim</u>, in Pinal County, Arizona.

The general course	of the claim is f	rom the North to	South, and said claim is within the:
<u>Quarter</u> SF	Section	Township	Range
	16 nal County, Arizo	7S ona.	18E

This claim is 940 feet in length and 600 feet in width. This Notice of Location is posted on the centerline of the claim. The claim runs from the location monument on which this notice is posted 50 feet in a northerly direction to the North end line and 890 feet in a southerly direction to the South end line. The claim boundaries are marked by six monuments, one at each corner and one at the center of each endline. The location monument on which this notice is posted is situated within Section 16, Township 7S, Range 18E, Pinal County, Arizona, G&SRM, and is approximately 9216 feet East and 9646 feet South from the NW corner of Section 8, Township 7S, Range 18E, G&SRM, Pinal County, Arizona. Witness Post for SW Corner is 90' NW. Witness Post for N Endline is 30' N. Witness Post for S Endline is 450' NW.

The undersigned claims the ground as depicted on the map that is attached to a copy of this Notice of Location filed in the office of the County Recorder, Pinal County, Arizona.

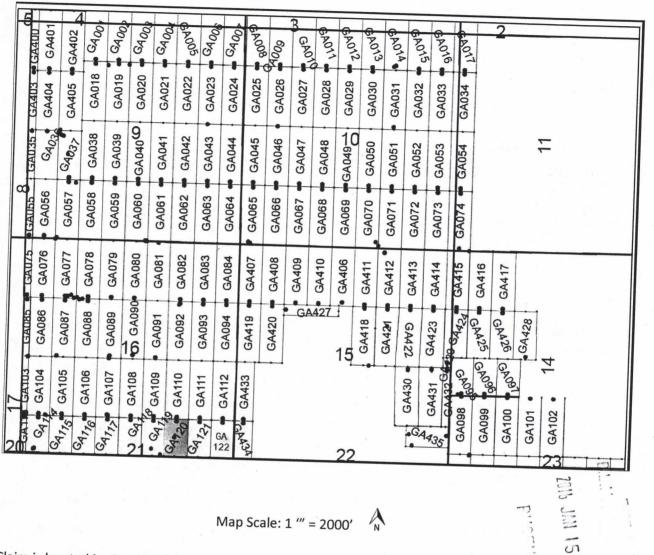
The claim has been monumented in accordance with State and Federal law. Corner, end centers and location monuments are posts, 1-1/2" x 1-1/2" x 5' projecting at least 4' above the ground.

Located, dated and posted on the ground the 8th day of November, 2015.

KENNECOTT EXPLORATION COMPANY

EB

By: Erik Best, its Operating Officer



Lode Mining Claim Map of the **GA120** Lode Claim, attached to and made a part of the Location Notice

The Claim is located in: Section(s) 16, T7S, R18E, G&SRM, Pinal County, Arizona.

TIE: The Location Monument of this claim is approximately 9216 feet East and 9646 feet South from the NW is corner of Section 8, T7S, R18E, G&SRM, Pinal County, Arizona. Witness Post for SW Corner is 90' NW. Witness Post for N Endline is 30' N. Witness Post for S Endline is 450' NW. The claim is 940' long x 600' wide.

Monuments are  $1-1/2'' \times 1-1/2'' \times 5'$  wood posts projecting at least four feet above the ground. Location monuments are generally set 50' inside the North or South endline along the center of each claim unless otherwise depicted.

T

w

When recorded return to: Kennecott Exploration Company 224 North 2200 West Salt Lake City, UT 84116 Attn: Land Department

#### ARIZONA NOTICE OF LOCATION (LODE CLAIM)

NOTICE IS HEREBY GIVEN THAT KENNECOTT EXPLORATION COMPANY, whose mailing address is 224 North 2200 West, Salt Lake City, Utah 84116 by its undersigned officer, makes this location of the <u>GA121 Lode Mining Claim</u>, in Pinal County, Arizona.

Quarter	Soction	-	South, and said claim is within the
quarter	Section	Township	Range
SE	16	75	18E

This claim is 940 feet in length and 600 feet in width. This Notice of Location is posted on the centerline of the claim. The claim runs from the location monument on which this notice is posted 50 feet in a northerly direction to the North end line and 890 feet in a southerly direction to the South end line. The claim boundaries are marked by six monuments, one at each corner and one at the center of each endline. The location monument on which this notice is posted within Section 16, Township 7S, Range 18E, Pinal County, Arizona, G&SRM, and is approximately 9784 feet East and 9646 feet South from the NW corner of Section 8, Township 7S, Range 18E, G&SRM, Pinal County, Arizona.

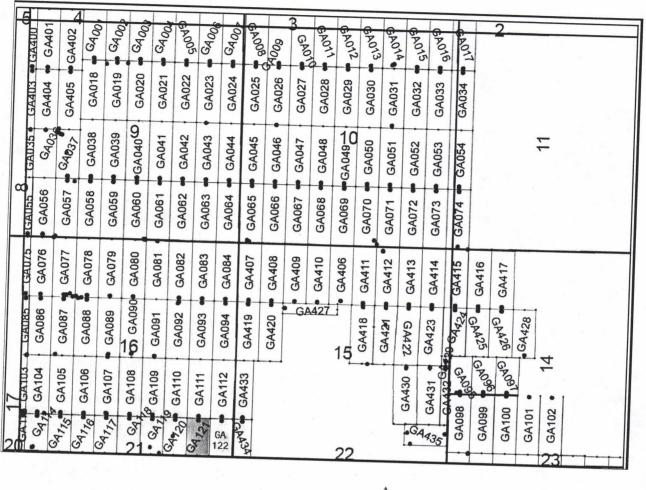
The undersigned claims the ground as depicted on the map that is attached to a copy of this Notice of Location filed in the office of the County Recorder, Pinal County, Arizona.

The claim has been monumented in accordance with State and Federal law. Corner, end centers and location monuments are posts, 1-1/2" x 1-1/2" x 5' projecting at least 4' above the ground.

Located, dated and posted on the ground the 8th day of November, 2015.

KENNECOTT EXPLORATION COMPANY

By: Erik Best, its Operating Officer



### Lode Mining Claim Map of the **GA121** Lode Claim, attached to and made a part of the Location Notice

Map Scale: 1 ''' = 2000'

The Claim is located in: Section(s) 16, T7S, R18E, G&SRM, Pinal County, Arizona.

TIE: The Location Monument of this claim is approximately 9784 feet East and 9646 feet South from the NW corner of Section 8, T7S, R18E, G&SRM, Pinal County, Arizona. The claim is 940' long x 600' wide.

Monuments are  $1-1/2'' \times 1-1/2'' \times 5'$  wood posts projecting at least four feet above the ground. Location monuments are generally set 50' inside the North or South endline along the center of each claim unless otherwise depicted.

ŵ

8

AMC436092

30 8

When recorded return to: Kennecott Exploration Company 224 North 2200 West Salt Lake City, UT 84116 Attn: Land Department

#### ARIZONA NOTICE OF LOCATION (LODE CLAIM)

NOTICE IS HEREBY GIVEN THAT KENNECOTT EXPLORATION COMPANY, whose mailing address is 224 North 2200 West, Salt Lake City, Utah 84116 by its undersigned officer, makes this location of the <u>GA122 Lode Mining Claim</u>, in Pinal County, Arizona.

The general cours	e of the claim is f	rom the North to	South, and said claim is within the:
<u>Quarter</u> SE	Section	Township	Range
	16 Pinal County, Arizo	7S ona.	18E

This claim is 940 feet in length and 600 feet in width. This Notice of Location is posted on the centerline of the claim. The claim runs from the location monument on which this notice is posted 50 feet in a northerly direction to the North end line and 890 feet in a southerly direction to the South end line. The claim boundaries are marked by six monuments, one at each corner and one at the center of each endline. The location monument on which this notice is posted is situated within Section 16, Township 7S, Range 18E, Pinal County, Arizona, G&SRM, and is approximately 10347 feet East and 9648 feet South from the NW corner of Section 8, Township 7S, Range 18E, G&SRM, Pinal County, Arizona.

The undersigned claims the ground as depicted on the map that is attached to a copy of this Notice of Location filed in the office of the County Recorder, Pinal County, Arizona.

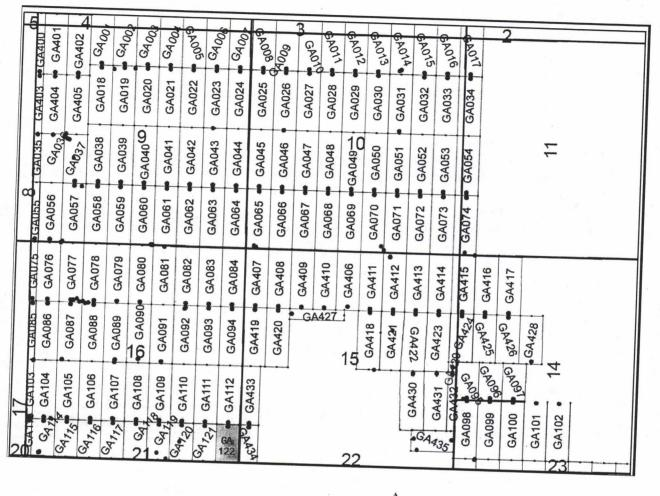
The claim has been monumented in accordance with State and Federal law. Corner, end centers and location monuments are posts,  $1-1/2" \times 1-1/2" \times 5'$  projecting at least 4' above the ground.

Located, dated and posted on the ground the 8th day of November, 2015.

KENNECOTT EXPLORATION COMPANY

EE

By: Erik Best, its Operating Officer



### Lode Mining Claim Map of the **GA122** Lode Claim, attached to and made a part of the Location Notice

Map Scale: 1 ''' = 2000'

The Claim is located in: Section(s) 16, T7S, R18E, G&SRM, Pinal County, Arizona.

TIE: The Location Monument of this claim is approximately 10347 feet East and 9648 feet South from the NWs corner of Section 8, T7S, R18E, G&SRM, Pinal County, Arizona. The claim is 940' long x 600' wide.

Monuments are  $1-1/2'' \times 1-1/2'' \times 5'$  wood posts projecting at least four feet above the ground. Location monuments are generally set 50' inside the North or South endline along the center of each claim unless otherwise depicted.

When recorded return to: Kennecott Exploration Company 224 North 2200 West Salt Lake City, UT 84116 Attn: Land Department

#### ARIZONA NOTICE OF LOCATION (LODE CLAIM)

NOTICE IS HEREBY GIVEN THAT KENNECOTT EXPLORATION COMPANY, whose mailing address is 224 North 2200 West, Salt Lake City, Utah 84116 by its undersigned officer, makes this location of the <u>GA123 Lode Mining Claim</u>, in Pinal County, Arizona.

Ouesta	and of the claim is f	rom the North to	South, and said claim is within the:
quarter	Section	Township	Range
NE	21	<b>7</b> S	18E
NW	22	<b>7</b> S	18E
G&SRM	, Pinal County, Arizo		105

This claim is 1440 feet in length and 600 feet in width. This Notice of Location is posted on the centerline of the claim. The claim runs from the location monument on which this notice is posted 50 feet in a northerly direction to the North end line and 1390 feet in a southerly direction to the South end line. The claim boundaries are marked by six monuments, one at each corner and one at the center of each endline. The location monument on which this notice is posted within Section 22, Township 7S, Range 18E, Pinal County, Arizona, G&SRM, and is approximately 11929 feet East and 11155 feet South from the NW corner of Section 8, Township 7S, Range 18E, G&SRM, Pinal County, Arizona.

The undersigned claims the ground as depicted on the map that is attached to a copy of this Notice of Location filed in the office of the County Recorder, Pinal County, Arizona.

The claim has been monumented in accordance with State and Federal law. Corner, end centers and location monuments are posts,  $1-1/2^{"} \times 1-1/2^{"} \times 5'$  projecting at least 4' above the ground.

Located, dated and posted on the ground the 12th day of November, 2015.

KENNECOTT EXPLORATION COMPANY

ERE

By: Erik Best, its Operating Officer

UT

U

w

0

GA120 GA110 G4727 601049 G42 400049		GRA33 - CRA3A				15			GAA30	GA437 A435	<u>988</u>	GA099	1	. GA101 •	1-GA102	4					13
		GA1	123	• G	A124	1		-	1		GA125	GA126	GA127	GA128	GA129	GA130	GA131	GA132	GA 133		
21	0 • GA145	7 • GA146	8 • GA147	GA148	• GA149	• GA150	• GA151	• GA152	• GA153	• GA154	GA134	GA135	GA136	GA137	CGA138	GA139	GA140	GA141 •	GA142	GA143	
	0A150	8 🕶 GA157	9 🔸 GA158	) 🕶 GA159	• GA160	• GA161	• GA162	• GA163	GA164	• GA165	• GA442	• GA443	• GA444	• GA445	GA446 A GA177 G	1	• GA179	GA180	GA181	GA182	GA183 44
	GA107	GA168	GA169	GA170	GA171	GA172	GA173	GA174	GA175	GA176	GA447	G 448	GA49	GA450	GA451	GA436	GA437	GA438	GA439	GA440 GA184	GA185
28						27		C	6A441		• GA507	GA508	GA509	GA510	24511 <b>5</b>	GA499	GA500	GA501	• GA502	9493	GA494

Lode Mining Claim Map of the **GA123** Lode Claim, attached to and made a part of the Location Notice

Map Scale: 1 ''' = 2000'

The Claim is located in: Section(s) 21, 22, T7S, R18E, G&SRM, Pinal County, Arizona.

TIE: The Location Monument of this claim is approximately 11929 feet East and 11155 feet South from the NW corner of Section 8, T7S, R18E, G&SRM, Pinal County, Arizona. The claim is 1440' long x 600' wide.

Monuments are  $1-1/2'' \ge 1-1/2'' \ge 5''$  wood posts projecting at least four feet above the ground. Location monument is set 50' inside the East endline along the center of the claim as depicted.

AMC436093

D

H<sub>C</sub>

4

5

0

0

When recorded return to: Kennecott Exploration Company 224 North 2200 West Salt Lake City, UT 84116 Attn: Land Department

#### ARIZONA NOTICE OF LOCATION (LODE CLAIM)

NOTICE IS HEREBY GIVEN THAT KENNECOTT EXPLORATION COMPANY, whose mailing address is 224 North 2200 West, Salt Lake City, Utah 84116 by its undersigned officer, makes this location of the <u>GA124 Lode Mining Claim</u>, in Pinal County, Arizona.

Quarter	C		South, and said claim is within the
Quarter	Section	Township	Range
NW	22		nunge
	al County, Arizo	7S	18E

This claim is 1160 feet in length and 560 feet in width. This Notice of Location is posted on the centerline of the claim. The claim runs from the location monument on which this notice is posted 1110 feet in a northerly direction to the North end line and 50 feet in a southerly direction to the South end line. The claim boundaries are marked by six monuments, one at each corner and one at the center of each endline. The location monument on which this notice is posted within Section 22, Township 7S, Range 18E, Pinal County, Arizona, G&SRM, and is approximately 12037 feet East and 11163 feet South from the NW corner of Section 8, Township 7S, Range 18E, G&SRM, Pinal County, Arizona.

The undersigned claims the ground as depicted on the map that is attached to a copy of this Notice of Location filed in the office of the County Recorder, Pinal County, Arizona.

The claim has been monumented in accordance with State and Federal law. Corner, end centers and location monuments are posts, 1-1/2" x 1-1/2" x 5' projecting at least 4' above the ground.

Located, dated and posted on the ground the 12th day of November, 2015.

KENNECOTT EXPLORATION COMPANY

By: Erik Best, its Operating Officer

GA120 GA110 G4727 6 VV49 G472 49		GAA33 - CAA3A				15			GPA30	GA437 . A435	<u>GA</u>	GA099		GA101 •	LGA102	1					13
000		GA1	23	•• G,	A124,			-			GA125	GA126	GA127	GA128	GA129	GA130	GA131	GA132	GA 133		
21	GA 150 - GA 145	GA157 • GA146	GA158 • GA147	GA159 GA148	GA160 • GA149	GA161 2 GA150	GA162 • GA151	GA163 • GA152	GA164 • GA153	GA165 • GA154	42 GA134 🔸	13 GA135 ••	4 GA136	5 GA137 •	• GA138	78 GA139	79 GA140 😁	GA141 •	GA142 •		3 44 GA144
	GA 107 -	GA168 • (	GA169	GA170 - G	GA171 🕶 G	GA172 🕶 GA	GA173 • G	GA174 • G	GA175 G	GA176 🖷 G/	GA47 •• GA442	GA48 - GA443	GA419 - GA444	GA450 •• GA445	GA451 GA446 GA177	GA436 GA178	GA437 😁 GA179	GA438 •• GA180		GA184 • GA182	GA185 GA183
28						27		(	GA441		GA507	GA508	GA509		94511 5 9	GA499	GA500	• GA501	• GA502	420 CA493	GA494

# Lode Mining Claim Map of the **GA124** Lode Claim, attached to and made a part of the Location Notice

Map Scale: 1 ''' = 2000'

The Claim is located in: Section(s) 22, T7S, R18E, G&SRM, Pinal County, Arizona.

TIE: The Location Monument of this claim is approximately 12037 feet East and 11163 feet South from the NW corner of Section 8, T7S, R18E, G&SRM, Pinal County, Arizona. The claim is 1160' long x 560' wide.

Monuments are 1-1/2" x 1-1/2" x 5' wood posts projecting at least four feet above the ground. Location monument is set 50' inside the West endline along the center of the claim as depicted.

AM

0

43

5

095

w

0

When recorded return to: Kennecott Exploration Company 224 North 2200 West Salt Lake City, UT 84116 Attn: Land Department

#### ARIZONA NOTICE OF LOCATION (LODE CLAIM)

NOTICE IS HEREBY GIVEN THAT KENNECOTT EXPLORATION COMPANY, whose mailing address is 224 North 2200 West, Salt Lake City, Utah 84116 by its undersigned officer, makes this location of the <u>GA125 Lode Mining Claim</u>, in Pinal County, Arizona.

Quarter	Section	Township	South, and said claim is within the: <u>Range</u>
SW	14	75	
NW	23	75	18E

This claim is 1500 feet in length and 600 feet in width. This Notice of Location is posted on the centerline of the claim. The claim runs from the location monument on which this notice is posted 1450 feet in a northerly direction to the North end line and 50 feet in a southerly direction to the South end line. The claim boundaries are marked by six monuments, one at each corner and one at the center of each endline. The location monument on which this notice is posted is situated within Section 23, Township 75, Range 18E, Pinal County, Arizona, G&SRM, and is approximately 16236 feet East and 11651 feet South from the NW corner of Section 8, Township 75, Range 18E, G&SRM, Pinal County, Arizona. Witness Post for NW Corner is 500' E. Witness Post for N Endline is 230' E.

The undersigned claims the ground as depicted on the map that is attached to a copy of this Notice of Location filed in the office of the County Recorder, Pinal County, Arizona.

The claim has been monumented in accordance with State and Federal law. Corner, end centers and location monuments are posts,  $1-1/2^{"} \times 1-1/2^{"} \times 5'$  projecting at least 4' above the ground.

Located, dated and posted on the ground the 5th day of November, 2015.

KENNECOTT EXPLORATION COMPANY

ER

By: Erik Best, its Operating Officer

6472, 64140		GAA33 - AA3A		1		15			GAA30 G	GA431 - 435	89 B	GA099	GA100	GA101 •	1-GA102						13
		GA1	23	G,	A124	1.	1				GA125	GA126	GA127	GA128	GA129	GA130	GA 131	GA132	GA133		
	P GA145	• GA146	• GA147	• GA148	• GA149	• GA150	• GA151	• GA152	• GA153	GA154	GA134 🔸	GA135 😁	GA136	GA137 ••	GA138	GA139	GA140 😁	GA141 ••	GA142 .	GA143 •	GA144
21	<u>04150</u>	GA157	GA158	GA159	GA160	GA161 22	GA162	GA163	GA164	GA165	GA442	GA443	GA444	GA445	GA446 N GA177 W	GA178 (	GA179 0	GA180 0	GA181 G		GA183 24 G
		-		-1	-1			8	3	-1-		0	G	U	101	<u>\</u>			0	O	U
	GA 107	GA168	GA169	GA170	GA171	GA172	GA173	GA174	GA175 -	GA176	GA447	G 448	GA419	GA450	GA451	GA436	GA437	GA438	GA439	GA440 GA184	GA185
28					2	27		G	GA441		GA507	GA508	GA509		24511 C	CA499	GA500	GA501	GA502	72 GA493	GA494

Lode Mining Claim Map of the GA125 Lode Claim, attached to and made a part of the Location Notice

Map Scale: 1 ''' = 2000'

The Claim is located in: Section(s) 14, 23, T7S, R18E, G&SRM, Pinal County, Arizona.

TIE: The Location Monument of this claim is approximately 16236 feet East and 11651 feet South from the NW corner of Section 8, T7S, R18E, G&SRM, Pinal County, Arizona. Witness Post for NW Corner is 500° E. Witness Post for N Endline is 230' E. The claim is 1500' long x 600' wide. UT

Monuments are 1-1/2" x 1-1/2" x 5' wood posts projecting at least four feet above the ground. Location monuments are generally set 50' inside the North or South endline along the center of each claim unless otherwise depicted.

0 -----J 0 S

U

AMC436096

14

w

0

When recorded return to: Kennecott Exploration Company 224 North 2200 West Salt Lake City, UT 84116 Attn: Land Department

#### ARIZONA NOTICE OF LOCATION (LODE CLAIM)

NOTICE IS HEREBY GIVEN THAT KENNECOTT EXPLORATION COMPANY, whose mailing address is 224 North 2200 West, Salt Lake City, Utah 84116 by its undersigned officer, makes this location of the <u>GA126 Lode Mining Claim</u>, in Pinal County, Arizona.

Quarter	Section	Townshin	South, and said claim is within the:
		Township	Range
SW	14	7S	18E
NW	23	75	18E

This claim is 1500 feet in length and 600 feet in width. This Notice of Location is posted on the centerline of the claim. The claim runs from the location monument on which this notice is posted 1450 feet in a northerly direction to the North end line and 50 feet in a southerly direction to the South end line. The claim boundaries are marked by six monuments, one at each corner and one at the center of each endline. The location monument on which this notice is posted within Section 23, Township 7S, Range 18E, Pinal County, Arizona, G&SRM, and is approximately 16801 feet East and 11654 feet South from the NW corner of Section 8, Township 7S, Range 18E, G&SRM, Pinal County, Arizona.

The undersigned claims the ground as depicted on the map that is attached to a copy of this Notice of Location filed in the office of the County Recorder, Pinal County, Arizona.

The claim has been monumented in accordance with State and Federal law. Corner, end centers and location monuments are posts, 1-1/2" x 1-1/2" x 5' projecting at least 4' above the ground.

Located, dated and posted on the ground the 5th day of November, 2015.

KENNECOTT EXPLORATION COMPANY

By: Erik Best, its Operating Officer

28     21       28     3168     6157     6147       67169     6157     6147     6149       67170     6157     6149     6149       67170     6157     6149     6149       67170     6157     6149     6149       67170     63150     63151     63149       67170     63171     63169     63149       63171     63171     63161     63149       63172     63161     63149     63149       63173     63161     63162     63149       63173     63162     63163     63151       63173     63165     63153     63151       63173     63155     63157     63151       63175     63155     63157     63151       63175     63155     63153     63151       63175     63155     63153     63153       63176     63155     63157     63153       63175     63155     63157     63153       63176     63155     63157     63153       63176     63155     63155     63153       63176     63155     63135     63135       63176     63445     63135       63509 <t< th=""><th>64120 GA110 6422, 600049 6422, 600049</th><th></th><th>GRA33 - CRA3A</th><th></th><th></th><th></th><th>15</th><th></th><th></th><th>GPA30 .</th><th>GA437 A435</th><th><u>6</u>8</th><th>64099</th><th>1</th><th>. GA101 •</th><th>1-GA102</th><th>1</th><th></th><th></th><th></th><th></th><th>13</th></t<>	64120 GA110 6422, 600049 6422, 600049		GRA33 - CRA3A				15			GPA30 .	GA437 A435	<u>6</u> 8	64099	1	. GA101 •	1-GA102	1					13
28     21       28     21       27     21       27     21       28     21       29     21       21     21       21     21       22     21       23     23       24     24       24     24       24     24       24     24       24     24       24     24       24     24       24     24       2417     2416       2417     2416       2417     2416       2417     2416       2417     2416       2417     2416       2417     2416       2417     2416       2444     2416       2444     2444       2444     2444       2445     2444       2445     2444       2445     2444       2445     2444       2445     2444       2445     2444       25445     2444       2445     2444       2445     2445       2445     2445       2445     2445       2445     2445       2445			1	23	• G,	A124	1.	1		1	-	GA125	GA126	GA127	GA128	GA129	GA130	GA131	GA 132	GA133		
28     28     2       28     2100     64157       64169     64157       64169     64157       64171     64159       64171     64159       64171     64159       64171     64159       64171     64159       64171     64159       64171     64161       64172     64161       64173     64161       64174     64161       64173     64161       64174     64161       64175     64161       64174     64161       64175     64161       64175     64161       64175     64161       64175     64161       64175     64165       64175     64165       64165     6443       64175     6443       6450     6443       6450     6443       6436     6443       6436     6443       6436     6445       6436     6445       6436     6445       6436     6445       6436     6445       6436     6445       6436     6445       6436     6445       6438 <td< td=""><td></td><td>0A145</td><td>• GA146</td><td>• GA147</td><td>• GA148</td><td>• GA149</td><td>• GA150</td><td>• GA151</td><td>• GA152</td><td>• GA153</td><td>• GA154</td><td>GA134</td><td>GA135</td><td>GA136</td><td>GA137</td><td>GA138 🔸</td><td>GA139</td><td>GA140</td><td>GA141 •</td><td>3A142 🔸</td><td>3A143 •</td><td>SA144</td></td<>		0A145	• GA146	• GA147	• GA148	• GA149	• GA150	• GA151	• GA152	• GA153	• GA154	GA134	GA135	GA136	GA137	GA138 🔸	GA139	GA140	GA141 •	3A142 🔸	3A143 •	SA144
28 28 64169 64170 64170 64171 64173 64171 64173 64174 64175 64174 64175 64155 641756 641756 641756 641756 641756 641756 641756 641756 641756 641	5	0×150	• GA157	GA158	• GA159	GA160		GA162	GA163	GA164	GA165	3A442	SA443	SA444	3A445	23		-				4
CA441 GA400 GA200 GA400 CA400		GA 107	GA168	GA169	GA170	GA171	GA172	GA173	GA174	GA175 -			-8	•	2	9th	<u>`s</u>	8	-8		•	-8
	28						27		G	GA441			GA508 G		•	G/2011 50 . G	GA499	GA500	GA501	-		

Lode Mining Claim Map of the **GA126** Lode Claim, attached to and made a part of the Location Notice

The Claim is located in: Section(s) 14, 23, T7S, R18E, G&SRM, Pinal County, Arizona.

TIE: The Location Monument of this claim is approximately 16801 feet East and 11654 feet South from the NW corner of Section 8, T7S, R18E, G&SRM, Pinal County, Arizona. The claim is 1500' long x 600' wide.

Monuments are  $1-1/2'' \times 1-1/2'' \times 5'$  wood posts projecting at least four feet above the ground. Location monuments are generally set 50' inside the North or South endline along the center of each claim unless otherwise depicted.

w

When recorded return to: Kennecott Exploration Company 224 North 2200 West Salt Lake City, UT 84116 Attn: Land Department

#### ARIZONA NOTICE OF LOCATION (LODE CLAIM)

NOTICE IS HEREBY GIVEN THAT KENNECOTT EXPLORATION COMPANY, whose mailing address is 224 North 2200 West, Salt Lake City, Utah 84116 by its undersigned officer, makes this location of the <u>GA127 Lode Mining Claim</u>, in Pinal County, Arizona.

Quarter	Section	Township	South, and said claim is within the:
SW			Range
300	14	<b>7</b> S	18E
NW	23	75	18E

This claim is 1500 feet in length and 600 feet in width. This Notice of Location is posted on the centerline of the claim. The claim runs from the location monument on which this notice is posted 1450 feet in a northerly direction to the North end line and 50 feet in a southerly direction to the South end line. The claim boundaries are marked by six monuments, one at each corner and one at the center of each endline. The location monument on which this notice is posted is situated within Section 23, Township 7S, Range 18E, Pinal County, Arizona, G&SRM, and is approximately 17369 feet East and 11654 feet South from the NW corner of Section 8, Township 7S, Range 18E, G&SRM, Pinal County, Arizona.

The undersigned claims the ground as depicted on the map that is attached to a copy of this Notice of Location filed in the office of the County Recorder, Pinal County, Arizona.

The claim has been monumented in accordance with State and Federal law. Corner, end centers and location monuments are posts, 1-1/2" x 1-1/2" x 5' projecting at least 4' above the ground.

Located, dated and posted on the ground the 5th day of November, 2015.

KENNECOTT EXPLORATION COMPANY

By: Erik Best, its Operating Officer

11

GATZO GATIO		GRA33 - RA3A				15			GRADO G	GA437 A435	88 BA	GA099	1	. GA101 •	1 GA102	4					13
		GA1	23	G,	A124		1	1		-1	GA125	GA126	GA127	GA128	GA129	GA130	GA131	GA 132	GA 133		
21	0 0 0A145	• GA146	• GA147	GA148	• GA149	50 GA150	• GA151	• GA152	• GA153	• GA154	GA134	GA135	GA136	GA137	GA138	GA139	GA140	GA141 .	GA142	GA143	GA144
	- GA 150	• GA157	GA158	🕶 GA159	• GA160	• GA161	• GA162	• GA163	- GA164	• GA165	GA442	GA443	GA444	GA445	GA446 N		• GA179	• GA180	• GA181	GA182	GA183 44
	GAIOT	GA168	GA169	GA170	GA171	GA172	GA173	GA174	GA175 -	GA176	GA447	G 448	GA49 -	GA450	GA451	GA436	GA437	GA438	GA439	GA184	GA185
28						27		G	6A441	-	GA507	GA508	GA509	GA510	94511 C	GA499	A. GA500	GA501	GA502	72.00 J G 493	GA494

# Lode Mining Claim Map of the **GA127** Lode Claim, attached to and made a part of the Location Notice

Map Scale: 1 ''' = 2000'

The Claim is located in: Section(s) 14, 23, T7S, R18E, G&SRM, Pinal County, Arizona.

TIE: The Location Monument of this claim is approximately 17369 feet East and 11654 feet South from the NW corner of Section 8, T7S, R18E, G&SRM, Pinal County, Arizona. The claim is 1500' long x 600' wide.

Monuments are  $1-1/2'' \times 1-1/2'' \times 5'$  wood posts projecting at least four feet above the ground. Exactly monuments are generally set 50' inside the North or South endline along the center of each claim unless otherwise depicted.

AMC436098

4

When recorded return to: Kennecott Exploration Company 224 North 2200 West Salt Lake City, UT 84116 Attn: Land Department

#### ARIZONA NOTICE OF LOCATION (LODE CLAIM)

NOTICE IS HEREBY GIVEN THAT KENNECOTT EXPLORATION COMPANY, whose mailing address is 224 North 2200 West, Salt Lake City, Utah 84116 by its undersigned officer, makes this location of the <u>GA128 Lode Mining Claim</u>, in Pinal County, Arizona.

				South, and said claim is within the:
Qua	arter <u>S</u>	ection	Township	Range
SW	1	4	75	18E
NW	2 SRM, Pinal Co		<b>7</b> S	18E

This claim is 1500 feet in length and 600 feet in width. This Notice of Location is posted on the centerline of the claim. The claim runs from the location monument on which this notice is posted 1450 feet in a northerly direction to the North end line and 50 feet in a southerly direction to the South end line. The claim boundaries are marked by six monuments, one at each corner and one at the center of each endline. The location monument on which this notice is posted within Section 23, Township 7S, Range 18E, Pinal County, Arizona, G&SRM, and is approximately 17939 feet East and 11651 feet South from the NW corner of Section 8, Township 7S, Range 18E, G&SRM, Pinal County, Arizona.

The undersigned claims the ground as depicted on the map that is attached to a copy of this Notice of Location filed in the office of the County Recorder, Pinal County, Arizona.

The claim has been monumented in accordance with State and Federal law. Corner, end centers and location monuments are posts, 1-1/2" x 1-1/2" x 5' projecting at least 4' above the ground.

Located, dated and posted on the ground the 5th day of November, 2015.

KENNECOTT EXPLORATION COMPANY

ER

By: Erik Best, its Operating Officer

GA120 GA110 GA727 6 UV4D GA7, 0 UV4D		GAA33 - CAA3A			-	15			Ghago .	GA437 A435	<u>5</u> 8	GA099	1	GA101 •	LGA162	4					13
		GA1	23	• G,	A124	1	1			+	GA125	GA126	GA127	GA128	GA129	GA130	GA131	GA 132	GA133		
21	0 - GA145	7 • GA146	3 • GA147	GA148	• GA149	50 GA150	• GA151	• GA152	• GA153	• GA154	GA134	GA135	GA136	GA137 •	C GA138	GA139	GA140	GA141 ••	GA142	GA143 •	GA144
	GA150	3 •• GA157	GA158	6A159	• GA160	• GA161	• GA162	• GA163	GA164	🕶 GA165	• GA442	• GA443	• GA444	• GA445	GA446 N	GA178	• GA179	GA180	GA181	GA182	GA183 44
	GA107	GA168	GA169	GA170	GA171	GA172	GA173	GA174	GA175 -	GA176	GA447	G <b>A</b> 448	GA49	GA450	GA451	GA436	GA437	GA438	GA439	GA184	GA185
28				2 1 2 2		27		G	6A441		• GA507	• GA508	GA509	GA510	94511 C	GA499	A. GA500	GA501	• GA502	720 CA493	GA494

### Lode Mining Claim Map of the **GA128** Lode Claim, attached to and made a part of the Location Notice

Map Scale: 1 ''' = 2000'

The Claim is located in: Section(s) 14, 23, T7S, R18E, G&SRM, Pinal County, Arizona.

TIE: The Location Monument of this claim is approximately 17939 feet East and 11651 feet South from the NW corner of Section 8, T7S, R18E, G&SRM, Pinal County, Arizona. The claim is 1500' long x 600' wide.

Monuments are  $1-1/2'' \times 1-1/2'' \times 5'$  wood posts projecting at least four feet above the ground. Location monuments are generally set 50' inside the North or South endline along the center of each claim unless otherwise depicted.

THE.

0 -----S

5

0 0

0

J w

0

When recorded return to: Kennecott Exploration Company 224 North 2200 West Salt Lake City, UT 84116 **Attn: Land Department** 

#### **ARIZONA NOTICE OF LOCATION** (LODE CLAIM)

NOTICE IS HEREBY GIVEN THAT KENNECOTT EXPLORATION COMPANY, whose mailing address is 224 North 2200 West, Salt Lake City, Utah 84116 by its undersigned officer, makes this location of the GA129 Lode Mining Claim, in Pinal County, Arizona.

The general course of the claim is from the North to South, and said claim is within the:

Quarter	Section	Township	Range	
SE	14	7S	18E	
SW	14	75		
NE	23		18E	
NW		<b>7S</b>	18E	
	23	7S	18E	
G&SRM, Pin	al County, Arizo	na		

This claim is 1500 feet in length and 600 feet in width. This Notice of Location is posted on the centerline of the claim. The claim runs from the location monument on which this notice is posted 1450 feet in a northerly direction to the North end line and 50 feet in a southerly direction to the South end line. The claim boundaries are marked by six monuments, one at each corner and one at the center of each endline. The location monument on which this notice is posted is situated within Section 23, Township 7S, Range 18E, Pinal County, Arizona, G&SRM, and is approximately 18504 feet East and 11653 feet South from the NW corner of Section 8, Township 7S, Range 18E, G&SRM, Pinal County, Arizona.

The undersigned claims the ground as depicted on the map that is attached to a copy of this Notice of Location filed in the office of the County Recorder, Pinal County, Arizona.

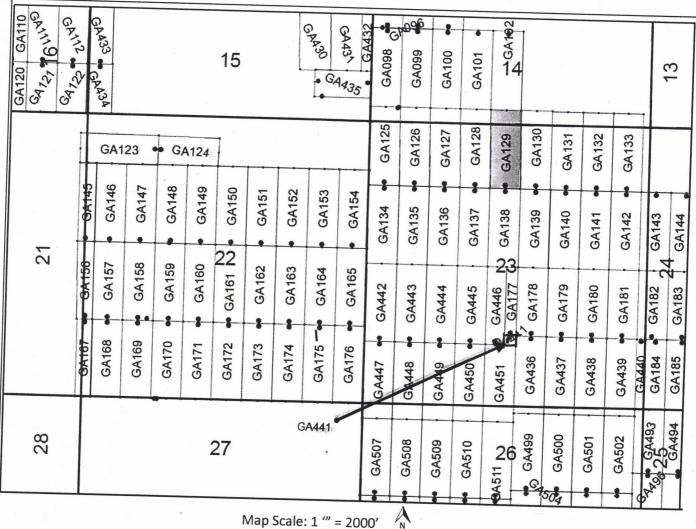
The claim has been monumented in accordance with State and Federal law. Corner, end centers and location monuments are posts, 1-1/2" x 1-1/2" x 5' projecting at least 4' above the ground.

Located, dated and posted on the ground the 5th day of November, 2015.

KENNECOTT EXPLORATION COMPANY

E Der

By: Erik Best, its Operating Officer



### Lode Mining Claim Map of the **GA129** Lode Claim, attached to and made a part of the Location Notice

The Claim is located in: Section(s) 14, 23, T7S, R18E, G&SRM, Pinal County, Arizona.

TIE: The Location Monument of this claim is approximately 18504 feet East and 11653 feet South from the NW corner of Section 8, T7S, R18E, G&SRM, Pinal County, Arizona. The claim is 1500' long x 600' wide

Monuments are  $1-1/2'' \times 1-1/2'' \times 5'$  wood posts projecting at least four feet above the ground. Location monuments are generally set 50' inside the North or South endline along the center of each claim unless otherwise depicted.

When recorded return to: Kennecott Exploration Company 224 North 2200 West Salt Lake City, UT 84116 Attn: Land Department

#### ARIZONA NOTICE OF LOCATION (LODE CLAIM)

NOTICE IS HEREBY GIVEN THAT KENNECOTT EXPLORATION COMPANY, whose mailing address is 224 North 2200 West, Salt Lake City, Utah 84116 by its undersigned officer, makes this location of the <u>GA130 Lode Mining Claim</u>, in Pinal County, Arizona.

Township	Section	e general course o <u>Quarter</u>	
75	14	SE	
	22	NE	
7S	23 al County, Arizo	NE G&SRM, Pin	

This claim is 1500 feet in length and 600 feet in width. This Notice of Location is posted on the centerline of the claim. The claim runs from the location monument on which this notice is posted 1450 feet in a northerly direction to the North end line and 50 feet in a southerly direction to the South end line. The claim boundaries are marked by six monuments, one at each corner and one at the center of each endline. The location monument on which this notice is posted is situated within Section 23, Township 7S, Range 18E, Pinal County, Arizona, G&SRM, and is approximately 19076 feet East and 11648 feet South from the NW corner of Section 8, Township 7S, Range 18E, G&SRM, Pinal County, Arizona.

The undersigned claims the ground as depicted on the map that is attached to a copy of this Notice of Location filed in the office of the County Recorder, Pinal County, Arizona.

The claim has been monumented in accordance with State and Federal law. Corner, end centers and location monuments are posts, 1-1/2" x 1-1/2" x 5' projecting at least 4' above the ground.

Located, dated and posted on the ground the 5th day of November, 2015.

KENNECOTT EXPLORATION COMPANY

E B

By: Erik Best, its Operating Officer

T

3

0

1 1

AN

CATO CATO CALLAD		GAA33 - AA3A				15			GAA30 G	GA431 A35	998 EA	GA099	GA100	. GA101 •	-1-GA102	1					13
		GA1	23	• G,	A124	1.	1	-	+		GA125	GA126	GA127	GA128	GA129	GA130	GA 131	GA 132	GA 133		
21	- GA145	• GA146	• GA147	• GA148	• GA149	50 GA150	• GA151	• GA152	• GA153	• GA154	GA134 🔸	GA135 🔸	GA136 ••	GA137 ••	GA138	GA139	GA140	GA141	GA142 🔸	GA143	GA144
	- CA 150	• GA157	GA158	• GA159	- GA160	• GA161	🕶 GA162	• GA163	- GA164	• GA165	GA442	GA443	GA444	GA445	GA446 N GA177 C	1	GA179	GA180	GA181	GA182	GA183 44
	GA107	GA168	GA169	GA170	GA171	GA172	GA173	GA174	GA175 -	GA176	GA447	GA48	GA49	GA450	GA451	GA436	GA437	GA438	GA439	GA184	GA185
28						27		G	A441		GA507	GA508	GA509	GA510	94511 <b>5</b>	SA499	64500	GA501	GA502	7200 75 4493	GA494

Lode Mining Claim Map of the **GA130** Lode Claim, attached to and made a part of the Location Notice

Map Scale: 1 ''' = 2000'

The Claim is located in: Section(s) 14, 23, T7S, R18E, G&SRM, Pinal County, Arizona.

TIE: The Location Monument of this claim is approximately 19076 feet East and 11648 feet South from the NW corner of Section 8, T7S, R18E, G&SRM, Pinal County, Arizona. The claim is 1500' long x 600' wide.

Monuments are  $1-1/2'' \times 1-1/2'' \times 5'$  wood posts projecting at least four feet above the ground. Location monuments are generally set 50' inside the North or South endline along the center of each claim unless otherwise depicted.

AMC436100

U W

000

When recorded return to: Kennecott Exploration Company 224 North 2200 West Salt Lake City, UT 84116 Attn: Land Department

#### ARIZONA NOTICE OF LOCATION (LODE CLAIM)

NOTICE IS HEREBY GIVEN THAT KENNECOTT EXPLORATION COMPANY, whose mailing address is 224 North 2200 West, Salt Lake City, Utah 84116 by its undersigned officer, makes this location of the <u>GA131 Lode Mining Claim</u>, in Pinal County, Arizona.

Q	uarter	Section	Township	South, and said claim is within the:
SE	-			Range
31		14	7S	18E
N	E	23	75	18E

This claim is 1500 feet in length and 600 feet in width. This Notice of Location is posted on the centerline of the claim. The claim runs from the location monument on which this notice is posted 1450 feet in a northerly direction to the North end line and 50 feet in a southerly direction to the South end line. The claim boundaries are marked by six monuments, one at each corner and one at the center of each endline. The location monument on which this notice is posted is situated within Section 23, Township 7S, Range 18E, Pinal County, Arizona, G&SRM, and is approximately 19641 feet East and 11657 feet South from the NW corner of Section 8, Township 7S, Range 18E, G&SRM, Pinal County, Arizona.

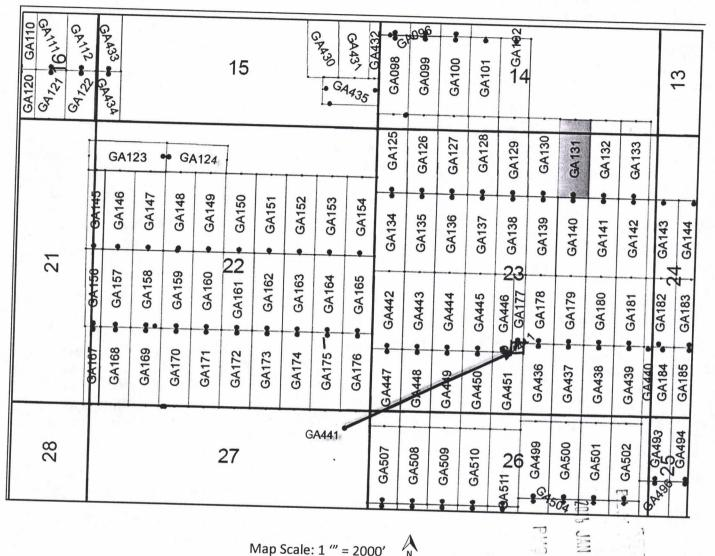
The undersigned claims the ground as depicted on the map that is attached to a copy of this? Notice of Location filed in the office of the County Recorder, Pinal County, Arizona.

The claim has been monumented in accordance with State and Federal law. Corner, end centers and location monuments are posts, 1-1/2" x 1-1/2" x 5' projecting at least 4' above theground.

Located, dated and posted on the ground the 5th day of November, 2015.

KENNECOTT EXPLORATION COMPANY

By: Erik Best, its Operating Officer



### Lode Mining Claim Map of the GA131 Lode Claim, attached to and made a part of the Location Notice

Map Scale: 1 ''' = 2000'

The Claim is located in: Section(s) 14, 23, T7S, R18E, G&SRM, Pinal County, Arizona.

TIE: The Location Monument of this claim is approximately 19641 feet East and 11657 feet South from the NW corner of Section 8, T7S, R18E, G&SRM, Pinal County, Arizona. The claim is 1500' long x 600' wide.

Monuments are 1-1/2" x 1-1/2" x 5' wood posts projecting at least four feet above the ground. Location monuments are generally set 50' inside the North or South endline along the center of each claim unless otherwise depicted.

ū

U

AMC436102

When recorded return to: Kennecott Exploration Company 224 North 2200 West Salt Lake City, UT 84116 Attn: Land Department

#### ARIZONA NOTICE OF LOCATION (LODE CLAIM)

NOTICE IS HEREBY GIVEN THAT KENNECOTT EXPLORATION COMPANY, whose mailing address is 224 North 2200 West, Salt Lake City, Utah 84116 by its undersigned officer, makes this location of the <u>GA132 Lode Mining Claim</u>, in Pinal County, Arizona.

Quarter	Section	Township	South, and said claim is within t Range
SE	14		
ALE		75	18E
NE	23	7S	18E

This claim is 1500 feet in length and 600 feet in width. This Notice of Location is posted on the centerline of the claim. The claim runs from the location monument on which this notice is posted 1450 feet in a northerly direction to the North end line and 50 feet in a southerly direction to the South end line. The claim boundaries are marked by six monuments, one at each corner and one at the center of each endline. The location monument on which this notice is posted within Section 23, Township 7S, Range 18E, Pinal County, Arizona, G&SRM, and is approximately 20214 feet East and 11656 feet South from the NW corner of Section 8, Township 7S, Range 18E, G&SRM, Pinal County, Arizona.

The undersigned claims the ground as depicted on the map that is attached to a copy of this Notice of Location filed in the office of the County Recorder, Pinal County, Arizona.

The claim has been monumented in accordance with State and Federal law. Corner, end 51 centers and location monuments are posts,  $1-1/2'' \times 1-1/2'' \times 5'$  projecting at least 4' above the ground.

Located, dated and posted on the ground the 5th day of November, 2015.

By: Erik Best, its Operating Officer

GAZZY GUNUD		GAA33 - AA3A		2 <sup>8</sup>		15			GAA30 .	GA431 A435	89 B	GA099	GA100	. GA101 •	1-GA102	1					13
		GA1	23	• G,	A124	1.	1	+	+		GA125	GA126	GA127	GA128	GA129	GA130	GA131	GA132	GA133		
21	• GA145	• GA146	• GA147	• GA148	• GA149	50 GA150	• GA151	• GA152	• GA153	• GA154	GA134 🔸	GA135 ••	GA136	GA137 ••	GA138	GA139	GA140	GA141 •	GA142 🔸	GA143 •	GA144
	- GA150	• GA157	GA158	🕶 GA159	• GA160	• GA161	• GA162	• GA163	- GA164	• GA165	GA442	GA443	GA444	GA445	GA446 N GA177 C	GA178	• GA179	• GA180	• GA181	GA182	GA183 44
	GA 101	GA168	GA169	GA170	GA171	GA172	GA173	GA174	GA175 -	GA176	GA447	G448	GA49	GA450	GA451	GA436	GA437	GA438	GA439	GA184	GA185
28						27		G	GA441		GA507	GA508	GA509	GA510	94511 <b>5</b>	S GA499	A GA500	0 GA501		750 7 5 493	GA494

Lode Mining Claim Map of the **GA132** Lode Claim, attached to and made a part of the Location Notice

Map Scale: 1 ''' = 2000'

The Claim is located in: Section(s) 14, 23, T7S, R18E, G&SRM, Pinal County, Arizona.

TIE: The Location Monument of this claim is approximately 20214 feet East and 11656 feet South from the NW corner of Section 8, T7S, R18E, G&SRM, Pinal County, Arizona. The claim is 1500' long x 600' wide.

Monuments are  $1-1/2'' \times 1-1/2'' \times 5'$  wood posts projecting at least four feet above the ground. Location monuments are generally set 50' inside the North or South endline along the center of each claim unless otherwise depicted.

MC436102

AMC436103

When recorded return to: Kennecott Exploration Company 224 North 2200 West Salt Lake City, UT 84116 Attn: Land Department

#### ARIZONA NOTICE OF LOCATION (LODE CLAIM)

NOTICE IS HEREBY GIVEN THAT KENNECOTT EXPLORATION COMPANY, whose mailing address is 224 North 2200 West, Salt Lake City, Utah 84116 by its undersigned officer, makes this location of the <u>GA133 Lode Mining Claim</u>, in Pinal County, Arizona.

Quarter	Section	Township	South, and said claim is within the: Range
SE	14	75	
NE	23	75	18E 18E

This claim is 1500 feet in length and 600 feet in width. This Notice of Location is posted on the centerline of the claim. The claim runs from the location monument on which this notice is posted 1450 feet in a northerly direction to the North end line and 50 feet in a southerly direction to the South end line. The claim boundaries are marked by six monuments, one at each corner and one at the center of each endline. The location monument on which this notice is posted within Section 23, Township 7S, Range 18E, Pinal County, Arizona, G&SRM, and is approximately 20781 feet East and 11656 feet South from the NW corner of Section 8, Township 7S, Range 18E, G&SRM, Pinal County, Arizona.

The undersigned claims the ground as depicted on the map that is attached to a copy of this Notice of Location filed in the office of the County Recorder, Pinal County, Arizona.

The claim has been monumented in accordance with State and Federal law. Corner, end centers and location monuments are posts,  $1-1/2^{"} \times 1-1/2^{"} \times 5^{'}$  projecting at least 4' above the ground.

Located, dated and posted on the ground the 5th day of November, 2015.

By: Erik Best, its Operating Officer

GA120 GA110 GA727 6 UV49 GA72 49		GAA33 - AA3A				15			GAA30 .	GA431 A435	6A 98	GA099	GA100	GA101 •	-LGA102	4					13
		GA1	123	• G,	A124	1.	1	+	-		GA125	GA126	GA127	GA128	GA129	GA130	GA 131	GA132	GA133		
21	9A145	• GA146	• GA147	• GA148	• GA149	50 GA150	• GA151	• GA152	• GA153	• GA154	GA134	GA135	GA136	GA137 ••	GA138	GA139	GA140	GA141 -	GA142	GA143 •	GA144
	- GA 150	🕶 GA157	GA158	• GA159	- GA160	• GA161	• GA162	• GA163	GA164	• GA165	GA442	GA443	GA444	GA445	GA446 N GA177 CU		GA179	GA180	GA181	GA182	GA183 44
	GAIOT	GA168	GA169	GA170	GA171	GA172	GA173	GA174	GA175 -	GA176	GA447 -	G <b>a</b> 448	GA419 -	GA450	GA451	GA436	GA437 😁	GA438 😁		GA184	GA185
28						27		C	GA441		GA507	GA508	GA509		94511 C	GA499	GA500	• GA501	GA502	720 - GA493	GA494

Lode Mining Claim Map of the **GA133** Lode Claim, attached to and made a part of the Location Notice

Map Scale: 1 ''' = 2000'

The Claim is located in: Section(s) 14, 23, T7S, R18E, G&SRM, Pinal County, Arizona.

TIE: The Location Monument of this claim is approximately 20781 feet East and 11656 feet South from the NW corner of Section 8, T7S, R18E, G&SRM, Pinal County, Arizona. The claim is 1500' long x 600' wide.

Monuments are  $1-1/2'' \times 1-1/2'' \times 5'$  wood posts projecting at least four feet above the ground. Location monuments are generally set 50' inside the North or South endline along the center of each claim unless otherwise depicted.

AMC436103

; -

U

w

. 1

When recorded return to: Kennecott Exploration Company 224 North 2200 West Salt Lake City, UT 84116 Attn: Land Department

#### ARIZONA NOTICE OF LOCATION (LODE CLAIM)

NOTICE IS HEREBY GIVEN THAT KENNECOTT EXPLORATION COMPANY, whose mailing address is 224 North 2200 West, Salt Lake City, Utah 84116 by its undersigned officer, makes this location of the <u>GA134 Lode Mining Claim</u>, in Pinal County, Arizona.

The general course of the claim is from the North to South, and said claim is within the:QuarterSectionTownshipRangeNW237518EG&SRM, Pinal County, Arizona.

This claim is 1500 feet in length and 600 feet in width. This Notice of Location is posted on the centerline of the claim. The claim runs from the location monument on which this notice is posted 50 feet in a northerly direction to the North end line and 1450 feet in a southerly direction to the South end line. The claim boundaries are marked by six monuments, one at each corner and one at the center of each endline. The location monument on which this notice is posted is situated within Section 23, Township 7S, Range 18E, Pinal County, Arizona, G&SRM, and is approximately 16239 feet East and 11766 feet South from the NW corner of Section 8, Township 7S, Range 18E, G&SRM, Pinal County, Arizona.

The undersigned claims the ground as depicted on the map that is attached to a copy of this Notice of Location filed in the office of the County Recorder, Pinal County, Arizona.

The claim has been monumented in accordance with State and Federal law. Corner, end centers and location monuments are posts,  $1-1/2'' \times 1-1/2'' \times 5'$  projecting at least 4' above the ground.

Located, dated and posted on the ground the 5th day of November, 2015.

By: Erik Best, its Operating Officer

64120 64110 6427 600049		GAA33 - AA3A				15			GAA30 G	GA431 A435	86 86	GA099	GA100	GA101 •	1 GA 102	1					S.
		GA1	23	G,	A124	1.	1	1		•	GA125	GA126	GA127	GA128	GA129	GA130	GA 131	GA 132	GA133		
21	0 - GA145	•	8 • GA147	• GA148	• GA149	• GA150	• GA151	• GA152	•	• GA154	GA134 ••	GA135	GA136 ••	GA137 ••	GA138	GA139	GA140	GA141 ••	GA142 ••	GA143	4 GA144
	7 - GA 150	8 🔸 GA157	9 🐈 GA158	0 🕶 GA159	GA160	• GA161	GA162	• GA163	GA164	🕶 GA165	• GA442	• GA443	• GA444	• GA445	GA446 N GA177 C	1	• GA179	• GA180	• GA181	• GA182	GA183
	GA 107	GA168	GA169	GA170	GA171	GA172	GA173	GA174	GA175	GA176	GA447	GA48	GA49	GA450	GA451	GA436	GA437	GA438	GA439	GA184	GA185
28						27		C	GA441		• GA507	• GA508	GA509	GA510	9A511 5	GA499	GA500	GA501	GA502	7400 75 GA493	GA494

### Lode Mining Claim Map of the GA134 Lode Claim, attached to and made a part of the Location Notice

Map Scale: 1 ''' = 2000'

The Claim is located in: Section(s) 23, T7S, R18E, G&SRM, Pinal County, Arizona.

5 TIE: The Location Monument of this claim is approximately 16239 feet East and 11766 feet South from the NW corner of Section 8, T7S, R18E, G&SRM, Pinal County, Arizona. The claim is 1500' long x 600'-wide.

Monuments are 1-1/2" x 1-1/2" x 5' wood posts projecting at least four feet above the ground. Location monuments are generally set 50' inside the North or South endline along the center of each claim unless otherwise depicted.

0 -5

------

. 1

AMC 436105

5 P 3:00

When recorded return to: Kennecott Exploration Company 224 North 2200 West Salt Lake City, UT 84116 Attn: Land Department

#### ARIZONA NOTICE OF LOCATION (LODE CLAIM)

NOTICE IS HEREBY GIVEN THAT KENNECOTT EXPLORATION COMPANY, whose mailing address is 224 North 2200 West, Salt Lake City, Utah 84116 by its undersigned officer, makes this location of the <u>GA135 Lode Mining Claim</u>, in Pinal County, Arizona.

The general cours	se of the claim is f	rom the North to	South and an	al _ 1 _ 1 _ 1 _ 1	
Quarter	Section	Township		d claim is wi	thin the:
NW	23	75	<u>Range</u> 18E		
G&SRM, I	Pinal County, Arizo	ona.	TOE	5 m	

This claim is 1500 feet in length and 600 feet in width. This Notice of Location is posted on the centerline of the claim. The claim runs from the location monument on which this notice is posted 50 feet in a northerly direction to the North end line and 1450 feet in a southerly direction to the South end line. The claim boundaries are marked by six monuments, one at each corner and one at the center of each endline. The location monument on which this notice is posted is situated within Section 23, Township 7S, Range 18E, Pinal County, Arizona, G&SRM, and is approximately 16807 feet East and 11766 feet South from the NW corner of Section 8, Township 7S, Range 18E, G&SRM, Pinal County, Arizona.

The undersigned claims the ground as depicted on the map that is attached to a copy of this Notice of Location filed in the office of the County Recorder, Pinal County, Arizona.

The claim has been monumented in accordance with State and Federal law. Corner, end centers and location monuments are posts, 1-1/2" x 1-1/2" x 5' projecting at least 4' above the ground.

Located, dated and posted on the ground the 5th day of November, 2015.

By: Erik Best, its Operating Officer

	000								1	1				1	1							
21     21       GA107     GA157     GA146       GA168     GA157     GA146       GA169     GA158     GA147       GA169     GA158     GA147       GA170     GA159     GA148       GA170     GA159     GA148       GA171     GA159     GA149       GA171     GA150     GA149       GA172     GA161     GA151       GA173     GA161     GA151       GA173     GA161     GA151       GA173     GA161     GA151       GA173     GA161     GA151       GA174     GA162     GA151       GA173     GA163     GA153       GA174     GA165     GA153       GA175     GA165     GA153       GA175     GA165     GA154       GA175     GA165     GA153       GA175     GA165     GA153       GA447     GA443     GA134       GA451     GA445     GA135       GA451     GA445     GA135       GA451     GA445     GA136       GA451     GA445     GA136       GA451     GA445     GA136       GA451     GA445     GA137       GA451     GA445	64120 64110 8472, 611049						15					<u>6</u> 8	1		GA101	1- 1- 1-	1					13
21         CA101       CA150         GA169       GA157         GA169       GA159         GA170       GA159         GA171       GA159         GA171       GA159         GA171       GA159         GA171       GA159         GA171       GA150         GA173       GA160         GA173       GA161         GA173       GA161         GA174       GA161         GA175       GA161         GA174       GA161         GA175       GA161         GA175       GA161         GA176       GA165         GA176       GA165         GA176       GA165         GA176       GA165         GA176       GA164         GA176       GA165         GA142       GA165         GA143       GA165         GA445       GA164         GA446       GA145         GA456       GA145         GA456       GA145         GA457       GA145         GA456       GA177         GA456       GA177         GA36       GA180<			GA1	23	• G,	A124	1.	1	1			GA125	GA126	GA127	GA128	GA129	GA130	GA131	GA132	GA133		
21     21       CA161     CA161     CA150       CA168     CA151     CA158       GA170     CA159     CA158       GA171     CA150     CA159       GA173     CA161     N       GA174     CA161     N       GA175     GA161     N       GA174     CA161     N       GA175     GA161     N       GA175     GA164     N       GA175     GA165     GA165       GA175     GA445     GA445       GA451     GA445     N       GA438     GA436     N       GA438     GA445     N       GA451     GA445     N       GA451     GA445     N       GA451     GA445     N       GA438     GA445     N       GA439     GA436     N       GA439     GA177		OK145	• GA146	• GA147	GA148	• GA149	GA150	GA151	GA152	GA153	GA154	GA134 +	GA135 -	3A136	SA137	3A138	3A139	A140 ••	A141 •	A142	A143 •	A144
GA167 GA169 GA169 GA170 GA171 GA171 GA171 GA175	21	0A 150	GA157	GA158	GA159	GA160	GA161 22	GA162	GA163	GA164	GA165		a source and a source of the s			23		<b> </b>				4
		GAIOT	GA168	GA169	GA170	GA171 •	-8-	GA173 😁	GA174 😁	GA175	GA176 😁	:	:	:	:	St	<u>`</u> *	8	8	8	•	+1
	28						27		G	A441	-	-		-			0					

# Lode Mining Claim Map of the **GA135** Lode Claim, attached to and made a part of the Location Notice

Map Scale: 1 ''' = 2000'

The Claim is located in: Section(s) 23, T7S, R18E, G&SRM, Pinal County, Arizona.

TIE: The Location Monument of this claim is approximately 16807 feet East and 11766 feet South from the NW corner of Section 8, T7S, R18E, G&SRM, Pinal County, Arizona. The claim is 1500' long x 600' wide.

Monuments are  $1-1/2'' \times 1-1/2'' \times 5'$  wood posts projecting at least four feet above the ground. Location monuments are generally set 50' inside the North or South endline along the center of each claim unless otherwise depicted.

AMC43610

S

10

2016 JUN 15

D

MC

436

06

When recorded return to: Kennecott Exploration Company 224 North 2200 West Salt Lake City, UT 84116 Attn: Land Department

#### ARIZONA NOTICE OF LOCATION (LODE CLAIM)

NOTICE IS HEREBY GIVEN THAT KENNECOTT EXPLORATION COMPANY, whose mailing address is 224 North 2200 West, Salt Lake City, Utah 84116 by its undersigned officer, makes this location of the <u>GA136 Lode Mining Claim</u>, in Pinal County, Arizona.

Ouz	arter	Section	<b>T</b>	South, and said claim is within the:
and the second second	199 199 199 199 199 199 199 199 199 199	Section	Township	Range
NW	1	23	75	18E

This claim is 1500 feet in length and 600 feet in width. This Notice of Location is posted on the centerline of the claim. The claim runs from the location monument on which this notice is posted 50 feet in a northerly direction to the North end line and 1450 feet in a southerly direction to the South end line. The claim boundaries are marked by six monuments, one at each corner and one at the center of each endline. The location monument on which this notice is posted within Section 23, Township 75, Range 18E, Pinal County, Arizona, G&SRM, and is approximately 17375 feet East and 11766 feet South from the NW corner of Section 8, Township 7S, Range 18E, G&SRM, Pinal County, Arizona.

The undersigned claims the ground as depicted on the map that is attached to a copy of this Notice of Location filed in the office of the County Recorder, Pinal County, Arizona.

The claim has been monumented in accordance with State and Federal law. Corner, end centers and location monuments are posts,  $1-1/2^{"} \times 1-1/2^{"} \times 5'$  projecting at least 4' above the ground.

Located, dated and posted on the ground the 5th day of November, 2015.

KENNECOTT EXPLORATION COMPANY

By: Erik Best, its Operating Officer

U w 1 0

GATZO GATTO		GAA33 - AA3A				15			GNA30 .	GA437 A435	<u>6</u> 8	64099	1	. GA101 •	1 GA102	1					13
		GA	123	•• G	A124	1	1	1 •		1	GA125	GA126	GA127	GA128	GA129	GA130	GA 131	GA132	GA 133		
21	- OA145	• GA146	• GA147	• GA148	• GA149	0 GA150	• GA151	• GA152	• GA153	• GA154	GA134	GA135	GA136	GA137	GA138	GA139	GA140	GA141 •	GA142	GA143 •	GA144
CN.	GA 150	🛉 GA157	GA158	• GA159	- GA160	• GA161 20	• GA162	• GA163	GA164	• GA165	GA442	GA443	GA444	GA445	GA446 C GA177 C	1	GA179	GA180	GA181	GA182	GA183 44
	GA 107	GA168	GA169	GA170	GA171	GA172	GA173	GA174	GA175 -	GA176	GA447 🔸	G <b>a</b> 448	GA49	GA450	GA451	GA436	GA437 ••	GA438 😁		GA184	GA185
28						27		G	A441		GA507	GA508	GA509	GA510	24511 C	GA499	GA500	GA501	GA502	720 GA493	GA494

# Lode Mining Claim Map of the **GA136** Lode Claim, attached to and made a part of the Location Notice

Map Scale: 1 ''' = 2000'

The Claim is located in: Section(s) 23, T7S, R18E, G&SRM, Pinal County, Arizona.

TIE: The Location Monument of this claim is approximately 17375 feet East and 11766 feet South from the NW corner of Section 8, T7S, R18E, G&SRM, Pinal County, Arizona. The claim is 1500' long x 600' wide-

Monuments are  $1-1/2'' \times 1-1/2'' \times 5'$  wood posts projecting at least four feet above the ground. Location monuments are generally set 50' inside the North or South endline along the center of each claim unless otherwise depicted.

. 1

AMC436107

w

0

When recorded return to: Kennecott Exploration Company 224 North 2200 West Salt Lake City, UT 84116 Attn: Land Department

#### ARIZONA NOTICE OF LOCATION (LODE CLAIM)

NOTICE IS HEREBY GIVEN THAT KENNECOTT EXPLORATION COMPANY, whose mailing address is 224 North 2200 West, Salt Lake City, Utah 84116 by its undersigned officer, makes this location of the <u>GA137 Lode Mining Claim</u>, in Pinal County, Arizona.

Quanta			South, and said claim is within the:
Quarter	Section	Township	Range
NW	23		
	25 al County, Arizo	7S	18E

This claim is 1500 feet in length and 600 feet in width. This Notice of Location is posted on the centerline of the claim. The claim runs from the location monument on which this notice is posted 50 feet in a northerly direction to the North end line and 1450 feet in a southerly direction to the South end line. The claim boundaries are marked by six monuments, one at each corner and one at the center of each endline. The location monument on which this notice is posted is situated within Section 23, Township 7S, Range 18E, Pinal County, Arizona, G&SRM, and is approximately 17942 feet East and 11766 feet South from the NW corner of Section 8, Township 7S, Range 18E, G&SRM, Pinal County, Arizona.

The undersigned claims the ground as depicted on the map that is attached to a copy of this Notice of Location filed in the office of the County Recorder, Pinal County, Arizona.

The claim has been monumented in accordance with State and Federal law. Corner, end centers and location monuments are posts,  $1-1/2'' \times 1-1/2'' \times 5'$  projecting at least 4' above the ground.

Located, dated and posted on the ground the 5th day of November, 2015.

Elsa

By: Erik Best, its Operating Officer

GATO GATIO		GAA33 - AA3A			-	15			GAA30 .	GA431 A435	998 198	GA099	. GA100 ••	. GA101 •	1-GA102	1					13
		GA1	23	G,	A124	1.	-				GA125	GA126	GA127	GA128	GA129	GA130	GA 131	GA132	GA133		
21	0 - 0A145	• GA146	6A147	• GA148	• GA149	50 GA150	• GA151	• GA152	• GA153	• GA154	GA134 ••	GA135	GA136	GA137 ••	GA138	GA139	GA140	GA141 ••	GA142 ••	GA143	4 GA144
	- GA150	GA157	GA158	• GA159	GA160	• GA161	• GA162	• GA163	- GA164	🕶 GA165	GA442	GA443	GA444	GA445	GA446 N	GA178	• GA179	GA180	GA181	GA182	GA183
	GAIOT	GA168	GA169	GA170	GA171	GA172	GA173	GA174	GA175 -	GA176	GA447	G 448	GA49	GA450	GA451	GA436	GA437	GA438	GA439	GA184	GA185
28						27		G	6A441		GA507	GA508	GA509	GA510	94511 5 0	GA499	GA500	GA501	GA502	7700 CA493	GA494

## Lode Mining Claim Map of the **GA137** Lode Claim, attached to and made a part of the Location Notice

Map Scale: 1 ''' = 2000'

The Claim is located in: Section(s) 23, T7S, R18E, G&SRM, Pinal County, Arizona.

TIE: The Location Monument of this claim is approximately 17942 feet East and 11766 feet South from the NW corner of Section 8, T7S, R18E, G&SRM, Pinal County, Arizona. The claim is 1500' long x 600' wide.

Monuments are  $1-1/2'' \times 1-1/2'' \times 5'$  wood posts projecting at least four feet above the ground. Location monuments are generally set 50' inside the North or South endline along the center of each claim unless otherwise depicted.

J

AMC436108

U W

0

When recorded return to: Kennecott Exploration Company 224 North 2200 West Salt Lake City, UT 84116 Attn: Land Department

#### ARIZONA NOTICE OF LOCATION (LODE CLAIM)

NOTICE IS HEREBY GIVEN THAT KENNECOTT EXPLORATION COMPANY, whose mailing address is 224 North 2200 West, Salt Lake City, Utah 84116 by its undersigned officer, makes this location of the <u>GA138 Lode Mining Claim</u>, in Pinal County, Arizona.

The general course of the claim is from the North to South, and said claim is within the:QuarterSectionTownshipRangeNE237S18ENW237S18EG&SRM, Pinal County, Arizona.18E

This claim is 1500 feet in length and 600 feet in width. This Notice of Location is posted on the centerline of the claim. The claim runs from the location monument on which this notice is posted 50 feet in a northerly direction to the North end line and 1450 feet in a southerly direction to the South end line. The claim boundaries are marked by six monuments, one at each corner and one at the center of each endline. The location monument on which this notice is posted is situated within Section 23, Township 75, Range 18E, Pinal County, Arizona, G&SRM, and is approximately 18510 feet East and 11766 feet South from the NW corner of Section 8, Township 7S, Range 18E, G&SRM, Pinal County, Arizona.

The undersigned claims the ground as depicted on the map that is attached to a copy of this Notice of Location filed in the office of the County Recorder, Pinal County, Arizona.

The claim has been monumented in accordance with State and Federal law. Corner, end centers and location monuments are posts,  $1-1/2'' \times 1-1/2'' \times 5'$  projecting at least 4' above the ground.

Located, dated and posted on the ground the 5th day of November, 2015.

By: Erik Best, its Operating Officer

6472 64149		GAA33 - AA3A				15			GNA30 G	GA437 A435	88 198	GA099	GA100 ••	GA101 •	1 GA102	1					13
		GA1	23	• G,	A124						GA125	GA126	GA127	GA128	GA129	GA130	GA 131	GA132	GA133		
21	0 • GA145	7 • GA146	8 • GA147	9 GA148	• GA149	50 GA150	• GA151	• GA152	• GA153	• GA154	GA134 🔸	GA135	GA136	GA137 ••	C GA138	GA139	GA140	GA141 ••	GA142 •• (	GA143	1
	17 - GA 150	8 🕶 GA157	9 🔸 GA158	0 🔸 GA159	1 🕶 GA160	• GA161	3 🕶 GA162	f 😁 GA163	GA164	GA165	• GA442	• GA443	GA444	• GA445	GA446 N		• GA179	• GA180	• GA181	• GA182	GA183 24
	GA 107	GA168	GA169	GA170	GA171	GA172	GA173	GA174	GA175	GA176	GA447	G 448	GA419	GA450	GA451	GA436	GA437	GA438	GA439	GA184	GA185
28					2	27		G	6 <b>A44</b> 1		GA507	GA508	GA509	GA510	84511 C	GA499	GA500	Win GASOT	GASp2	3400 CA493	GA494

# Lode Mining Claim Map of the **GA138** Lode Claim, attached to and made a part of the Location Notice

Map Scale: 1 ''' = 2000'

The Claim is located in: Section(s) 23, T7S, R18E, G&SRM, Pinal County, Arizona.

TIE: The Location Monument of this claim is approximately 18510 feet East and 11766 feet South from the NW corner of Section 8, T7S, R18E, G&SRM, Pinal County, Arizona. The claim is 1500' long x 600' wide.

Monuments are  $1-1/2'' \times 1-1/2'' \times 5'$  wood posts projecting at least four feet above the ground. Location monuments are generally set 50' inside the North or South endline along the center of each claim unless otherwise depicted.

AMC436108

w

#### ARIZONA NOTICE OF LOCATION (LODE CLAIM)

NOTICE IS HEREBY GIVEN THAT KENNECOTT EXPLORATION COMPANY, whose mailing address is 224 North 2200 West, Salt Lake City, Utah 84116 by its undersigned officer, makes this location of the <u>GA139 Lode Mining Claim</u>, in Pinal County, Arizona.

0			South, and said claim is within the:
Quarter	Section	Township	Range
NE	23	<b>7</b> S	18E

This claim is 1500 feet in length and 600 feet in width. This Notice of Location is posted on the centerline of the claim. The claim runs from the location monument on which this notice is posted 50 feet in a northerly direction to the North end line and 1450 feet in a southerly direction to the South end line. The claim boundaries are marked by six monuments, one at each corner and one at the center of each endline. The location monument on which this notice is posted is situated within Section 23, Township 75, Range 18E, Pinal County, Arizona, G&SRM, and is approximately 19077 feet East and 11766 feet South from the NW corner of Section 8, Township 7S, Range 18E, G&SRM, Pinal County, Arizona.

The undersigned claims the ground as depicted on the map that is attached to a copy of this Notice of Location filed in the office of the County Recorder, Pinal County, Arizona.

The claim has been monumented in accordance with State and Federal law. Corner, end centers and location monuments are posts, 1-1/2" x 1-1/2" x 5' projecting at least 4' above the ground.

Located, dated and posted on the ground the 5th day of November, 2015.

KENNECOTT EXPLORATION COMPANY

By: Erik Best, its Operating Officer

647, 61149		GAA33 - AA34				15				GA431 4435	890 898	64099		GA101 •	1 GA 182		-				13
		GA1	23	• G,	A124	1.				+	GA125	GA126	GA127	GA128	GA129	GA130	GA 131	GA 132	GA 133		
-	CA145	• GA146	• GA147	• GA148	• GA149	• GA150	• GA151	• GA152	• GA153	• GA154	GA134 🔸	GA135	GA136	GA137	GA138	GA139	GA140 -	GA141 •	GA142 •	GA143 •	GA144
21	CA 150	🕶 GA157	GA158	🕶 GA159	• GA160	• GA161 22	• GA162	• GA163	GA164	• GA165	GA442	GA443	GA444	GA445	GA446 N GA177 C	GA178	GA179	GA180	GA181	GA182	GA183 44
	GAIOT	GA168	GA169	GA170	GA171	GA172	GA173	GA174	GA175 -	GA176	GA447 🔸	G <b>a</b> 448	GA419 -	GA450	GA451	GA436	GA437 🔸	GA438 😁	GA439	GA184	GA185
28					:	27		G	A441 .		• GA507	• GA508	• GA509	GA510	94511 S	GA499	GA500	GA501	GA502	720 CA493	_GA494

## Lode Mining Claim Map of the **GA139** Lode Claim, attached to and made a part of the Location Notice

Map Scale: 1 ''' = 2000'

The Claim is located in: Section(s) 23, T7S, R18E, G&SRM, Pinal County, Arizona.

TIE: The Location Monument of this claim is approximately 19077 feet East and 11766 feet South from the NW corner of Section 8, T7S, R18E, G&SRM, Pinal County, Arizona. The claim is 1500' long x 600' wide.

Monuments are  $1-1/2'' \times 1-1/2'' \times 5'$  wood posts projecting at least four feet above the ground. Location is monuments are generally set 50' inside the North or South endline along the center of each claim unless otherwise depicted.

#### ARIZONA NOTICE OF LOCATION (LODE CLAIM)

NOTICE IS HEREBY GIVEN THAT KENNECOTT EXPLORATION COMPANY, whose mailing address is 224 North 2200 West, Salt Lake City, Utah 84116 by its undersigned officer, makes this location of the <u>GA140 Lode Mining Claim</u>, in Pinal County, Arizona.

ine ge	neral course	of the claim is f	rom the North to	South, and said claim is within the:
	Quarter	Section	Township	Range
	NE	23	75	18E
	G&SRM, Pir	al County, Arizo	ona.	

This claim is 1500 feet in length and 600 feet in width. This Notice of Location is posted on the centerline of the claim. The claim runs from the location monument on which this notice is posted 50 feet in a northerly direction to the North end line and 1450 feet in a southerly direction to the South end line. The claim boundaries are marked by six monuments, one at each corner and one at the center of each endline. The location monument on which this notice is posted is situated within Section 23, Township 75, Range 18E, Pinal County, Arizona, G&SRM, and is approximately 19640 feet East and 11766 feet South from the NW corner of Section 8, Township 7S, Range 18E, G&SRM, Pinal County, Arizona.

The undersigned claims the ground as depicted on the map that is attached to a copy of this Notice of Location filed in the office of the County Recorder, Pinal County, Arizona.

The claim has been monumented in accordance with State and Federal law. Corner, end centers and location monuments are posts,  $1-1/2" \times 1-1/2" \times 5'$  projecting at least 4' above the ground.

Located, dated and posted on the ground the 5th day of November, 2015.

KENNECOTT EXPLORATION COMPANY

By: Erik Best, its Operating Officer

64727 6110		GRA33 - CRA34	2			15			GRADO G	GA437 4435	• • GA • GA098	GA099	GA100	GA101 •	-14 -14	•	1	1 •	•		13
		GA1	23	• G,	A124	]					GA125	GA126	GA127	GA128	GA129	GA130	GA 131	GA132	GA 133		
_	- GA145	• GA146	• GA147	• GA148	• GA149	• GA150	• GA151	• GA152	• GA153	• GA154	GA134 🔸	GA135 🔸	GA136	GA137 ••	GA138	GA139 ••	GA140 -	GA141 •	GA142 😁	GA143 •	GA144
21	GA 150	GA157	GA158	• GA159	• GA160	• GA161 22	GA162	GA163	GA164	GA165	GA442	GA443	GA444	GA445	GA446 N GA177 W	GA178	GA179	GA180	GA181	GA182 74 (	1
	GAI07	GA168	GA169	GA170	GA171	GA172	GA173	GA174	GA175 -	GA176	GA447	G <b>A</b> 448	GA419 • (	GA450	GA451	GA436	GA437 •	GA438 🔸 (	GA439 •• (	•	GA185
28					2	27		G	A441		GA507	GA508	GA509		26	GA499	GA500	• GA501		750 25 A493	GA494
						r	Map S	Scale	: 1 ‴ :	= 200	0, ,					-	7	LUIP PLOT		1	

## Lode Mining Claim Map of the **GA140** Lode Claim, attached to and made a part of the Location Notice

The Claim is located in: Section(s) 23, T7S, R18E, G&SRM, Pinal County, Arizona.

TIE: The Location Monument of this claim is approximately 19640 feet East and 11766 feet South from the NW corner of Section 8, T7S, R18E, G&SRM, Pinal County, Arizona. The claim is 1500' long x 600' wide.

Monuments are  $1-1/2'' \times 1-1/2'' \times 5'$  wood posts projecting at least four feet above the ground. Location monuments are generally set 50' inside the North or South endline along the center of each claim unless otherwise depicted.

AMC436110

UT

U

#### ARIZONA NOTICE OF LOCATION (LODE CLAIM)

NOTICE IS HEREBY GIVEN THAT KENNECOTT EXPLORATION COMPANY, whose mailing address is 224 North 2200 West, Salt Lake City, Utah 84116 by its undersigned officer, makes this location of the <u>GA141 Lode Mining Claim</u>, in Pinal County, Arizona.

The	general course	of the claim is f	rom the North to	South, and said claim is within the:
	quarter	Section	Township	Range
	NE G&SRM Pir	23 nal County, Arizo	75	18E

This claim is 1500 feet in length and 600 feet in width. This Notice of Location is posted on the centerline of the claim. The claim runs from the location monument on which this notice is posted 50 feet in a northerly direction to the North end line and 1450 feet in a southerly direction to the South end line. The claim boundaries are marked by six monuments, one at each corner and one at the center of each endline. The location monument on which this notice is posted is situated within Section 23, Township 7S, Range 18E, Pinal County, Arizona, G&SRM, and is approximately 20213 feet East and 11766 feet South from the NW corner of Section 8, Township 7S, Range 18E, G&SRM, Pinal County, Arizona.

The undersigned claims the ground as depicted on the map that is attached to a copy of this Notice of Location filed in the office of the County Recorder, Pinal County, Arizona.

The claim has been monumented in accordance with State and Federal law. Corner, end centers and location monuments are posts,  $1-1/2^{"} \times 1-1/2^{"} \times 5^{'}$  projecting at least 4' above the ground.

Located, dated and posted on the ground the 5th day of November, 2015.

KENNECOTT EXPLORATION COMPANY

By: Erik Best, its Operating Officer

w

28     21       28     64107     64157     64146       64169     64157     64146     64146       64169     64159     64149     67199       64170     64159     64149     67199       64171     64150     64149     7719       64172     64151     64151     64151       64173     64161     64151     64151       64174     64161     64151     64151       64175     64161     64151     64151       64175     64161     64151     64151       64175     64161     64151     64153       64175     64165     64153     64153       64175     64165     64153     64153       64175     64165     64153     64153       64175     64165     64153     64153       64175     64165     64153     64153       64175     64165     64153     64153       64175     64165     64153     64153       64155     64155     64153     64156       64156     64155     64155     64156       64156     64155     64156     64156       64156     64156     64156       641	₹ ¥9 14		13
3     21       3     3     3       3 </th <th>GA129 GA130 GA131 GA131</th> <th>GA132 GA133</th> <th></th>	GA129 GA130 GA131 GA131	GA132 GA133	
GA167     GA161     GA151       GA168     GA151     GA151       GA169     GA156     GA156       GA170     GA156     GA156       GA171     GA161     GA161       GA172     GA161     GA161       GA173     GA161     GA161       GA174     GA163       GA175     GA163       GA176     GA163       GA177     GA161       GA178     GA161       GA179     GA163       GA170     GA163       GA171     GA163       GA173     GA163       GA174     GA163       GA175     GA163       GA176     GA163       GA177     GA163       GA176     GA163       GA447     GA442       GA49     GA443       GA49     GA443       GA49     GA445       GA450     GA445       GA450     GA445	GA138 = GA139 = GA140 = GA140 = GA140	8 8 10	
GA441	GA446 N GA177 W GA178 GA178 GA178 GA179 GA179	GA180 GA181 GA187	
<b>m</b>	GA451 GA436 GA436 GA437	GA438 6 GA439 6 GA440 6 GA440 6	
28 GA509 GA509 GA509 GA509	A511 2 6 GA499	GA501 GA502 GA502	G 25 GA494

## Lode Mining Claim Map of the **GA141** Lode Claim, attached to and made a part of the Location Notice

Map Scale: 1 ''' = 2000'

The Claim is located in: Section(s) 23, T7S, R18E, G&SRM, Pinal County, Arizona.

TIE: The Location Monument of this claim is approximately 20213 feet East and 11766 feet South from the NW corner of Section 8, T7S, R18E, G&SRM, Pinal County, Arizona. The claim is 1500' long x 600' wide.

Monuments are 1-1/2" x 1-1/2" x 5' wood posts projecting at least four feet above the ground. <sup>4</sup> Location monuments are generally set 50' inside the North or South endline along the center of each claim unless otherwise depicted.

#### ARIZONA NOTICE OF LOCATION (LODE CLAIM)

NOTICE IS HEREBY GIVEN THAT KENNECOTT EXPLORATION COMPANY, whose mailing address is 224 North 2200 West, Salt Lake City, Utah 84116 by its undersigned officer, makes this location of the <u>GA142 Lode Mining Claim</u>, in Pinal County, Arizona.

Quarter	<b>c</b>		South, and said claim is within the:
Quarter	Section	Township	Range
NE	23		Tunge
G&SRM, Pir	25	75	18E

This claim is 1500 feet in length and 600 feet in width. This Notice of Location is posted on the centerline of the claim. The claim runs from the location monument on which this notice is posted 50 feet in a northerly direction to the North end line and 1450 feet in a southerly direction to the South end line. The claim boundaries are marked by six monuments, one at each corner and one at the center of each endline. The location monument on which this notice is posted is situated within Section 23, Township 75, Range 18E, Pinal County, Arizona, G&SRM, and is approximately 20780 feet East and 11766 feet South from the NW corner of Section 8, Township 7S, Range 18E, G&SRM, Pinal County, Arizona.

The undersigned claims the ground as depicted on the map that is attached to a copy of this Notice of Location filed in the office of the County Recorder, Pinal County, Arizona.

The claim has been monumented in accordance with State and Federal law. Corner, end centers and location monuments are posts,  $1-1/2^{"} \times 1-1/2^{"} \times 5'$  projecting at least 4' above the ground.

Located, dated and posted on the ground the 5th day of November, 2015.

KENNECOTT EXPLORATION COMPANY

EIS

By: Erik Best, its Operating Officer

MCU w 5

64120 64110 6427 461149 6472 49	_	GAA33 - AA3A				15			GNA30 G	GA431 A435	898 B	GA099	. GA100 ••	. GA101 •	11 GA 182	1					13
		GA1	23	• G,	A124	1.	-				GA125	GA126	GA127	GA128	GA129	GA130	GA 131	GA132	GA133		
21	- GA145	• GA146	• GA147	• GA148	• GA149	50 GA150	• GA151	<ul> <li>GA152</li> </ul>	• GA153	• GA154	GA134 🔸	GA135 ••	GA136	GA137	GA138	GA139	GA140	GA141 •	GA142 ••	GA143	GA144
	GA 150	🛉 GA157	GA158	🕶 GA159	• GA160	• GA161	• GA162	- GA163	GA164	GA165	GA442	GA443	GA444	GA445	GA446 N GA177 60	GA178	GA179	GA180	GA181	GA182	GA183 44
	GA 107	GA168	GA169	GA170	GA171	GA172	GA173	GA174	GA175 -	GA176	GA447 🔸	G <b>a</b> 448	GAA19	GA450	GA451	GA436	GA437	GA438	GA439	GA184	GA185
28						27		C	GA441		• GA507	• GA508	• GA509	• GA510	64511 C	GA499	A GA500	• GA501	• GA502	7720 CA493	GA494

Lode Mining Claim Map of the **GA142** Lode Claim, attached to and made a part of the Location Notice

Map Scale: 1 ''' = 2000'

The Claim is located in: Section(s) 23, T7S, R18E, G&SRM, Pinal County, Arizona.

TIE: The Location Monument of this claim is approximately 20780 feet East and 11766 feet South from the NW corner of Section 8, T7S, R18E, G&SRM, Pinal County, Arizona. The claim is 1500' long x 600' wide.

Monuments are  $1-1/2'' \times 1-1/2'' \times 5'$  wood posts projecting at least four feet above the ground. Location monuments are generally set 50' inside the North or South endline along the center of each claim unless otherwise depicted.

#### ARIZONA NOTICE OF LOCATION (LODE CLAIM)

NOTICE IS HEREBY GIVEN THAT KENNECOTT EXPLORATION COMPANY, whose mailing address is 224 North 2200 West, Salt Lake City, Utah 84116 by its undersigned officer, makes this location of the <u>GA143 Lode Mining Claim</u>, in Pinal County, Arizona.

Quarter	Section	Township	South, and said claim i Range	is within the.
NE	23	7S	18E	
NW	24	75	18E	

This claim is 1500 feet in length and 600 feet in width. This Notice of Location is posted on the centerline of the claim. The claim runs from the location monument on which this notice is posted 50 feet in a northerly direction to the North end line and 1450 feet in a southerly direction to the South end line. The claim boundaries are marked by six monuments, one at each corner and one at the center of each endline. The location monument on which this notice is posted is situated within Section 24, Township 7S, Range 18E, Pinal County, Arizona, G&SRM, and is approximately 21345 feet East and 11766 feet South from the NW corner of Section 8, Township 7S, Range 18E, G&SRM, Pinal County, Arizona.

The undersigned claims the ground as depicted on the map that is attached to a copy of this Notice of Location filed in the office of the County Recorder, Pinal County, Arizona.

The claim has been monumented in accordance with State and Federal law. Corner, end centers and location monuments are posts,  $1-1/2^{"} \times 1-1/2^{"} \times 5^{'}$  projecting at least 4' above the ground.

Located, dated and posted on the ground the 5th day of November, 2015.

KENNECOTT EXPLORATION COMPANY

By: Erik Best, its Operating Officer

J

	8 +	GAA33 - LA3A				15			GRAD OCAND	GA431 A435	<u>98</u>	64099		GA101 •	1-GA102	1					13
		GA	123	• G,	A124	1.		+ •			GA125	GA126	GA127	GA128	GA129	GA130	GA 131	GA132	GA133		
21	0 - GA145	7 • GA146	8 • GA147	9 • GA148	6A149	52 GA150	• GA151	• GA152	• GA153	• GA154	GA134	GA135	GA136	GA137	• CA138	GA139	GA140	GA141	GA142	, GA143	GA144
	- GA 150	• GA157	GA158	• GA159	• GA160	• GA161 22	• GA162	• GA163		• GA165	• GA442	• GA443	• GA444	GA445	GA446 CA177 C	GA178	• GA179	• GA180	• GA181	• GA182	GA183
	GA 167	GA168	GA169	GA170	GA171	GA172	GA173	GA174	GA175 -	GA176	GA447	G. 448	GA419	GA450	GA451	GA436	GA437	GA438	GA439	GA440 GA184	GA185
28						27		(	GA441		GA507	GA508	GA509	GA510	94511 C	GA499	A GA500	GA501	GA502	7400 CA493	GA494

Lode Mining Claim Map of the **GA143** Lode Claim, attached to and made a part of the Location Notice

Map Scale: 1 ''' = 2000'

The Claim is located in: Section(s) 23, 24, T7S, R18E, G&SRM, Pinal County, Arizona.

TIE: The Location Monument of this claim is approximately 21345 feet East and 11766 feet South from the NW corner of Section 8, T7S, R18E, G&SRM, Pinal County, Arizona. The claim is 1500' long x 600' wide

Monuments are  $1-1/2'' \times 1-1/2'' \times 5'$  wood posts projecting at least four feet above the ground. Location monuments are generally set 50' inside the North or South endline along the center of each claim unless otherwise depicted.

ų

. 4

#### ARIZONA NOTICE OF LOCATION (LODE CLAIM)

NOTICE IS HEREBY GIVEN THAT KENNECOTT EXPLORATION COMPANY, whose mailing address is 224 North 2200 West, Salt Lake City, Utah 84116 by its undersigned officer, makes this location of the <u>GA144 Lode Mining Claim</u>, in Pinal County, Arizona.

-				South, and said claim is within the:
Qu	arter	Section	Township	Range
NM	V	24	<b>7</b> S	18E

This claim is 1500 feet in length and 600 feet in width. This Notice of Location is posted on the centerline of the claim. The claim runs from the location monument on which this notice is posted 50 feet in a northerly direction to the North end line and 1450 feet in a southerly direction to the South end line. The claim boundaries are marked by six monuments, one at each corner and one at the center of each endline. The location monument on which this notice is posted is situated within Section 24, Township 7S, Range 18E, Pinal County, Arizona, G&SRM, and is approximately 21913 feet East and 11766 feet South from the NW corner of Section 8, Township 7S, Range 18E, G&SRM, Pinal County, Arizona.

The undersigned claims the ground as depicted on the map that is attached to a copy of this Notice of Location filed in the office of the County Recorder, Pinal County, Arizona.

The claim has been monumented in accordance with State and Federal law. Corner, end centers and location monuments are posts,  $1-1/2^{"} \times 1-1/2^{"} \times 5'$  projecting at least 4' above the ground.

Located, dated and posted on the ground the 5th day of November, 2015.

KENNECOTT EXPLORATION COMPANY

FIS

By: Erik Best, its Operating Officer



GA126 GA128 **3A125** GA129 GA130 86A127 GA132 GA133 GA131 82 8 -GA135 GA134 GA136 GA138 GA139 GA140 GA142 37 GA143 GA141 GAI GA178 GA179 GA442 GA443 GA180 GA182 CA183 GA444 5 GA181 GA44 **BA** 007 **3A166** GA184 **GA439 3A185** 3A447 449 450 A448 GA440-

Lode Mining Claim Map of the **GA144** Lode Claim, attached to and made a part of the Location Notice

Map Scale: approximately 1 " = 2000'

The Claim is located in: Section(s) 24, T7S, R18E, G&SRM, Pinal County, Arizona.

TIE: The Location Monument of this claim is approximately 21913 feet East and 11766 feet South from the NW corner of Section 8, T7S, R18E, G&SRM, Pinal County, Arizona. The claim is 1500' long x 600' wide.

Monuments are  $1-1/2'' \ge 1-1/2'' \ge 5''$  wood posts projecting at least four feet above the ground. Location monuments are generally set 50' inside the North or South endline along the center of each claim unless otherwise depicted.



#### ARIZONA NOTICE OF LOCATION (LODE CLAIM)

NOTICE IS HEREBY GIVEN THAT KENNECOTT EXPLORATION COMPANY, whose mailing address is 224 North 2200 West, Salt Lake City, Utah 84116 by its undersigned officer, makes this location of the <u>GA145 Lode Mining Claim</u>, in Pinal County, Arizona.

The general course of the claim is from the North to South, and said claim is within the:QuarterSectionTownshipRangeNE217S18ENW227S18EG&SRM, Pinal County, Arizona.18E

This claim is 1500 feet in length and 320 feet in width. This Notice of Location is posted on the centerline of the claim. The claim runs from the location monument on which this notice is posted 1450 feet in a northerly direction to the North end line and 50 feet in a southerly direction to the South end line. The claim boundaries are marked by six monuments, one at each corner and one at the center of each endline. The location monument on which this notice is posted within Section 22, Township 7S, Range 18E, Pinal County, Arizona, G&SRM, and is approximately 10676 feet East and 12832 feet South from the NW corner of Section 8, Township 7S, Range 18E, G&SRM, Pinal County, Arizona.

The undersigned claims the ground as depicted on the map that is attached to a copy of this Notice of Location filed in the office of the County Recorder, Pinal County, Arizona.

The claim has been monumented in accordance with State and Federal law. Corner, end centers and location monuments are posts,  $1-1/2'' \times 1-1/2'' \times 5'$  projecting at least 4' above the ground.

Located, dated and posted on the ground the 18th day of November, 2015.

FIL

By: Erik Best, its Operating Officer



GA120 GA110 G4727 6 UV49 G42 40		GAA33 - AA3A				15				GA431 435	86 86	GA099	GA100	. GA101 •	1- 1- 1- 1-	1	-				13
		GA1	23	G,	A124	1.	1	1	+	+	GA125	GA126	GA127	GA128	GA129	GA130	GA131	GA132	GA133		
21	CA143	•	• GA147	• GA148	• GA149	50 GA150	• GA151	• GA152	• GA153	• GA154	GA134 🔸	GA135 ••	GA136	GA137	GA138	GA139	GA140 😁	GA141	GA142	GA143	GA144
	GA 150	6A157	GA158	• GA159	GA160	• GA161	•• GA162	• GA163	GA164	• GA165	• GA442	• GA443	• GA444	• GA445	GA446 N GA177 C		• GA179	• GA180	GA181	GA182	GA183 44
	GAIOT	GA168	GA169	GA170	GA171	GA172	GA173	GA174	GA175	GA176	GA447	G 448	GA419	GA450	GA451	GA436	GA437	GA438	GA439	GA184	GA185
28						27		G	GA441		GA507	GA508	GA509	GA510	04511 C	GA499	GA500	GA501	• GA502	72 CA493	GA494

### Lode Mining Claim Map of the GA145 Lode Claim, attached to and made a part of the Location Notice

Map Scale: 1 ''' = 2000'

The Claim is located in: Section(s) 21, 22, T7S, R18E, G&SRM, Pinal County, Arizona.

TIE: The Location Monument of this claim is approximately 10676 feet East and 12832 feet South from the NW corner of Section 8, T7S, R18E, G&SRM, Pinal County, Arizona. The claim is 1500' long x 320' wide,

Monuments are 1-1/2" x 1-1/2" x 5' wood posts projecting at least four feet above the ground. Location monuments are generally set 50' inside the North or South endline along the center of each claim unless otherwise depicted. 5 ARIZONA

U 2 5 h

#### ARIZONA NOTICE OF LOCATION (LODE CLAIM)

NOTICE IS HEREBY GIVEN THAT KENNECOTT EXPLORATION COMPANY, whose mailing address is 224 North 2200 West, Salt Lake City, Utah 84116 by its undersigned officer, makes this location of the <u>GA146 Lode Mining Claim</u>, in Pinal County, Arizona.

The g	general course	of the claim is f	rom the North to	South, and said claim is within the:
	Quarter	Section	Township	Range
	NW	22	7S	18E
	G&SRM, Pir	al County, Arizo	ona.	

This claim is 1500 feet in length and 600 feet in width. This Notice of Location is posted on the centerline of the claim. The claim runs from the location monument on which this notice is posted 1450 feet in a northerly direction to the North end line and 50 feet in a southerly direction to the South end line. The claim boundaries are marked by six monuments, one at each corner and one at the center of each endline. The location monument on which this notice is posted within Section 22, Township 7S, Range 18E, Pinal County, Arizona, G&SRM, and is approximately 11129 feet East and 12836 feet South from the NW corner of Section 8, Township 7S, Range 18E, G&SRM, Pinal County, Arizona.

The undersigned claims the ground as depicted on the map that is attached to a copy of this Notice of Location filed in the office of the County Recorder, Pinal County, Arizona.

The claim has been monumented in accordance with State and Federal law. Corner, end centers and location monuments are posts,  $1-1/2^{"} \times 1-1/2^{"} \times 5'$  projecting at least 4' above the ground.

Located, dated and posted on the ground the 18th day of November, 2015.

By: Erik Best, its Operating Officer



64120 64110 64727 64149 847249		GAA33 - AA3A		 - - S.		15				GA431 A435	GA098	GA099	GA100	. GA101	1-GA102	1	1		1 .		5
		GA1	23	G	A124	1	1	1	-1	-	GA125	GA126	GA127	GA128	GA129	GA130	GA 131	GA132	GA133		
21	- GA145	• GA146	• GA147	• GA148	• GA149	50 GA150	• GA151	• GA152	• GA153	• GA154	GA134 •	GA135 ••	GA136 -	GA137 ••	GA138	GA139	GA140	GA141 •	GA142 •	GA143	GA144
	- GA150	• GA157	GA158	🔸 GA159	• GA160	🕶 GA161	• GA162	• GA163	GA164	• GA165	• GA442	• GA443	• GA444	GA445	GA446 N GA446 N	1	• GA179	GA180	GA181	GA182	GA183
	GA 107	GA168	GA169	GA170	GA171	GA172	GA173	GA174	GA175	GA176	GA447	G448	GA49	GA450	GA451	GA436	GA437	GA438		GA184	GA185
28						27		(	GA441		GA507	• GA508	GA509	GA510	04511 C	• GA499	64500	• GA501	• GA502	9493 GA493	GA494

### Lode Mining Claim Map of the **GA146** Lode Claim, attached to and made a part of the Location Notice

Map Scale: 1 ''' = 2000'

The Claim is located in: Section(s) 22, T7S, R18E, G&SRM, Pinal County, Arizona.

TIE: The Location Monument of this claim is approximately 11129 feet East and 12836 feet South from the NW corner of Section 8, T7S, R18E, G&SRM, Pinal County, Arizona. The claim is 1500' long x 600' wide.

Monuments are 1-1/2" x 1-1/2" x 5' wood posts projecting at least four feet above the ground. Location monuments are generally set 50' inside the North or South endline along the center of each claim unless otherwise depicted.

AMC436116

2: 112

#### ARIZONA NOTICE OF LOCATION (LODE CLAIM)

NOTICE IS HEREBY GIVEN THAT KENNECOTT EXPLORATION COMPANY, whose mailing address is 224 North 2200 West, Salt Lake City, Utah 84116 by its undersigned officer, makes this location of the <u>GA147 Lode Mining Claim</u>, in Pinal County, Arizona.

The general course of the claim is from the North to South, and said claim is within the:QuarterSectionTownshipRangeNW227S18EG&SRM, Pinal County, Arizona.

This claim is 1500 feet in length and 600 feet in width. This Notice of Location is posted on the centerline of the claim. The claim runs from the location monument on which this notice is posted 1450 feet in a northerly direction to the North end line and 50 feet in a southerly direction to the South end line. The claim boundaries are marked by six monuments, one at each corner and one at the center of each endline. The location monument on which this notice is posted within Section 22, Township 7S, Range 18E, Pinal County, Arizona, G&SRM, and is approximately 11697 feet East and 12836 feet South from the NW corner of Section 8, Township 7S, Range 18E, G&SRM, Pinal County, Arizona. Witness Post for SE Corner is 270' E.

The undersigned claims the ground as depicted on the map that is attached to a copy of this Notice of Location filed in the office of the County Recorder, Pinal County, Arizona.

The claim has been monumented in accordance with State and Federal law. Corner, end centers and location monuments are posts,  $1-1/2'' \times 1-1/2'' \times 5'$  projecting at least 4' above the ground.

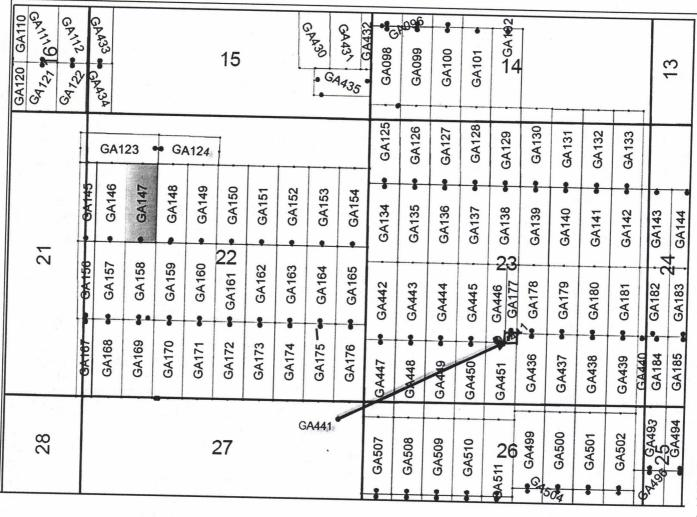
Located, dated and posted on the ground the 18th day of November, 2015.

KENNECOTT EXPLORATION COMPANY

FIS

By: Erik Best, its Operating Officer

BLMAZSTATE OFFICE 2016 JAN 15 P 2: 42 PHOENIX, ARIZONA



### Lode Mining Claim Map of the **GA147** Lode Claim, attached to and made a part of the Location Notice

Map Scale: 1 ''' = 2000'

The Claim is located in: Section(s) 22, T7S, R18E, G&SRM, Pinal County, Arizona.

TIE: The Location Monument of this claim is approximately 11697 feet East and 12836 feet South from the NW corner of Section 8, T7S, R18E, G&SRM, Pinal County, Arizona. Witness Post for SE Corner is 270' E. The claim is 1500' long x 600' wide.

Monuments are 1-1/2" x 1-1/2" x 5' wood posts projecting at least four feet above the ground. Location monuments are generally set 50' inside the North or South endline along the center of each claimeunless otherwise depicted.

ARIZONA

P 2: 4:

AMC436118

When recorded return to: Kennecott Exploration Company 224 North 2200 West Salt Lake City, UT 84116 Attn: Land Department

#### ARIZONA NOTICE OF LOCATION (LODE CLAIM)

NOTICE IS HEREBY GIVEN THAT KENNECOTT EXPLORATION COMPANY, whose mailing address is 224 North 2200 West, Salt Lake City, Utah 84116 by its undersigned officer, makes this location of the <u>GA148 Lode Mining Claim</u>, in Pinal County, Arizona.

The general course of the claim is from the North to South, and said claim is within the:QuarterSectionTownshipRangeNW227S18EG&SRM, Pinal County, Arizona.

This claim is 1500 feet in length and 600 feet in width. This Notice of Location is posted on the centerline of the claim. The claim runs from the location monument on which this notice is posted 1450 feet in a northerly direction to the North end line and 50 feet in a southerly direction to the South end line. The claim boundaries are marked by six monuments, one at each corner and one at the center of each endline. The location monument on which this notice is posted within Section 22, Township 7S, Range 18E, Pinal County, Arizona, G&SRM, and is approximately 12265 feet East and 12836 feet South from the NW corner of Section 8, Township 7S, Range 18E, G&SRM, Pinal County, Arizona. Witness Post for SW Corner is 270' E.

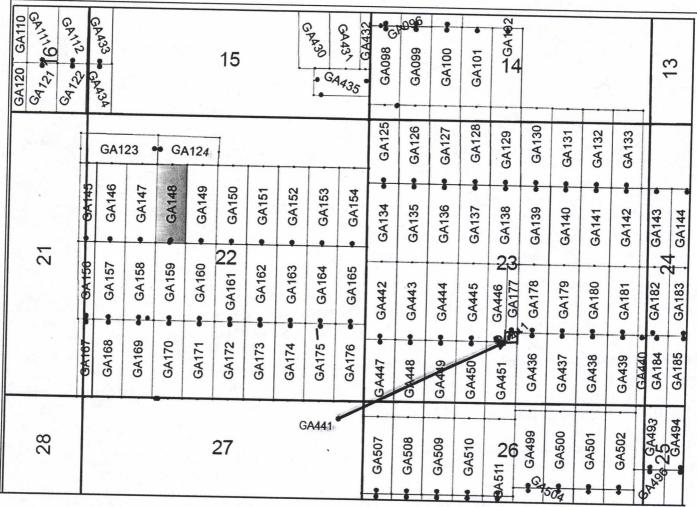
The undersigned claims the ground as depicted on the map that is attached to a copy of this Notice of Location filed in the office of the County Recorder, Pinal County, Arizona.

The claim has been monumented in accordance with State and Federal law. Corner, end centers and location monuments are posts,  $1-1/2^{"} \times 1-1/2^{"} \times 5^{'}$  projecting at least 4' above the ground.

Located, dated and posted on the ground the 18th day of November, 2015.

By: Erik Best, its Operating Officer

HOEWIX, ARIZONA JNN 15 P 2: 43



### Lode Mining Claim Map of the GA148 Lode Claim, attached to and made a part of the Location Notice

Map Scale: 1 ''' = 2000'

The Claim is located in: Section(s) 22, T7S, R18E, G&SRM, Pinal County, Arizona.

TIE: The Location Monument of this claim is approximately 12265 feet East and 12836 feet South from the NW corner of Section 8, T7S, R18E, G&SRM, Pinal County, Arizona. Witness Post for SW Corner is 270' E. The claim is 1500' long x 600' wide. 2016

Monuments are 1-1/2" x 1-1/2" x 5' wood posts projecting at least four feet above the ground. Location monuments are generally set 50' inside the North or South endline along the center of each claim unless otherwise depicted. ARIZONA

D

2:4:

AMC 436 19

When recorded return to: Kennecott Exploration Company 224 North 2200 West Salt Lake City, UT 84116 Attn: Land Department

#### ARIZONA NOTICE OF LOCATION (LODE CLAIM)

NOTICE IS HEREBY GIVEN THAT KENNECOTT EXPLORATION COMPANY, whose mailing address is 224 North 2200 West, Salt Lake City, Utah 84116 by its undersigned officer, makes this location of the GA149 Lode Mining Claim, in Pinal County, Arizona.

			South, and said claim is within the:
Quarter	Section	Township	Range
NW	22 al County, Arizo	75	18E

This claim is 1500 feet in length and 600 feet in width. This Notice of Location is posted on the centerline of the claim. The claim runs from the location monument on which this notice is posted 1450 feet in a northerly direction to the North end line and 50 feet in a southerly direction to the South end line. The claim boundaries are marked by six monuments, one at each corner and one at the center of each endline. The location monument on which this notice is posted is situated within Section 22, Township 75, Range 18E, Pinal County, Arizona, G&SRM, and is approximately 12832 feet East and 12836 feet South from the NW corner of Section 8, Township 75, Range 18E, G&SRM, Pinal County, Arizona.

The undersigned claims the ground as depicted on the map that is attached to a copy of this Notice of Location filed in the office of the County Recorder, Pinal County, Arizona.

The claim has been monumented in accordance with State and Federal law. Corner, end centers and location monuments are posts,  $1-1/2'' \times 1-1/2'' \times 5'$  projecting at least 4' above the ground.

Located, dated and posted on the ground the 18th day of November, 2015.

KENNECOTT EXPLORATION COMPANY

EA

By: Erik Best, its Operating Officer

PHOENIX, ARIZONA

GA120 GA110 GA727 6 VV49 GA72 49		GAA33 - AA34				15			GRADO G	GA431 A435	860 860	GA099	GA100	GA101 •	1-GA102	1					13
		GA1	23	G,	A124	1.	•	+	-		GA125	GA126	GA127	GA128	GA129	GA130	GA131	GA 132	GA 133		
7	0A145	• GA146	• GA147	• GA148	• GA149	• GA150	• GA151	• GA152	• GA153	• GA154	GA134 🔸	GA135 ••	GA136	GA137 ••	GA138	GA139 ••	GA140 ••	GA141 •	GA142 •	GA143 •	GA144
21	- GA 150	GA157	GA158	• GA159	• GA160	GA161 22	GA162	GA163	GA164	• GA165	GA442	GA443	GA444	GA445	GA446 N GA177 W	1	GA179	GA180	GA181	GA182	GA183 44
	GA 107	GA168	GA169	GA170	GA171	GA172	GA173	GA174	GA175	GA176	GA447 😁	G <b>a</b> 448	GA49 -	GA450	GA451	GA436	GA437 😁	GA438 😁	GA439	GA184	GA185
28						27		G	GA441		GA507	GA508	GA509	GA510	94511 <b>5</b>	GA499	40 GA500	GA501	• GA502	9493 GA493	_GA494

Lode Mining Claim Map of the GA149 Lode Claim, attached to and made a part of the Location Notice

Map Scale: 1 ''' = 2000'

The Claim is located in: Section(s) 22, T7S, R18E, G&SRM, Pinal County, Arizona.

TIE: The Location Monument of this claim is approximately 12832 feet East and 12836 feet South from the NW corner of Section 8, T7S, R18E, G&SRM, Pinal County, Arizona. The claim is 1500' long x 600' wide.

Monuments are 1-1/2" x 1-1/2" x 5' wood posts projecting at least four feet above the ground. Decation monuments are generally set 50' inside the North or South endline along the center of each claim unless otherwise depicted. ~ IX, ARIZONA 5

υ N

-

FICE

#### ARIZONA NOTICE OF LOCATION (LODE CLAIM)

NOTICE IS HEREBY GIVEN THAT KENNECOTT EXPLORATION COMPANY, whose mailing address is 224 North 2200 West, Salt Lake City, Utah 84116 by its undersigned officer, makes this location of the <u>GA150 Lode Mining Claim</u>, in Pinal County, Arizona.

Quarter	Section	Township	South, and said claim is within the Range
NE	22	<b>7</b> S	18E
NW	22	<b>7</b> S	18E

This claim is 1500 feet in length and 600 feet in width. This Notice of Location is posted on the centerline of the claim. The claim runs from the location monument on which this notice is posted 1450 feet in a northerly direction to the North end line and 50 feet in a southerly direction to the South end line. The claim boundaries are marked by six monuments, one at each corner and one at the center of each endline. The location monument on which this notice is posted within Section 22, Township 75, Range 18E, Pinal County, Arizona, G&SRM, and is approximately 13399 feet East and 12837 feet South from the NW corner of Section 8, Township 7S, Range 18E, G&SRM, Pinal County, Arizona.

The undersigned claims the ground as depicted on the map that is attached to a copy of this Notice of Location filed in the office of the County Recorder, Pinal County, Arizona.

The claim has been monumented in accordance with State and Federal law. Corner, end centers and location monuments are posts,  $1-1/2" \times 1-1/2" \times 5'$  projecting at least 4' above the ground.

Located, dated and posted on the ground the 18th day of November, 2015.

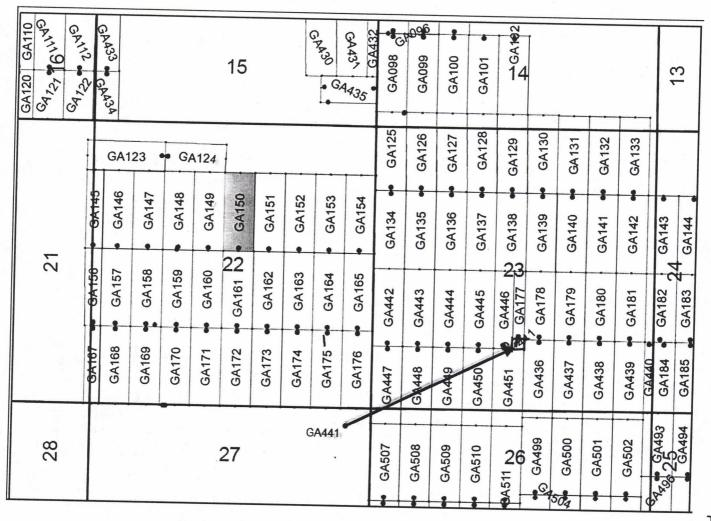
**KENNECOTT EXPLORATION COMPANY** 

E R.

By: Erik Best, its Operating Officer

		and the second s
0	20	Frances
PHOE	2016	
m		>
-	AN	1212
		005
-	-	ment from
D	S	
X, ARIZONA	υ	nn m
N	-	$\bigcirc$
2	N	
D	÷	0
	L	m

CD



### Lode Mining Claim Map of the **GA150** Lode Claim, attached to and made a part of the Location Notice

Map Scale: 1 ''' = 2000'

The Claim is located in: Section(s) 22, T7S, R18E, G&SRM, Pinal County, Arizona.

TIE: The Location Monument of this claim is approximately 13399 feet East and 12837 feet South from the NW corner of Section 8, T7S, R18E, G&SRM, Pinal County, Arizona. The claim is 1500' long x 600' wide.

Monuments are 1-1/2" x 1-1/2" x 5' wood posts projecting at least four feet above the ground. Excation monuments are generally set 50' inside the North or South endline along the center of each claim unless otherwise depicted.

X. ARIZONA

S

P 2: 4

E OFFICE

#### ARIZONA NOTICE OF LOCATION (LODE CLAIM)

NOTICE IS HEREBY GIVEN THAT KENNECOTT EXPLORATION COMPANY, whose mailing address is 224 North 2200 West, Salt Lake City, Utah 84116 by its undersigned officer, makes this location of the <u>GA151 Lode Mining Claim</u>, in Pinal County, Arizona.

Ourseten	C		South, and said claim is within the:
Quarter	Section	Township	Range
NE	22	75	18E

This claim is 1500 feet in length and 600 feet in width. This Notice of Location is posted on the centerline of the claim. The claim runs from the location monument on which this notice is posted 1450 feet in a northerly direction to the North end line and 50 feet in a southerly direction to the South end line. The claim boundaries are marked by six monuments, one at each corner and one at the center of each endline. The location monument on which this notice is posted within Section 22, Township 75, Range 18E, Pinal County, Arizona, G&SRM, and is approximately 13966 feet East and 12837 feet South from the NW corner of Section 8, Township 7S, Range 18E, G&SRM, Pinal County, Arizona.

The undersigned claims the ground as depicted on the map that is attached to a copy of this Notice of Location filed in the office of the County Recorder, Pinal County, Arizona.

The claim has been monumented in accordance with State and Federal law. Corner, end centers and location monuments are posts,  $1-1/2'' \times 1-1/2'' \times 5'$  projecting at least 4' above the ground.

Located, dated and posted on the ground the 18th day of November, 2015.

By: Erik Best, its Operating Officer

PHOENIX, ARIZONA IATE OFFIC S

GA120 GA110 GA727 6 UV49 GA72 49		CAA33 - AA3A				15				GA431 - 435	860	GA099	. GA100 .	GA101 •	1 GA 102		1				5
		GA1	23	G,	A124	]			•		GA125	GA126	GA127	GA128	GA129	GA130	GA 131	GA132	GA133		
<del></del>	• GA145	• GA146	• GA147	• GA148	• GA149	0 GA150	• GA151	• GA152	• GA153	• GA154	GA134 •	GA135	GA136	GA137 ••	GA138	GA139	GA140 😁	GA141 •	GA142 ••	GA143 •	GA144
21	GA 150	🕶 GA157	GA158	🕶 GA159	• GA160	• GA161 22	• GA162	• GA163	• GA164	• GA165	GA442	GA443	GA444	GA445	GA446 N	GA178	• GA179	GA180	GA181	GA182	GA183 44
	GA 107	GA168	GA169	GA170	GA171	GA172	GA173	GA174	GA175 -	GA176	GA447 🔸	G <b>4</b> 48	GA49 -	GA450	GA451	GA436	GA437	GA438	GA439	GA440 GA184	GA185
28						27		(	GA441		• GA507	• GA508	• GA509	• GA510	84511 C	GA499	GA500	• GA501	• GA502	9493 GA493	GA494

### Lode Mining Claim Map of the GA151 Lode Claim, attached to and made a part of the Location Notice

Map Scale: 1 ''' = 2000'

The Claim is located in: Section(s) 22, T7S, R18E, G&SRM, Pinal County, Arizona.

TIE: The Location Monument of this claim is approximately 13966 feet East and 12837 feet South from the NW corner of Section 8, T7S, R18E, G&SRM, Pinal County, Arizona. The claim is 1500' long x 600' wide

Monuments are 1-1/2" x 1-1/2" x 5' wood posts projecting at least four feet above the ground. Logation monuments are generally set 50' inside the North or South endline along the center of each claim unless otherwise depicted. 5 ARIZONA

U

2: 4

FFICE

#### ARIZONA NOTICE OF LOCATION (LODE CLAIM)

NOTICE IS HEREBY GIVEN THAT KENNECOTT EXPLORATION COMPANY, whose mailing address is 224 North 2200 West, Salt Lake City, Utah 84116 by its undersigned officer, makes this location of the <u>GA152 Lode Mining Claim</u>, in Pinal County, Arizona.

The	e general course	of the claim is f	rom the North to	South, and said claim is within the:
	<u>Quarter</u> NE	<u>Section</u> 22	Township 7S	Range 18E
	G&SRM, Pin	al County, Arizo	ona.	

This claim is 1500 feet in length and 600 feet in width. This Notice of Location is posted on the centerline of the claim. The claim runs from the location monument on which this notice is posted 1450 feet in a northerly direction to the North end line and 50 feet in a southerly direction to the South end line. The claim boundaries are marked by six monuments, one at each corner and one at the center of each endline. The location monument on which this notice is posted is situated within Section 22, Township 7S, Range 18E, Pinal County, Arizona, G&SRM, and is approximately 14534 feet East and 12837 feet South from the NW corner of Section 8, Township 7S, Range 18E, G&SRM, Pinal County, Arizona.

The undersigned claims the ground as depicted on the map that is attached to a copy of this Notice of Location filed in the office of the County Recorder, Pinal County, Arizona.

The claim has been monumented in accordance with State and Federal law. Corner, end centers and location monuments are posts,  $1-1/2" \times 1-1/2" \times 5'$  projecting at least 4' above the ground.

Located, dated and posted on the ground the 18th day of November, 2015.

KENNECOTT EXPLORATION COMPANY

By: Erik Best, its Operating Officer

BLMAZSTATE OFFICE 2016 JAN 15 P 2: 43 PHOENIX, ARIZONA

64120 64110 6423 46 UNYD 6473 4 JUYD		CAA33				15				GA431 A435	860	GA099	. GA100 .	GA101 •	1-1-1-1-1-1-1-1-1-1-1-1-1-1-1-1-1-1-1-		1				13
		GA1	23	G/	A124	1	1	Contraction		+	GA125	GA126	GA127	GA128	GA129	GA130	GA131	GA132	GA 133		
-	- GA145	• GA146	• GA147	• GA148	• GA149	6A150	• GA151	• GA152	• GA153	• GA154	GA134 🔸	GA135 🔸	GA136	GA137 ••	GA138	GA139	GA140 •	GA141 ••	GA142 🔸	GA143 •	GA144
21	GA 150	🛉 GA157	GA158	🕶 GA159	• GA160	• GA161 22	• GA162	GA163	GA164	GA165	GA442	GA443	GA444	GA445	GA446 N GA177 C	GA178	GA179	GA180	GA181	GA182	GA183
	GA 107	GA168	GA169	GA170	GA171	GA172	GA173	GA174	GA175 -	GA176	GA447 😁	G <b>A</b> 448	GA49	GA450	GA451	GA436	GA437 🔸	GA438 🔸	GA439	GA184	GA185
28						27		G	6 <b>A44</b> 1		•• GA507	•• GA508	•• GA509	•• GA510	94511 C	• GA499	A. GA500	• GA501	• GA502	9493 CA493	GA494

Lode Mining Claim Map of the GA152 Lode Claim, attached to and made a part of the Location Notice

Map Scale: 1 ''' = 2000'

The Claim is located in: Section(s) 22, T7S, R18E, G&SRM, Pinal County, Arizona.

TIE: The Location Monument of this claim is approximately 14534 feet East and 12837 feet South from the NW corner of Section 8, T7S, R18E, G&SRM, Pinal County, Arizona. The claim is 1500' long x 600' wide.

Monuments are 1-1/2" x 1-1/2" x 5' wood posts projecting at least four feet above the ground. monuments are generally set 50' inside the North or South endline along the center of each claim unless otherwise depicted. JAN 15 ENIX, ARIZONA

U

2:4

#### ARIZONA NOTICE OF LOCATION (LODE CLAIM)

NOTICE IS HEREBY GIVEN THAT KENNECOTT EXPLORATION COMPANY, whose mailing address is 224 North 2200 West, Salt Lake City, Utah 84116 by its undersigned officer, makes this location of the <u>GA153 Lode Mining Claim</u>, in Pinal County, Arizona.

The general course of the claim is from the North to South, and said claim is within the:QuarterSectionTownshipRangeNE227S18EG&SRM, Pinal County, Arizona.

This claim is 1500 feet in length and 600 feet in width. This Notice of Location is posted on the centerline of the claim. The claim runs from the location monument on which this notice is posted 1450 feet in a northerly direction to the North end line and 50 feet in a southerly direction to the South end line. The claim boundaries are marked by six monuments, one at each corner and one at the center of each endline. The location monument on which this notice is posted within Section 22, Township 7S, Range 18E, Pinal County, Arizona, G&SRM, and is approximately 15102 feet East and 12837 feet South from the NW corner of Section 8, Township 7S, Range 18E, G&SRM, Pinal County, Arizona.

The undersigned claims the ground as depicted on the map that is attached to a copy of this Notice of Location filed in the office of the County Recorder, Pinal County, Arizona.

The claim has been monumented in accordance with State and Federal law. Corner, end centers and location monuments are posts,  $1-1/2^{"} \times 1-1/2^{"} \times 5'$  projecting at least 4' above the ground.

Located, dated and posted on the ground the 18th day of November, 2015.

By: Erik Best, its Operating Officer



GA120 GA110 GA727 66 UNVAD GA722 1049		CAA33 - AA3A				15				GA431 - 435	860	GA099	GA100	GA101 •	14 14		1	1			2
		GA1	23	• G/	A124	1	1	+			GA125	GA126	GA127	GA128	GA129	GA130	GA 131	GA132	GA 133		
21	0A145	• GA146	• GA147	• GA148	• GA149	50 GA150	• GA151	• GA152	• GA153	• GA154	GA134 ••	GA135	GA136	GA137 ••	C GA138	GA139	GA140	GA141	GA142	, GA143 •	4 GA144
	- GA 150	GA157	GA158	• GA159	GA160	• GA161	GA162	GA163	GA164	• GA165	GA442	GA443	GA444	GA445	GA446 N GA177 C	1	GA179	GA180	GA181	GA182	GA183
	GA107	GA168	GA169	GA170	GA171	GA172	GA173	GA174	GA175 -	GA176	GA447 🔸	G 448	GA49	GA450	GA451	GA436	GA437 😁	GA438 😁	GA439	GA184	GA185
28						27		(	GA441		• GA507	• GA508	• GA509	• GA510	94511 <b>5</b>	• GA499	A500	• GA501	GA502	9493 GA493	GA494

### Lode Mining Claim Map of the GA153 Lode Claim, attached to and made a part of the Location Notice

Map Scale: 1 ''' = 2000'

The Claim is located in: Section(s) 22, T7S, R18E, G&SRM, Pinal County, Arizona.

TIE: The Location Monument of this claim is approximately 15102 feet East and 12837 feet South from the NW corner of Section 8, T7S, R18E, G&SRM, Pinal County, Arizona. The claim is 1500' long x 600' wide.

U Monuments are 1-1/2" x 1-1/2" x 5' wood posts projecting at least four feet above the ground. Tocation monuments are generally set 50' inside the North or South endline along the center of each claim unless otherwise depicted. IX. ARIZONA

MC43612 J

0

S υ 2 1 1

#### ARIZONA NOTICE OF LOCATION (LODE CLAIM)

NOTICE IS HEREBY GIVEN THAT KENNECOTT EXPLORATION COMPANY, whose mailing address is 224 North 2200 West, Salt Lake City, Utah 84116 by its undersigned officer, makes this location of the <u>GA154 Lode Mining Claim</u>, in Pinal County, Arizona.

Quarter	Section	Township	South, and said claim is within the Range
NE	22	75	18F

This claim is 1500 feet in length and 600 feet in width. This Notice of Location is posted on the centerline of the claim. The claim runs from the location monument on which this notice is posted 1450 feet in a northerly direction to the North end line and 50 feet in a southerly direction to the South end line. The claim boundaries are marked by six monuments, one at each corner and one at the center of each endline. The location monument on which this notice is posted within Section 22, Township 7S, Range 18E, Pinal County, Arizona, G&SRM, and is approximately 15669 feet East and 12837 feet South from the NW corner of Section 8, Township 7S, Range 18E, G&SRM, Pinal County, Arizona.

The undersigned claims the ground as depicted on the map that is attached to a copy of this Notice of Location filed in the office of the County Recorder, Pinal County, Arizona.

The claim has been monumented in accordance with State and Federal law. Corner, end centers and location monuments are posts,  $1-1/2'' \times 1-1/2'' \times 5'$  projecting at least 4' above the ground.

Located, dated and posted on the ground the 18th day of November, 2015.

**KENNECOTT EXPLORATION COMPANY** 

E1S.

By: Erik Best, its Operating Officer

PHOENIX, ARIZONA S υ N

5

64120 GA110 6422 601149 8472 11149		CAA33 - AA3A				15			GMA30 G	GA437 4435	860	GA099	. GA100	GA101 •	14 14		1			10	0
		GA1	23	G/	A124	1	ţ•			1 100 <b>1</b> 00	GA125	GA126	GA127	GA128	GA129	GA130	GA 131	GA132	GA 133		
_	GA145	• GA146	• GA147	• GA148	• GA149	• GA150	• GA151	• GA152	• GA153	• GA154	GA134	GA135 ••	GA136 •	GA137 ••	GA138	GA139	GA140 -	GA141 ••	GA142 🔸	GA143 •	GA144
21	GA 150	🕶 GA157	GA158	• GA159	GA160	• GA161 22	GA162	GA163	GA164	GA165	GA442	GA443	GA444	GA445	GA446 N GA177 C	GA178	GA179	GA180	GA181	GA182	GA183
	GA 107	GA168	GA169	GA170	GA171	GA172	GA173	GA174	GA175 -4	GA176	GA447 🔸	G 448	GA49 -	GA450	GA451	GA436	GA437	GA438 😁	GA439	GA184	GA185
28						27		(	GA441		• GA507	•• GA508	•• GA509	•• GA510	34511 5 26	GA499	A GA500	• GA501	• GA502	9493 GA493	GA494

Lode Mining Claim Map of the **GA154** Lode Claim, attached to and made a part of the Location Notice

Map Scale: 1 ''' = 2000'

The Claim is located in: Section(s) 22, T7S, R18E, G&SRM, Pinal County, Arizona.

TIE: The Location Monument of this claim is approximately 15669 feet East and 12837 feet South from the NW corner of Section 8, T7S, R18E, G&SRM, Pinal County, Arizona. The claim is 1500' long x 600' wide.

Monuments are  $1-1/2'' \times 1-1/2'' \times 5'$  wood posts projecting at least four feet above the ground. Location monuments are generally set 50' inside the North or South endline along the center of each claim unless otherwise depicted.

AMC436125

When recorded return to: Kennecott Exploration Company 224 North 2200 West Salt Lake City, UT 84116 Attn: Land Department

#### ARIZONA NOTICE OF LOCATION (LODE CLAIM)

NOTICE IS HEREBY GIVEN THAT KENNECOTT EXPLORATION COMPANY, whose mailing address is 224 North 2200 West, Salt Lake City, Utah 84116 by its undersigned officer, makes this location of the <u>GA155 Lode Mining Claim</u>, in Pinal County, Arizona.

The	general course	of the claim is f	rom the North to	South, and said claim is within the:
	Quarter	Section	Township	Pango
	SW	24	75	Range
	G&SRM, Pin	al County, Arizo		18E

This claim is 1500 feet in length and 600 feet in width. This Notice of Location is posted on the centerline of the claim. The claim runs from the location monument on which this notice is posted 50 feet in a northerly direction to the North end line and 1450 feet in a southerly direction to the South end line. The claim boundaries are marked by six monuments, one at each corner and one at the center of each endline. The location monument on which this notice is posted is situated within Section 24, Township 7S, Range 18E, Pinal County, Arizona, G&SRM, and is approximately 23055 feet East and 14115 feet South from the NW corner of Section 8, Township 7S, Range 18E, G&SRM, Pinal County, Arizona.

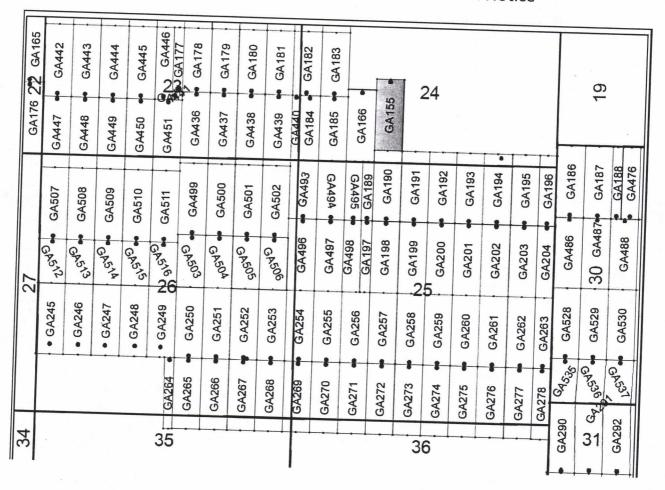
The undersigned claims the ground as depicted on the map that is attached to a copy of this Notice of Location filed in the office of the County Recorder, Pinal County, Arizona.

The claim has been monumented in accordance with State and Federal law. Corner, end centers and location monuments are posts,  $1-1/2'' \times 1-1/2'' \times 5'$  projecting at least 4' above the ground.

Located, dated and posted on the ground the 12th day of November, 2015.

By: Erik Best, its Operating Officer

		1.1.1
10		8
N.Y. 1914	ALC: TANKET	-
Balan C Printer		anarita
( )		
111	C	1
and states	100	1 1 1
10.000	a 12-ana	1012
100		
	(Constanting)	the second second
	5	1.20
0		·····
		TTT
	U	1 . 1 .
12	0	CDE
$\bigcirc$	N	. 1
45 - Longe		8//http://www.
1		 C D
	-	171
		11



Lode Mining Claim Map of the **GA155** Lode Claim, attached to and made a part of the Location Notice

Map Scale: 1 ''' = 2000'

The Claim is located in: Section(s) 24, T7S, R18E, G&SRM, Pinal County, Arizona.

TIE: The Location Monument of this claim is approximately 23055 feet East and 14115 feet South from the NW corner of Section 8, T7S, R18E, G&SRM, Pinal County, Arizona. The claim is 1500' long x 600' wide.

Monuments are  $1-1/2'' \times 1-1/2'' \times 5'$  wood posts projecting at least four feet above the ground. Location monuments are generally set 50' inside the North or South endline along the center of each claim unless otherwise depicted.



D

#### ARIZONA NOTICE OF LOCATION (LODE CLAIM)

NOTICE IS HEREBY GIVEN THAT KENNECOTT EXPLORATION COMPANY, whose mailing address is 224 North 2200 West, Salt Lake City, Utah 84116 by its undersigned officer, makes this location of the GA156 Lode Mining Claim, in Pinal County, Arizona.

The general course of the claim is from the North to South, and said claim is within the:

Quarter	Section	Township	Range
NE	21	7S	18E
SE	21	<b>7S</b>	18E
SW	22	<b>7S</b>	18E
NW	22	<b>7</b> S	18E
G&SRM, Pir	al County, Arizo	202	TOL

inal County, Arizona.

This claim is 1500 feet in length and 320 feet in width. This Notice of Location is posted on the centerline of the claim. The claim runs from the location monument on which this notice is posted 1450 feet in a northerly direction to the North end line and 50 feet in a southerly direction to the South end line. The claim boundaries are marked by six monuments, one at each corner and one at the center of each endline. The location monument on which this notice is posted is situated within Section 22, Township 7S, Range 18E, Pinal County, Arizona, G&SRM, and is approximately 10712 feet East and 14277 feet South from the NW corner of Section 8, Township 7S, Range 18E, G&SRM, Pinal County, Arizona. Witness Post for SW Corner is 135' E.

The undersigned claims the ground as depicted on the map that is attached to a copy of this Notice of Location filed in the office of the County Recorder, Pinal County, Arizona.

The claim has been monumented in accordance with State and Federal law. Corner, end centers and location monuments are posts,  $1-1/2" \times 1-1/2" \times 5'$  projecting at least 4' above the ground.

Located, dated and posted on the ground the 17th day of November, 2015.

KENNECOTT EXPLORATION COMPANY

By: Erik Best, its Operating Officer

HOENYX, ARIZONA

S U N

64120 64110 64727 61149 6472 49		GA433 - A434	-			15			GNA30 G	GA431 A435	860 860	GA099	. GA100 .	. GA101 •	1 GA 102	1	•				13
		GA1	23	• G,	A124	1			+		GA125	GA126	GA127	GA128	GA129	GA130	GA 131	GA 132	GA 133		
21	10 - GA145	57 • GA146	8 • GA147	9 GA148	0 • GA149	54150 GA150	2 • GA151	3 • GA152	6A153	• GA154	GA134 ••	. GA135 ••	. GA136	. GA137	C GA138	GA139	GA140	GA141 *	. GA142 🔸	GA143	4 GA144
	07 - OA150	58 🕶 GA157	39 😁 GA158	70 🕶 GA159	1 🕶 GA160	2 🕶 GA161	3 🕶 GA162	4 🔸 GA163	5 GA164	5 🕶 GA165	•• GA442	•• GA443	• GA444	• GA445	GA446 GA177	1	• GA179	• GA180	• GA181	• GA182	GA183
	<b>GA107</b>	GA168	GA169	GA170	GA171	GA172	GA173	GA174	GA175 -	GA176	GA447	G 448	GA49	GA450	GA451	GA436	GA437	GA438	GA439	GA184	GA185
28					:	27		G	6A441		• GA507	• GA508	• GA509	• GA510	94511 C	GA499	GA500	GA501	GA502	750, 75 GA493	GA494

Lode Mining Claim Map of the **GA156** Lode Claim, attached to and made a part of the Location Notice

Map Scale: 1 ''' = 2000'

The Claim is located in: Section(s) 21, 22, T7S, R18E, G&SRM, Pinal County, Arizona.

TIE: The Location Monument of this claim is approximately 10712 feet East and 14277 feet South from the NW corner of Section 8, T7S, R18E, G&SRM, Pinal County, Arizona. Witness Post for SW Corner is 135' E. The claim is 1500' long x 320' wide.

Monuments are 1-1/2" x 1-1/2" x 5' wood posts projecting at least four feet above the ground. Exaction monuments are generally set 50' inside the North or South endline along the center of each claim unless otherwise depicted.

IX, ARIZONA

5

υ

2: UU

AMC436127

When recorded return to: Kennecott Exploration Company 224 North 2200 West Salt Lake City, UT 84116 Attn: Land Department

#### ARIZONA NOTICE OF LOCATION (LODE CLAIM)

NOTICE IS HEREBY GIVEN THAT KENNECOTT EXPLORATION COMPANY, whose mailing address is 224 North 2200 West, Salt Lake City, Utah 84116 by its undersigned officer, makes this location of the <u>GA157 Lode Mining Claim</u>, in Pinal County, Arizona.

The general course of the claim is from the North to South, and said claim is within the:Quarter<br/>SWSection<br/>22Township<br/>7SRange<br/>18ENW227S18ENW227S18EG&SRM, Pinal County, Arizona.18E

This claim is 1500 feet in length and 600 feet in width. This Notice of Location is posted on the centerline of the claim. The claim runs from the location monument on which this notice is posted 1450 feet in a northerly direction to the North end line and 50 feet in a southerly direction to the South end line. The claim boundaries are marked by six monuments, one at each corner and one at the center of each endline. The location monument on which this notice is posted is situated within Section 22, Township 7S, Range 18E, Pinal County, Arizona, G&SRM, and is approximately 11128 feet East and 14284 feet South from the NW corner of Section 8, Township 7S, Range 18E, G&SRM, Pinal County, Arizona.

The undersigned claims the ground as depicted on the map that is attached to a copy of this Notice of Location filed in the office of the County Recorder, Pinal County, Arizona.

The claim has been monumented in accordance with State and Federal law. Corner, end centers and location monuments are posts,  $1-1/2^{"} \times 1-1/2^{"} \times 5^{'}$  projecting at least 4' above the ground.

Located, dated and posted on the ground the 17th day of November, 2015.

EE

By: Erik Best, its Operating Officer

HOENIX, ARIZON JAN 15 P

6A120 GA110 64727 6 UV40 64. 40		GRA33 - CRA34				15			GAA30 G	GA437 A435	<u>6</u> 8	GA099	1	. GA101 •	1 GA102	1					13
		GA1	23	• G	A124	1	<b>•</b>	-			GA125	GA126	GA127	GA128	GA129	GA130	GA 131	GA132	GA 133		
21	0 0 0A145		3 • GA147	• GA148	• GA149	6A150	• GA151	• GA152	• GA153	• GA154	GA134	GA135	GA136	GA137	GA138	GA139	GA140	GA141	GA142	GA143	4 GA144
	7 - CA 150	8 🛉 GA157	9 🔸 GA158	0 🕶 GA159	GA160	🕶 GA161	GA162	• GA163	GA164	• GA165	• GA442	• GA443	• GA444	• GA445	6A446 N 6A177 C	1	• GA179	• GA180	• GA181	GA182	GA183
	GA107	GA168	GA169	GA170	GA171	GA172	GA173	GA174	GA175 -	GA176	GA447	G 448	GA49	GA450	GA451	GA436	GA437	GA438		GA184	GA185
28					:	27		G	6A441		GA507	GA508	GA509	GA510	64511 C	GA499	GA500	GA501	GA502	72 - GA493	GA494

# Lode Mining Claim Map of the **GA157** Lode Claim, attached to and made a part of the Location Notice

Map Scale: 1 ''' = 2000'

The Claim is located in: Section(s) 22, T7S, R18E, G&SRM, Pinal County, Arizona.

TIE: The Location Monument of this claim is approximately 11128 feet East and 14284 feet South from the NW corner of Section 8, T7S, R18E, G&SRM, Pinal County, Arizona. The claim is 1500' long x 600' wide.

Monuments are 1-1/2" x 1-1/2" x 5' wood posts projecting at least four feet above the ground. Location monuments are generally set 50' inside the North or South endline along the center of each claim unless otherwise depicted.

IX, ARIZONA

5 P 2: 4

NO NO

43

5

28

When recorded return to: Kennecott Exploration Company 224 North 2200 West Salt Lake City, UT 84116 Attn: Land Department

#### ARIZONA NOTICE OF LOCATION (LODE CLAIM)

NOTICE IS HEREBY GIVEN THAT KENNECOTT EXPLORATION COMPANY, whose mailing address is 224 North 2200 West, Salt Lake City, Utah 84116 by its undersigned officer, makes this location of the <u>GA158 Lode Mining Claim</u>, in Pinal County, Arizona.

The general course	of the claim is f	rom the North to	South, and said claim is within the:
Quarter	Section	Township	Range
SW	22	75	18E
NW	22	75	18E
G&SRM, Pin	al County, Arizo	ona.	

This claim is 1500 feet in length and 600 feet in width. This Notice of Location is posted on the centerline of the claim. The claim runs from the location monument on which this notice is posted 1450 feet in a northerly direction to the North end line and 50 feet in a southerly direction to the South end line. The claim boundaries are marked by six monuments, one at each corner and one at the center of each endline. The location monument on which this notice is posted within Section 22, Township 7S, Range 18E, Pinal County, Arizona, G&SRM, and is approximately 11696 feet East and 14284 feet South from the NW corner of Section 8, Township 7S, Range 18E, G&SRM, Pinal County, Arizona. Witness Post for SE Corner is 125' NW. Witness Post for NE Corner is 270' E.

The undersigned claims the ground as depicted on the map that is attached to a copy of this Notice of Location filed in the office of the County Recorder, Pinal County, Arizona.

The claim has been monumented in accordance with State and Federal law. Corner, end centers and location monuments are posts,  $1-1/2^{"} \times 1-1/2^{"} \times 5^{'}$  projecting at least 4' above the ground.

Located, dated and posted on the ground the 17th day of November, 2015.

By: Erik Best, its Operating Officer



64120 64110 64727 6 UV49 6472 49		GAA33 - AA34				15	-		GRA30 G	GA431 A435	860 860	GA099	. GA100 ••	GA101 •	-1-GA102	1					13
		GA1	23	G	A124	1.		+		- <b>FF</b>	GA125	GA126	GA127	GA128	GA129	GA130	GA131	GA132	GA 133		
21	0 - GA145	• GA146	6A147	GA148	• GA149	50 GA150	• GA151	• GA152	• GA153	• GA154	GA134 ••	GA135 🐽	GA136	GA137	C GA138	GA139	GA140	GA141 •	GA142 🔸	GA143	4 GA144
	GA 150	3 🕶 GA157	GA158	6A159	• GA160	🕶 GA161	• GA162	• GA163	GA164	• GA165	• GA442	• GA443	• GA444	• GA445	6A446 N	1	• GA179	• GA180	• GA181	GA182	GA183
	GA 107	GA168	GA169	GA170	GA171	GA172	GA173	GA174	GA175	GA176	GA447	G 448	GA419	GA450	GA451	GA436	GA437	GA438	GA439	GA184	GA185
28						27	ŝ,	(	GA441		• GA507	• GA508	• GA509	• GA510	A511 C	GA499	A GA500	• GA501	GA502	72 - GA493	GA494

Lode Mining Claim Map of the **GA158** Lode Claim, attached to and made a part of the Location Notice

Map Scale: 1 ''' = 2000'

The Claim is located in: Section(s) 22, T7S, R18E, G&SRM, Pinal County, Arizona.

TIE: The Location Monument of this claim is approximately 11696 feet East and 14284 feet South from the NW corner of Section 8, T7S, R18E, G&SRM, Pinal County, Arizona. Witness Post for SE Corner is 125' NW. Witness Post for NE Corner is 270' E. The claim is 1500' long x 600' wide.

Monuments are 1-1/2" x 1-1/2" x 5' wood posts projecting at least four feet above the ground. Cocation monuments are generally set 50' inside the North or South endline along the center of each claim unless otherwise depicted.

5 ID 2: UU

#### ARIZONA NOTICE OF LOCATION (LODE CLAIM)

NOTICE IS HEREBY GIVEN THAT KENNECOTT EXPLORATION COMPANY, whose mailing address is 224 North 2200 West, Salt Lake City, Utah 84116 by its undersigned officer, makes this location of the <u>GA159 Lode Mining Claim</u>, in Pinal County, Arizona.

Quarter	Section	Township	South, and said claim is within th Range
SW	22	75	18E
NW	22	<b>7</b> S	18E

This claim is 1500 feet in length and 600 feet in width. This Notice of Location is posted on the centerline of the claim. The claim runs from the location monument on which this notice is posted 1450 feet in a northerly direction to the North end line and 50 feet in a southerly direction to the South end line. The claim boundaries are marked by six monuments, one at each corner and one at the center of each endline. The location monument on which this notice is posted within Section 22, Township 7S, Range 18E, Pinal County, Arizona, G&SRM, and is approximately 12264 feet East and 14284 feet South from the NW corner of Section 8, Township 7S, Range 18E, G&SRM, Pinal County, Arizona. Witness Post for SW Corner is 125' NW. Witness Post for NW Corner is 270' E.

The undersigned claims the ground as depicted on the map that is attached to a copy of this Notice of Location filed in the office of the County Recorder, Pinal County, Arizona.

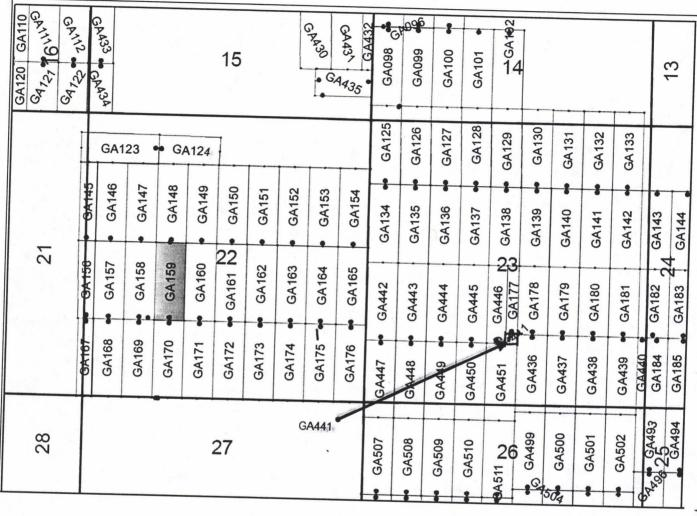
The claim has been monumented in accordance with State and Federal law. Corner, end centers and location monuments are posts,  $1-1/2'' \times 1-1/2'' \times 5'$  projecting at least 4' above the ground.

Located, dated and posted on the ground the 17th day of November, 2015.

KENNECOTT EXPLORATION COMPANY

By: Erik Best, its Operating Officer

BL.MAZSTATE OFFICE 2016 JAN 15 P 2: 45 Phoenix, Arizona



## Lode Mining Claim Map of the **GA159** Lode Claim, attached to and made a part of the Location Notice

Map Scale: 1 ''' = 2000'

The Claim is located in: Section(s) 22, T7S, R18E, G&SRM, Pinal County, Arizona.

TIE: The Location Monument of this claim is approximately 12264 feet East and 14284 feet South from the NW corner of Section 8, T7S, R18E, G&SRM, Pinal County, Arizona. Witness Post for SW Corner is 125' NW. Witness Post for NW Corner is 270' E. The claim is 1500' long x 600' wide.

Monuments are 1-1/2" x 1-1/2" x 5' wood posts projecting at least four feet above the ground location monuments are generally set 50' inside the North or South endline along the center of each claim unless otherwise depicted.

сл

P 2: 45

ARIZORA

#### ARIZONA NOTICE OF LOCATION (LODE CLAIM)

NOTICE IS HEREBY GIVEN THAT KENNECOTT EXPLORATION COMPANY, whose mailing address is 224 North 2200 West, Salt Lake City, Utah 84116 by its undersigned officer, makes this location of the <u>GA160 Lode Mining Claim</u>, in Pinal County, Arizona.

-		Continu		South, and said claim is within the:
1.00	luarter	Section	Township	Range
S	W	22	7S	18E
	W	22 al County, Arizo	7S	18E

This claim is 1500 feet in length and 600 feet in width. This Notice of Location is posted on the centerline of the claim. The claim runs from the location monument on which this notice is posted 1450 feet in a northerly direction to the North end line and 50 feet in a southerly direction to the South end line. The claim boundaries are marked by six monuments, one at each corner and one at the center of each endline. The location monument on which this notice is posted within Section 22, Township 7S, Range 18E, Pinal County, Arizona, G&SRM, and is approximately 12831 feet East and 14284 feet South from the NW corner of Section 8, Township 7S, Range 18E, G&SRM, Pinal County, Arizona.

The undersigned claims the ground as depicted on the map that is attached to a copy of this Notice of Location filed in the office of the County Recorder, Pinal County, Arizona.

The claim has been monumented in accordance with State and Federal law. Corner, end centers and location monuments are posts,  $1-1/2^{"} \times 1-1/2^{"} \times 5'$  projecting at least 4' above the ground.

Located, dated and posted on the ground the 17th day of November, 2015.

KENNECOTT EXPLORATION COMPANY

By: Erik Best, its Operating Officer

ENIX. ARIZON

GA120 GA110 G4727 6 UV4D G47	-	GAA33 - CAA3A				15			GRA30 G	GA431 A435	998 86	GA099	GA100 -	. GA101 •	1-GA102	1		-			13
		GA1	23	• G,	A124	1		1	1 -		GA125	GA126	GA127	GA128	GA129	GA130	GA131	GA132	GA133		
21	- GA145	• GA146	• GA147	• GA148	• GA149	<b>3</b> GA150	• GA151	• GA152	• GA153	• GA154	GA134	GA135 ••	GA136 😁	GA137 ••	GA138	GA139	GA140 ••	GA141 ••	GA142 🔸	GA143 •	GA144
(N	- GA150	•• GA157	GA158	• GA159	GA160	• GA161 22	🕶 GA162	• GA163	• GA164	🕶 GA165	GA442	GA443	GA444	GA445	GA446 N GA177 60	GA178	GA179	GA180	GA181	GA182	GA183 44
	GA107	GA168	GA169	GA170	GA171	GA172	GA173	GA174	GA175 -	GA176	GA447	G <b>A</b> 448	GA419	GA450	GA451	GA436	GA437	GA438	1	GA184	GA185
28						27		G	GA441		GA507	GA508	GA509	GA510	94511 C	GA499	64500	GA501	GA502	742 GA493	GA494

Lode Mining Claim Map of the **GA160** Lode Claim, attached to and made a part of the Location Notice

Map Scale: 1 ''' = 2000'

The Claim is located in: Section(s) 22, T7S, R18E, G&SRM, Pinal County, Arizona.

TIE: The Location Monument of this claim is approximately 12831 feet East and 14284 feet South from the NW corner of Section 8, T7S, R18E, G&SRM, Pinal County, Arizona. The claim is 1500' long x 600' wide.

Monuments are  $1-1/2'' \times 1-1/2'' \times 5'$  wood posts projecting at least four feet above the ground. Location monuments are generally set 50' inside the North or South endline along the center of each thim unless otherwise depicted.

M

J

2

MX, ARIZOTI

#### **ARIZONA NOTICE OF LOCATION** (LODE CLAIM)

NOTICE IS HEREBY GIVEN THAT KENNECOTT EXPLORATION COMPANY, whose mailing address is 224 North 2200 West, Salt Lake City, Utah 84116 by its undersigned officer, makes this location of the GA161 Lode Mining Claim, in Pinal County, Arizona.

The general course of the claim is from the North to South, and said claim is within the:

Quarter	Section	Township	Range
NE	22	<b>7</b> S	18E
SE	22	75	18E
SW	22	<b>7</b> S	18E
NW	22	<b>7</b> S	18E
G&SRM, Pin	al County, Arizo	na	

inal County, Arizona.

This claim is 1500 feet in length and 600 feet in width. This Notice of Location is posted on the centerline of the claim. The claim runs from the location monument on which this notice is posted 1450 feet in a northerly direction to the North end line and 50 feet in a southerly direction to the South end line. The claim boundaries are marked by six monuments, one at each corner and one at the center of each endline. The location monument on which this notice is posted is situated within Section 22, Township 7S, Range 18E, Pinal County, Arizona, G&SRM, and is approximately 13399 feet East and 14284 feet South from the NW corner of Section 8, Township 7S, Range 18E, G&SRM, Pinal County, Arizona.

The undersigned claims the ground as depicted on the map that is attached to a copy of this Notice of Location filed in the office of the County Recorder, Pinal County, Arizona.

The claim has been monumented in accordance with State and Federal law. Corner, end centers and location monuments are posts,  $1-1/2^{"} \times 1-1/2^{"} \times 5^{'}$  projecting at least 4' above the ground.

Located, dated and posted on the ground the 17th day of November, 2015.

By: Erik Best, its Operating Officer

64120 64110 64727 600040 64720 01040		GAA33 - AA3A				15				GA431 435	860	GA099	GA100	GA101 •	-1-GA102	1		+ •			13
		GA1	23	G,	A124	1.		<b>P</b>	1	+	GA125	GA126	GA127	GA128	GA129	GA130	GA131	GA132	GA 133		
21	- GA145	• GA146	• GA147	• GA148	• GA149	6A150	• GA151	• GA152	• GA153	• GA154	GA134 🔸	GA135 ••	GA136	GA137	GA138	GA139	GA140	GA141	GA142 🔸	GA143	GA144
	- GA 150	GA157	GA158	• GA159	GA160	CA161 25	• GA162	• GA163	- GA164	🔸 GA165	GA442	GA443	GA444	GA445	GA446 N		• GA179	GA180	GA181		GA183 44
	GA 101	GA168	GA169	GA170	GA171	GA172	GA173	GA174	GA175 -	GA176	GA447	G 448	GA49 -	GA450	GA451	GA436	GA437	GA438	GA439	GA184	GA185
28						27		G	GA441.		• GA507	• GA508	• GA509	• GA510	9A511 C	GA499	A GA500	• GA501	GA502	742 GA493	GA494

## Lode Mining Claim Map of the **GA161** Lode Claim, attached to and made a part of the Location Notice

Map Scale: 1 ''' = 2000'

The Claim is located in: Section(s) 22, T7S, R18E, G&SRM, Pinal County, Arizona.

TIE: The Location Monument of this claim is approximately 13399 feet East and 14284 feet South from the NW corner of Section 8, T7S, R18E, G&SRM, Pinal County, Arizona. The claim is 1500' long x 600' wide.

INIX, ARIZO

S

D 2:

Monuments are  $1-1/2'' \times 1-1/2'' \times 5'$  wood posts projecting at least four feet above the ground. Location monuments are generally set 50' inside the North or South endline along the center of each claim unless otherwise depicted.

H C

----

30-

32

When recorded return to: Kennecott Exploration Company 224 North 2200 West Salt Lake City, UT 84116 Attn: Land Department

#### ARIZONA NOTICE OF LOCATION (LODE CLAIM)

NOTICE IS HEREBY GIVEN THAT KENNECOTT EXPLORATION COMPANY, whose mailing address is 224 North 2200 West, Salt Lake City, Utah 84116 by its undersigned officer, makes this location of the <u>GA162 Lode Mining Claim</u>, in Pinal County, Arizona.

Quarter	Section	Township	South, and said claim is within the: Range
NE	22	7S	18E
SE	22	75	18E

This claim is 1500 feet in length and 600 feet in width. This Notice of Location is posted on the centerline of the claim. The claim runs from the location monument on which this notice is posted 1450 feet in a northerly direction to the North end line and 50 feet in a southerly direction to the South end line. The claim boundaries are marked by six monuments, one at each corner and one at the center of each endline. The location monument on which this notice is posted within Section 22, Township 7S, Range 18E, Pinal County, Arizona, G&SRM, and is approximately 13966 feet East and 14284 feet South from the NW corner of Section 8, Township 7S, Range 18E, G&SRM, Pinal County, Arizona.

The undersigned claims the ground as depicted on the map that is attached to a copy of this Notice of Location filed in the office of the County Recorder, Pinal County, Arizona.

The claim has been monumented in accordance with State and Federal law. Corner, end centers and location monuments are posts,  $1-1/2" \times 1-1/2" \times 5'$  projecting at least 4' above the ground.

Located, dated and posted on the ground the 17th day of November, 2015.

By: Erik Best, its Operating Officer



GA120 GA110 GA727 6 UV45 GA2 JO		GAA33 - AA3A				15			GRAD G	GA437 A435	860 860	GA099	GA100	GA101 •	1 GA162	1					13
		GA1	23	• G,	A124			1		-	GA125	GA126	GA127	GA128	GA129	GA130	GA131	GA132	GA 133		
21	0 - 0A145	• GA146	• GA147	• GA148	• GA149	50 GA150	• GA151	• GA152	• GA153	• GA154	GA134 ••	GA135 🐽	GA136	GA137	GA138	GA139	GA140 ••	GA141 ••	GA142 •	GA143	4 GA144
	GA 150	3 🕶 GA157	GA158	• GA159	• GA160	🕶 GA161	• GA162	• GA163	GA164	🕶 GA165	• GA442	• GA443	• GA444	• GA445	GA446 N GA177 C		• GA179	GA180	GA181	GA182	GA183
	GA 107	GA168	GA169	GA170	GA171	GA172	GA173	GA174	GA175	GA176	GA447	G 448	GA49	GA450	GA451	GA436	GA437	GA438		GA184	GA185
28						27		G	3A441		GA507	GA508	GA509	GA510	64511 C	GA499	• GA500	• GA501	• GA502	750 - CA493	GA494

# Lode Mining Claim Map of the **GA162** Lode Claim, attached to and made a part of the Location Notice

Map Scale: 1 ''' = 2000'

The Claim is located in: Section(s) 22, T7S, R18E, G&SRM, Pinal County, Arizona.

TIE: The Location Monument of this claim is approximately 13966 feet East and 14284 feet South from the NW corner of Section 8, T7S, R18E, G&SRM, Pinal County, Arizona. The claim is 1500' long x 600' wide.

Monuments are 1-1/2" x 1-1/2" x 5' wood posts projecting at least four feet above the ground. Tocation monuments are generally set 50' inside the North or South endline along the center of each claim unless.

5 P 2: 45

#### ARIZONA NOTICE OF LOCATION (LODE CLAIM)

NOTICE IS HEREBY GIVEN THAT KENNECOTT EXPLORATION COMPANY, whose mailing address is 224 North 2200 West, Salt Lake City, Utah 84116 by its undersigned officer, makes this location of the <u>GA163 Lode Mining Claim</u>, in Pinal County, Arizona.

The general course of the claim is from the North to South, and said claim is within the:QuarterSectionTownshipRangeNE227S18ESE227S18EG&SRM, Pinal County, Arizona.18E

This claim is 1500 feet in length and 600 feet in width. This Notice of Location is posted on the centerline of the claim. The claim runs from the location monument on which this notice is posted 1450 feet in a northerly direction to the North end line and 50 feet in a southerly direction to the South end line. The claim boundaries are marked by six monuments, one at each corner and one at the center of each endline. The location monument on which this notice is posted within Section 22, Township 7S, Range 18E, Pinal County, Arizona, G&SRM, and is approximately 14534 feet East and 14284 feet South from the NW corner of Section 8, Township 7S, Range 18E, G&SRM, Pinal County, Arizona.

The undersigned claims the ground as depicted on the map that is attached to a copy of this Notice of Location filed in the office of the County Recorder, Pinal County, Arizona.

The claim has been monumented in accordance with State and Federal law. Corner, end centers and location monuments are posts,  $1-1/2^{"} \times 1-1/2^{"} \times 5'$  projecting at least 4' above the ground.

Located, dated and posted on the ground the 17th day of November, 2015.

KENNECOTT EXPLORATION COMPANY

ETS

By: Erik Best, its Operating Officer

HCENX, ARIZON

5 P 2:

GA120 GA110 GA727 6 UV49 GA72 1,149		GRA33 - CRA3A				15			GRA30 G	GA431 A435	• + GA GA098	GA099	GA100 *	GA101 •	1 GA 182	4	1				13
		GA1	23	• G,	A124	1	1	1 .		-	GA125	GA126	GA127	GA128	GA129	GA130	GA131	GA132	GA 133		
21	0 + GA145	• GA146	6A147	GA148	• GA149	6A150	• GA151	• GA152		• GA154	GA134	GA135	GA136	GA137 ••	GA138	GA139	GA140 ••	GA141	GA142	GA143 •	4 GA144
	- GA 150	🕶 GA157	GA158	🕶 GA159	• GA160	• GA161	• GA162	GA163		🕶 GA165	GA442	GA443	GA444	GA445	GA446 N	1	• GA179	• GA180	• GA181	GA182	GA183
	GAIOT	GA168	GA169	GA170	GA171	GA172	GA173	GA174	GA175 -	GA176	GA447	G 448	GA49	GA450	GA451	GA436	GA437	GA438		GA184	GA185
28				2 2 2		27		C	GA441		GA507	GA508	• GA509	• GA510	94511 C	GA499	G GA500	• GA501	GA502	7400 CA493	GA494

# Lode Mining Claim Map of the **GA163** Lode Claim, attached to and made a part of the Location Notice

Map Scale: 1 ''' = 2000'

The Claim is located in: Section(s) 22, T7S, R18E, G&SRM, Pinal County, Arizona.

TIE: The Location Monument of this claim is approximately 14534 feet East and 14284 feet South from the NW corner of Section 8, T7S, R18E, G&SRM, Pinal County, Arizona. The claim is 1500' long x 600' wide.

Monuments are  $1-1/2'' \times 1-1/2'' \times 5'$  wood posts projecting at least four feet above the ground. Location monuments are generally set 50' inside the North or South endline along the center of each claim unless otherwise depicted.

AMC436134

When recorded return to: Kennecott Exploration Company 224 North 2200 West Salt Lake City, UT 84116 Attn: Land Department

#### ARIZONA NOTICE OF LOCATION (LODE CLAIM)

NOTICE IS HEREBY GIVEN THAT KENNECOTT EXPLORATION COMPANY, whose mailing address is 224 North 2200 West, Salt Lake City, Utah 84116 by its undersigned officer, makes this location of the <u>GA164 Lode Mining Claim</u>, in Pinal County, Arizona.

The general course of the claim is from the North to South, and said claim is within the:QuarterSectionTownshipRangeNE227S18ESE227S18EG&SRM, Pinal County, Arizona.18E

This claim is 1500 feet in length and 600 feet in width. This Notice of Location is posted on the centerline of the claim. The claim runs from the location monument on which this notice is posted 1450 feet in a northerly direction to the North end line and 50 feet in a southerly direction to the South end line. The claim boundaries are marked by six monuments, one at each corner and one at the center of each endline. The location monument on which this notice is posted is situated within Section 22, Township 7S, Range 18E, Pinal County, Arizona, G&SRM, and is approximately 15102 feet East and 14284 feet South from the NW corner of Section 8, Township 7S, Range 18E, G&SRM, Pinal County, Arizona.

The undersigned claims the ground as depicted on the map that is attached to a copy of this Notice of Location filed in the office of the County Recorder, Pinal County, Arizona.

The claim has been monumented in accordance with State and Federal law. Corner, end centers and location monuments are posts,  $1-1/2'' \times 1-1/2'' \times 5'$  projecting at least 4' above the ground.

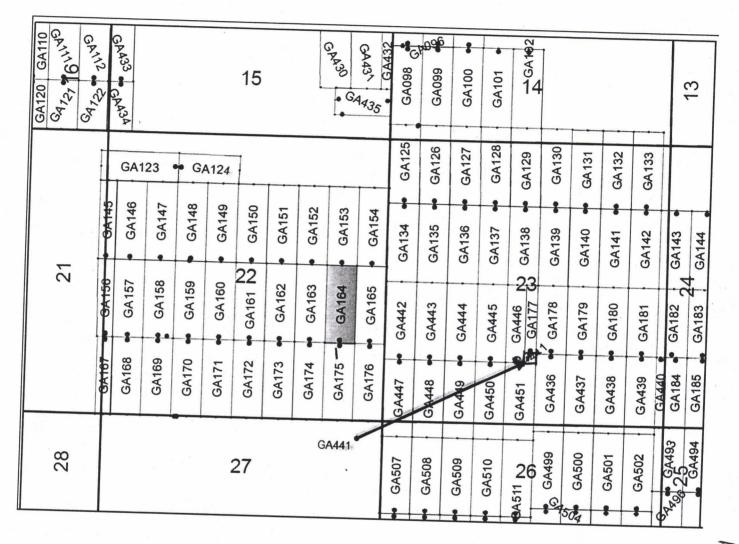
Located, dated and posted on the ground the 17th day of November, 2015.

KENNECOTT EXPLORATION COMPANY

By: Erik Best, its Operating Officer

S N

UX, ARIZONY



## Lode Mining Claim Map of the **GA164** Lode Claim, attached to and made a part of the Location Notice

Map Scale: 1 ''' = 2000'

The Claim is located in: Section(s) 22, T7S, R18E, G&SRM, Pinal County, Arizona.

TIE: The Location Monument of this claim is approximately 15102 feet East and 14284 feet South from the NW corner of Section 8, T7S, R18E, G&SRM, Pinal County, Arizona. The claim is 1500' long x 600' wide.

Monuments are  $1-1/2'' \times 1-1/2'' \times 5'$  wood posts projecting at least four feet above the ground. Location monuments are generally set 50' inside the North or South endline along the center of each claim unless otherwise depicted.

JAN

21 :S C S

AMC436135

UT

3

RECIS

When recorded return to: Kennecott Exploration Company 224 North 2200 West Salt Lake City, UT 84116 Attn: Land Department

#### ARIZONA NOTICE OF LOCATION (LODE CLAIM)

NOTICE IS HEREBY GIVEN THAT KENNECOTT EXPLORATION COMPANY, whose mailing address is 224 North 2200 West, Salt Lake City, Utah 84116 by its undersigned officer, makes this location of the <u>GA165 Lode Mining Claim</u>, in Pinal County, Arizona.

Quarter	Section	Township	South, and said claim is within the Range
NE	22	75	18E
SE	22	75	18E

This claim is 1500 feet in length and 600 feet in width. This Notice of Location is posted on the centerline of the claim. The claim runs from the location monument on which this notice is posted 1450 feet in a northerly direction to the North end line and 50 feet in a southerly direction to the South end line. The claim boundaries are marked by six monuments, one at each corner and one at the center of each endline. The location monument on which this notice is posted is situated within Section 22, Township 7S, Range 18E, Pinal County, Arizona, G&SRM, and is approximately 15669 feet East and 14284 feet South from the NW corner of Section 8, Township 7S, Range 18E, G&SRM, Pinal County, Arizona.

The undersigned claims the ground as depicted on the map that is attached to a copy of this Notice of Location filed in the office of the County Recorder, Pinal County, Arizona.

The claim has been monumented in accordance with State and Federal law. Corner, end centers and location monuments are posts,  $1-1/2^{"} \times 1-1/2^{"} \times 5'$  projecting at least 4' above the ground.

Located, dated and posted on the ground the 17th day of November, 2015.

By: Erik Best, its Operating Officer

64120 64110 64727 64149 6472 149		GAA33 - CAA34				15			GRA30 G	GA431 A35	860	GA099	GA100	GA101 •	1 GA 102	1					13
		GA1	123	G,	A124	1	<b>-</b>	+		+	GA125	GA126	GA127	GA128	GA129	GA130	GA131	GA132	GA 133		
21	- GA145	• GA146	• GA147	• GA148	• GA149	50 GA150	• GA151	• GA152	• GA153	• GA154	GA134 🔸	GA135 •	GA136	GA137 ••	GA138	GA139	GA140	GA141 •	GA142 ••	GA143 •	GA144
	GA 150	3 🕶 GA157	GA158	• GA159	GA160	• GA161	• GA162	• GA163	GA164	- GA165	• GA442	• GA443	• GA444	• GA445	GA446 N GA177 C	1.1.1	• GA179	GA180	GA181	GA182	GA183 44
	GA 107	GA168	GA169	GA170	GA171	GA172	GA173	GA174	GA175	GA176	GA447	G448	GA49	GA450	GA451	GA436	GA437	GA438	GA439	GA184	GA185
28						27		C	GA441		• GA507	• GA508	• GA509	• GA510	64511 <b>5</b>	• GA499	GA500	• GA501	• GA502	72 GA493	GA494

Lode Mining Claim Map of the **GA165** Lode Claim, attached to and made a part of the Location Notice

Map Scale: 1 ''' = 2000'

The Claim is located in: Section(s) 22, T7S, R18E, G&SRM, Pinal County, Arizona.

TIE: The Location Monument of this claim is approximately 15669 feet East and 14284 feet South from the NW corner of Section 8, T7S, R18E, G&SRM, Pinal County, Arizona. The claim is 1500' long x 600' wide.

Monuments are  $1-1/2'' \ge 1-1/2'' \ge 5''$  wood posts projecting at least four feet above the ground. Location monuments are generally set 50' inside the North or South endline along the center of each claim unless otherwise depicted.

C., ..

сл П

#### ARIZONA NOTICE OF LOCATION (LODE CLAIM)

NOTICE IS HEREBY GIVEN THAT KENNECOTT EXPLORATION COMPANY, whose mailing address is 224 North 2200 West, Salt Lake City, Utah 84116 by its undersigned officer, makes this location of the <u>GA166 Lode Mining Claim</u>, in Pinal County, Arizona.

<b>•</b> • •			South, and said claim is within the:
Quarter	Section	Township	Range
SW	24		
	nal County, Arizo	7S	18E

This claim is 1500 feet in length and 600 feet in width. This Notice of Location is posted on the centerline of the claim. The claim runs from the location monument on which this notice is posted 50 feet in a northerly direction to the North end line and 1450 feet in a southerly direction to the South end line. The claim boundaries are marked by six monuments, one at each corner and one at the center of each endline. The location monument on which this notice is posted is situated within Section 24, Township 75, Range 18E, Pinal County, Arizona, G&SRM, and is approximately 22484 feet East and 14356 feet South from the NW corner of Section 8, Township 7S, Range 18E, G&SRM, Pinal County, Arizona.

The undersigned claims the ground as depicted on the map that is attached to a copy of this Notice of Location filed in the office of the County Recorder, Pinal County, Arizona.

The claim has been monumented in accordance with State and Federal law. Corner, end centers and location monuments are posts,  $1-1/2^{"} \times 1-1/2^{"} \times 5^{'}$  projecting at least 4' above the ground.

Located, dated and posted on the ground the 12th day of November, 2015.

KENNECOTT EXPLORATION COMPANY

Else

By: Erik Best, its Operating Officer

PHOETIX, ARIZONA S

AMC436136

50					35	0		Ű	Ċ	ଡି	Ö	ð	G	ື່ອ 3		GA	GA	GA	GA	GA290	31	GA292
					GA264	GA265	GA266	GA267	GA268	GA269 🖷	GA270 +	GA271 •	GA272 🖷	GA273	GA274 😁	GA275 -	GA276	GA277	GA278 🔸	G4535	GP236 49	GA537
	• GA245	• GA246	• GA247	• GA248	• GA249	GA250	GA251	GA252	GA253	GA254	GA255	GA256	GA257	GA258	GA259	GA260	GA261	GA262	GA263	GA528	GA529	GA530
17	GASN2	GA513	GAS1A	·GA515		- GA503	GA50A	- GA505	- GA506	GA496	GA497	GA498 GA197	GA198	C GA199	GA200	GA201	GA202	GA203	GA204	GA486	30 GA487	GA488
	GA507	GA508	GA509	GA510	GA511	GA499	GA500	GA501	GA502	• GA493	GA49A ••	GA495	GA190	GA191	• GA192	• GA193	GA194	• GA195	• GA196	- GA186	7** GA187	<ul> <li>GA188</li> <li>GA476</li> </ul>
GA176 22 GA165	1 0	GA448 •• GA443	GA449 •• GA444	GA450 •• GA445	GA451 50 GA446	GA436 GA178	GA437 - GA179	GA438 • GA180	GA439 •• GA181	GA440 • GA182 GA184 • GA182	GA185 • GA183	GA166 •	GA155		24						19	

# Lode Mining Claim Map of the **GA166** Lode Claim, attached to and made a part of the Location Notice

Map Scale: 1 ''' = 2000'

The Claim is located in: Section(s) 24, T7S, R18E, G&SRM, Pinal County, Arizona.

TIE: The Location Monument of this claim is approximately 22484 feet East and 14356 feet South from the NW corner of Section 8, T7S, R18E, G&SRM, Pinal County, Arizona. The claim is 1500' long x 600' wide.

Monuments are  $1-1/2'' \ge 1-1/2'' \ge 5''$  wood posts projecting at least four feet above the ground. Location monuments are generally set 50' inside the North or South endline along the center of each claim unless otherwise depicted.

2015 ESD: ANZON JAN 15 U N

AMC43613

When recorded return to: Kennecott Exploration Company 224 North 2200 West Salt Lake City, UT 84116 Attn: Land Department

#### ARIZONA NOTICE OF LOCATION (LODE CLAIM)

NOTICE IS HEREBY GIVEN THAT KENNECOTT EXPLORATION COMPANY, whose mailing address is 224 North 2200 West, Salt Lake City, Utah 84116 by its undersigned officer, makes this location of the <u>GA167 Lode Mining Claim</u>, in Pinal County, Arizona.

Quarter	Section	Township	South, and said claim Range	
SE	21	75	18E	
SW	22	<b>7</b> S	18E	

This claim is 1500 feet in length and 320 feet in width. This Notice of Location is posted on the centerline of the claim. The claim runs from the location monument on which this notice is posted 50 feet in a northerly direction to the North end line and 1450 feet in a southerly direction to the South end line. The claim boundaries are marked by six monuments, one at each corner and one at the center of each endline. The location monument on which this notice is posted is situated within Section 22, Township 75, Range 18E, Pinal County, Arizona, G&SRM, and is approximately 10709 feet East and 14394 feet South from the NW corner of Section 8, Township 75, Range 18E, G&SRM, Pinal County, Arizona. Witness Post for NW Corner is 135' E. Witness Post for SE Corner is 1200' E. Witness Post for SW Corner is 1480' E. Witness Post for S Endline is 1330' E.

The undersigned claims the ground as depicted on the map that is attached to a copy of this Notice of Location filed in the office of the County Recorder, Pinal County, Arizona.

The claim has been monumented in accordance with State and Federal law. Corner, end centers and location monuments are posts,  $1-1/2'' \times 1-1/2'' \times 5'$  projecting at least 4' above the ground.

Located, dated and posted on the ground the 17th day of November, 2015.

E Ber

By: Erik Best, its Operating Officer

6472, 64140		GRA33 - CRA3A				15				GA431 A435	98 GA	GA099	GA100	GA101 •	1 1 2 0 4 1 8 5		-				13
	• • • • • • • • • • • • • • • • • • •	GA1	23	G,	A124	1	1				GA125	GA126	GA127	GA128	GA129	GA130	GA131	GA 132	GA133		
21	0A145	•	• GA147	• GA148	• GA149	50 GA150	• GA151	• GA152	• GA153	• GA154	GA134	GA135 ••	GA136	GA137	GA138	GA139	GA140 ••	GA141 •	GA142 •	GA143 •	GA144
	- CA150	• GA157	GA158	🕶 GA159	• GA160	• GA161	🕶 GA162	•• GA163	GA164	• GA165	GA442	GA443	GA444	GA445	GA446 N GA177 C	GA178	• GA179	• GA180	• GA181	• GA182	GA183 44
	GATON	GA168	GA169	GA170	GA171	GA172	GA173	GA174	GA175 -	GA176	GA447	G448	GA49	GA450	GA451	GA436	GA437	GA438	GA439	GA184	GA185
28						27		G	GA441		GA507	GA508	GA509	GA510	94511 C	GA499	GA500	GA501	GA502	7700 CA493	GA494

## Lode Mining Claim Map of the **GA167** Lode Claim, attached to and made a part of the Location Notice

Map Scale: 1 ''' = 2000'

The Claim is located in: Section(s) 21, 22, T7S, R18E, G&SRM, Pinal County, Arizona.

TIE: The Location Monument of this claim is approximately 10709 feet East and 14394 feet South from the NW corner of Section 8, T7S, R18E, G&SRM, Pinal County, Arizona. Witness Post for NW Corner is 135' E. Witness Post for SE Corner is 1200' E. Witness Post for SW Corner is 1480' E. Witness Post for S Endline is 1330' E. The claim is 1500' long x 320' wide.

Monuments are  $1-1/2'' \times 1-1/2'' \times 5''$  wood posts projecting at least four feet above the ground. Location monuments are generally set 50' inside the North or South endline along the center of each claim unless otherwise depicted.

02

### ARIZONA NOTICE OF LOCATION (LODE CLAIM)

NOTICE IS HEREBY GIVEN THAT KENNECOTT EXPLORATION COMPANY, whose mailing address is 224 North 2200 West, Salt Lake City, Utah 84116 by its undersigned officer, makes this location of the <u>GA168 Lode Mining Claim</u>, in Pinal County, Arizona.

			South, and said claim is within the:
Quarter	Section	Township	Range
SW	22	<b>7</b> S	18E

This claim is 1500 feet in length and 600 feet in width. This Notice of Location is posted on the centerline of the claim. The claim runs from the location monument on which this notice is posted 50 feet in a northerly direction to the North end line and 1450 feet in a southerly direction to the South end line. The claim boundaries are marked by six monuments, one at each corner and one at the center of each endline. The location monument on which this notice is posted is situated within Section 22, Township 7S, Range 18E, Pinal County, Arizona, G&SRM, and is approximately 11132 feet East and 14393 feet South from the NW corner of Section 8, Township 7S, Range 18E, G&SRM, Pinal County, Arizona. Witness Post for SE Corner is 630' E. Witness Post for SW Corner is 1200' E. Witness Post for S Endline is 950' E.

The undersigned claims the ground as depicted on the map that is attached to a copy of this Notice of Location filed in the office of the County Recorder, Pinal County, Arizona.

The claim has been monumented in accordance with State and Federal law. Corner, end centers and location monuments are posts,  $1-1/2^{"} \times 1-1/2^{"} \times 5^{'}$  projecting at least 4' above the ground.

Located, dated and posted on the ground the 17th day of November, 2015.

KENNECOTT EXPLORATION COMPANY

ES

By: Erik Best, its Operating Officer

ப

D 2:

64120 64110 64727 600040	_	GAA33 - AA3A				15			GRAJO G	GA431 A435	A2 860	GA099	. GA100 -	GA101 •	1-GA102	1	-				13
		GA1	23	• G,	A124	1.		+			GA125	GA126	GA127	GA128	GA129	GA130	GA131	GA 132	GA133		
21	6A145	• GA146	• GA147	• GA148	• GA149	6A150	• GA151	• GA152	• GA153	• GA154	GA134	GA135	GA136	GA137	GA138	GA139	GA140	GA141 •	GA142 •	GA143	4 GA144
	GA 150	8 🕶 GA157	GA158	• GA159	<b>GA160</b>	- GA161	• GA162	• GA163	GA164	- GA165	• GA442	• GA443	• GA444	• GA445	6A446 N GA446 N	GA178	• GA179	• GA180	• GA181	GA182	GA183
	GA 107	GA168	GA169	GA170	GA171	GA172	GA173	GA174	GA175	GA176	GA447	G 448	GA419	GA450	GA451	GA436	GA437	GA438	GA439	GA184	GA185
28						27		C	GA441		• GA507	• GA508	• GA509	• GA510	64511 C	GA499	A. GA500	• GA501	GA502	74.00 CA493	_GA494

Lode Mining Claim Map of the **GA168** Lode Claim, attached to and made a part of the Location Notice

Map Scale: 1 ''' = 2000'

The Claim is located in: Section(s) 22, T7S, R18E, G&SRM, Pinal County, Arizona.

TIE: The Location Monument of this claim is approximately 11132 feet East and 14393 feet South from the NW corner of Section 8, T7S, R18E, G&SRM, Pinal County, Arizona. Witness Post for SE Corner is 630' E. Witness Post for SW Corner is 1200' E. Witness Post for S Endline is 950' E. The claim is 1500' long x 600' wide.

Monuments are 1-1/2" x 1-1/2" x 5' wood posts projecting at least four feet above the ground. Location monuments are generally set 50' inside the North or South endline along the center of each claim unless otherwise depicted.

D 2: U

### ARIZONA NOTICE OF LOCATION (LODE CLAIM)

NOTICE IS HEREBY GIVEN THAT KENNECOTT EXPLORATION COMPANY, whose mailing address is 224 North 2200 West, Salt Lake City, Utah 84116 by its undersigned officer, makes this location of the <u>GA169 Lode Mining Claim</u>, in Pinal County, Arizona.

The general cours	se of the claim is fr	om the North to	South, and said claim is within the:
SW	Section 22	<u>Township</u> 7S	Range 18E
G&SRM, I	Pinal County, Arizo	ona.	

This claim is 1500 feet in length and 600 feet in width. This Notice of Location is posted on the centerline of the claim. The claim runs from the location monument on which this notice is posted 50 feet in a northerly direction to the North end line and 1450 feet in a southerly direction to the South end line. The claim boundaries are marked by six monuments, one at each corner and one at the center of each endline. The location monument on which this notice is posted is situated within Section 22, Township 7S, Range 18E, Pinal County, Arizona, G&SRM, and is approximately 11699 feet East and 14393 feet South from the NW corner of Section 8, Township 7S, Range 18E, G&SRM, Pinal County, Arizona. Witness Post for NE Corner is 125' NW. Witness Post for SE Corner is 65' E. Witness Post for SW Corner is 630' E. Witness Post for S Endline is 350' E.

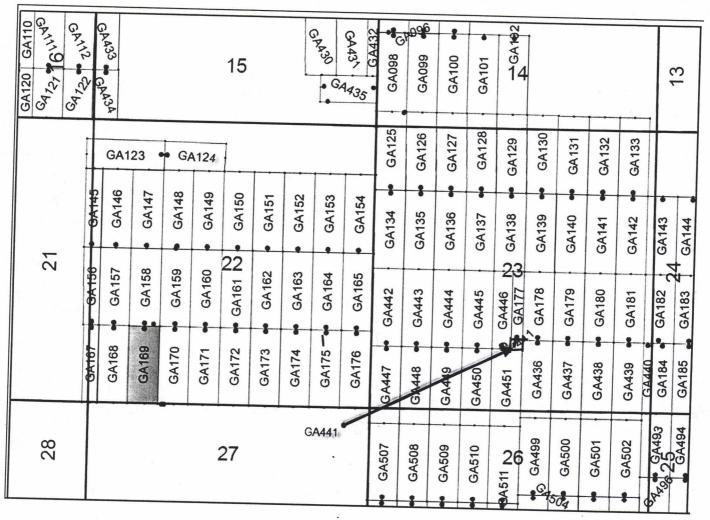
The undersigned claims the ground as depicted on the map that is attached to a copy of this Notice of Location filed in the office of the County Recorder, Pinal County, Arizona.

The claim has been monumented in accordance with State and Federal law. Corner, end centers and location monuments are posts,  $1-1/2" \times 1-1/2" \times 5'$  projecting at least 4' above the ground.

Located, dated and posted on the ground the 17th day of November, 2015.

By: Erik Best, its Operating Officer

DEGIX. ARIZO 5



### Lode Mining Claim Map of the **GA169** Lode Claim, attached to and made a part of the Location Notice

Map Scale: 1 ''' = 2000'

The Claim is located in: Section(s) 22, T7S, R18E, G&SRM, Pinal County, Arizona.

TIE: The Location Monument of this claim is approximately 11699 feet East and 14393 feet South from the NW corner of Section 8, T7S, R18E, G&SRM, Pinal County, Arizona. Witness Post for NE Corner is 125' NW. Witness Post for SE Corner is 65' E. Witness Post for SW Corner is 630' E. Witness Post for S Endline is 350' E. The claim is 1500' long x 600' wide.

Monuments are 1-1/2" x 1-1/2" x 5' wood posts projecting at least four feet above the ground. Location monuments are generally set 50' inside the North or South endline along the center of each claim unless otherwise depicted.

S

### **ARIZONA NOTICE OF LOCATION** (LODE CLAIM)

NOTICE IS HEREBY GIVEN THAT KENNECOTT EXPLORATION COMPANY, whose mailing address is 224 North 2200 West, Salt Lake City, Utah 84116 by its undersigned officer, makes this location of the GA170 Lode Mining Claim, in Pinal County, Arizona.

The general course	of the claim is f	rom the North to	South, and said claim is within the:
SW	<u>Section</u> 22 al County, Arizo	<u>Township</u> 7S	Range 18E

This claim is 1500 feet in length and 600 feet in width. This Notice of Location is posted on the centerline of the claim. The claim runs from the location monument on which this notice is posted 50 feet in a northerly direction to the North end line and 1450 feet in a southerly direction to the South end line. The claim boundaries are marked by six monuments, one at each corner and one at the center of each endline. The location monument on which this notice is posted is situated within Section 22, Township 7S, Range 18E, Pinal County, Arizona, G&SRM, and is approximately 12267 feet East and 14393 feet South from the NW corner of Section 8, Township 7S, Range 18E, G&SRM, Pinal County, Arizona. Witness Post for NW Corner is 125' NW. Witness Post for SW Corner is 65' E.

The undersigned claims the ground as depicted on the map that is attached to a copy of this Notice of Location filed in the office of the County Recorder, Pinal County, Arizona.

The claim has been monumented in accordance with State and Federal law. Corner, end centers and location monuments are posts, 1-1/2" x 1-1/2" x 5' projecting at least 4' above the ground.

Located, dated and posted on the ground the 17th day of November, 2015.

**KENNECOTT EXPLORATION COMPANY** 

By: Erik Best, its Operating Officer

D MC436 -0

UIX, ARIZON

U

N -----

GA120 GA110 GA727 6 VV49 GA2 JO		GA433 - A434	2. 2. 2.			15			CANDO C	GA431 A435	860 860	GA099	GA100	GA101 •	LGA102	1	•				13
		GA1	23	G,	A124	1.	-		+ •	·	GA125	GA126	GA127	GA128	GA129	GA130	GA 131	GA 132	GA133		
21	- GA145	• GA146	• GA147	• GA148	• GA149	50 GA150	• GA151	• GA152	• GA153	• GA154	GA134 🔸	GA135 ••	GA136	GA137	GA138	GA139	GA140	GA141	GA142 •	GA143	GA144
	GA 150	GA157	GA158	• GA159	• GA160	• GA161	• GA162	• GA163	- GA164	• GA165	• GA442	GA443	GA444	GA445	GA446 N	1	• GA179	• GA180	• GA181	• GA182	GA183 44
	GA 101	GA168	GA169	GA170	GA171	GA172	GA173	GA174	GA175 -	GA176	GA447	G 448	GA49	GA450	GA451	GA436	GA437	GA438	GA439	GA184	GA185
28						27		G	GA441		• GA507	• GA508	• GA509	GA510	04511 C	GA499	GA500	GA501	GA502	<sup>4</sup> 49, 56493	GA494

Lode Mining Claim Map of the **GA170** Lode Claim, attached to and made a part of the Location Notice

Map Scale: 1 ''' = 2000'

The Claim is located in: Section(s) 22, T7S, R18E, G&SRM, Pinal County, Arizona.

TIE: The Location Monument of this claim is approximately 12267 feet East and 14393 feet South from the NW corner of Section 8, T7S, R18E, G&SRM, Pinal County, Arizona. Witness Post for NW Corner is 125' NW. Witness Post for SW Corner is 65' E. The claim is 1500' long x 600' wide.

Monuments are  $1-1/2'' \ge 1-1/2'' \ge 5''$  wood posts projecting at least four feet above the ground. Location monuments are generally set 50' inside the North or South endline along the center of each claim timless otherwise depicted.

P 2: U8

D

MC436141

When recorded return to: Kennecott Exploration Company 224 North 2200 West Salt Lake City, UT 84116 Attn: Land Department

#### ARIZONA NOTICE OF LOCATION (LODE CLAIM)

NOTICE IS HEREBY GIVEN THAT KENNECOTT EXPLORATION COMPANY, whose mailing address is 224 North 2200 West, Salt Lake City, Utah 84116 by its undersigned officer, makes this location of the <u>GA171 Lode Mining Claim</u>, in Pinal County, Arizona.

The general course of the claim is from the North to South, and said claim is within the:QuarterSectionTownshipRangeSW227S18EG&SRM, Pinal County, Arizona.

This claim is 1500 feet in length and 600 feet in width. This Notice of Location is posted on the centerline of the claim. The claim runs from the location monument on which this notice is posted 50 feet in a northerly direction to the North end line and 1450 feet in a southerly direction to the South end line. The claim boundaries are marked by six monuments, one at each corner and one at the center of each endline. The location monument on which this notice is posted is situated within Section 22, Township 7S, Range 18E, Pinal County, Arizona, G&SRM, and is approximately 12835 feet East and 14393 feet South from the NW corner of Section 8, Township 7S, Range 18E, G&SRM, Pinal County, Arizona.

The undersigned claims the ground as depicted on the map that is attached to a copy of this Notice of Location filed in the office of the County Recorder, Pinal County, Arizona.

The claim has been monumented in accordance with State and Federal law. Corner, end centers and location monuments are posts,  $1-1/2^{"} \times 1-1/2^{"} \times 5^{'}$  projecting at least 4' above the ground.

Located, dated and posted on the ground the 17th day of November, 2015.

By: Erik Best, its Operating Officer



GA120 GA110 GA727 6 UV49 GA2		GAA33 - AA3A				15				GA437 A435	<u>8</u> 60	GA099	. GA100 .	GA101 •	-1 GA182	1	-				13
		GA1	23	• G,	A124	1.					GA125	GA126	GA127	GA128	GA129	GA130	GA 131	GA 132	GA 133		
21	0A145	• GA146	• GA147	• GA148	• GA149	6A150	• GA151	• GA152	• GA153	• GA154	GA134 🔸	GA135 ••	GA136	GA137	GA138	GA139	GA140	GA141 •	GA142 •	, GA143	1
	GA 150	🕶 GA157	GA158	🕶 GA159	• GA160	• GA161	• GA162	• GA163	GA164	🕶 GA165	GA442	GA443	GA444	GA445	GA446 N GA177 C	GA178	• GA179	• GA180	GA181	GA182	GA183 44
	GA 107	GA168	GA169	GA170	GA171	GA172	GA173	GA174	GA175 -	GA176	GA447	G <b>4</b> 448	GA49 -	GA450	GA451	GA436	GA437	GA438	GA439	GA184	GA185
28						27		G	6A441		• GA507	• GA508	GA509	GA510	94511 C	GA499	A. GA500	GA501	GA502	74.00 JE 4493	GA494

Lode Mining Claim Map of the **GA171** Lode Claim, attached to and made a part of the Location Notice

Map Scale: 1 ''' = 2000'

The Claim is located in: Section(s) 22, T7S, R18E, G&SRM, Pinal County, Arizona.

TIE: The Location Monument of this claim is approximately 12835 feet East and 14393 feet South from the NW corner of Section 8, T7S, R18E, G&SRM, Pinal County, Arizona. The claim is 1500' long x 600' wide.

Monuments are  $1-1/2'' \times 1-1/2'' \times 5'$  wood posts projecting at least four feet above the ground. Location monuments are generally set 50' inside the North or South endline along the center of each claim unless otherwise depicted.

5 D 2:

 $\mathcal{O}$ 

When recorded return to: Kennecott Exploration Company 224 North 2200 West Salt Lake City, UT 84116 Attn: Land Department

### ARIZONA NOTICE OF LOCATION (LODE CLAIM)

NOTICE IS HEREBY GIVEN THAT KENNECOTT EXPLORATION COMPANY, whose mailing address is 224 North 2200 West, Salt Lake City, Utah 84116 by its undersigned officer, makes this location of the <u>GA172 Lode Mining Claim</u>, in Pinal County, Arizona.

Quarter	Section	Township	South, and said claim is within the Range
SE	22	7S	18E
SW	22	75	18E

This claim is 1500 feet in length and 600 feet in width. This Notice of Location is posted on the centerline of the claim. The claim runs from the location monument on which this notice is posted 50 feet in a northerly direction to the North end line and 1450 feet in a southerly direction to the South end line. The claim boundaries are marked by six monuments, one at each corner and one at the center of each endline. The location monument on which this notice is posted within Section 22, Township 7S, Range 18E, Pinal County, Arizona, G&SRM, and is approximately 13402 feet East and 14393 feet South from the NW corner of Section 8, Township 7S, Range 18E, G&SRM, Pinal County, Arizona.

The undersigned claims the ground as depicted on the map that is attached to a copy of this Notice of Location filed in the office of the County Recorder, Pinal County, Arizona.

The claim has been monumented in accordance with State and Federal law. Corner, end centers and location monuments are posts,  $1-1/2" \times 1-1/2" \times 5'$  projecting at least 4' above the ground.

Located, dated and posted on the ground the 17th day of November, 2015.

By: Erik Best, its Operating Officer

GA120 GA110 GA727 6 UV49 G472 149		GRA33 - CRA3A				15			GRA30 G	GA431 A435	GA098	GA099	GA100	GA101 •	1 GA102	1			1 -		5
		GA1	23	• G,	A124		1	1		1	GA125	GA126	GA127	GA128	GA129	GA130	GA131	GA132	GA 133		
21	BA145	• GA146	• GA147	• GA148	• GA149	54150 GA150	• GA151	• GA152	• GA153	• GA154	GA134 ••	GA135 •	GA136	GA137 ••	GA138	GA139	GA140	GA141 ••	GA142 •	GA143 •	4 GA144
	GA 150	🔸 GA157	GA158	🕶 GA159	• GA160	• GA161	• GA162	• GA163	- GA164	🕶 GA165	GA442	GA443	GA444	GA445	GA446 N	1	• GA179	• GA180	• GA181	• GA182	GA183
	GA 107	GA168	GA169	GA170	GA171	GA172	GA173	GA174	GA175 -	GA176	GA447	G <b>A</b> 448	GA49	GA450	GA451	GA436	GA437	GA438	GA439	GA184	GA185
28						27		G	6 <b>A44</b> 1		• GA507	• GA508	• GA509	• GA510	94511 C	• GA499	GA500	GA501	GA502	7720 - GA493	GA494

## Lode Mining Claim Map of the **GA172** Lode Claim, attached to and made a part of the Location Notice

Map Scale: 1 ''' = 2000'

The Claim is located in: Section(s) 22, T7S, R18E, G&SRM, Pinal County, Arizona.

TIE: The Location Monument of this claim is approximately 13402 feet East and 14393 feet South from the NW corner of Section 8, T7S, R18E, G&SRM, Pinal County, Arizona. The claim is 1500' long x 600' wide.

Monuments are 1-1/2" x 1-1/2" x 5' wood posts projecting at least four feet above the ground. Location monuments are generally set 50' inside the North or South endline along the center of each claim unless otherwise depicted.

5 D 2:

AMC436143

ப

When recorded return to: Kennecott Exploration Company 224 North 2200 West Salt Lake City, UT 84116 Attn: Land Department

### ARIZONA NOTICE OF LOCATION (LODE CLAIM)

NOTICE IS HEREBY GIVEN THAT KENNECOTT EXPLORATION COMPANY, whose mailing address is 224 North 2200 West, Salt Lake City, Utah 84116 by its undersigned officer, makes this location of the <u>GA173 Lode Mining Claim</u>, in Pinal County, Arizona.

South, and said claim is wi			<b>•</b> • •
Range	Township	Section	Quarter
	76	22	SE
18E	75	22 al County, Arizo	SE

This claim is 1500 feet in length and 600 feet in width. This Notice of Location is posted on the centerline of the claim. The claim runs from the location monument on which this notice is posted 50 feet in a northerly direction to the North end line and 1450 feet in a southerly direction to the South end line. The claim boundaries are marked by six monuments, one at each corner and one at the center of each endline. The location monument on which this notice is posted is situated within Section 22, Township 7S, Range 18E, Pinal County, Arizona, G&SRM, and is approximately 13970 feet East and 14393 feet South from the NW corner of Section 8, Township 7S, Range 18E, G&SRM, Pinal County, Arizona.

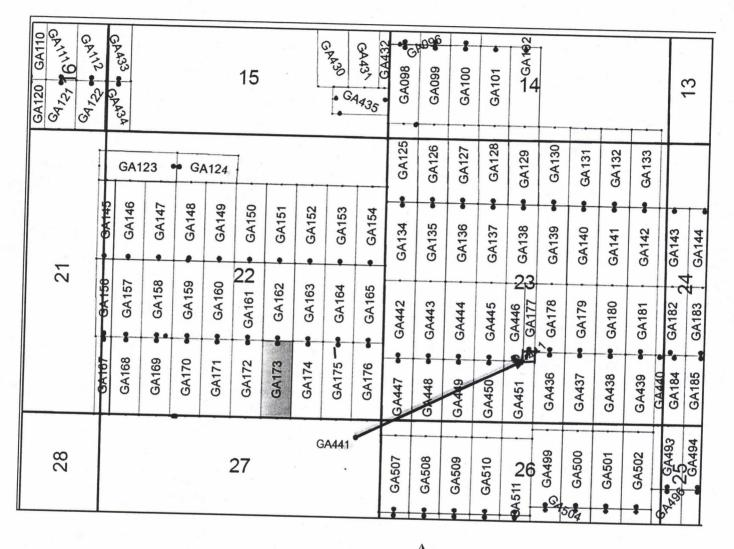
The undersigned claims the ground as depicted on the map that is attached to a copy of this Notice of Location filed in the office of the County Recorder, Pinal County, Arizona.

The claim has been monumented in accordance with State and Federal law. Corner, end centers and location monuments are posts,  $1-1/2'' \times 1-1/2'' \times 5'$  projecting at least 4' above the ground.

Located, dated and posted on the ground the 17th day of November, 2015.

ER

By: Erik Best, its Operating Officer



Lode Mining Claim Map of the **GA173** Lode Claim, attached to and made a part of the Location Notice

Map Scale: 1 ''' = 2000'

The Claim is located in: Section(s) 22, T7S, R18E, G&SRM, Pinal County, Arizona.

TIE: The Location Monument of this claim is approximately 13970 feet East and 14393 feet South from the NW corner of Section 8, T7S, R18E, G&SRM, Pinal County, Arizona. The claim is 1500' long x 600' wide.

Monuments are  $1-1/2'' \times 1-1/2'' \times 5'$  wood posts projecting at least four feet above the ground. Location monuments are generally set 50' inside the North or South endline along the center of each claim unless  $\bigcirc$  otherwise depicted.

#### ARIZONA NOTICE OF LOCATION (LODE CLAIM)

NOTICE IS HEREBY GIVEN THAT KENNECOTT EXPLORATION COMPANY, whose mailing address is 224 North 2200 West, Salt Lake City, Utah 84116 by its undersigned officer, makes this location of the <u>GA174 Lode Mining Claim</u>, in Pinal County, Arizona.

The general course of the claim is from the North to South, and said claim is within the:Quarter<br/>SESection<br/>22Township<br/>7SRange<br/>18EG&SRM, Pinal County, Arizona.

This claim is 1500 feet in length and 600 feet in width. This Notice of Location is posted on the centerline of the claim. The claim runs from the location monument on which this notice is posted 50 feet in a northerly direction to the North end line and 1450 feet in a southerly direction to the South end line. The claim boundaries are marked by six monuments, one at each corner and one at the center of each endline. The location monument on which this notice is posted is situated within Section 22, Township 7S, Range 18E, Pinal County, Arizona, G&SRM, and is approximately 14537 feet East and 14393 feet South from the NW corner of Section 8, Township 7S, Range 18E, G&SRM, Pinal County, Arizona.

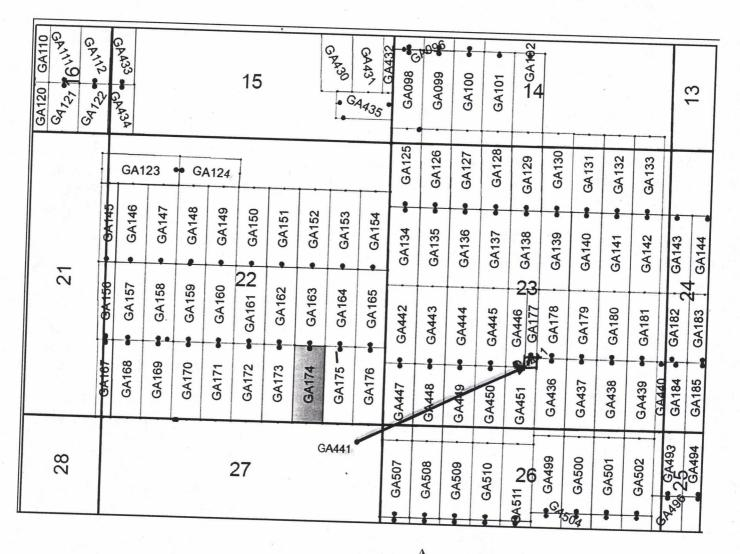
The undersigned claims the ground as depicted on the map that is attached to a copy of this Notice of Location filed in the office of the County Recorder, Pinal County, Arizona.

The claim has been monumented in accordance with State and Federal law. Corner, end centers and location monuments are posts,  $1-1/2'' \times 1-1/2'' \times 5'$  projecting at least 4' above the ground.

Located, dated and posted on the ground the 17th day of November, 2015.

By: Erik Best, its Operating Officer





# Lode Mining Claim Map of the **GA174** Lode Claim, attached to and made a part of the Location Notice

Map Scale: 1 ''' = 2000'

The Claim is located in: Section(s) 22, T7S, R18E, G&SRM, Pinal County, Arizona.

TIE: The Location Monument of this claim is approximately 14537 feet East and 14393 feet South from the NW corner of Section 8, T7S, R18E, G&SRM, Pinal County, Arizona. The claim is 1500' long x 600' wide.

Monuments are 1-1/2" x 1-1/2" x 5' wood posts projecting at least four feet above the ground. Location monuments are generally set 50' inside the North or South endline along the center of each claim unless otherwise depicted.

J

0 2 5

D

When recorded return to: Kennecott Exploration Company 224 North 2200 West Salt Lake City, UT 84116 Attn: Land Department

### ARIZONA NOTICE OF LOCATION (LODE CLAIM)

NOTICE IS HEREBY GIVEN THAT KENNECOTT EXPLORATION COMPANY, whose mailing address is 224 North 2200 West, Salt Lake City, Utah 84116 by its undersigned officer, makes this location of the <u>GA175 Lode Mining Claim</u>, in Pinal County, Arizona.

The general course of the claim is from the North to South, and said claim is within the:QuarterSectionTownshipRangeSE227S18EG&SRM, Pinal County, Arizona.

This claim is 1500 feet in length and 600 feet in width. This Notice of Location is posted on the centerline of the claim. The claim runs from the location monument on which this notice is posted 50 feet in a northerly direction to the North end line and 1450 feet in a southerly direction to the South end line. The claim boundaries are marked by six monuments, one at each corner and one at the center of each endline. The location monument on which this notice is posted is situated within Section 22, Township 7S, Range 18E, Pinal County, Arizona, G&SRM, and is approximately 15105 feet East and 14393 feet South from the NW corner of Section 8, Township 7S, Range 18E, G&SRM, Pinal County, Arizona.

The undersigned claims the ground as depicted on the map that is attached to a copy of this Notice of Location filed in the office of the County Recorder, Pinal County, Arizona.

The claim has been monumented in accordance with State and Federal law. Corner, end centers and location monuments are posts,  $1-1/2^{"} \times 1-1/2^{"} \times 5'$  projecting at least 4' above the ground.

Located, dated and posted on the ground the 17th day of November, 2015.

By: Erik Best, its Operating Officer

GA120 GA110 G4227 600040		GAA33 - GAA3A				15			GRADO G	GA437 A435	6A 88	GA099	. GA100	GA101 •	1 GA 102	1					5
		GA	123	• G	A124	1	1 .	1		+	GA125	GA126	GA127	GA128	GA129	GA130	GA 131	GA 132	GA133		
21	0 - GA145		3 • GA147	• GA148	• GA149	52 GA150	• GA151	• GA152	• GA153	• GA154	GA134	GA135	GA136	GA137 ••	C GA138	GA139	GA140	GA141 ••	GA142 😁	A GA143	GA144
	GA 150	8 🕶 GA157	GA158	• GA159	• GA160	• GA161	• GA162	GA 163	• GA164	•• GA165	• GA442	• GA443	• GA444	• GA445	GA446 N GA177 G	GA178	• GA179	GA180	GA181	GA182	GA183
	GA 107	GA168	GA169	GA170	GA171	GA172	GA173	GA174	GA175	GA176	GA447	GA448	GA49	GA450	GA451	GA436	GA437	GA438		GA184	GA185
28				1		27		C	GA441		• GA507	• GA508	• GA509	• GA510	94511 S	GA499	GA500	• GA501	GA502	742 GA493	GA494

Lode Mining Claim Map of the **GA175** Lode Claim, attached to and made a part of the Location Notice

Map Scale: 1 ''' = 2000'

The Claim is located in: Section(s) 22, T7S, R18E, G&SRM, Pinal County, Arizona.

TIE: The Location Monument of this claim is approximately 15105 feet East and 14393 feet South from the NW corner of Section 8, T7S, R18E, G&SRM, Pinal County, Arizona. The claim is 1500' long x 600' wide.

Monuments are 1-1/2" x 1-1/2" x 5' wood posts projecting at least four feet above the ground. Location monuments are generally set 50' inside the North or South endline along the center of each claim unless otherwise depicted.

5 P 2:5

#### ARIZONA NOTICE OF LOCATION (LODE CLAIM)

NOTICE IS HEREBY GIVEN THAT KENNECOTT EXPLORATION COMPANY, whose mailing address is 224 North 2200 West, Salt Lake City, Utah 84116 by its undersigned officer, makes this location of the <u>GA176 Lode Mining Claim</u>, in Pinal County, Arizona.

The general course of the claim is from the North to South, and said claim is within the:QuarterSectionTownshipRangeSE227S18EG&SRM, Pinal County, Arizona.

This claim is 1500 feet in length and 600 feet in width. This Notice of Location is posted on the centerline of the claim. The claim runs from the location monument on which this notice is posted 50 feet in a northerly direction to the North end line and 1450 feet in a southerly direction to the South end line. The claim boundaries are marked by six monuments, one at each corner and one at the center of each endline. The location monument on which this notice is posted within Section 22, Township 7S, Range 18E, Pinal County, Arizona, G&SRM, and is approximately 15672 feet East and 14393 feet South from the NW corner of Section 8, Township 7S, Range 18E, G&SRM, Pinal County, Arizona.

The undersigned claims the ground as depicted on the map that is attached to a copy of this Notice of Location filed in the office of the County Recorder, Pinal County, Arizona.

The claim has been monumented in accordance with State and Federal law. Corner, end centers and location monuments are posts,  $1-1/2^{"} \times 1-1/2^{"} \times 5^{'}$  projecting at least 4' above the ground.

Located, dated and posted on the ground the 17th day of November, 2015.

By: Erik Best, its Operating Officer

GA120 GA110 G4227 6UV49 G472 49		GAA33 - AA34				15			GRADO .	GA437 A435	860 860	GA099	. GA100	GA101 •	1-GA102	1	1				13
		GA1	23	• G	A124	1.		1		•	GA125	GA126	GA127	GA128	GA129	GA130	GA 131	GA132	GA 133		
21	- GA145	•	• GA147	• GA148	• GA149	50 GA150	• GA151	• GA152	• GA153	• GA154	GA134 ••	GA135 ••	GA136	GA137 😁	GA138	GA139	GA140	GA141	GA142 •	GA143 •	GA144
	GA 150	GA157	GA158	🕶 GA159	• GA160	GA161	• GA162	• GA163	• GA164	•• GA165	GA442	GA443	GA444	GA445	GA446 N GA177 C	<sup>7</sup> GA178	• GA179	GA180	GA181	GA182	GA183 44
	GAIOT	GA168	GA169	GA170	GA171	GA172	GA173	GA174	GA175	GA176	GA447	G 448	GA49	GA450	GA451	GA436	GA437	GA438		GA184	GA185
28						27		C	GA441		• GA507	• GA508	• GA509	• GA510	84511 C	GA499	GA500	GA501	GA502	750 CA493	GA494

Lode Mining Claim Map of the **GA176** Lode Claim, attached to and made a part of the Location Notice

Map Scale: 1 ''' = 2000'

The Claim is located in: Section(s) 22, T7S, R18E, G&SRM, Pinal County, Arizona.

TIE: The Location Monument of this claim is approximately 15672 feet East and 14393 feet South from the NW corner of Section 8, T7S, R18E, G&SRM, Pinal County, Arizona. The claim is 1500' long x 600' wide.

Monuments are  $1-1/2'' \times 1-1/2'' \times 5'$  wood posts projecting at least four feet above the ground. Location monuments are generally set 50' inside the North or South endline along the center of each claim unless otherwise depicted.

л

U

### ARIZONA NOTICE OF LOCATION (LODE CLAIM)

NOTICE IS HEREBY GIVEN THAT KENNECOTT EXPLORATION COMPANY, whose mailing address is 224 North 2200 West, Salt Lake City, Utah 84116 by its undersigned officer, makes this location of the <u>GA177 Lode Mining Claim</u>, in Pinal County, Arizona.

The general course of the claim is from the North to South, and said claim is within the:QuarterSectionTownshipRangeSE237S18EG&SRM, Pinal County, Arizona.

This claim is 1300 feet in length and 240 feet in width. This Notice of Location is posted on the centerline of the claim. The claim runs from the location monument on which this notice is posted 1250 feet in a northerly direction to the North end line and 50 feet in a southerly direction to the South end line. The claim boundaries are marked by six monuments, one at each corner and one at the center of each endline. The location monument on which this notice is posted within Section 23, Township 75, Range 18E, Pinal County, Arizona, G&SRM, and is approximately 18684 feet East and 14388 feet South from the NW corner of Section 8, Township 7S, Range 18E, G&SRM, Pinal County, Arizona.

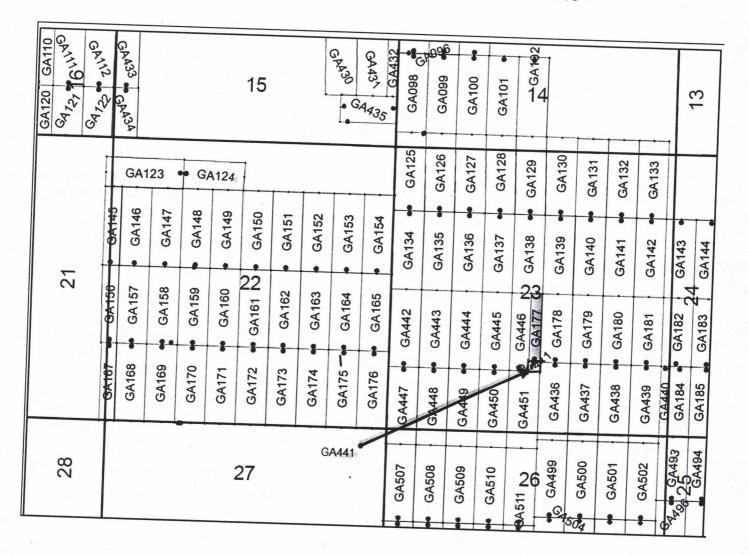
The undersigned claims the ground as depicted on the map that is attached to a copy of this Notice of Location filed in the office of the County Recorder, Pinal County, Arizona.

The claim has been monumented in accordance with State and Federal law. Corner, end centers and location monuments are posts,  $1-1/2'' \times 1-1/2'' \times 5'$  projecting at least 4' above the ground.

Located, dated and posted on the ground the 12th day of November, 2015.

By: Erik Best, its Operating Officer

U



# Lode Mining Claim Map of the **GA177** Lode Claim, attached to and made a part of the Location Notice

Map Scale: 1 ''' = 2000'

The Claim is located in: Section(s) 23, T7S, R18E, G&SRM, Pinal County, Arizona.

TIE: The Location Monument of this claim is approximately 18684 feet East and 14388 feet South from the NW corner of Section 8, T7S, R18E, G&SRM, Pinal County, Arizona. The claim is 1300' long x 240' wide.

Monuments are 1-1/2" x 1-1/2" x 5' wood posts projecting at least four feet above the ground Location monuments are generally set 50' inside the North or South endline along the center of each claim unless otherwise depicted.

5 0

### ARIZONA NOTICE OF LOCATION (LODE CLAIM)

NOTICE IS HEREBY GIVEN THAT KENNECOTT EXPLORATION COMPANY, whose mailing address is 224 North 2200 West, Salt Lake City, Utah 84116 by its undersigned officer, makes this location of the <u>GA178 Lode Mining Claim</u>, in Pinal County, Arizona.

The general course of the claim is from the North to South, and said claim is within the:QuarterSectionTownshipRangeSE237S18EG&SRM, Pinal County, Arizona.

This claim is 1300 feet in length and 600 feet in width. This Notice of Location is posted on the centerline of the claim. The claim runs from the location monument on which this notice is posted 1250 feet in a northerly direction to the North end line and 50 feet in a southerly direction to the South end line. The claim boundaries are marked by six monuments, one at each corner and one at the center of each endline. The location monument on which this notice is posted within Section 23, Township 7S, Range 18E, Pinal County, Arizona, G&SRM, and is approximately 19073 feet East and 14388 feet South from the NW corner of Section 8, Township 7S, Range 18E, G&SRM, Pinal County, Arizona.

The undersigned claims the ground as depicted on the map that is attached to a copy of this Notice of Location filed in the office of the County Recorder, Pinal County, Arizona.

The claim has been monumented in accordance with State and Federal law. Corner, end centers and location monuments are posts,  $1-1/2'' \times 1-1/2'' \times 5'$  projecting at least 4' above the ground.

Located, dated and posted on the ground the 12th day of November, 2015.

KENNECOTT EXPLORATION COMPANY

By: Erik Best, its Operating Officer

64727 641140		GAA33 - DA3A				15				GA431 - 435	860	GA099	GA100	GA101 •	1- 1- 1-	1		+			13
		GA1	23	G/	A124	1	1	+			GA125	GA126	GA127	GA128	GA129	GA130	GA131	GA 132	GA 133		
~	- GA145	• GA146	• GA147	• GA148	• GA149	0 GA150	• GA151	• GA152	• GA153	• GA154	GA134 🔸	GA135 🔸	GA136	GA137 ••	GA138	GA139	GA140 ••	GA141 ••	GA142 ••	GA143 •	GA144
21	- GA 150	GA157	GA158	🔸 GA159	• GA160	• GA161 22	• GA162	• GA163	• GA164	• GA165	GA442	GA443	GA444	GA445	GA446 N	1 all the set	GA179	GA180	GA181	GA182	GA183 44
	GAIOT	GA168	GA169	GA170	GA171	GA172	GA173	GA174	GA175 -	GA176	GA447 ••	G 448	GA49	GA450	GA451	GA436	GA437	GA438 🔸	GA439	GA184	GA185
28						27		G	GA441	-	GA507	GA508	GA509	GA510	94511 C	GA499	A GA500	GA501	GA502	72 CA493	_GA494

### Lode Mining Claim Map of the **GA178** Lode Claim, attached to and made a part of the Location Notice

Map Scale: 1 ''' = 2000'

The Claim is located in: Section(s) 23, T7S, R18E, G&SRM, Pinal County, Arizona.

TIE: The Location Monument of this claim is approximately 19073 feet East and 14388 feet South from the NW corner of Section 8, T7S, R18E, G&SRM, Pinal County, Arizona. The claim is 1300' long x 600' wide.

Monuments are  $1-1/2'' \ge 1-1/2'' \ge 5''$  wood posts projecting at least four feet above the ground. Location monuments are generally set 50' inside the North or South endline along the center of each claim unless otherwise depicted.

15 P 2:52

### ARIZONA NOTICE OF LOCATION (LODE CLAIM)

NOTICE IS HEREBY GIVEN THAT KENNECOTT EXPLORATION COMPANY, whose mailing address is 224 North 2200 West, Salt Lake City, Utah 84116 by its undersigned officer, makes this location of the <u>GA179 Lode Mining Claim</u>, in Pinal County, Arizona.

The general course of the claim is from the North to South, and said claim is within the:QuarterSectionTownshipRangeSE237S18EG&SRM, Pinal County, Arizona.

This claim is 1300 feet in length and 600 feet in width. This Notice of Location is posted on the centerline of the claim. The claim runs from the location monument on which this notice is posted 1250 feet in a northerly direction to the North end line and 50 feet in a southerly direction to the South end line. The claim boundaries are marked by six monuments, one at each corner and one at the center of each endline. The location monument on which this notice is posted is situated within Section 23, Township 7S, Range 18E, Pinal County, Arizona, G&SRM, and is approximately 19640 feet East and 14388 feet South from the NW corner of Section 8, Township 7S, Range 18E, G&SRM, Pinal County, Arizona.

The undersigned claims the ground as depicted on the map that is attached to a copy of this Notice of Location filed in the office of the County Recorder, Pinal County, Arizona.

The claim has been monumented in accordance with State and Federal law. Corner, end centers and location monuments are posts,  $1-1/2^{"} \times 1-1/2^{"} \times 5'$  projecting at least 4' above the ground.

Located, dated and posted on the ground the 12th day of November, 2015.

KENNECOTT EXPLORATION COMPANY

6 65

By: Erik Best, its Operating Officer

N

GA120 GA110 G427 6 UNV49 G4720 1049		GAA33 - AA3A				15			GNA30 G	GA431 - 435	860	GA099	. GA100 .	GA101 •	LGA102	F		1		C *	5
		GA1	23	G	A124	1	1	1	-		GA125	GA126	GA127	GA128	GA129	GA130	GA131	GA132	GA 133		
21	+ GA145	•	• GA147	• GA148	• GA149	6A150	• GA151	• GA152	• GA153	• GA154	GA134 🔸	GA135	GA136	GA137 ••	GA138	GA139	GA140	GA141 ••	GA142 🔸	A GA143	GA144
	GA 150	GA157	GA158	🕶 GA159	🕶 GA160	• GA161	🕶 GA162	• GA163	GA164	• GA165	• GA442	• GA443	• GA444	• GA445	GA446 N	GA178	• GA179	• GA180	• GA181	GA182	GA183
	GA107	GA168	GA169	GA170	GA171	GA172	GA173	GA174	GA175	GA176	GA447	GA448	GA419	GA450	GA451	GA436	GA437	GA438	GA439	GA184	GA185
28						27		C	GA441		• GA507	• GA508	GA509	GA510	94511 C	GA499	A. GA500	• GA501	• GA502	4493 GA493	GA494

### Lode Mining Claim Map of the **GA179** Lode Claim, attached to and made a part of the Location Notice

Map Scale: 1 ''' = 2000'

The Claim is located in: Section(s) 23, T7S, R18E, G&SRM, Pinal County, Arizona.

TIE: The Location Monument of this claim is approximately 19640 feet East and 14388 feet South from the NW corner of Section 8, T7S, R18E, G&SRM, Pinal County, Arizona. The claim is 1300' long x 600' wide.

Monuments are  $1-1/2'' \ge 1-1/2'' \ge 5''$  wood posts projecting at least four feet above the ground. Location monuments are generally set 50' inside the North or South endline along the center of each claim unless otherwise depicted.

D 2:52

#### ARIZONA NOTICE OF LOCATION (LODE CLAIM)

NOTICE IS HEREBY GIVEN THAT KENNECOTT EXPLORATION COMPANY, whose mailing address is 224 North 2200 West, Salt Lake City, Utah 84116 by its undersigned officer, makes this location of the <u>GA180 Lode Mining Claim</u>, in Pinal County, Arizona.

The general course of the claim is from the North to South, and said claim is within the:QuarterSectionTownshipRangeSE237518EG&SRM, Pinal County, Arizona.

This claim is 1300 feet in length and 600 feet in width. This Notice of Location is posted on the centerline of the claim. The claim runs from the location monument on which this notice is posted 1250 feet in a northerly direction to the North end line and 50 feet in a southerly direction to the South end line. The claim boundaries are marked by six monuments, one at each corner and one at the center of each endline. The location monument on which this notice is posted within Section 23, Township 75, Range 18E, Pinal County, Arizona, G&SRM, and is approximately 20208 feet East and 14388 feet South from the NW corner of Section 8, Township 75, Range 18E, G&SRM, Pinal County, Arizona.

The undersigned claims the ground as depicted on the map that is attached to a copy of this Notice of Location filed in the office of the County Recorder, Pinal County, Arizona.

The claim has been monumented in accordance with State and Federal law. Corner, end centers and location monuments are posts,  $1-1/2'' \times 1-1/2'' \times 5'$  projecting at least 4' above the ground.

Located, dated and posted on the ground the 12th day of November, 2015.

**KENNECOTT EXPLORATION COMPANY** 

By: Erik Best, its Operating Officer



D

MCh

w

5

50

GA120 GA110 GA727 6 VV45 GA72 1,145		CAA33 . AA3A				15				GA431 435	860	GA099	. GA100 •	GA101 •	14 14				+ •		5
		GA1	23	G,	A124		ţ•			•	GA125	GA126	GA127	GA128	GA129	GA130	GA131	GA132	GA 133		
21	- GA145	• GA146	• GA147	• GA148	• GA149	54150 54150	• GA151	<ul> <li>GA152</li> </ul>	• GA153	• GA154	GA134 ••	GA135 🔸	GA136	GA137 ••	GA138	GA139	GA140	GA141 ••	GA142 🔸	, GA143 •	4 GA144
	GA 150	- GA157	GA158	• GA159	• GA160	• GA161	• GA162	- GA163	GA164	• GA165	• GA442	• GA443	• GA444	• GA445	GA446 N GA177 C	1	• GA179	GA180	• GA181	GA182	GA183
	GA107	GA168	GA169	GA170	GA171	GA172	GA173	GA174	GA175 -	GA176	GA447	G 448	GA49	GA450	GA451	GA436	GA437	GA438	GA439	GA184	GA185
28						27		(	GA441		GA507	GA508	GA509	GA510	34511 C	GA499	64500	GA501	GA502	740 CA493	GA494

### Lode Mining Claim Map of the **GA180** Lode Claim, attached to and made a part of the Location Notice

Map Scale: 1 ''' = 2000'

The Claim is located in: Section(s) 23, T7S, R18E, G&SRM, Pinal County, Arizona.

TIE: The Location Monument of this claim is approximately 20208 feet East and 14388 feet South from the NW corner of Section 8, T7S, R18E, G&SRM, Pinal County, Arizona. The claim is 1300' long x 600' wide.

Monuments are  $1-1/2'' \times 1-1/2'' \times 5'$  wood posts projecting at least four feet above the ground. Location monuments are generally set 50' inside the North or South endline along the center of each claim unless otherwise depicted.

U U ARIZONA NOTICE OF LOCATION

When recorded return to:

224 North 2200 West Salt Lake City, UT 84116 Attn: Land Department

**Kennecott Exploration Company** 

### (LODE CLAIM)

NOTICE IS HEREBY GIVEN THAT KENNECOTT EXPLORATION COMPANY, whose mailing address is 224 North 2200 West, Salt Lake City, Utah 84116 by its undersigned officer, makes this location of the <u>GA181 Lode Mining Claim</u>, in Pinal County, Arizona.

The general course of the claim is from the North to South, and said claim is within the:QuarterSectionTownshipRangeSE237S18EG&SRM, Pinal County, Arizona.

This claim is 1300 feet in length and 600 feet in width. This Notice of Location is posted on the centerline of the claim. The claim runs from the location monument on which this notice is posted 1250 feet in a northerly direction to the North end line and 50 feet in a southerly direction to the South end line. The claim boundaries are marked by six monuments, one at each corner and one at the center of each endline. The location monument on which this notice is posted within Section 23, Township 7S, Range 18E, Pinal County, Arizona, G&SRM, and is approximately 20775 feet East and 14388 feet South from the NW corner of Section 8, Township 7S, Range 18E, G&SRM, Pinal County, Arizona.

The undersigned claims the ground as depicted on the map that is attached to a copy of this Notice of Location filed in the office of the County Recorder, Pinal County, Arizona.

The claim has been monumented in accordance with State and Federal law. Corner, end centers and location monuments are posts,  $1-1/2^{"} \times 1-1/2^{"} \times 5^{'}$  projecting at least 4' above the ground.

Located, dated and posted on the ground the 12th day of November, 2015.

By: Erik Best, its Operating Officer



		T																			
GA120 GA110 GA727 6 UV40 GA72 40 W40		GRA33 - CRA3A				15			GAAD .	GA437 2435	88 88	GA099		GA101	LGA102	4					13
		GA1	123	• G	A124	].	1		1		GA125	GA126	GA127	GA128	GA129	GA130	GA131	GA132	GA133		
21	0 - GA145	•	3 • GA147	• GA148	• GA149	6A150	• GA151	• GA152	• GA153	• GA154	GA134	GA135	GA136	GA137	GA138	GA139	GA140	GA141	GA142 •	GA143	GA144
	- GA 150	GA157	GA158	• GA159	- GA160	• GA161	• GA162	• GA163		• GA165	GA442	GA443	GA444	GA445	GA446 N	1	• GA179	• GA180	GA181	GA182	GA183
	GA 107	GA168	GA169	GA170	GA171	GA172	GA173	GA174	GA175 -	GA176	GA447	G 448	GA49	GA450	GA451	GA436	GA437	GA438	GA439	GA184	GA185
28						27		(	GA441		• GA507	• GA508	GA509	GA510	94511 <b>5</b>	GA499	GA500	GA501	• GA502	740 GA493	GA494

Lode Mining Claim Map of the **GA181** Lode Claim, attached to and made a part of the Location Notice

Map Scale: 1 ''' = 2000'

The Claim is located in: Section(s) 23, T7S, R18E, G&SRM, Pinal County, Arizona.

TIE: The Location Monument of this claim is approximately 20775 feet East and 14388 feet South from the NW corner of Section 8, T7S, R18E, G&SRM, Pinal County, Arizona. The claim is 1300' long x 600' wide.

Monuments are 1-1/2" x 1-1/2" x 5' wood posts projecting at least four feet above the ground. Location monuments are generally set 50' inside the North or South endline along the center of each claim unless otherwise depicted.

5 P 2:52

#### ARIZONA NOTICE OF LOCATION (LODE CLAIM)

NOTICE IS HEREBY GIVEN THAT KENNECOTT EXPLORATION COMPANY, whose mailing address is 224 North 2200 West, Salt Lake City, Utah 84116 by its undersigned officer, makes this location of the <u>GA182 Lode Mining Claim</u>, in Pinal County, Arizona.

The general course of the claim is from the North to South, and said claim is within the:

Quarter	Section	Township	Range	
SE	23	75	18E	
SW	24	75	18E	
G&SRM, Pir	al County, Arizo	ona.		

This claim is 1300 feet in length and 600 feet in width. This Notice of Location is posted on the centerline of the claim. The claim runs from the location monument on which this notice is posted 1250 feet in a northerly direction to the North end line and 50 feet in a southerly direction to the South end line. The claim boundaries are marked by six monuments, one at each corner and one at the center of each endline. The location monument on which this notice is posted is situated within Section 24, Township 75, Range 18E, Pinal County, Arizona, G&SRM, and is approximately 21343 feet East and 14391 feet South from the NW corner of Section 8, Township 7S, Range 18E, G&SRM, Pinal County, Arizona.

The undersigned claims the ground as depicted on the map that is attached to a copy of this Notice of Location filed in the office of the County Recorder, Pinal County, Arizona.

The claim has been monumented in accordance with State and Federal law. Corner, end centers and location monuments are posts,  $1-1/2'' \times 1-1/2'' \times 5'$  projecting at least 4' above the ground.

Located, dated and posted on the ground the 12th day of November, 2015.

**KENNECOTT EXPLORATION COMPANY** 

By: Erik Best, its Operating Officer

ECX, ARF

U

GA120 GA110 Ga227 600000 Ga220 5000000		CAA33 - AA3A				15				GA431 - 435	GA098	GA099	GA100	GA101 •	14 14			1	1	10	0
		GA1	23	G,	A124	1	1	•	+		GA125	GA126	GA127	GA128	GA129	GA130	GA131	GA132	GA133		
_	• GA145	• GA146	• GA147	• GA148	• GA149	• GA150	• GA151	• GA152	• GA153	• GA154	GA134	GA135 ••	GA136	GA137 ••	GA138	GA139 ••	GA140 -	GA141 ••	GA142 🔸	GA143 •	GA144
21	GA 150	- GA157	🐈 GA158	🕶 GA159	• GA160	• GA161 22	GA162	GA163	GA164	• GA165	GA442	GA443	GA444	GA445	GA446 N GA177 C	1	GA179	GA180	GA181	GA182	
	GA 107	GA168	GA169	GA170	GA171	GA172	GA173	GA174	GA175 -	GA176	GA447 😁	G <b>a</b> 448	GA49 -	GA450	GA451	GA436	GA437 🔸	GA438	GA439	GA184	GA185
28						27		C	GA441 `		• GA507	• GA508	• GA509	GA510	94511 C	• GA499	A GA500	• GA501	• GA502	72. GA493	GA494

### Lode Mining Claim Map of the **GA182** Lode Claim, attached to and made a part of the Location Notice

Map Scale: 1 ''' = 2000'

The Claim is located in: Section(s) 23, 24, T7S, R18E, G&SRM, Pinal County, Arizona.

TIE: The Location Monument of this claim is approximately 21343 feet East and 14391 feet South from the NW corner of Section 8, T7S, R18E, G&SRM, Pinal County, Arizona. The claim is 1300' long x 600' wide.

Monuments are 1-1/2" x 1-1/2" x 5' wood posts projecting at least four feet above the ground. Location monuments are generally set 50' inside the North or South endline along the center of each claim unless otherwise depicted.

J

D 2:52

### ARIZONA NOTICE OF LOCATION (LODE CLAIM)

NOTICE IS HEREBY GIVEN THAT KENNECOTT EXPLORATION COMPANY, whose mailing address is 224 North 2200 West, Salt Lake City, Utah 84116 by its undersigned officer, makes this location of the <u>GA183 Lode Mining Claim</u>, in Pinal County, Arizona.

The general course of the claim is from the North to South, and said claim is within the:QuarterSectionTownshipRangeSW247S18EG&SRM, Pinal County, Arizona.

This claim is 1300 feet in length and 600 feet in width. This Notice of Location is posted on the centerline of the claim. The claim runs from the location monument on which this notice is posted 1250 feet in a northerly direction to the North end line and 50 feet in a southerly direction to the South end line. The claim boundaries are marked by six monuments, one at each corner and one at the center of each endline. The location monument on which this notice is posted within Section 24, Township 75, Range 18E, Pinal County, Arizona, G&SRM, and is approximately 21910 feet East and 14393 feet South from the NW corner of Section 8, Township 7S, Range 18E, G&SRM, Pinal County, Arizona.

The undersigned claims the ground as depicted on the map that is attached to a copy of this Notice of Location filed in the office of the County Recorder, Pinal County, Arizona.

The claim has been monumented in accordance with State and Federal law. Corner, end centers and location monuments are posts,  $1-1/2'' \times 1-1/2'' \times 5'$  projecting at least 4' above the ground.

Located, dated and posted on the ground the 12th day of November, 2015.

KENNECOTT EXPLORATION COMPANY

EB

By: Erik Best, its Operating Officer

DIN AZ STATE OFFICE

5			17		GA176	ZZ GA165
		• GA245		GA507	GA447	GA442
		• GA246		GA508	GA448	GA443
		• GA247		GA509	GA449	GA444
		• GA248		GA510	GA450	GA445
35	GA264	• GA249		GA511	GA451	60 GA46
	GA265	GA250		GA499	GA436	GA178
	GA266	GA251		GA500	GA437	• GA179
	GA267	GA252		GA501	GA438	• GA180
	GA268	GA253		GA502	GA439	• GA181
1	GA269	GA254	0	<ul> <li>GA493</li> </ul>	GA440 GA184	• GA182
	GA270	GA255	GA497	GA49A •	GA185	GA183
	GA271	GA256	GA498 GA197	GA495	GA166	
	GA272	• GA257	GA198	GA190	GA155	
3	GA273	• GA258	64199	GA191		1 2
6	GA274	• GA259	GA200	GA192	1	24
	GA275	• GA260	GA201	GA193		
	GA276	• GA261	GA202	GA194	•	
	GA277	• GA262	GA203	GA195	1	
•	GA278	GA263	GA204	GA196		
GA290		. GA528	GA486	GA186		
31	S	- GA529	30 GA487	GA187		19
GA292		• GA530	GA488	GA188		

### Lode Mining Claim Map of the **GA183** Lode Claim, attached to and made a part of the Location Notice

Map Scale: 1 ''' = 2000'

The Claim is located in: Section(s) 24, T7S, R18E, G&SRM, Pinal County, Arizona.

TIE: The Location Monument of this claim is approximately 21910 feet East and 14393 feet South from the NW corner of Section 8, T7S, R18E, G&SRM, Pinal County, Arizona. The claim is 1300' long x 600' wide.

Monuments are  $1-1/2'' \ge 1-1/2'' \ge 50'$  wood posts projecting at least four feet above the ground. Location monuments are generally set 50' inside the North or South endline along the center of each claim unless otherwise depicted.

TETIX, ARTE

D 2:

When recorded return to: Kennecott Exploration Company 224 North 2200 West Salt Lake City, UT 84116 Attn: Land Department

#### ARIZONA NOTICE OF LOCATION (LODE CLAIM)

NOTICE IS HEREBY GIVEN THAT KENNECOTT EXPLORATION COMPANY, whose mailing address is 224 North 2200 West, Salt Lake City, Utah 84116 by its undersigned officer, makes this location of the <u>GA184 Lode Mining Claim</u>, in Pinal County, Arizona.

The general course of the claim is from the North to South, and said claim is within the:QuarterSectionTownshipRangeSW247518EG&SRM, Pinal County, Arizona.

This claim is 1320 feet in length and 420 feet in width. This Notice of Location is posted on the centerline of the claim. The claim runs from the location monument on which this notice is posted 50 feet in a northerly direction to the North end line and 1270 feet in a southerly direction to the South end line. The claim boundaries are marked by six monuments, one at each corner and one at the center of each endline. The location monument on which this notice is posted is situated within Section 24, Township 7S, Range 18E, Pinal County, Arizona, G&SRM, and is approximately 21420 feet East and 14495 feet South from the NW corner of Section 8, Township 7S, Range 18E, G&SRM, Pinal County, Arizona.

The undersigned claims the ground as depicted on the map that is attached to a copy of this Notice of Location filed in the office of the County Recorder, Pinal County, Arizona.

The claim has been monumented in accordance with State and Federal law. Corner, end centers and location monuments are posts,  $1-1/2^{"} \times 1-1/2^{"} \times 5^{'}$  projecting at least 4' above the ground.

Located, dated and posted on the ground the 12th day of November, 2015.

E les

By: Erik Best, its Operating Officer

64120 GA110 6427 600040 647		CAA33 - AA3A				15			GNA30 G	GA437 A435	860 860	GA099	GA100	GA101 •	1 1 1 2 0 4	1				C *	5
		GA1	23	• G,	A124	1.		+			GA125	GA126	GA127	GA128	GA129	GA130	GA131	GA132	GA 133		
21	- GA145	• GA146	• GA147	• GA148	• GA149	50 GA150	• GA151	• GA152	• GA153	• GA154	GA134 ••	GA135	GA136	GA137	GA138	GA139	GA140	GA141 ••	GA142 •	A GA143	GA144
	- CA 150	🕶 GA157	GA158	🔸 GA159	• GA160	• GA161	• GA162	GA 163	• GA164	GA165	GA442	GA443	GA444	GA445	GA446 N GA177 C		GA179	GA180	GA181	GA182	GA183
	GA 107	GA168	GA169	GA170	GA171	GA172	GA173	GA174	GA175	GA176	GA447	G <b>a</b> 448	GA49 -	GA450	GA451	GA436	GA437	GA438	GA439 😁	GA184 -	GA185
28						27		(	GA441		• GA507	• GA508	• GA509	GA510	94511 C	• GA499	A. GA500	• GA501	• GA502	9499 GA493	GA494

Lode Mining Claim Map of the **GA184** Lode Claim, attached to and made a part of the Location Notice

Map Scale: 1 ''' = 2000'

The Claim is located in: Section(s) 24, T7S, R18E, G&SRM, Pinal County, Arizona.

TIE: The Location Monument of this claim is approximately 21420 feet East and 14495 feet South from the NW corner of Section 8, T7S, R18E, G&SRM, Pinal County, Arizona. The claim is 1320' long x 420' wide.

Monuments are 1-1/2" x 1-1/2" x 5' wood posts projecting at least four feet above the ground. Location monuments are generally set 50' inside the North or South endline along the center of each claim unless otherwise depicted.

#### ARIZONA NOTICE OF LOCATION (LODE CLAIM)

NOTICE IS HEREBY GIVEN THAT KENNECOTT EXPLORATION COMPANY, whose mailing address is 224 North 2200 West, Salt Lake City, Utah 84116 by its undersigned officer, makes this location of the <u>GA185 Lode Mining Claim</u>, in Pinal County, Arizona.

The general course of the claim is from the North to South, and said claim is within the:QuarterSectionTownshipRangeSW247S18EG&SRM, Pinal County, Arizona.

This claim is 1320 feet in length and 600 feet in width. This Notice of Location is posted on the centerline of the claim. The claim runs from the location monument on which this notice is posted 50 feet in a northerly direction to the North end line and 1270 feet in a southerly direction to the South end line. The claim boundaries are marked by six monuments, one at each corner and one at the center of each endline. The location monument on which this notice is posted is situated within Section 24, Township 75, Range 18E, Pinal County, Arizona, G&SRM, and is approximately 21913 feet East and 14498 feet South from the NW corner of Section 8, Township 7S, Range 18E, G&SRM, Pinal County, Arizona.

The undersigned claims the ground as depicted on the map that is attached to a copy of this Notice of Location filed in the office of the County Recorder, Pinal County, Arizona.

The claim has been monumented in accordance with State and Federal law. Corner, end centers and location monuments are posts,  $1-1/2" \times 1-1/2" \times 5'$  projecting at least 4' above the ground.

Located, dated and posted on the ground the 5th day of November, 2015.

**KENNECOTT EXPLORATION COMPANY** 

By: Erik Best, its Operating Officer

S D N S

GA176 27 GA165	1 (1)	GA448 •• GA443	GA449 • GA444	GA450 •• GA445	GA451 SN GA46	GA436 GA178	GA437 • GA179	GA438 •• GA180	GA439 •• GA181	GA440 . GA187					24						19	
	GA507	GA508	GA509	GA510	GA511	GA499	GA500	GA501	GA502	GA493	GA494 •	GA495	GA189	GA191	GA192	GA193	GA194	GA195	GA196	GA186	• GA187	GA188 GA476
27						GA503	GA50A	- GA505		10	GA497	GA498	GA198		GA200	GA201	GA202	GA203	GA204 +	GA486	30 GA487	GA488
	• GA245	• GA246	• GA247	• GA248	• GA249	GA250	GA251	GA252	GA253	GA254	GA255	GA256	GA257	GA258	GA259	GA260	GA261	GA262	GA263	GA528	GA529	GA530
					GA264	GA265	GA266	GA267	GA268	GA269	GA270 😁	GA271 -	GA272	GA273	GA274 😁	GA275	GA276 -	GA277			Gr. gcc40	11
5					35		•					2		3	6			•	-	<ul> <li>GA290</li> </ul>	31	<ul> <li>GA292</li> </ul>

# Lode Mining Claim Map of the **GA185** Lode Claim, attached to and made a part of the Location Notice

Map Scale: 1 ''' = 2000'

The Claim is located in: Section(s) 24, T7S, R18E, G&SRM, Pinal County, Arizona.

TIE: The Location Monument of this claim is approximately 21913 feet East and 14498 feet South from the NW corner of Section 8, T7S, R18E, G&SRM, Pinal County, Arizona. The claim is 1320' long x 600' wide.

Monuments are  $1-1/2'' \times 1-1/2'' \times 5'$  wood posts projecting at least four feet above the ground. Location monuments are generally set 50' inside the North or South endline along the center of each claim unless otherwise depicted.

AMC436

50

#### ARIZONA NOTICE OF LOCATION (LODE CLAIM)

NOTICE IS HEREBY GIVEN THAT KENNECOTT EXPLORATION COMPANY, whose mailing address is 224 North 2200 West, Salt Lake City, Utah 84116 by its undersigned officer, makes this location of the <u>GA186 Lode Mining Claim</u>, in Graham County, Arizona.

The general course of the claim is from the North to South, and said claim is within the:QuarterSectionTownshipRangeNW307S19EG&SRM, Graham County, Arizona.

This claim is 1500 feet in length and 600 feet in width. This Notice of Location is posted on the centerline of the claim. The claim runs from the location monument on which this notice is posted 1450 feet in a northerly direction to the North end line and 50 feet in a southerly direction to the South end line. The claim boundaries are marked by six monuments, one at each corner and one at the center of each endline. The location monument on which this notice is posted within Section 30, Township 7S, Range 19E, Graham County, Arizona, G&SRM, and is approximately 26817 feet East and 16695 feet South from the NW corner of Section 8, Township 7S, Range 18E, G&SRM, Pinal County, Arizona.

The undersigned claims the ground as depicted on the map that is attached to a copy of this Notice of Location filed in the office of the County Recorder, Graham County, Arizona.

The claim has been monumented in accordance with State and Federal law. Corner, end centers and location monuments are posts,  $1-1/2^{"} \times 1-1/2^{"} \times 5'$  projecting at least 4' above the ground.

Located, dated and posted on the ground the 5th day of November, 2015.

KENNECOTT EXPLORATION COMPANY

By: Erik Best, its Operating Officer

50

U U S

w

GA176 22 GA165	0	GA448 🔸 GA443	GA449 •• GA444	GA450 •• GA445	GA451 20 GA446	GA436 GA178	GA437 - GA179	GA438 •• GA180	GA439 •• GA181	GA440 • GA182	GA185 • GA183	GA166	GA155	2	24						19	1.1.
	GA507	GA508	GA509	GA510	GA511 + (	GA499	GA500	GA501	GA502	• GA493	GA49A •	GA495	GA190	• GA191	• GA192	• GA193	GA194	• GA195	GA196	GA186	17 GA187	GA188
27	-GASA2	GAS13	-GAS1A	GA515	GA516 26	- GA503	GASOA .	- GA505	- GA506	GA496	GA497	GA498	GA198	C GA199	GA200	GA201	GA202	GA203	GA204	GA486	30 GA487	GA488
	• GA245	• GA246	• GA247	• GA248	• GA249	GA250	GA251	GA252	GA253	GA254	GA255	GA256	GA257	GA258	GA259	GA260	GA261	GA262	GA263	• GA528	• GA529	• GA530
					GA264	GA265	GA266	GA267	GA268	GA269	GA270	GA271 -	GA272 😁	GA273	GA274 😁	GA275 -	GA276 -	GA277 -	GA278 😁	64530	Gy. gesub	GA537 3
5					35		- 1							3	6		. 1		-	• GA290	31	<ul> <li>GA292</li> </ul>

# Lode Mining Claim Map of the **GA186** Lode Claim, attached to and made a part of the Location Notice

Map Scale: 1 ''' = 2000'

The Claim is located in: Section(s) 30, T7S, R19E, G&SRM, Graham County, Arizona.

TIE: The Location Monument of this claim is approximately 26817 feet East and 16695 feet South from the NW corner of Section 8, T7S, R18E, G&SRM, Pinal County, Arizona. The claim is 1500' long x 600' wide.

Monuments are  $1-1/2'' \times 1-1/2'' \times 5'$  wood posts projecting at least four feet above the ground. Location monuments are generally set 50' inside the North or South endline along the center of each claim unless otherwise depicted.

w

D

MC4361

S

When recorded return to: Kennecott Exploration Company 224 North 2200 West Salt Lake City, UT 84116 Attn: Land Department

### ARIZONA NOTICE OF LOCATION (LODE CLAIM)

NOTICE IS HEREBY GIVEN THAT KENNECOTT EXPLORATION COMPANY, whose mailing address is 224 North 2200 West, Salt Lake City, Utah 84116 by its undersigned officer, makes this location of the <u>GA187 Lode Mining Claim</u>, in Graham County, Arizona.

The general course of the claim is from the North to South, and said claim is within the:QuarterSectionTownshipRangeNW307519EG&SRM, Graham County, Arizona.

This claim is 1500 feet in length and 600 feet in width. This Notice of Location is posted on the centerline of the claim. The claim runs from the location monument on which this notice is posted 1450 feet in a northerly direction to the North end line and 50 feet in a southerly direction to the South end line. The claim boundaries are marked by six monuments, one at each corner and one at the center of each endline. The location monument on which this notice is posted within Section 30, Township 7S, Range 19E, Graham County, Arizona, G&SRM, and is approximately 27384 feet East and 16695 feet South from the NW corner of Section 8, Township 7S, Range 18E, G&SRM, Pinal County, Arizona.

The undersigned claims the ground as depicted on the map that is attached to a copy of this Notice of Location filed in the office of the County Recorder, Graham County, Arizona.

The claim has been monumented in accordance with State and Federal law. Corner, end centers and location monuments are posts,  $1-1/2'' \times 1-1/2'' \times 5'$  projecting at least 4' above the ground.

Located, dated and posted on the ground the 5th day of November, 2015.

EB

By: Erik Best, its Operating Officer

	L	1		1	1																	
GA176 22 GA165	GA447 •• GA442	GA448 🔸 GA443	GA449 •• GA444	GA450 •• GA445	GA451 SN GA446	GA436 GA178	GA437 - GA179	GA438 🕶 GA180	GA439 •• GA181	GA440 • GA182 •	GA185 🍝 GA183	GA166	GA155	2	24						19	
		1.											10				•	1	-	- 0	2	0 00
	GA507	GA508	GA509	GA510	GA511	GA499	GA500	GA501	GA502	• GA493	GA494 ••	GA495	GA190	GA191	GA192	GA193	GA194	• GA195	• GA196	GA186		• GA188 • GA476
		:	:	:		:	1	-	8	9	2	8	80	0	0	-	N		-	86	GA487	88
27	GASN2	GA513	GRSNA	GA515	GP516 26	GA503	GA504	GA505	GA506	. GA496	GA497	GA498 GA197	GA198	C GA199	GA200	GA201	GA202	GA203	GA204	GA486	30 G	GA488
	• GA245	• GA246	• GA247	• GA248	GA249	GA250	GA251	GA252	GA253	GA254	GA255	GA256	GA257	GA258	GA259	GA260	GA261	GA262	GA263	GA528	GA529	GA530
						-	-8-	-	-	8			-	-	-		-	-		:		:
і 					GA264	GA265	GA266	GA267	GA268	GA269	GA270	GA271	GA272	GA273	GA274	GA275	GA276	GA277	GA278	GASS.	GY. 95549	GA537
						0	0	0	U	σ	G	U	U	Q	ũ	Ū	ð	ΰ	g	90		82
34					35				•					3(	6				-	GA290	31	GA292

Lode Mining Claim Map of the **GA187** Lode Claim, attached to and made a part of the Location Notice

Map Scale: 1 ''' = 2000'

The Claim is located in: Section(s) 30, T7S, R19E, G&SRM, Graham County, Arizona.

TIE: The Location Monument of this claim is approximately 27384 feet East and 16695 feet South from the NW corner of Section 8, T7S, R18E, G&SRM, Pinal County, Arizona. The claim is 1500' long x 600' wide.

Monuments are  $1-1/2'' \times 1-1/2'' \times 5'$  wood posts projecting at least four feet above the ground. Locationmonuments are generally set 50' inside the North or South endline along the center of each claim unless otherwise depicted.

	0	1.1.1
	La primerate	
	- 1 / 1 ALM	
1		
	4.	
	in comme	
	1 57	
-		1.0
- C		
2	111111000	
	1 1	
1	5. 7	
1	140	
	1. )	
2		1
		1
		1.0
	1.1	
	" and the	
		• •

PROTEX, ARIZO

D 2:54

When recorded return to: Kennecott Exploration Company 224 North 2200 West Salt Lake City, UT 84116 Attn: Land Department

#### ARIZONA NOTICE OF LOCATION (LODE CLAIM)

NOTICE IS HEREBY GIVEN THAT KENNECOTT EXPLORATION COMPANY, whose mailing address is 224 North 2200 West, Salt Lake City, Utah 84116 by its undersigned officer, makes this location of the <u>GA188 Lode Mining Claim</u>, in Graham County, Arizona.

The general course of the claim is from the North to South, and said claim is within the:QuarterSectionTownshipRangeNW307S19EG&SRM, Graham County, Arizona.

This claim is 1500 feet in length and 220 feet in width. This Notice of Location is posted on the centerline of the claim. The claim runs from the location monument on which this notice is posted 1450 feet in a northerly direction to the North end line and 50 feet in a southerly direction to the South end line. The claim boundaries are marked by six monuments, one at each corner and one at the center of each endline. The location monument on which this notice is posted within Section 30, Township 7S, Range 19E, Graham County, Arizona, G&SRM, and is approximately 27773 feet East and 16696 feet South from the NW corner of Section 8, Township 7S, Range 18E, G&SRM, Pinal County, Arizona.

The undersigned claims the ground as depicted on the map that is attached to a copy of this Notice of Location filed in the office of the County Recorder, Graham County, Arizona.

The claim has been monumented in accordance with State and Federal law. Corner, end centers and location monuments are posts,  $1-1/2^{"} \times 1-1/2^{"} \times 5^{'}$  projecting at least 4' above the ground.

Located, dated and posted on the ground the 5th day of November, 2015.

Elser

By: Erik Best, its Operating Officer

GA176 22 GA165	GA447 •• GA442	GA448 •• GA443	GA449 •• GA444	GA450 •• GA445	GA451 20 GA446	GA436 GA178	GA437 😁 GA179	GA438 🔸 GA180	GA439 •• GA181	GA440 • GA182	GA185 🕶 GA183	GA166	GA155	2	24						19	
-	G	0	Ö	S	GA	0	0	0	0					+	1	1	•		1	9	2	0 00
	GA507	GA508	GA509	GA510	GA511	GA499	GA500	GA501	GA502	GA493	GA494	GA495	GA190	GA191	GA192	GA193	GA194	GA195	GA196	GA186	• GA187	GA188 GA476
	G	0 •	C.							8		8 8			1	•		8		36	GA487	œ
27	GASN2	GA513	GRSNA	GAS15	GP516 26	GA503	GA50A	GA505	GA506	GA496	GA497	GA498 GA197	GA198	C GA199	GA200	GA201	GA202	GA203	GA204	GA486	30 G	GA488
2	• GA245	• GA246	• GA247	• GA248	• GA249 N	GA250	GA251	GA252	GA253	GA254	GA255	GA256	GA257	GA258	GA259	GA260	GA261	GA262	GA263	GA528	GA529	GA530
					GA264	GA265	GA266	GA267	GA268	GA269 -	GA270 😁	GA271	GA272 😁	GA273 -	GA274 🔸	GA275	GA276 -	GA277	GA278 🔸	64535	GN536 -45	GA537
						Ů	Ū	ð	ð	Ö	G/	0 D	GA	GA	GA	GA	GA	GA	g	GA290		GA292
34					35								••••••	3	6		•	•••••	-	GA	31	GA
																			1	•		•

### Lode Mining Claim Map of the **GA188** Lode Claim, attached to and made a part of the Location Notice

Map Scale: 1 ''' = 2000'

The Claim is located in: Section(s) 30, T7S, R19E, G&SRM, Graham County, Arizona.

TIE: The Location Monument of this claim is approximately 27773 feet East and 16696 feet South from the NW corner of Section 8, T7S, R18E, G&SRM, Pinal County, Arizona. The claim is 1500' long x 220' wide.

Monuments are 1-1/2" x 1-1/2" x 5' wood posts projecting at least four feet above the ground. Location commonuments are generally set 50' inside the North or South endline along the center of each claim unless otherwise depicted.

MC43615 0

ភា

0 12 D

#### ARIZONA NOTICE OF LOCATION (LODE CLAIM)

NOTICE IS HEREBY GIVEN THAT KENNECOTT EXPLORATION COMPANY, whose mailing address is 224 North 2200 West, Salt Lake City, Utah 84116 by its undersigned officer, makes this location of the <u>GA189 Lode Mining Claim</u>, in Pinal County, Arizona.

The general course of the claim is from the North to South, and said claim is within the:QuarterSectionTownshipRangeNW257518EG&SRM, Pinal County, Arizona.

This claim is 1220 feet in length and 240 feet in width. This Notice of Location is posted on the centerline of the claim. The claim runs from the location monument on which this notice is posted 1170 feet in a northerly direction to the North end line and 50 feet in a southerly direction to the South end line. The claim boundaries are marked by six monuments, one at each corner and one at the center of each endline. The location monument on which this notice is posted within Section 25, Township 7S, Range 18E, Pinal County, Arizona, G&SRM, and is approximately 22659 feet East and 16908 feet South from the NW corner of Section 8, Township 7S, Range 18E, G&SRM, Pinal County, Arizona.

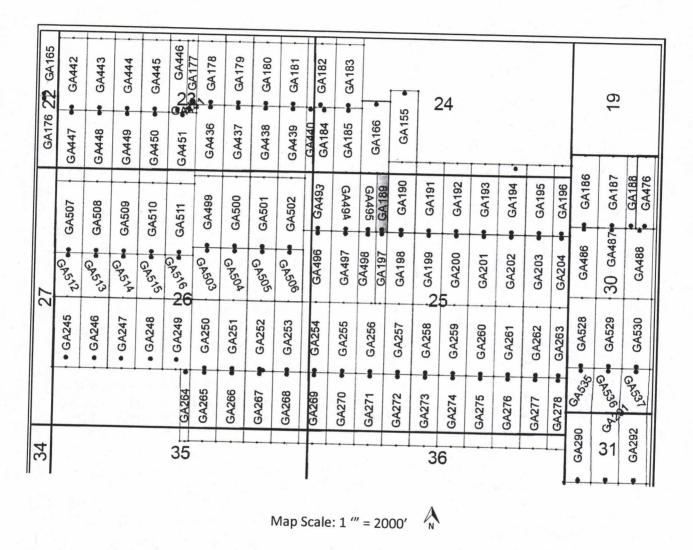
The undersigned claims the ground as depicted on the map that is attached to a copy of this Notice of Location filed in the office of the County Recorder, Pinal County, Arizona.

The claim has been monumented in accordance with State and Federal law. Corner, end centers and location monuments are posts,  $1-1/2'' \times 1-1/2'' \times 5'$  projecting at least 4' above the ground.

Located, dated and posted on the ground the 5th day of November, 2015.

By: Erik Best, its Operating Officer





Lode Mining Claim Map of the **GA189** Lode Claim, attached to and made a part of the Location Notice

The Claim is located in: Section(s) 25, T7S, R18E, G&SRM, Pinal County, Arizona.

TIE: The Location Monument of this claim is approximately 22659 feet East and 16908 feet South from the NW corner of Section 8, T7S, R18E, G&SRM, Pinal County, Arizona. The claim is 1220' long x 240' wide.

Monuments are  $1-1/2'' \times 1-1/2'' \times 5'$  wood posts projecting at least four feet above the ground. Location monuments are generally set 50' inside the North or South endline along the center of each claim unless  $\bigcirc$  otherwise depicted.

5 D 2: 5日

### ARIZONA NOTICE OF LOCATION (LODE CLAIM)

NOTICE IS HEREBY GIVEN THAT KENNECOTT EXPLORATION COMPANY, whose mailing address is 224 North 2200 West, Salt Lake City, Utah 84116 by its undersigned officer, makes this location of the <u>GA190 Lode Mining Claim</u>, in Pinal County, Arizona.

The general course of the claim is from the North to South, and said claim is within the:QuarterSectionTownshipRangeSW247S18ENW257S18EG&SRM, Pinal County, Arizona.18E

This claim is 1500 feet in length and 600 feet in width. This Notice of Location is posted on the centerline of the claim. The claim runs from the location monument on which this notice is posted 1450 feet in a northerly direction to the North end line and 50 feet in a southerly direction to the South end line. The claim boundaries are marked by six monuments, one at each corner and one at the center of each endline. The location monument on which this notice is posted within Section 25, Township 7S, Range 18E, Pinal County, Arizona, G&SRM, and is approximately 23054 feet East and 16912 feet South from the NW corner of Section 8, Township 7S, Range 18E, G&SRM, Pinal County, Arizona.

The undersigned claims the ground as depicted on the map that is attached to a copy of this Notice of Location filed in the office of the County Recorder, Pinal County, Arizona.

The claim has been monumented in accordance with State and Federal law. Corner, end centers and location monuments are posts,  $1-1/2" \times 1-1/2" \times 5'$  projecting at least 4' above the ground.

Located, dated and posted on the ground the 5th day of November, 2015.

KENNECOTT EXPLORATION COMPANY

ETS

By: Erik Best, its Operating Officer

5 0 2

GA176 22 GA165	0	GA448 •• GA443	GA449 •• GA444	GA450 •• GA445	GA451 20 GA446	GA436 - GA178	GA437 •• GA179	GA438 •• GA180	GA439 • GA181	GA440 • GA182 •	GA185 • GA183	GA166 •	GA155		24						19	
	GA507	GA508	GA509	GA510	GA511 - 0	GA499	GA500	GA501	GA502	• GA493	GA49A •	GA495	GA190	• GA191	• GA192	GA193	GA194	GA195	GA196	GA186	• GA187	GA188 GA476
27						- GA503	- GASOA	- GA505	- GA506	0	GA497	GA498 GA197	GA198	6 GA199	00 GA200	GA201	GA202	GA203	GA204	GA486	30 GA487	GA488
	• GA245	• GA246	• GA247	• GA248	• GA249	• GA250	GA251	GA252	GA253	GA254	GA255	GA256	GA257	GA258	GA259	GA260	GA261	GA262	GA263	• GA528	• GA529	• GA530
					GA264	GA265	GA266	GA267	GA268	GA269	GA270	GA271 -	GA272 🔸	GA273 -	GA274 🔸	GA275	GA276	GA277 -	GA278 🔸		GN536 -49	1
3					35		•		_					3	6					• GA290	31	<ul> <li>GA292</li> </ul>

# Lode Mining Claim Map of the **GA190** Lode Claim, attached to and made a part of the Location Notice

Map Scale: 1 ''' = 2000'

The Claim is located in: Section(s) 24, 25, T7S, R18E, G&SRM, Pinal County, Arizona.

TIE: The Location Monument of this claim is approximately 23054 feet East and 16912 feet South from the NW corner of Section 8, T7S, R18E, G&SRM, Pinal County, Arizona. The claim is 1500' long x 600' wide.

Monuments are  $1-1/2" \times 1-1/2" \times 5'$  wood posts projecting at least four feet above the ground. Location monuments are generally set 50' inside the North or South endline along the center of each claim unless otherwise depicted.

2015

<del>U</del>1

U

5: EU

D

0 0

#### ARIZONA NOTICE OF LOCATION (LODE CLAIM)

NOTICE IS HEREBY GIVEN THAT KENNECOTT EXPLORATION COMPANY, whose mailing address is 224 North 2200 West, Salt Lake City, Utah 84116 by its undersigned officer, makes this location of the <u>GA191 Lode Mining Claim</u>, in Pinal County, Arizona.

The general course of the claim is from the North to South, and said claim is within the:

Quarter	Section	Township	Range
SE	24	75	18E
SW	24	75	18E
NE	25	<b>7S</b>	18E
NW	25	<b>7</b> S	18E
G&SRM, Pin	al County, Arizo	ona.	

This claim is 1500 feet in length and 600 feet in width. This Notice of Location is posted on the centerline of the claim. The claim runs from the location monument on which this notice is posted 1450 feet in a northerly direction to the North end line and 50 feet in a southerly direction to the South end line. The claim boundaries are marked by six monuments, one at each corner and one at the center of each endline. The location monument on which this notice is posted within Section 25, Township 7S, Range 18E, Pinal County, Arizona, G&SRM, and is approximately 23622 feet East and 16912 feet South from the NW corner of Section 8, Township 7S, Range 18E, G&SRM, Pinal County, Arizona.

The undersigned claims the ground as depicted on the map that is attached to a copy of this Notice of Location filed in the office of the County Recorder, Pinal County, Arizona.

The claim has been monumented in accordance with State and Federal law. Corner, end centers and location monuments are posts,  $1-1/2'' \times 1-1/2'' \times 5'$  projecting at least 4' above the ground.

Located, dated and posted on the ground the 5th day of November, 2015.

E Bun

By: Erik Best, its Operating Officer

GA176 22 GA165	1 (7)	GA448 🔸 GA443	GA449 •• GA444	GA450 •• GA445	GA451 20 GA446	GA436 GA178	GA437 • GA179	GA438 🏎 GA180	GA439 🏎 GA181	GA440 • GA182	GA185 • GA183	GA166	GA155	2	24						19	
	GA507 G	GA508 G	GA509 G	GA510 G	GA511 G	GA499	GA500 - (	GA501 (	GA502 (	<ul> <li>GA493</li> </ul>	GA49A •	GA495	GA190	GA191	GA192	GA193	• GA194	• GA195	• GA196	GA186	7. GA187	• GA188 • GA476
27	-GASN2	- GA513	GASNA.	GA515		- GA503	- GASOA	- GA505	- GA506	GA496	GA497	GA498 GA197	GA198	C GA199	GA200	GA201	GA202	GA203	GA204	GA486	30 GA487	GA488
	• GA245	• GA246	• GA247	• GA248	• GA249	GA250	GA251	GA252	GA253	GA254	GA255	GA256	GA257	GA258	GA259	GA260	GA261	GA262	GA263	• GA528	GA529	GA530
					GA264	GA265	GA266	GA267	GA268	GA269	GA270 🐽	GA271 😁	GA272 🔸	GA273	GA274 -	GA275	GA276	GA277	GA278 🔸		GN536 45	
34					35						. 1		. 1	3						• GA290	31	<ul> <li>GA292</li> </ul>

# Lode Mining Claim Map of the **GA191** Lode Claim, attached to and made a part of the Location Notice

Map Scale: 1 ''' = 2000'

The Claim is located in: Section(s) 24, 25, T7S, R18E, G&SRM, Pinal County, Arizona.

TIE: The Location Monument of this claim is approximately 23622 feet East and 16912 feet South from the NW corner of Section 8, T7S, R18E, G&SRM, Pinal County, Arizona. The claim is 1500' long x 600' wide.

Monuments are  $1-1/2'' \times 1-1/2'' \times 5'$  wood posts projecting at least four feet above the ground. Location monuments are generally set 50' inside the North or South endline along the center of each claim unless otherwise depicted.



AMC43616

N

 $\mathcal{S}$ 

When recorded return to: Kennecott Exploration Company 224 North 2200 West Salt Lake City, UT 84116 Attn: Land Department

### ARIZONA NOTICE OF LOCATION (LODE CLAIM)

NOTICE IS HEREBY GIVEN THAT KENNECOTT EXPLORATION COMPANY, whose mailing address is 224 North 2200 West, Salt Lake City, Utah 84116 by its undersigned officer, makes this location of the <u>GA192 Lode Mining Claim</u>, in Pinal County, Arizona.

The general course of the claim is from the North to South, and said claim is within the:

quarter	Section	Township	Kange
SE	24	<b>7</b> S	18E
NE	25	<b>7S</b>	18E
G&SRM, Pir	al County, Arizo	ona.	

This claim is 1500 feet in length and 600 feet in width. This Notice of Location is posted on the centerline of the claim. The claim runs from the location monument on which this notice is posted 1450 feet in a northerly direction to the North end line and 50 feet in a southerly direction to the South end line. The claim boundaries are marked by six monuments, one at each corner and one at the center of each endline. The location monument on which this notice is posted within Section 25, Township 7S, Range 18E, Pinal County, Arizona, G&SRM, and is approximately 24190 feet East and 16912 feet South from the NW corner of Section 8, Township 7S, Range 18E, G&SRM, Pinal County, Arizona.

The undersigned claims the ground as depicted on the map that is attached to a copy of this Notice of Location filed in the office of the County Recorder, Pinal County, Arizona.

The claim has been monumented in accordance with State and Federal law. Corner, end centers and location monuments are posts,  $1-1/2" \times 1-1/2" \times 5'$  projecting at least 4' above the ground.

Located, dated and posted on the ground the 5th day of November, 2015.

E1S.

By: Erik Best, its Operating Officer

		- C A 7 4F	L		041/0	ZZ GA165
		• GA245		GA507	GA447	• GA442
		• GA246		GA508	GA448	• GA443
		• GA247		GA509	GA449	• GA444
		• GA248		GA510	GA450	• GA445
0	GA264	• GA249		GA511	GA451	50 GA446
U	GA265	• GA250	- GA503	GA499	GA436	GA178
0	GA266	• GA251	GA50A	GA500	GA437	• GA179
U	GA267	• GA252	- GA505	GA501	GA438	• GA180
G	GA268	GA253		GA502	GA439	• GA181
U	GA269	GA254	0	• GA493	GA440 GA184	GA182
Q	GA270	GA255	GA497	GA49A •	GA185	GA 183
Ö	GA271	GA256	GA498 GA197	GA495	GA166	
O	GA272 🔸	GA257	GA198	• GA190	GA155	-
0	GA273	GA258	6A199	• GA191		
Ö	GA274 😁	GA259	GA200	• GA182		24
3	GA275 -	GA260	GA201	• GA193	1	
0	GA276 -	GA261	GA202	GA194		
G	GA277	GA262	GA203	GA195	1 -	
8	GA278 😁	GA263	GA204	GA196	+•	
GA290	CASSS.	GA528	GA486	- GA186		
3	GA536	• GA529	·30 GA487	• GA187	T **	19
GA292	GA53T	• GA530	GA488	GA188		

Lode Mining Claim Map of the **GA192** Lode Claim, attached to and made a part of the Location Notice

Map Scale: 1 ''' = 2000'

The Claim is located in: Section(s) 24, 25, T7S, R18E, G&SRM, Pinal County, Arizona.

TIE: The Location Monument of this claim is approximately 24190 feet East and 16912 feet South from the NW corner of Section 8, T7S, R18E, G&SRM, Pinal County, Arizona. The claim is 1500' long x 600' wide.

Monuments are  $1-1/2'' \times 1-1/2'' \times 5'$  wood posts projecting at least four feet above the ground. Location monuments are generally set 50' inside the North or South endline along the center of each claim unless otherwise depicted.



D

Kennecott Exploration Company 224 North 2200 West Salt Lake City, UT 84116 Attn: Land Department

When recorded return to:

### ARIZONA NOTICE OF LOCATION (LODE CLAIM)

NOTICE IS HEREBY GIVEN THAT KENNECOTT EXPLORATION COMPANY, whose mailing address is 224 North 2200 West, Salt Lake City, Utah 84116 by its undersigned officer, makes this location of the <u>GA193 Lode Mining Claim</u>, in Pinal County, Arizona.

The general course of the claim is from the North to South, and said claim is within the:

Quarter	Section	Township	Range
SE	24	75	18E
NE	25	<b>7</b> S	18E
G&SRM, Pin	al County, Arizo	ona.	

This claim is 1500 feet in length and 600 feet in width. This Notice of Location is posted on the centerline of the claim. The claim runs from the location monument on which this notice is posted 1450 feet in a northerly direction to the North end line and 50 feet in a southerly direction to the South end line. The claim boundaries are marked by six monuments, one at each corner and one at the center of each endline. The location monument on which this notice is posted within Section 25, Township 7S, Range 18E, Pinal County, Arizona, G&SRM, and is approximately 24757 feet East and 16912 feet South from the NW corner of Section 8, Township 7S, Range 18E, G&SRM, Pinal County, Arizona.

The undersigned claims the ground as depicted on the map that is attached to a copy of this Notice of Location filed in the office of the County Recorder, Pinal County, Arizona.

The claim has been monumented in accordance with State and Federal law. Corner, end centers and location monuments are posts,  $1-1/2'' \times 1-1/2'' \times 5'$  projecting at least 4' above the ground.

Located, dated and posted on the ground the 5th day of November, 2015.

EB.

By: Erik Best, its Operating Officer

		1	1	1	1	1																
GA176 22 GA165	GA447 - GA442	GA448 🔸 GA443	GA449 •• GA444	GA450 🔸 GA445	GA451 SN GA446	GA436 GA178	GA437 - GA179	GA438 •• GA180	GA439 •• GA181	GA440 GA182 GA182	GA185 •• GA183	GA166	GA155	2	24	4					19	
	GA507	GA508	GA509	GA510	GA511 . (	GA499	GA500	GA501	GA502	• GA493	GA494	GA495	GA190	GA191	GA192	GA193	GA194	GA195	GA196	GA186	GA187	GA188 GA476
2		•								0	GA497 😁	GA498		GA199	GA200	GA201 🔸	GA202	GA203 •	GA204 -	GA486	30 GA487	GA488
27	• GA245	• GA246	• GA247	• GA248	• GA249 N	GA250	GA251	GA252	GA253	GA254	GA255	GA256	GA257	GA258 N	GA259	GA260	GA261	GA262	GA263	GA528	GA529	GA530
	•				GA264	GA265	GA266	GA267	GA268	GA269	GA270 🔸	GA271 😁	GA272 🔸	GA273	GA274 😁	GA275 -	GA276	GA277 -	GA278 🔸	GAS35	GN-36 -49	GA537
34					35		_							3						<ul> <li>GA290</li> </ul>	31	• GA292

# Lode Mining Claim Map of the **GA193** Lode Claim, attached to and made a part of the Location Notice

Map Scale: 1 ''' = 2000'

The Claim is located in: Section(s) 24, 25, T7S, R18E, G&SRM, Pinal County, Arizona.

TIE: The Location Monument of this claim is approximately 24757 feet East and 16912 feet South from the NW corner of Section 8, T7S, R18E, G&SRM, Pinal County, Arizona. The claim is 1500' long x 600' wide.

Monuments are  $1-1/2'' \times 1-1/2'' \times 5'$  wood posts projecting at least four feet above the ground. Location monuments are generally set 50' inside the North or South endline along the center of each claim unless otherwise depicted.

2016 JAN 15 P 2:55

#### ARIZONA NOTICE OF LOCATION (LODE CLAIM)

NOTICE IS HEREBY GIVEN THAT KENNECOTT EXPLORATION COMPANY, whose mailing address is 224 North 2200 West, Salt Lake City, Utah 84116 by its undersigned officer, makes this location of the <u>GA194 Lode Mining Claim</u>, in Pinal County, Arizona.

The general course of the claim is from the North to South, and said claim is within the: Quarter Section Townshin Bange

		. ourisinp	Nange
SE	24	7S	18E
NE	25	<b>7</b> S	18E
G&SRM, Pin	al County, Arizo	ona.	-96

This claim is 1500 feet in length and 600 feet in width. This Notice of Location is posted on the centerline of the claim. The claim runs from the location monument on which this notice is posted 1450 feet in a northerly direction to the North end line and 50 feet in a southerly direction to the South end line. The claim boundaries are marked by six monuments, one at each corner and one at the center of each endline. The location monument on which this notice is posted is situated within Section 25, Township 7S, Range 18E, Pinal County, Arizona, G&SRM, and is approximately 25325 feet East and 16912 feet South from the NW corner of Section 8, Township 7S, Range 18E, G&SRM, Pinal County, Arizona. The Witness Post for the N Endline is 100' SE.

The undersigned claims the ground as depicted on the map that is attached to a copy of this Notice of Location filed in the office of the County Recorder, Pinal County, Arizona.

The claim has been monumented in accordance with State and Federal law. Corner, end centers and location monuments are posts,  $1-1/2" \times 1-1/2" \times 5'$  projecting at least 4' above the ground.

Located, dated and posted on the ground the 5th day of November, 2015.

**KENNECOTT EXPLORATION COMPANY** 

E Bes

By: Erik Best, its Operating Officer

S

22

GA176 22 GA165	0	48 🕶 GA443	49 <b>••</b> GA444	50 🏎 GA445	51 50 GA446	GA436 • GA178	GA437 🕶 GA179 -	GA438 🕶 GA180	-39 🍝 GA181	GA440 • GA182 •	GA185 •• GA183	GA166	GA155	2	24						19	
	07 GA447	08 · GA448	09 · GA449	10 GA450	11 · GA451	GA499 GA	GA500 · GA	GA501 GA	GA502 GA439	GA493 GA	VD GA494	/9 GA495		GA191	GA192	GA193	GA194	GA195	GA196	GA186	GA187	GA188 GA476
2	10240 - GA507	<sub>с</sub> усч <sup>о</sup> . GA508	41640 GA509	540 GA510	N 9/549 GA511					8		GA498 56 GA197 5 5		GA199	GA200	GA201 • G	GA202 - G	GA203 • G	GA204 • G	GA486	30 GA487**	GA488
27	• GA245	• GA246	• GA247	• GA248	• GA249 N	GA250	GA251	GA252	GA253	GA254	GA255	GA256	GA257	GA258	GA259	GA260	GA261	GA262	GA263	• GA528	GA529	GA530
			2		GA264	GA265	GA266	GA267	GA268	GA269	GA270	GA271 •	GA272 -	GA273	GA274 😁	GA275	GA276 -	GA277	GA278 🔸	Gasse	GN 36 49	GA537 2
34					35			_	•			_	- 1	36	5					• GA290	31	• GA292

# Lode Mining Claim Map of the **GA194** Lode Claim, attached to and made a part of the Location Notice

Map Scale: 1 ''' = 2000'

The Claim is located in: Section(s) 24, 25, T7S, R18E, G&SRM, Pinal County, Arizona.

TIE: The Location Monument of this claim is approximately 25325 feet East and 16912 feet South from the NW corner of Section 8, T7S, R18E, G&SRM, Pinal County, Arizona. The Witness Post for the N Endline is 100' SE. The claim is 1500' long x 600' wide.

Monuments are  $1-1/2" \times 1-1/2" \times 5'$  wood posts projecting at least four feet above the ground. Location monuments are generally set 50' inside the North or South endline along the center of each claim unless otherwise depicted.



D

#### ARIZONA NOTICE OF LOCATION (LODE CLAIM)

NOTICE IS HEREBY GIVEN THAT KENNECOTT EXPLORATION COMPANY, whose mailing address is 224 North 2200 West, Salt Lake City, Utah 84116 by its undersigned officer, makes this location of the <u>GA195 Lode Mining Claim</u>, in Pinal County, Arizona.

The general course of the claim is from the North to South, and said claim is within the:

Quarter	Section	Township	Range	
SE	24	75	18E	
NE	25	<b>7S</b>	18E	
G&SRM, Pina	l County, Arizo	ona.		

This claim is 1500 feet in length and 600 feet in width. This Notice of Location is posted on the centerline of the claim. The claim runs from the location monument on which this notice is posted 1450 feet in a northerly direction to the North end line and 50 feet in a southerly direction to the South end line. The claim boundaries are marked by six monuments, one at each corner and one at the center of each endline. The location monument on which this notice is posted within Section 25, Township 7S, Range 18E, Pinal County, Arizona, G&SRM, and is approximately 25892 feet East and 16912 feet South from the NW corner of Section 8, Township 7S, Range 18E, G&SRM, Pinal County, Arizona.

The undersigned claims the ground as depicted on the map that is attached to a copy of this Notice of Location filed in the office of the County Recorder, Pinal County, Arizona.

The claim has been monumented in accordance with State and Federal law. Corner, end centers and location monuments are posts,  $1-1/2'' \times 1-1/2'' \times 5'$  projecting at least 4' above the ground.

Located, dated and posted on the ground the 5th day of November, 2015.

E ISm

By: Erik Best, its Operating Officer

S IJ 2 СП (Л

3			27		GA176 22 GA165
		• GA245		GA507	1 (5
		• GA246		GA508	GA448 •• GA443
		• GA247		GA509	GA449 🔸 GA444
		• GA248		GA510	GA450 •• GA445
35	GA264	• GA249		GA511	GA451 SN GA446
	GA265	GA250	GA503	GA499	GA436 GA178
•	GA266	GA251	GA50A	GA500	GA437 - GA179
	GA267	GA252	- GA505	GA501	GA438 - GA180
	GA268	GA253	- GA506	GA502	GA439 •• GA181
	GA269	GA254	0	<ul> <li>GA493</li> </ul>	GA440 • GA182 GA184 • GA182
	GA270	GA255	GA497	GA494 •	GA185 •• GA183
	GA271	GA256	GA498 GA197	GA495	•
	GA272	GA257	GA198	GA190	GA155
3	GA273	• GA258	6A199	• GA191	
6	GA274	• GA259	GA200	• GA192	24
	GA275	• GA260	GA201	• GA193	
. ]	GA276	GA261	GA202	• GA194	
	GA277	GA262	GA203	GA195	1
-	GA278	GA263	GA204	GA196	
GA290	0 SASS	• GA528	GA486	- GA186	
31	GY. 9554D	• GA529	30 GA487	GA187	19
GA292	GA537 2	- GA530	GA488	GA188	TT

Lode Mining Claim Map of the **GA195** Lode Claim, attached to and made a part of the Location Notice

Map Scale: 1 ''' = 2000'

The Claim is located in: Section(s) 24, 25, T7S, R18E, G&SRM, Pinal County, Arizona.

TIE: The Location Monument of this claim is approximately 25892 feet East and 16912 feet South from the NW corner of Section 8, T7S, R18E, G&SRM, Pinal County, Arizona. The claim is 1500' long x 600' wide.

Monuments are  $1-1/2'' \times 1-1/2'' \times 5'$  wood posts projecting at least four feet above the ground. Location monuments are generally set 50' inside the North or South endline along the center of each claim unless otherwise depicted.



D

D

C 4 3

5

5

5

When recorded return to: Kennecott Exploration Company 224 North 2200 West Salt Lake City, UT 84116 Attn: Land Department

### ARIZONA NOTICE OF LOCATION (LODE CLAIM)

NOTICE IS HEREBY GIVEN THAT KENNECOTT EXPLORATION COMPANY, whose mailing address is 224 North 2200 West, Salt Lake City, Utah 84116 by its undersigned officer, makes this location of the <u>GA196 Lode Mining Claim</u>, in Pinal County, Arizona.

The general course of the claim is from the North to South, and said claim is within the:

Quarter	Section	Township	Range	
SE	24	75	18E	
NE	25	<b>7S</b>	18E	
G&SRM, Pin	al County, Arizo	ona.		

This claim is 1500 feet in length and 360 feet in width. This Notice of Location is posted on the centerline of the claim. The claim runs from the location monument on which this notice is posted 1450 feet in a northerly direction to the North end line and 50 feet in a southerly direction to the South end line. The claim boundaries are marked by six monuments, one at each corner and one at the center of each endline. The location monument on which this notice is posted within Section 25, Township 7S, Range 18E, Pinal County, Arizona, G&SRM, and is approximately 26356 feet East and 16912 feet South from the NW corner of Section 8, Township 7S, Range 18E, G&SRM, Pinal County, Arizona.

The undersigned claims the ground as depicted on the map that is attached to a copy of this Notice of Location filed in the office of the County Recorder, Pinal County, Arizona.

The claim has been monumented in accordance with State and Federal law. Corner, end centers and location monuments are posts,  $1-1/2'' \times 1-1/2'' \times 5'$  projecting at least 4' above the ground.

Located, dated and posted on the ground the 5th day of November, 2015.

By: Erik Best, its Operating Officer



GA176 22 GA165	GA447 •• GA442	GA448 •• GA443	GA449 •• GA444	GA450 •• GA445	GA451 20 GA446	GA436 GA178	GA437 • GA179	GA438 •• GA180	GA439 •• GA181	GA440 GA182	GA185 - GA183	GA166	GA155	2	24						19	
	GA507 G	GA508 · G	GA509 G	GA510 G	GA511 G	GA499	GA500 · (	GA501 - 0	GA502 · G	• GA493	GA494	GA495	GA190	GA191	GA192	GA193	GA194 .	GA195	GA196	GA186	GA187	GA188
27	:									6	GA497 •	GA498	8	6A199	GA200	GA201 -	GA202	GA203	GA204 -	GA486	30 GA487	GA488
~	• GA245	• GA246	• GA247	• GA248	• GA249 N	GA250	GA251	GA252	GA253	GA254	GA255	GA256	GA257	GA258	GA259	GA260	GA261	GA262	GA263	GA528	GA529	GA530
Ī					GA264	GA265	GA266	GA267	GA268	GA269 😁	GA270 😁	GA271 -	GA272 🔸	GA273 -	GA274 😁	GA275 🔸	GA276 😁	GA277 -	GA278 😁	GA535	Gr 9654D	GA53
45					35	-	-	-						3					0	GA290	31	GA292

# Lode Mining Claim Map of the **GA196** Lode Claim, attached to and made a part of the Location Notice

Map Scale: 1 ''' = 2000'

The Claim is located in: Section(s) 24, 25, T7S, R18E, G&SRM, Pinal County, Arizona.

TIE: The Location Monument of this claim is approximately 26356 feet East and 16912 feet South from the NW corner of Section 8, T7S, R18E, G&SRM, Pinal County, Arizona. The claim is 1500' long x 360' wide.

Monuments are 1-1/2" x 1-1/2" x 5' wood posts projecting at least four feet above the ground. Location monuments are generally set 50' inside the North or South endline along the center of each claim unless otherwise depicted.

0 S U 2 сл 01

0-

J

When recorded return to: Kennecott Exploration Company 224 North 2200 West Salt Lake City, UT 84116 Attn: Land Department

### ARIZONA NOTICE OF LOCATION (LODE CLAIM)

NOTICE IS HEREBY GIVEN THAT KENNECOTT EXPLORATION COMPANY, whose mailing address is 224 North 2200 West, Salt Lake City, Utah 84116 by its undersigned officer, makes this location of the <u>GA197 Lode Mining Claim</u>, in Pinal County, Arizona.

The general course of the claim is from the North to South, and said claim is within the:

Quarter	Section	<u>Township</u>	Range	
SW	25	75	18E	
NW	25	<b>7S</b>	18E	
G&SRM, Pir	al County, Arizo	ona.		

This claim is 1500 feet in length and 240 feet in width. This Notice of Location is posted on the centerline of the claim. The claim runs from the location monument on which this notice is posted 50 feet in a northerly direction to the North end line and 1450 feet in a southerly direction to the South end line. The claim boundaries are marked by six monuments, one at each corner and one at the center of each endline. The location monument on which this notice is posted is situated within Section 25, Township 7S, Range 18E, Pinal County, Arizona, G&SRM, and is approximately 22664 feet East and 16998 feet South from the NW corner of Section 8, Township 7S, Range 18E, G&SRM, Pinal County, Arizona.

The undersigned claims the ground as depicted on the map that is attached to a copy of this Notice of Location filed in the office of the County Recorder, Pinal County, Arizona.

The claim has been monumented in accordance with State and Federal law. Corner, end centers and location monuments are posts,  $1-1/2'' \times 1-1/2'' \times 5'$  projecting at least 4' above the ground.

Located, dated and posted on the ground the 5th day of November, 2015.

EDR

By: Erik Best, its Operating Officer

54	t			21		GA176	6 22 GA165
			• GA245		GA507	GA447	• GA442
			• GA246		GA508	GA448	•• GA443
		2	• GA247		GA509	GA449	• GA444
			• GA248		GA510	GA450	• GA445
	35	GA264	• GA249		GA511	GA451	50 GA446
		GA265	GA250		GA499	GA436	GA178
	- 1	GA266	GA251		GA500	GA437	GA179
		GA267	GA252		GA501	GA438	• GA180
	.	GA268	GA253		GA502	GA439	• GA181
	-	GA269	• GA254	GA496	GA493	GA440 GA184	• GA182
		GA270	• GA255	GA497	GA49A	GA185	- 8
		GA271	• GA256	GA197	GA495	GA166	•
		GA272	• GA257	GA198	GA190	GA155	55
5	3	GA273	• GA258	C GA199	GA191		2
0		GA274	• GA259	GA200	GA192	1	24
		GA275	• GA260	GA201	GA193	1	
		GA276	GA261	GA202	GA194		
		GA277	GA262	. GA203	GA195	1	
	-	GA278	GA263	GA204	GA196		
	GA290	G4535	•• GA528	GA486	GA186	-	
	31	GN536 45	• GA529	30 GA487	• GA187		19
-	GA292	GN531	• GA530	GA488	• GA188	TT	

# Lode Mining Claim Map of the **GA197** Lode Claim, attached to and made a part of the Location Notice

Map Scale: 1 ''' = 2000'

The Claim is located in: Section(s) 25, T7S, R18E, G&SRM, Pinal County, Arizona.

TIE: The Location Monument of this claim is approximately 22664 feet East and 16998 feet South from the NW corner of Section 8, T7S, R18E, G&SRM, Pinal County, Arizona. The claim is 1500' long x 240' wide.

Monuments are  $1-1/2'' \times 1-1/2'' \times 5'$  wood posts projecting at least four feet above the ground. Exaction monuments are generally set 50' inside the North or South endline along the center of each claim unless otherwise depicted.

### ARIZONA NOTICE OF LOCATION (LODE CLAIM)

NOTICE IS HEREBY GIVEN THAT KENNECOTT EXPLORATION COMPANY, whose mailing address is 224 North 2200 West, Salt Lake City, Utah 84116 by its undersigned officer, makes this location of the <u>GA198 Lode Mining Claim</u>, in Pinal County, Arizona.

The general course of the claim is from the North to South, and said claim is within the:QuarterSectionTownshipRangeSW257S18ENW257S18EG&SPMBinal CountyArigue

G&SRM, Pinal County, Arizona.

This claim is 1500 feet in length and 600 feet in width. This Notice of Location is posted on the centerline of the claim. The claim runs from the location monument on which this notice is posted 50 feet in a northerly direction to the North end line and 1450 feet in a southerly direction to the South end line. The claim boundaries are marked by six monuments, one at each corner and one at the center of each endline. The location monument on which this notice is posted is situated within Section 25, Township 7S, Range 18E, Pinal County, Arizona, G&SRM, and is approximately 23057 feet East and 17005 feet South from the NW corner of Section 8, Township 7S, Range 18E, G&SRM, Pinal County, Arizona.

The undersigned claims the ground as depicted on the map that is attached to a copy of this Notice of Location filed in the office of the County Recorder, Pinal County, Arizona.

The claim has been monumented in accordance with State and Federal law. Corner, end centers and location monuments are posts,  $1-1/2" \times 1-1/2" \times 5'$  projecting at least 4' above the ground.

Located, dated and posted on the ground the 5th day of November, 2015.

ED

By: Erik Best, its Operating Officer

• •	GA245 GA246	Gh512	GA507 - GA508 - GA508 -	GA176 GA47 GA48 GA48	6 ZZ GA165 GA442 GA443
• •	GA247 GA248		GA509 - GA510 -	GA449 GA450	• GA444
•	GA249		GA511	GA451	50 GA446
-	GA250	- GA503	GA499	GA436	GA178
	GA251	- GA50A	GA500	GA437	- GA179
	GA252	- GA505	GA501	GA438	• GA180
	GA253	- GA506	GA502	GA439	• GA181
0	GA254	GA496	• GA493	GA440 GA184	• GA182
Ċ.	GA255	GA497	GA49A •	GA185	• GA183
Ö	GA256	GA498 GA197	GA495	GA166	•
G/	GA257	GA198		GA155	55
GA	GA258	6A199	GA191		2
G/	GA259	GA200	• GA192	1	24
G G	GA260	GA201	• GA193	1	
G	GA261	GA202	• GA194		
G	GA262	GA203	• GA195		
	GA263	GA204	• GA196		
	GA528	GA486	- GA186		
	GA529	30 GA487	7** GA187		19
	GA530	GA488	GA188	T	

# Lode Mining Claim Map of the **GA198** Lode Claim, attached to and made a part of the Location Notice

Map Scale: 1 ''' = 2000'

The Claim is located in: Section(s) 25, T7S, R18E, G&SRM, Pinal County, Arizona.

TIE: The Location Monument of this claim is approximately 23057 feet East and 17005 feet South from the NW corner of Section 8, T7S, R18E, G&SRM, Pinal County, Arizona. The claim is 1500' long x 600' wide.

Monuments are  $1-1/2'' \ge 1-1/2'' \ge 5''$  wood posts projecting at least four feet above the ground. Location monuments are generally set 50' inside the North or South endline along the center of each claim unless otherwise depicted.

S 0 CIT

D

MC43616

0

S

3

When recorded return to: Kennecott Exploration Company 224 North 2200 West Salt Lake City, UT 84116 Attn: Land Department

### ARIZONA NOTICE OF LOCATION (LODE CLAIM)

NOTICE IS HEREBY GIVEN THAT KENNECOTT EXPLORATION COMPANY, whose mailing address is 224 North 2200 West, Salt Lake City, Utah 84116 by its undersigned officer, makes this location of the <u>GA199 Lode Mining Claim</u>, in Pinal County, Arizona.

The general course of the claim is from the North to South, and said claim is within the:

Quarter	Section	Township	Range
NE	25	75	18E
SE	25	75	18E
SW	.25	<b>7</b> S	18E
NW	25	75	18E
G&SRM, Pin	al County Arizo	202	

G&SRM, Pinal County, Arizona.

This claim is 1500 feet in length and 600 feet in width. This Notice of Location is posted on the centerline of the claim. The claim runs from the location monument on which this notice is posted 50 feet in a northerly direction to the North end line and 1450 feet in a southerly direction to the South end line. The claim boundaries are marked by six monuments, one at each corner and one at the center of each endline. The location monument on which this notice is posted is situated within Section 25, Township 7S, Range 18E, Pinal County, Arizona, G&SRM, and is approximately 23624 feet East and 17005 feet South from the NW corner of Section 8, Township 7S, Range 18E, G&SRM, Pinal County, Arizona.

The undersigned claims the ground as depicted on the map that is attached to a copy of this Notice of Location filed in the office of the County Recorder, Pinal County, Arizona.

The claim has been monumented in accordance with State and Federal law. Corner, end centers and location monuments are posts,  $1-1/2^{"} \times 1-1/2^{"} \times 5^{'}$  projecting at least 4' above the ground.

Located, dated and posted on the ground the 5th day of November, 2015.

EB-

By: Erik Best, its Operating Officer

			1	1	T	1	1	-														
GA176 27 GA165	GA447 - GA442	GA448 🔸 GA443	GA449 •• GA444	GA450 •• GA445	GA451 20 GA446	GA436 GA178	GA437 🐜 GA179	GA438 •• GA180	GA439 •• GA181	GA40 • GA182 · GA182 ·	-8-	GA166	GA155	2	24						19	
							-	+	•	m	1		0	-	N	0	4	10	-	86	87	88 76
	10	80	60	0	=	199	000	101	02	GA493	GA494	GA495	GA190	GA191	GA192	GA193	GA194	GA195	GA196	GA186	GA187	GA188 GA476
	GA507	GA508	GA509	GA510	GA511	GA499	GA500	GA501	GA502	0	A	50				•	0	0	0			
						:	-	-	1	9	2	8	- 60	6	•	-	N	-	-	86	GA487	88
	GA512	GA513	GASIA	GA515	GASI	GA503	GA504	GA505	GA506	GA496	GA497	GA498	GA198	GA199	GA200	GA201	GA202	GA203	GA204	GA486	30 G	GA488
27	2	<del>ن</del> _	1	15	GR516 26	<del>ن</del>	Ā	5	6	Ĭ.	Ľ.			2		0	G	G	0		ñ	
	45	46	47				51	52	53	4	22	90	1	80	6	0	-	N		28	29	30
	GA245	GA246	GA247	GA248	GA249	GA250	GA251	GA252	GA253	GA254	GA255	GA256	GA257	GA258	GA259	GA260	GA261	GA262	GA263	GA528	GA529	GA530
	•	•	•	•	•	-												•		-		
					64	65	99	67	88	60	2	E	2	3	4	5	9	-	ŝ	GA535	3453	GASST
					GA264	GA265	GA266	GA267	GA268	GA269	GA270	GA271	GA272	GA273	GA274	GA275	GA276	GA277	GA278		GY236 49	
4							. 1			-										GA290	31	GA292
34					35									3	6					G	51	Ö
										1									1			

# Lode Mining Claim Map of the **GA199** Lode Claim, attached to and made a part of the Location Notice

Map Scale: 1 ''' = 2000'

The Claim is located in: Section(s) 25, T7S, R18E, G&SRM, Pinal County, Arizona.

TIE: The Location Monument of this claim is approximately 23624 feet East and 17005 feet South from the NW corner of Section 8, T7S, R18E, G&SRM, Pinal County, Arizona. The claim is 1500' long x 600' wide.

Monuments are  $1-1/2'' \times 1-1/2'' \times 5'$  wood posts projecting at least four feet above the ground. Location monuments are generally set 50' inside the North or South endline along the center of each claim unless otherwise depicted.

บา

D 22

#### ARIZONA NOTICE OF LOCATION (LODE CLAIM)

NOTICE IS HEREBY GIVEN THAT KENNECOTT EXPLORATION COMPANY, whose mailing address is 224 North 2200 West, Salt Lake City, Utah 84116 by its undersigned officer, makes this location of the <u>GA200 Lode Mining Claim</u>, in Pinal County, Arizona.

The general course of the claim is from the North to South, and said claim is within the:

Quarter	Section	Township	Range	
NE	25	7S	18E	
SE	25	<b>7</b> S	18E	
G&SRM, Pin	al County, Arizo	ona.		

This claim is 1500 feet in length and 600 feet in width. This Notice of Location is posted on the centerline of the claim. The claim runs from the location monument on which this notice is posted 50 feet in a northerly direction to the North end line and 1450 feet in a southerly direction to the South end line. The claim boundaries are marked by six monuments, one at each corner and one at the center of each endline. The location monument on which this notice is posted within Section 25, Township 7S, Range 18E, Pinal County, Arizona, G&SRM, and is approximately 24192 feet East and 17005 feet South from the NW corner of Section 8, Township 7S, Range 18E, G&SRM, Pinal County, Arizona.

The undersigned claims the ground as depicted on the map that is attached to a copy of this Notice of Location filed in the office of the County Recorder, Pinal County, Arizona.

The claim has been monumented in accordance with State and Federal law. Corner, end centers and location monuments are posts,  $1-1/2^{"} \times 1-1/2^{"} \times 5^{'}$  projecting at least 4' above the ground.

Located, dated and posted on the ground the 5th day of November, 2015.

E Ber

By: Erik Best, its Operating Officer

T N

2			-	+	0		-	+		+	-	-							-	T		
2 GA165	GA442	GA443	GA444	GA445	GA446	GA178	GA 179	GA 180	GA181	GA182	GA 183			-1								
GA176 22	GA447	GA448 •	GA449 😁	GA450	GA451	GA436	GA437	GA438	GA439	GA440 • GA184 •	GA185 😁	GA166	GA155		24						19	
					+	······											•			9	~	80
	GA507	GA508	GA509	GA510	GA511	GA499	GA500	GA501	GA502	GA493	GA494	GA495	GA190	GA191	GA192	GA193	GA194	GA195	GA196	GA186	GA187	GA188
	Q	Ö	G	9	GA	0	0	0	Ū	8	-	8 8	8		-	1	-				87	
27	GAS12	GA513	GASIA	GA515	GA516 26	GA503	GA50A	GA505	GA506	GA496	GA497	GA498 GA197	GA198	6A199	GA200	GA201	GA202	GA203	GA204	GA486	30 GA487	GAARR
	• GA245	• GA246	• GA247	• GA248	• GA249	GA250	GA251	GA252	GA253	GA254	GA255	GA256	GA257	GA258	GA259	GA260	GA261	GA262	GA263	GA528	GA529	GA530
Î		•		•••••	•	-	-8		-	8	-	8	-	-	-		-			3	Ģ	G
					GA264	GA265	GA266	GA267	GA268	GA269	GA270	GA271	GA272	GA273	GA274	GA275	GA276	GA277	GA278	CA530	GA536	GASS
T				5		_				Ĕ	0	U	0	0	Ø	U	G	Q	Q	590	Si	292
5					35							• •	•	3	6				-	GA290	31	GA292
1										1									1	•		

# Lode Mining Claim Map of the **GA200** Lode Claim, attached to and made a part of the Location Notice

Map Scale: 1 ''' = 2000'

The Claim is located in: Section(s) 25, T7S, R18E, G&SRM, Pinal County, Arizona.

TIE: The Location Monument of this claim is approximately 24192 feet East and 17005 feet South from the NW corner of Section 8, T7S, R18E, G&SRM, Pinal County, Arizona. The claim is 1500' long x 600' wide.

Monuments are  $1-1/2'' \ge 1-1/2'' \ge 5''$  wood posts projecting at least four feet above the ground. Location monuments are generally set 50' inside the North or South endline along the center of each claim unless otherwise depicted.

JAN M J Ū 2

#### ARIZONA NOTICE OF LOCATION (LODE CLAIM)

NOTICE IS HEREBY GIVEN THAT KENNECOTT EXPLORATION COMPANY, whose mailing address is 224 North 2200 West, Salt Lake City, Utah 84116 by its undersigned officer, makes this location of the <u>GA201 Lode Mining Claim</u>, in Pinal County, Arizona.

The general course of the claim is from the North to South, and said claim is within the:QuarterSectionTownshipRangeNE257S18ESE257S18EG&SRM, Pinal County, Arizona.18E

This claim is 1500 feet in length and 600 feet in width. This Notice of Location is posted on the centerline of the claim. The claim runs from the location monument on which this notice is posted 50 feet in a northerly direction to the North end line and 1450 feet in a southerly direction to the South end line. The claim boundaries are marked by six monuments, one at each corner and one at the center of each endline. The location monument on which this notice is posted is situated within Section 25, Township 7S, Range 18E, Pinal County, Arizona, G&SRM, and is approximately 24759 feet East and 17005 feet South from the NW corner of Section 8, Township 7S, Range 18E, G&SRM, Pinal County, Arizona.

The undersigned claims the ground as depicted on the map that is attached to a copy of this Notice of Location filed in the office of the County Recorder, Pinal County, Arizona.

The claim has been monumented in accordance with State and Federal law. Corner, end centers and location monuments are posts,  $1-1/2'' \times 1-1/2'' \times 5'$  projecting at least 4' above the ground.

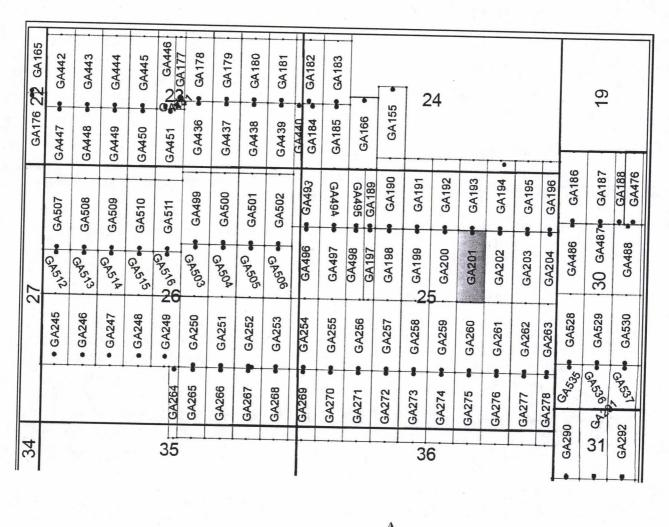
Located, dated and posted on the ground the 5th day of November, 2015.

**KENNECOTT EXPLORATION COMPANY** 

Bro

By: Erik Best, its Operating Officer

D 2:



### Lode Mining Claim Map of the **GA201** Lode Claim, attached to and made a part of the Location Notice

Map Scale: 1 ''' = 2000'

The Claim is located in: Section(s) 25, T7S, R18E, G&SRM, Pinal County, Arizona.

TIE: The Location Monument of this claim is approximately 24759 feet East and 17005 feet South from the NW corner of Section 8, T7S, R18E, G&SRM, Pinal County, Arizona. The claim is 1500' long x 600' wide.

Monuments are  $1-1/2'' \times 1-1/2'' \times 5'$  wood posts projecting at least four feet above the ground. Location monuments are generally set 50' inside the North or South endline along the center of each claim unless otherwise depicted.



AMC 436171

AMC436172

J

3

When recorded return to: Kennecott Exploration Company 224 North 2200 West Salt Lake City, UT 84116 Attn: Land Department

### ARIZONA NOTICE OF LOCATION (LODE CLAIM)

NOTICE IS HEREBY GIVEN THAT KENNECOTT EXPLORATION COMPANY, whose mailing address is 224 North 2200 West, Salt Lake City, Utah 84116 by its undersigned officer, makes this location of the <u>GA202 Lode Mining Claim</u>, in Pinal County, Arizona.

The general course of the claim is from the North to South, and said claim is within the:QuarterSectionTownshipRangeNE257518ESE257518EG&SRM, Pinal County, Arizona.18E

This claim is 1500 feet in length and 600 feet in width. This Notice of Location is posted on the centerline of the claim. The claim runs from the location monument on which this notice is posted 50 feet in a northerly direction to the North end line and 1450 feet in a southerly direction to the South end line. The claim boundaries are marked by six monuments, one at each corner and one at the center of each endline. The location monument on which this notice is posted is situated within Section 25, Township 7S, Range 18E, Pinal County, Arizona, G&SRM, and is approximately 25327 feet East and 17005 feet South from the NW corner of Section 8, Township 7S, Range 18E, G&SRM, Pinal County, Arizona.

The undersigned claims the ground as depicted on the map that is attached to a copy of this Notice of Location filed in the office of the County Recorder, Pinal County, Arizona.

The claim has been monumented in accordance with State and Federal law. Corner, end centers and location monuments are posts,  $1-1/2" \times 1-1/2" \times 5'$  projecting at least 4' above the ground.

Located, dated and posted on the ground the 5th day of November, 2015.

EB

By: Erik Best, its Operating Officer

GA176 22 GA165	GA447 •• GA442	GA448 •• GA443	GA449 •• GA444	GA450 •• GA445	GA451 20 GA446	GA436 GA178	GA437 •• GA179	GA438 •• GA180	GA439 •• GA181	GA440 • GA182 • GA184 • GA182 •	GA185 🕶 GA183	GA166	GA155	2	24						19	
	GA507	GA508	GA509	GA510	GA511 . (	GA499	GA500	GA501	GA502	GA493	GA494 •	GA495	• GA190	GA191	GA192	GA193	GA194	GA195	GA196	GA186	GA187	<ul> <li>GA188</li> <li>GA476</li> </ul>
27						GA503	- GA504			0	GA497	GA498 GA197	GA198	6A199	GA200	GA201	GA202	GA203	GA204	GA486	30 GA487	GA488
~	• GA245	• GA246	• GA247	• GA248	• GA249 h	GA250	GA251	GA252	GA253	GA254	GA255	GA256	GA257	GA258	GA259	GA260	GA261	GA262	GA263	• GA528	GA529	GA530
				• •	GA264 •	GA265	GA266	GA267	GA268	GA269 -	GA270 🔸	GA271 •	GA272 -	GA273 -	GA274 😁	GA275 🔸	GA276 -	GA277	GA278 😁	CASES.	Gy. 96540	GA531
34					35		. 1		. 1					3						• GA290	31	<ul> <li>GA292</li> </ul>
								ſ	Мар	Scale	e: 1 '	" = 2(	)00 <b>'</b>	AN								

# Lode Mining Claim Map of the **GA202** Lode Claim, attached to and made a part of the Location Notice

The Claim is located in: Section(s) 25, T7S, R18E, G&SRM, Pinal County, Arizona.

TIE: The Location Monument of this claim is approximately 25327 feet East and 17005 feet South from the NW corner of Section 8, T7S, R18E, G&SRM, Pinal County, Arizona. The claim is 1500' long x 600' wide.

Monuments are  $1-1/2'' \times 1-1/2'' \times 5'$  wood posts projecting at least four feet above the ground. Location monuments are generally set 50' inside the North or South endline along the center of each claim unless otherwise depicted.

D

N C

-

ω σ

When recorded return to: Kennecott Exploration Company 224 North 2200 West Salt Lake City, UT 84116 Attn: Land Department

#### ARIZONA NOTICE OF LOCATION (LODE CLAIM)

NOTICE IS HEREBY GIVEN THAT KENNECOTT EXPLORATION COMPANY, whose mailing address is 224 North 2200 West, Salt Lake City, Utah 84116 by its undersigned officer, makes this location of the <u>GA203 Lode Mining Claim</u>, in Pinal County, Arizona.

The general course of the claim is from the North to South, and said claim is within the:QuarterSectionTownshipRangeNE257S18ESE257S18EG&SRM, Pinal County, Arizona.18E

This claim is 1500 feet in length and 600 feet in width. This Notice of Location is posted on the centerline of the claim. The claim runs from the location monument on which this notice is posted 50 feet in a northerly direction to the North end line and 1450 feet in a southerly direction to the South end line. The claim boundaries are marked by six monuments, one at each corner and one at the center of each endline. The location monument on which this notice is posted within Section 25, Township 7S, Range 18E, Pinal County, Arizona, G&SRM, and is approximately 25895 feet East and 17005 feet South from the NW corner of Section 8, Township 7S, Range 18E, G&SRM, Pinal County, Arizona.

The undersigned claims the ground as depicted on the map that is attached to a copy of this Notice of Location filed in the office of the County Recorder, Pinal County, Arizona.

The claim has been monumented in accordance with State and Federal law. Corner, end centers and location monuments are posts,  $1-1/2" \times 1-1/2" \times 5'$  projecting at least 4' above the ground.

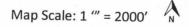
Located, dated and posted on the ground the 5th day of November, 2015.

By: Erik Best, its Operating Officer



	Т	1	1	1																		
GA176 27 GA165	()	GA448 •• GA443	GA449 •• GA444	GA450 •• GA445	GA451 AN GA446	GA436 GA178	GA437 •• GA179	GA438 🍝 GA180	GA439 •• GA181	GA440 GA182 GA182	GA185 🍝 GA183	GA166	GA155	2	24						19	
	-						-						-				•		-	9	2	0 3
	~	8	6	0	_	66	8	5	02	GA493	GA494	GA495	GA190	GA191	GA192	GA193	GA194	GA195	GA196	GA186	GA187	<u>GA188</u> GA476
	GA507	GA508	GA509	GA510	GA511	GA499	GA500	GA501	GA502	Ö	94 •	95	0	0	G	U	G	Ū	Q	-		
					1															9	GA487	8
27	GAS12	GA513	GASIA	GA515	GR516 26	GA503	GA504	GA505	GA506	GA496	GA497	GA498	GA198	6A199	GA200	GA201	GA202	GA203	GA204	GA486	30 GA	GA488
	• GA245	• GA246	• GA247	• GA248	• GA249	GA250	GA251	GA252	GA253	GA254	GA255	GA256	GA257	GA258	GA259	GA260	GA261	GA262	GA263	GA528	GA529	GA530
						-1	-	-	-	8	-1-	-	-	-1	-	-	-	-	-	\$2	G	0
	di di M				GA264	GA265	GA266	GA267	GA268	GA269	GA270	GA271	GA272	GA273	GA274	GA275	GA276	GA277	GA278	GA535	GA536	GA537
					Ø	U	U	U	Q	Ó	Q	Ö	Ö	Ċ	C	GP	GA	GA	Q		S	
34					35	35					36									GA290	31	GA292
										1									1			

# Lode Mining Claim Map of the **GA203** Lode Claim, attached to and made a part of the Location Notice



The Claim is located in: Section(s) 25, T7S, R18E, G&SRM, Pinal County, Arizona.

TIE: The Location Monument of this claim is approximately 25895 feet East and 17005 feet South from the NW corner of Section 8, T7S, R18E, G&SRM, Pinal County, Arizona. The claim is 1500' long x 600' wide.

Monuments are 1-1/2" x 1-1/2" x 5' wood posts projecting at least four feet above the ground. Location monuments are generally set 50' inside the North or South endline along the center of each claim untess otherwise depicted.

5 D 3

D

When recorded return to: Kennecott Exploration Company 224 North 2200 West Salt Lake City, UT 84116 Attn: Land Department

### ARIZONA NOTICE OF LOCATION (LODE CLAIM)

NOTICE IS HEREBY GIVEN THAT KENNECOTT EXPLORATION COMPANY, whose mailing address is 224 North 2200 West, Salt Lake City, Utah 84116 by its undersigned officer, makes this location of the <u>GA204 Lode Mining Claim</u>, in Pinal County, Arizona.

The general course of the claim is from the North to South, and said claim is within the:QuarterSectionTownshipRangeNE257S18ESE257S18EG&SRM, Pinal County, Arizona.18E

This claim is 1500 feet in length and 360 feet in width. This Notice of Location is posted on the centerline of the claim. The claim runs from the location monument on which this notice is posted 50 feet in a northerly direction to the North end line and 1450 feet in a southerly direction to the South end line. The claim boundaries are marked by six monuments, one at each corner and one at the center of each endline. The location monument on which this notice is posted is situated within Section 25, Township 7S, Range 18E, Pinal County, Arizona, G&SRM, and is approximately 26358 feet East and 17005 feet South from the NW corner of Section 8, Township 7S, Range 18E, G&SRM, Pinal County, Arizona.

The undersigned claims the ground as depicted on the map that is attached to a copy of this Notice of Location filed in the office of the County Recorder, Pinal County, Arizona.

The claim has been monumented in accordance with State and Federal law. Corner, end centers and location monuments are posts,  $1-1/2'' \times 1-1/2'' \times 5'$  projecting at least 4' above the ground.

Located, dated and posted on the ground the 14th day of November, 2015.

FISS

By: Erik Best, its Operating Officer

	5			.71		GA176 22	GA165
			• GA245		GA507	GA447 🔸 G	GA442
			• GA246		GA508	GA448 😁 G	GA443
			• GA247		GA509	GA449 😁 G	GA444
			• GA248		GA510	GA450 😁 G	GA445
00	35	GA264	• GA249		GA511	GA451	50 GA446
		GA265	GA250	- GA503	GA499	GA436	GA178
		GA266	GA251	GA50A	GA500	GA437 . G	GA179
		GA267	GA252	- GA505	GA501	GA438 • G	GA180
		GA268	GA253		GA502	GA439 • G	GA181
		GA269	GA254	0	<ul> <li>GA493</li> </ul>	GA440 GA184 G	GA182
	0	GA270	• GA255	GA497	GA49A •	- 8	GA183
	U	GA271	GA256	GA498 GA197	GA495	-	
	0	GA272	GA257	GA198	• GA190	GA155	
3		GA273	• GA258	6A199	• GA191		
0		GA274 •	• GA259	GA200	• GA192	24	
	Ů	GA275	• GA260	GA201	• GA193		
	ð	GA276	• GA261	GA202	GA194	•	
	Ù	GA277	GA262	GA203	GA195	-	
	ð ·	GA278	GA263	GA204	GA196		
0	GA290	GA535	- GA528	GA486	- GA186		
	र्ड 31	GN536	• GA529	30 GA487	** GA187	19	
0	GA292	GASST	•• GA530	GA488	GA188	TT	

## Lode Mining Claim Map of the **GA204** Lode Claim, attached to and made a part of the Location Notice

Map Scale: 1 ''' = 2000'

The Claim is located in: Section(s) 25, T7S, R18E, G&SRM, Pinal County, Arizona.

TIE: The Location Monument of this claim is approximately 26358 feet East and 17005 feet South from the NW corner of Section 8, T7S, R18E, G&SRM, Pinal County, Arizona. The claim is 1500' long x 360' wide.

Monuments are  $1-1/2" \times 1-1/2" \times 5'$  wood posts projecting at least four feet above the ground. Location monuments are generally set 50' inside the North or South endline along the center of each claim unless otherwise depicted.

MAZSTANSGERO

### ARIZONA NOTICE OF LOCATION (LODE CLAIM)

NOTICE IS HEREBY GIVEN THAT KENNECOTT EXPLORATION COMPANY, whose mailing address is 224 North 2200 West, Salt Lake City, Utah 84116 by its undersigned officer, makes this location of the <u>GA205 Lode Mining Claim</u>, in Graham County, Arizona.

The general course of the claim is from the North to South, and said claim is within the:QuarterSectionTownshipRangeNE297S19EG&SRM, Graham County, Arizona.

This claim is 1040 feet in length and 200 feet in width. This Notice of Location is posted on the centerline of the claim. The claim runs from the location monument on which this notice is posted 990 feet in a northerly direction to the North end line and 50 feet in a southerly direction to the South end line. The claim boundaries are marked by six monuments, one at each corner and one at the center of each endline. The location monument on which this notice is posted is situated within Section 29, Township 7S, Range 19E, Graham County, Arizona, G&SRM, and is approximately 33250 feet East and 17716 feet South from the NW corner of Section 8, Township 7S, Range 18E, G&SRM, Pinal County, Arizona.

The undersigned claims the ground as depicted on the map that is attached to a copy of this Notice of Location filed in the office of the County Recorder, Graham County, Arizona.

The claim has been monumented in accordance with State and Federal law. Corner, end centers and location monuments are posts,  $1-1/2'' \times 1-1/2'' \times 5'$  projecting at least 4' above the ground.

Located, dated and posted on the ground the 14th day of November, 2015.

**KENNECOTT EXPLORATION COMPANY** 

ETS.

By: Erik Best, its Operating Officer

S

OF IX, ANZO I

PC.			11		1	19	1	1	1	1	-											-
GA106 7		GA187	GA188 GA476		GA478	GA479	GA480	GA481	GA482	GA483	GA484	GA485	• GA452	• GA453	• GA454	• GA455	GA457	GA458	GA459C	GA460	GA461	GA462
		- 8-	11.0	6	8	- 8-	8	•	•			1.8.1			1		+• <b>!</b> *•	- 8	- 8-	- 8-	- 8-	- 8
GA204	GA486	GA487	GA488	30 GA489	GA490	GA491	GA492	GA517 .	GAS18	GA519 .	GA520 .	, GA202	<ul> <li>GA207</li> </ul>	<ul> <li>GA208</li> </ul>	<ul> <li>GA209</li> </ul>	• GA210	<ul> <li>GA211</li> <li>GA466</li> </ul>	GA467	GA468	GA469	GA470	GA471
GA263 25	GA528	GA529	GA530	GA531	GA532	GA533	GA534	GA524	GA525	GA526	GA527	GA523 CA206 C	GA212	GA213	GA217	GA218	GA219	GA220	GA221 70	GA222	GA223	GA224
0					0	0	0	•	•	•	•		-	-	-	+	8		-		-	-
GA278	G4535	GA536	GA537	GA538	GR539	Cross of the second	GASA,	GA229	GA230	GA231	GA232	GA214	GA215	GA216	GA233	GA234 •	GA235	GA236	GA23>	GA238	GA239	GA240
GA	GA290	GA291	GA292	GA293	GA294	GA289	GA295					×					GA279	GA280	GA281	GA282	GA283	GA284
				24		•						20					-	-1-	8	-8-	-8-	-8
36	GA306	GA307	8 I	31 6054	GA310	GA311	GA312					32					GA296	GA297	GA298	GA299	GA300	GA301
	GA373	CH314	CA375	64376 4309	C492	GR318	GN3N9										• GA320	GA321	GA322	GN323	GA32A	

# Lode Mining Claim Map of the **GA205** Lode Claim, attached to and made a part of the Location Notice

Map Scale: 1 ''' = 2000'

The Claim is located in: Section(s) 29, T7S, R19E, G&SRM, Graham County, Arizona.

TIE: The Location Monument of this claim is approximately 33250 feet East and 17716 feet South from the NW corner of Section 8, T7S, R18E, G&SRM, Pinal County, Arizona. The claim is 1040' long x 200' wide.

Monuments are  $1-1/2'' \times 1-1/2'' \times 5'$  wood posts projecting at least four feet above the ground. Location monuments are generally set 50' inside the North or South endline along the center of each claim unless otherwise depicted.

л П

#### ARIZONA NOTICE OF LOCATION (LODE CLAIM)

NOTICE IS HEREBY GIVEN THAT KENNECOTT EXPLORATION COMPANY, whose mailing address is 224 North 2200 West, Salt Lake City, Utah 84116 by its undersigned officer, makes this location of the <u>GA206 Lode Mining Claim</u>, in Graham County, Arizona.

The general course of the claim is from the North to South, and said claim is within the:QuarterSectionTownshipRangeNE297S19ESE297S19EG&SRM, Graham County, Arizona.Section19E

This claim is 1440 feet in length and 200 feet in width. This Notice of Location is posted on the centerline of the claim. The claim runs from the location monument on which this notice is posted 50 feet in a northerly direction to the North end line and 1390 feet in a southerly direction to the South end line. The claim boundaries are marked by six monuments, one at each corner and one at the center of each endline. The location monument on which this notice is posted is situated within Section 29, Township 7S, Range 19E, Graham County, Arizona, G&SRM, and is approximately 33256 feet East and 17819 feet South from the NW corner of Section 8, Township 7S, Range 18E, G&SRM, Pinal County, Arizona.

The undersigned claims the ground as depicted on the map that is attached to a copy of this Notice of Location filed in the office of the County Recorder, Graham County, Arizona.

The claim has been monumented in accordance with State and Federal law. Corner, end centers and location monuments are posts,  $1-1/2'' \times 1-1/2'' \times 5'$  projecting at least 4' above the ground.

Located, dated and posted on the ground the 14th day of November, 2015.

E B.

By: Erik Best, its Operating Officer

U

	00	+	Ď	1	GA263 40	GA204	GA196 24
GA373	GA306		GA290	G4535	GA528	GA486	• GA186
CA374	GA307	•	GA291	GA536	GA529	GA487	GA187
GA375	8		GA292	GA537	GA530	GA488	<ul> <li>GA188</li> <li>GA476</li> </ul>
64376 4309	31 8309	•	GA293	GR538	GA531	30 GA489	
×19.4	GA310		GA294	GA539	GA532	GA490	GA478
GP318	GA311	•	GA289	Star Star	GA533	GA491	• GA479
GRAD	GA312		GA295	GASer.	GA534	GA492	• GA480
				GA229	• GA524	GA517 .	<ul> <li>GA481</li> </ul>
				GA230	• GA525	GA518 .	<ul> <li>GA482</li> </ul>
				GA231	• GA526	GA519 .	• GA483
				GA232	• GA527	GA520 -	• GA484
	32			GA214	GA523	GA523 Nº GA521	GA485
				GA215	• GA212	• GA207	• GA452
				GA216	- GA213	<ul> <li>GA208</li> </ul>	• GA453
				• GA233	• GA217	<ul> <li>GA209</li> </ul>	• GA454
				• GA234 •	• GA218	<ul> <li>GA210</li> </ul>	• GA455
- GA320	GA296	0	GA279	• GA235	GA219	- GA211 GA466	• GA457
GA321	GA297		GA280	GA236	• GA220		<ul> <li>GA458</li> </ul>
GA322	GA298	0	GA281	GA232	• GA221	GA468	CA459
GA323	GA299	0	GA282	GA238	• GA222	GA469	GA460
GA32A	GA300	0	GA283	GA239	GA223	GA470	GA461
-	GA301	0					

## Lode Mining Claim Map of the **GA206** Lode Claim, attached to and made a part of the Location Notice

Map Scale: 1 ''' = 2000'

The Claim is located in: Section(s) 29, T7S, R19E, G&SRM, Graham County, Arizona.

TIE: The Location Monument of this claim is approximately 33256 feet East and 17819 feet South from the NW corner of Section 8, T7S, R18E, G&SRM, Pinal County, Arizona. The claim is 1440' long x 200' wide.

Monuments are  $1-1/2'' \ge 1-1/2'' \ge 5''$  wood posts projecting at least four feet above the ground. Location monuments are generally set 50' inside the North or South endline along the center of each claim unless otherwise depicted.

201b J U 49  $\bigcirc$ 

#### ARIZONA NOTICE OF LOCATION (LODE CLAIM)

NOTICE IS HEREBY GIVEN THAT KENNECOTT EXPLORATION COMPANY, whose mailing address is 224 North 2200 West, Salt Lake City, Utah 84116 by its undersigned officer, makes this location of the <u>GA207 Lode Mining Claim</u>, in Graham County, Arizona.

Quarter	Section	Township	South, and said claim is within the: Range
NE	29	75	19E

This claim is 1300 feet in length and 600 feet in width. This Notice of Location is posted on the centerline of the claim. The claim runs from the location monument on which this notice is posted 1250 feet in a northerly direction to the North end line and 50 feet in a southerly direction to the South end line. The claim boundaries are marked by six monuments, one at each corner and one at the center of each endline. The location monument on which this notice is posted within Section 29, Township 7S, Range 19E, Graham County, Arizona, G&SRM, and is approximately 33615 feet East and 17796 feet South from the NW corner of Section 8, Township 7S, Range 18E, G&SRM, Pinal County, Arizona.

The undersigned claims the ground as depicted on the map that is attached to a copy of this Notice of Location filed in the office of the County Recorder, Graham County, Arizona.

The claim has been monumented in accordance with State and Federal law. Corner, end centers and location monuments are posts,  $1-1/2" \times 1-1/2" \times 5'$  projecting at least 4' above the ground.

Located, dated and posted on the ground the 14th day of November, 2015.

KENNECOTT EXPLORATION COMPANY

By: Erik Best, its Operating Officer

HY. ARIZON

5

U

\$ 24		87	88 76	11	78	19 6/	00	5	22	e	4		25 <b>O</b>	53	54	55	57	80	21	00	E	2
GA196	GA186	GA187	GA188 GA476	GA477	GA478	GA479	GA480	GA481	GA482	GA483	GA484	GA485	• GA452	<ul> <li>GA453</li> </ul>	• GA454	• GA455	GA457	GA458	GA459C	GA460	GA461	GA462
GA204	GA486	GA487	GA488	30 GA489	GA490 😁	GA491 😁	GA492 🔸	- GA517 -	· GA518 .	- GA519 -	- GA520 -	GA205 - 20205	GA207	• GA208	• GA209	• GA210	GA211 GA466	GA467	70 GA468	GA469	GA470 -	GA471
GA263 25	GA528	GA529	GA530	GA531	GA532	GA533	GA534	• GA524	• GA525	• GA526	• GA527	GA523	• GA212	• GA213	• GA217	• GA218	GA219	• GA220	GA221	GA222	GA223	GA224
	GA535	GA536	GA537	GN538	GA539	Catego -	GAS47	GA229	GA230	GA231	GA232	GA214	GA215	GA216	GA233	• GA234 •	• GA235	GA236	GA23>	GA238	GA239	GA240
Ŭ	• GA290	• GA291	• GA292	• GA293	• GA294	• GA289	• GA295										GA279	GA280	GA281	GA282	GA283	GA284
36	GA306	GA307	8	31 8309	GA310	GA311	GA312					32					GA296	GA297	GA298	GA299	GA300	GA301
	GA373	CA374	64375	4376 4309	<10kg	GR318	GRANG							1			- GA320	GA321	GA322	GN323	GA32A	

# Lode Mining Claim Map of the **GA207** Lode Claim, attached to and made a part of the Location Notice

Map Scale: 1 ''' = 2000'

The Claim is located in: Section(s) 29, T7S, R19E, G&SRM, Graham County, Arizona.

TIE: The Location Monument of this claim is approximately 33615 feet East and 17796 feet South from the NW corner of Section 8, T7S, R18E, G&SRM, Pinal County, Arizona. The claim is 1300' long x 600' wide.

Monuments are  $1-1/2'' \times 1-1/2'' \times 5'$  wood posts projecting at least four feet above the ground. Location monuments are generally set 50' inside the North or South endline along the center of each claim unless otherwise depicted.

AMC 436177

J U

### ARIZONA NOTICE OF LOCATION (LODE CLAIM)

NOTICE IS HEREBY GIVEN THAT KENNECOTT EXPLORATION COMPANY, whose mailing address is 224 North 2200 West, Salt Lake City, Utah 84116 by its undersigned officer, makes this location of the GA208 Lode Mining Claim, in Graham County, Arizona.

Quarter	Castlan		South, and said claim is within the:
Quarter	Section	<u>Township</u>	Range
NE	29	75	19E
G&SRM, Gr	aham County, A	rizona.	

This claim is 1300 feet in length and 600 feet in width. This Notice of Location is posted on the centerline of the claim. The claim runs from the location monument on which this notice is posted 1250 feet in a northerly direction to the North end line and 50 feet in a southerly direction to the South end line. The claim boundaries are marked by six monuments, one at each corner and one at the center of each endline. The location monument on which this notice is posted is situated within Section 29, Township 7S, Range 19E, Graham County, Arizona, G&SRM, and is approximately 34174 feet East and 17794 feet South from the NW corner of Section 8, Township 7S, Range 18E, G&SRM, Pinal County, Arizona. Witness Post for NE Corner is 297' W.

The undersigned claims the ground as depicted on the map that is attached to a copy of this Notice of Location filed in the office of the County Recorder, Graham County, Arizona.

The claim has been monumented in accordance with State and Federal law. Corner, end centers and location monuments are posts,  $1-1/2^{"} \times 1-1/2^{"} \times 5^{'}$  projecting at least 4' above the ground.

Located, dated and posted on the ground the 14th day of November, 2015.

KENNECOTT EXPLORATION COMPANY

By: Erik Best, its Operating Officer

ភ

U

GA196 24	- W	• GA187	• GA188 • GA476	GA477	GA478	GA479	GA480	GA481	GA482	GA483	GA484	GA485	• GA452	• GA453	• GA454	• GA455	GA457	GA458	GA459	GA460	GA461	GA462
GA204	GA486	GA487	GA488	30 GA489	GA490	GA491	GA492	- GA517 -	GAS18	GA519	· GA520 ··	Geg205	• GA207	• GA208	• GA209	• GA210	• GA211 • GA466 •	GA467	70 GA468	GA469	GA470	GA471
GA263 25	GA528	GA529	GA530	GA531	GA532	GA533	GA534	• GA524	• GA525	• GA526	• GA527	GA523 GA206	• GA212	• GA213	• GA217	• GA218	• GA219	• GA220	GA221	GA222	GA223	GA224
GA278 🝝	GA535	GA536	GA537	GR538	GA539	Sol She	GASy.	GA229	GA230	GA231	GA232	GA214	GA215	GA216	• GA233	• GA234 •	• GA235	GA236	GA23>	GA238	GA239	GA240
G	• GA290	• GA291	• GA292	• GA293	GA294	• GA289	GA295										GA279	GA280	GA281	GA282	GA283	GA284
36	• GA306	• GA307	8	31 60EV	GA310	GA311	GA312					32					GA296	GA297	GA298	GA299	GA300	GA301
	GA373	CA374	6432	64376 04309	<1.0kg	GN318	GN3N9										- GA320	GA321	GA322	GA323	GA32A	

# Lode Mining Claim Map of the **GA208** Lode Claim, attached to and made a part of the Location Notice

Map Scale: 1 ''' = 2000'

The Claim is located in: Section(s) 29, T7S, R19E, G&SRM, Graham County, Arizona.

TIE: The Location Monument of this claim is approximately 34174 feet East and 17794 feet South from the NW corner of Section 8, T7S, R18E, G&SRM, Pinal County, Arizona. Witness Post for NE Corner is 297' W. The claim is 1300' long x 600' wide.

Monuments are  $1-1/2'' \times 1-1/2'' \times 5'$  wood posts projecting at least four feet above the ground. Location monuments are generally set 50' inside the North or South endline along the center of each claim unless otherwise depicted.

#### ARIZONA NOTICE OF LOCATION (LODE CLAIM)

NOTICE IS HEREBY GIVEN THAT KENNECOTT EXPLORATION COMPANY, whose mailing address is 224 North 2200 West, Salt Lake City, Utah 84116 by its undersigned officer, makes this location of the GA209 Lode Mining Claim, in Graham County, Arizona.

The general course of the claim is from the North to South, and said claim is within the:QuarterSectionTownshipRangeNE297519EG&SRM, Graham County, Arizona.

This claim is 1300 feet in length and 600 feet in width. This Notice of Location is posted on the centerline of the claim. The claim runs from the location monument on which this notice is posted 1250 feet in a northerly direction to the North end line and 50 feet in a southerly direction to the South end line. The claim boundaries are marked by six monuments, one at each corner and one at the center of each endline. The location monument on which this notice is posted is situated within Section 29, Township 7S, Range 19E, Graham County, Arizona, G&SRM, and is approximately 34762 feet East and 17797 feet South from the NW corner of Section 8, Township 7S, Range 18E, G&SRM, Pinal County, Arizona. Witness Post for NW Corner is 297' W.

The undersigned claims the ground as depicted on the map that is attached to a copy of this Notice of Location filed in the office of the County Recorder, Graham County, Arizona.

The claim has been monumented in accordance with State and Federal law. Corner, end centers and location monuments are posts,  $1-1/2" \times 1-1/2" \times 5'$  projecting at least 4' above the ground.

Located, dated and posted on the ground the 14th day of November, 2015.

EIS

By: Erik Best, its Operating Officer

GA196 74	- U	GA187	GA188 GA188	GA477	GA478	GA479 6	GA480	GA481	GA482	GA483	GA484	GA485	• GA452	GA453	GA454	GA455	GA457	GA458	GA459	GA460	GA461	GA462
GA204	GA486	GA487	GA488	30 GA489	GA490	GA491 😁	GA492 😁	· GA517 ·	GA518	. GA519	· GA520 ·	CecA205		• GA208	• GA209 •	• GA210	GA211 - GA211 - GA466 -	GA467 -		GA469	GA470 -	GA471
GA263 25	GA528	GA529	GA530	GA531	GA532	GA533	GA534	• GA524	• GA525	• GA526	• GA527	GA206 GA006	• GA212	• GA213	• GA217	• GA218	• GA219	GA220	• GA221	• GA222	GA223	GA224
GA278 😁	GAS35	GA536	GA531	GA538	GN539	Sold Bar	Gass,	GA229	GA230	GA231	GA232	GA214	GA215	GA216	GA233	GA234 •	• GA235	GA236	GA23>	GA238	GA239	GA240
	• GA290	• GA291	• GA292	• GA293	• GA294	• GA289	• GA295										GA279	GA280	GA281	GA282	GA283	GA284
36	• GA306	• GA307	8	31 60£V	GA310	GA311	GA312					32					GA296	GA297	GA298	GA299	GA300	GA301
	GA373	ALCAS	6431S	64376 04309	<td>BICAS</td> <td>enca.</td> <td></td> <td></td> <td></td> <td></td> <td></td> <td></td> <td></td> <td></td> <td></td> <td>- GA320</td> <td>GA321</td> <td>GA322</td> <td>GA323</td> <td>GA324</td> <td></td>	BICAS	enca.										- GA320	GA321	GA322	GA323	GA324	

Lode Mining Claim Map of the **GA209** Lode Claim, attached to and made a part of the Location Notice

Map Scale: 1 ''' = 2000'

The Claim is located in: Section(s) 29, T7S, R19E, G&SRM, Graham County, Arizona.

TIE: The Location Monument of this claim is approximately 34762 feet East and 17797 feet South from the NW corner of Section 8, T7S, R18E, G&SRM, Pinal County, Arizona. Witness Post for NW Corner is 297' W. The claim is 1300' long x 600' wide.

5 P 3:02

Monuments are 1-1/2" x 1-1/2" x 5' wood posts projecting at least four feet above the ground Location monuments are generally set 50' inside the North or South endline along the center of each claim unless otherwise depicted.

### ARIZONA NOTICE OF LOCATION (LODE CLAIM)

NOTICE IS HEREBY GIVEN THAT KENNECOTT EXPLORATION COMPANY, whose mailing address is 224 North 2200 West, Salt Lake City, Utah 84116 by its undersigned officer, makes this location of the GA210 Lode Mining Claim, in Graham County, Arizona.

•			South, and said claim is within the:
Quarter	Section	Township	Range
NE	29	7S	19F


This claim is 1300 feet in length and 600 feet in width. This Notice of Location is posted on the centerline of the claim. The claim runs from the location monument on which this notice is posted 1250 feet in a northerly direction to the North end line and 50 feet in a southerly direction to the South end line. The claim boundaries are marked by six monuments, one at each corner and one at the center of each endline. The location monument on which this notice is posted is situated within Section 29, Township 7S, Range 19E, Graham County, Arizona, G&SRM, and is approximately 35330 feet East and 17797 feet South from the NW corner of Section 8, Township 7S, Range 18E, G&SRM, Pinal County, Arizona.

The undersigned claims the ground as depicted on the map that is attached to a copy of this Notice of Location filed in the office of the County Recorder, Graham County, Arizona.

The claim has been monumented in accordance with State and Federal law. Corner, end centers and location monuments are posts,  $1-1/2" \times 1-1/2" \times 5'$  projecting at least 4' above the ground.

Located, dated and posted on the ground the 14th day of November, 2015.

By: Erik Best, its Operating Officer



24	-	1			1	19	1		1	1	1	-	1			1		-		_		
GA196 2		GA187	GA188 GA476	GA477	GA478	GA479	GA480	GA481	GA482	GA483	GA484	GA485	. GA452	• GA453	• GA454	GA455	GA457	GA458	GA459C	GA460	GA461	GA462
		- 8-	10100	1	-8-	- 8-						-					<u></u> ┥╸┨ <sub>╋</sub>	- 8-		+ 8-	- 8-	
GA204	GA486	GA487	GA488	30 GA489	GA490	GA491	GA492	GA517 .	GA518 .	GA519 .	GA520 .	GA221 -N	• GA207	<ul> <li>GA208</li> </ul>	• GA209	- GA210	<ul> <li>GA211</li> <li>GA466</li> </ul>	GA467	o GA468	GA469	GA470	GA471
GA263 25	GA528	GA529	GA530	GA531	GA532	GA533	GA534	GA524	GA525	GA526	GA527	GA206	GA212	GA213	GA217	GA218	GA219	GA220	GA221 70	GA222	GA223	GA224
0			-	-				6		-					-	-	-	-	-	8	8	-8
GA278 🔸	CAS33	GA536	GA537	GA538	GR539	CHSED.	GASA,	GA229	GA230	GA231	GA232	GA214	GA215	GA216	GA233	GA234 •	GA235	GA236	GA232	GA238	GA239	GA240
GA	• GA290	• GA291	• GA292	• GA293	• GA294	• GA289	• GA295										GA279	GA280	GA281	GA282	GA283	GA284
36	GA306	GA307	8 I	31 8	GA310	GA311	GA312					32					GA296	GA297	GA298	GA299	GA300	GA301
	GA323	CH314	64375 ·	64376 04309	CH31>	GASIB	.										•					

Lode Mining Claim Map of the **GA210** Lode Claim, attached to and made a part of the Location Notice

Map Scale: 1 ''' = 2000'

The Claim is located in: Section(s) 29, T7S, R19E, G&SRM, Graham County, Arizona.

TIE: The Location Monument of this claim is approximately 35330 feet East and 17797 feet South from the NW corner of Section 8, T7S, R18E, G&SRM, Pinal County, Arizona. The claim is 1300' long x 600' wide.

Monuments are 1-1/2" x 1-1/2" x 5' wood posts projecting at least four feet above the ground Location monuments are generally set 50' inside the North or South endline along the center of each claim unless otherwise depicted.

AMC43618

 $\bigcirc$ 

5 P 3: 02

### ARIZONA NOTICE OF LOCATION (LODE CLAIM)

NOTICE IS HEREBY GIVEN THAT KENNECOTT EXPLORATION COMPANY, whose mailing address is 224 North 2200 West, Salt Lake City, Utah 84116 by its undersigned officer, makes this location of the GA211 Lode Mining Claim, in Graham County, Arizona.

The general course of the claim is from the North to South, and said claim is within the:QuarterSectionTownshipRangeNE297S19EG&SRM, Graham County, Arizona.

This claim is 1300 feet in length and 200 feet in width. This Notice of Location is posted on the centerline of the claim. The claim runs from the location monument on which this notice is posted 1250 feet in a northerly direction to the North end line and 50 feet in a southerly direction to the South end line. The claim boundaries are marked by six monuments, one at each corner and one at the center of each endline. The location monument on which this notice is posted within Section 29, Township 7S, Range 19E, Graham County, Arizona, G&SRM, and is approximately 35701 feet East and 17797 feet South from the NW corner of Section 8, Township 7S, Range 18E, G&SRM, Pinal County, Arizona.

The undersigned claims the ground as depicted on the map that is attached to a copy of this Notice of Location filed in the office of the County Recorder, Graham County, Arizona.

The claim has been monumented in accordance with State and Federal law. Corner, end centers and location monuments are posts,  $1-1/2'' \times 1-1/2'' \times 5'$  projecting at least 4' above the ground.

Located, dated and posted on the ground the 17th day of November, 2015.

By: Erik Best, its Operating Officer



Vic	ţ.				1	19	1	1			1		0	1					104	-		-
	GA190	GA187		GA477	GA478	GA479	GA480	GA481	GA482	GA483	GA484	GA485	• GA452	• GA453	GA454	GA455	GA457	GA458	GA459C	GA460	GA461	GA462
		- 8		8	- 8	8	8			•						-			- 8-	-8-	- 8-	-8
CADA A	GA486	GA487	GA488	30 GA489	GA490	GA491	GA492	GA517 .	GA518	GA519 .	GA520 .	Care GA205	<ul> <li>GA207</li> </ul>	<ul> <li>GA208</li> </ul>	<ul> <li>GA209</li> </ul>	• GA210	GA211 GA466	GA467	GA468	GA469	GA470	GA471
GA763 25	00	GA529	GA530	GA531	GA532	GA533	GA534	GA524	GA525	GA526	GA527	GA523 GA206	GA212	• GA213	GA217	GA218	GA219	GA220	GA221 70	GA222	GA223	GA224
	-			-8-				6	0	-	N	*	10	-	1	-	8	-	-		8	
GA278	CA53r	GASSO	GAS31	GA538	GA539	CH2ED .	GASR,	GA229	GA230	GA231	GA232	GA214	GA215	GA216	GA233	GA234	GA235	GA236	GA23>	GA238	GA239	GA240
GA	GA290	• GA291	• GA292	• GA293	GA294	GA289	GA295							t.			GA279	GA280	GA281	GA282	GA283	GA284
	0			31			-					22					1.	-1-1	8	-8-	-8-	-8
36	GA306	GA307	GA308		GA310	GA311	GA312					32					GA296	GA297	GA298	GA299	GA300	GA301
X	GA323	CA374	CA375	64376 4309	5431×	GR318	erca?										• GA320	GA321	GA322	CA2323	GA32A	

# Lode Mining Claim Map of the **GA211** Lode Claim, attached to and made a part of the Location Notice

Map Scale: 1 ''' = 2000'

The Claim is located in: Section(s) 29, T7S, R19E, G&SRM, Graham County, Arizona.

TIE: The Location Monument of this claim is approximately 35701 feet East and 17797 feet South from the NW corner of Section 8, T7S, R18E, G&SRM, Pinal County, Arizona. The claim is 1300' long x 200' wide.

Monuments are 1-1/2" x 1-1/2" x 5' wood posts projecting at least four feet above the ground. Exactly monuments are generally set 50' inside the North or South endline along the center of each claim unless otherwise depicted.

in

D 3:02

VBIZERV

#### ARIZONA NOTICE OF LOCATION (LODE CLAIM)

NOTICE IS HEREBY GIVEN THAT KENNECOTT EXPLORATION COMPANY, whose mailing address is 224 North 2200 West, Salt Lake City, Utah 84116 by its undersigned officer, makes this location of the GA212 Lode Mining Claim, in Graham County, Arizona.

The general course of the claim is from the North to South, and said claim is within the:QuarterSectionTownshipRangeNE297S19ESE297S19EG&SPMCreberg Gaustin Line19E

G&SRM, Graham County, Arizona.

This claim is 1360 feet in length and 600 feet in width. This Notice of Location is posted on the centerline of the claim. The claim runs from the location monument on which this notice is posted 1310 feet in a northerly direction to the North end line and 50 feet in a southerly direction to the South end line. The claim boundaries are marked by six monuments, one at each corner and one at the center of each endline. The location monument on which this notice is posted within Section 29, Township 7S, Range 19E, Graham County, Arizona, G&SRM, and is approximately 33618 feet East and 19151 feet South from the NW corner of Section 8, Township 7S, Range 18E, G&SRM, Pinal County, Arizona.

The undersigned claims the ground as depicted on the map that is attached to a copy of this Notice of Location filed in the office of the County Recorder, Graham County, Arizona.

The claim has been monumented in accordance with State and Federal law. Corner, end centers and location monuments are posts,  $1-1/2" \times 1-1/2" \times 5'$  projecting at least 4' above the ground.

Located, dated and posted on the ground the 17th day of November, 2015.

KENNECOTT EXPLORATION COMPANY

EBr

By: Erik Best, its Operating Officer

CENX, ANTES

5 U

C 20100 74	- 0	GA187	GA188	GA477	GA478	GA479 4	GA480	GA481	GA482	GA483	GA484	GA485	GA452	GA453	GA454	GA455	GA457	GA458	GA459	GA460	GA461	GAR?
GA204	6	GA487	GA488	30 GA489	GA490	GA491 ••	GA492	· GA517 ·	GA518	GA519	GA520 -	N GA521	• GA207	• GA208	• GA209	• GA210	GA211 CA211	GA467		GA469	GA470	-
GA263 25	8	GA529	GA530	GA531	GA532	GA533	GA534	• GA524	• GA525	• GA526	GA527	GA206 0	GA212	GA213	GA217	GA218	GA219	GA220	GA221	GA222	GA223	GA224
GA278 •	GA535	GAS36	GA531	GA538	6 <sup>6539</sup>	Shar	Cyce,	GA229	GA230	GA231	GA232	GA214	GA215	GA216	• GA233	• GA234 •	GA235	GA236	GA232	● GA238	- GA239	GA240
0	• GA290	• GA291	• GA292	• GA293	• GA294	<ul> <li>GA289</li> </ul>	• GA295										GA279	GA280	GA281	GA282	GA283	GA284
36	• GA306	GA307	Se l	31 <sup>6054</sup>	GA310	GA311	GA312					32					GA296	GA297	GA298	GA299	GA300	GA301
	GA373	CP03	G4375	G4376 4309		GN318	ered o										-1 GA320	GA321	GA322	GA323	GA32A	-

# Lode Mining Claim Map of the **GA212** Lode Claim, attached to and made a part of the Location Notice

Map Scale: 1 ''' = 2000'

The Claim is located in: Section(s) 29, T7S, R19E, G&SRM, Graham County, Arizona.

TIE: The Location Monument of this claim is approximately 33618 feet East and 19151 feet South from the NW corner of Section 8, T7S, R18E, G&SRM, Pinal County, Arizona. The claim is 1360' long x 600' wide.

Monuments are  $1-1/2" \times 1-1/2" \times 5'$  wood posts projecting at least four feet above the ground. Location monuments are generally set 50' inside the North or South endline along the center of each claim unless otherwise depicted.

J

0 ...

N

AMC4361

00

When recorded return to: Kennecott Exploration Company 224 North 2200 West Salt Lake City, UT 84116 Attn: Land Department

#### ARIZONA NOTICE OF LOCATION (LODE CLAIM)

NOTICE IS HEREBY GIVEN THAT KENNECOTT EXPLORATION COMPANY, whose mailing address is 224 North 2200 West, Salt Lake City, Utah 84116 by its undersigned officer, makes this location of the GA213 Lode Mining Claim, in Graham County, Arizona.

The general course of the claim is from the North to South, and said claim is within the:

Quarter	Section	Township	Range
NE	29	75	19E
SE	29	<b>7S</b>	19E
G&SRM, Gra	aham County, A	rizona.	

This claim is 1360 feet in length and 600 feet in width. This Notice of Location is posted on the centerline of the claim. The claim runs from the location monument on which this notice is posted 1310 feet in a northerly direction to the North end line and 50 feet in a southerly direction to the South end line. The claim boundaries are marked by six monuments, one at each corner and one at the center of each endline. The location monument on which this notice is posted within Section 29, Township 7S, Range 19E, Graham County, Arizona, G&SRM, and is approximately 34183 feet East and 19151 feet South from the NW corner of Section 8, Township 7S, Range 18E, G&SRM, Pinal County, Arizona.

The undersigned claims the ground as depicted on the map that is attached to a copy of this Notice of Location filed in the office of the County Recorder, Graham County, Arizona.

The claim has been monumented in accordance with State and Federal law. Corner, end centers and location monuments are posts,  $1-1/2^{"} \times 1-1/2^{"} \times 5^{'}$  projecting at least 4' above the ground.

Located, dated and posted on the ground the 17th day of November, 2015.

EB

By: Erik Best, its Operating Officer



36	Č ·		GA263 25	GA204		GA196 24
GA306	• GA290	535°	GA528	GA486	1	GA186
GA307	• GA291	GAS36	GA529	GA487	1	GA187
GA308	• GA292	GAS31	GA530	GA488	101.0	GA188 GA476
31	• GA293	GA538	GA531	30 GA489	6	GA477
G4372 GA310	• GA294	GP539	GA532	GA490		GA478
GA311	<ul> <li>GA289</li> </ul>	Charles Provide State	GA533	GA491	8	GA479
GA312	• GA295	Calsa,	GA534	GA492	-	GA480
		GA229	• GA524	GASAT .		GA481
		GA230	• GA525	GA518 .		GA482
		GA231	• GA526	GA519 .		GA483
		GA232	• GA527	GA520 .		GA484
32		GA214	GA523	29	GA521	GA485
		GA215	- GA212			• GA452
		GA216	GA213	• GA208		• GA453
		• GA233	• GA217	• GA209	0	• GA454
		• GA234 •	• GA218	<ul> <li>GA210</li> </ul>		• GA455
GA 296	GA279	- GA235	GA219	<ul> <li>GA211</li> <li>GA466</li> </ul>		GA457
GA297 •	GA280	GA236	• GA220	GA467		GA458
298	GA281	GA232	GA221	2B GA468		CA4597
GA299	• GA282	GA238	• GA222	GA469	-	GA460
GA300 •	• GA283	GA239	GA223	GA470		GA461
GA301	GA284	GA240	GA224	GA471		GA462

### Lode Mining Claim Map of the **GA213** Lode Claim, attached to and made a part of the Location Notice

Map Scale: 1 ''' = 2000'

The Claim is located in: Section(s) 29, T7S, R19E, G&SRM, Graham County, Arizona.

TIE: The Location Monument of this claim is approximately 34183 feet East and 19151 feet South from the NW corner of Section 8, T7S, R18E, G&SRM, Pinal County, Arizona. The claim is 1360' long x 600' wide.

Monuments are  $1-1/2" \times 1-1/2" \times 5'$  wood posts projecting at least four feet above the ground. Location monuments are generally set 50' inside the North or South endline along the center of each claim unless otherwise depicted.

J

P 3:03

IX. ARIZON

MC4361

 $\omega$ 

#### ARIZONA NOTICE OF LOCATION (LODE CLAIM)

NOTICE IS HEREBY GIVEN THAT KENNECOTT EXPLORATION COMPANY, whose mailing address is 224 North 2200 West, Salt Lake City, Utah 84116 by its undersigned officer, makes this location of the GA214 Lode Mining Claim, in Graham County, Arizona.

The general course of the claim is from the North to South, and said claim is within the:QuarterSectionTownshipRangeSE297S19ESW297S19EG&SRM, Graham County, Arizona.19E

This claim is 1340 feet in length and 600 feet in width. This Notice of Location is posted on the centerline of the claim. The claim runs from the location monument on which this notice is posted 50 feet in a northerly direction to the North end line and 1290 feet in a southerly direction to the South end line. The claim boundaries are marked by six monuments, one at each corner and one at the center of each endline. The location monument on which this notice is posted is situated within Section 29, Township 7S, Range 19E, Graham County, Arizona, G&SRM, and is approximately 33047 feet East and 19253 feet South from the NW corner of Section 8, Township 7S, Range 18E, G&SRM, Pinal County, Arizona.

The undersigned claims the ground as depicted on the map that is attached to a copy of this Notice of Location filed in the office of the County Recorder, Graham County, Arizona.

The claim has been monumented in accordance with State and Federal law. Corner, end centers and location monuments are posts,  $1-1/2^{"} \times 1-1/2^{"} \times 5'$  projecting at least 4' above the ground.

Located, dated and posted on the ground the 17th day of November, 2015.

ER

By: Erik Best, its Operating Officer

PHOEMIX, ARIZON 2015 S U w  $\bigcirc$ 

4				1		9						2	0		**	10			21		_	
GA196	GA186	GA187	GA188 GA476	GA477	GA478	GA479	GA480	GA481	GA482	GA483	GA484	GA485	GA452	GA453	GA454	GA455	GA457	GA458	GA459C	GA460	GA461	
0				1	1								•	•	•	•						+
GA204	GA486	GA487	GA488	GA489	GA490	GA491	GA492	GA517 .	GA518 .	GA519.	GA520 .		GA207	GA208	GA209	GA210	GA466	GA467	GA468	GA469	GA470	
50			-	.30		-		GA524	GA525	GA526	GA527	GA523 N GA206 W	GA212	GA213	217	GA218	219	220	21 20	-	23	t
GA263	GA528	GA529	GA530	GA531	GA532	GA533	GA534	ð •	0	S.	GA	99	GA	GA	• GA217	GA	GA219	• GA220	GA221	• GA222	• GA223	
-	G4535	GAS36	GA531	GAS38	GP239	Cree Cree	CASA,	GA229	GA230	GA231	GA232	GA214	GA215	GA216	GA233	GA234 •	GA235	GA236	GA23>	• GA238	• GA239	
0/740	GA290	GA291	GA292	GA293	GA294	GA289	GA295										GA279	GA280	GA281	GA282	GA283	
		•	•	•		•		1									-		+ + +	- 8-	- 8-	+
3	GA306	GA307	GA308	31 60EV	GA310	GA311	GA312					32					GA296	GA297	GA298	33 GA299	GA300	10000
	GA373	Gq374	Gage .	G4376 BA	CA37>	GR318	GN319	ji ji									GA320	GA321	GASPI	GA323	GA32A	

## Lode Mining Claim Map of the **GA214** Lode Claim, attached to and made a part of the Location Notice

Map Scale: 1 ''' = 2000'

The Claim is located in: Section(s) 29, T7S, R19E, G&SRM, Graham County, Arizona.

TIE: The Location Monument of this claim is approximately 33047 feet East and 19253 feet South from the NW corner of Section 8, T7S, R18E, G&SRM, Pinal County, Arizona. The claim is 1340' long x 600' wide.

Monuments are 1-1/2" x 1-1/2" x 5' wood posts projecting at least four feet above the ground. Location monuments are generally set 50' inside the North or South endline along the center of each claim unless otherwise depicted.

D

ARIZON

D 3: 04

#### ARIZONA NOTICE OF LOCATION (LODE CLAIM)

NOTICE IS HEREBY GIVEN THAT KENNECOTT EXPLORATION COMPANY, whose mailing address is 224 North 2200 West, Salt Lake City, Utah 84116 by its undersigned officer, makes this location of the GA215 Lode Mining Claim, in Graham County, Arizona.

The general course of the claim is from the North to South, and said claim is within the:QuarterSectionTownshipRangeSE297S19EG&SRM, Graham County, Arizona.

This claim is 1340 feet in length and 600 feet in width. This Notice of Location is posted on the centerline of the claim. The claim runs from the location monument on which this notice is posted 50 feet in a northerly direction to the North end line and 1290 feet in a southerly direction to the South end line. The claim boundaries are marked by six monuments, one at each corner and one at the center of each endline. The location monument on which this notice is posted is situated within Section 29, Township 7S, Range 19E, Graham County, Arizona, G&SRM, and is approximately 33620 feet East and 19250 feet South from the NW corner of Section 8, Township 7S, Range 18E, G&SRM, Pinal County, Arizona.

The undersigned claims the ground as depicted on the map that is attached to a copy of this Notice of Location filed in the office of the County Recorder, Graham County, Arizona.

The claim has been monumented in accordance with State and Federal law. Corner, end centers and location monuments are posts,  $1-1/2^{"} \times 1-1/2^{"} \times 5'$  projecting at least 4' above the ground.

Located, dated and posted on the ground the 17th day of November, 2015.

**KENNECOTT EXPLORATION COMPANY** 

EB

By: Erik Best, its Operating Officer

BLM AZ STATE OFFICE 2016 JAN 15 P 3: 04 PHOENIX, ARIZONA

	36		GA278 🔸	GA263 25	GA204	GA196 24
GA373	GA306	<ul> <li>GA290</li> </ul>		GA528	GA486	GA186
CA374	GA307	• GA291		GA529	GA487	GA187
GA375	GA308	• GA292		GA530	GA488	GA188 GA476
GA376 BI	31 BOEV	• GA293		GA531	30 GA489	GA477
GA37>	GA310	<ul> <li>GA294</li> </ul>		GA532	GA490	GA478
GR318	GA311	<ul> <li>GA289</li> </ul>	CASEO -	GA533	GA491	• GA479
GN319	GA312	<ul> <li>GA295</li> </ul>	CASE1	GA534	GA492	• GA480
ka sa ka			GA229	• GA524	GA517 - 1	• GA481
			GA230	• GA525	1	• GA482
			GA231	• GA526	1	• GA483
			GA232	• GA527	1	<ul> <li>GA484</li> </ul>
	32		GA214	GA523	29	GA485
			GA215	1		• GA452
			GA216	- GA213	<ul> <li>GA208</li> </ul>	• GA453
			GA233	🔸 GA217	<ul> <li>GA209</li> </ul>	• GA454
			GA234 -	🔸 GA218	<ul> <li>GA210</li> </ul>	• GA455
- GA320	GA296	GA279	GA235	🗝 GA219	<ul> <li>GA211</li> <li>GA466</li> </ul>	GA457
GA321	GA297	GA280	GA236	GA220	GA467	🖷 GA458
GASDI	GA298	GA281	GA23>	GA221	2 GA468	• GA459
GN323	GA299	GA282	GA238	• GA222	GA469	<ul> <li>GA460</li> </ul>
GASILA	GA300	GA283	GA239	- GA223	GA470	• GA461
	GA301	GA284	GA240	GA224	GA471	GA462

## Lode Mining Claim Map of the **GA215** Lode Claim, attached to and made a part of the Location Notice

Map Scale: 1 ''' = 2000'

The Claim is located in: Section(s) 29, T7S, R19E, G&SRM, Graham County, Arizona.

TIE: The Location Monument of this claim is approximately 33620 feet East and 19250 feet South from the NW corner of Section 8, T7S, R18E, G&SRM, Pinal County, Arizona. The claim is 1340' long x 600' wide.

Monuments are  $1-1/2" \times 1-1/2" \times 5'$  wood posts projecting at least four feet above the ground. Location monuments are generally set 50' inside the North or South endline along the center of each claim unless otherwise depicted.



#### ARIZONA NOTICE OF LOCATION (LODE CLAIM)

NOTICE IS HEREBY GIVEN THAT KENNECOTT EXPLORATION COMPANY, whose mailing address is 224 North 2200 West, Salt Lake City, Utah 84116 by its undersigned officer, makes this location of the GA216 Lode Mining Claim, in Graham County, Arizona.

The general course of the claim is from the North to South, and said claim is within the:QuarterSectionTownshipRangeSE297S19EG&SRM, Graham County, Arizona.

This claim is 1340 feet in length and 600 feet in width. This Notice of Location is posted on the centerline of the claim. The claim runs from the location monument on which this notice is posted 50 feet in a northerly direction to the North end line and 1290 feet in a southerly direction to the South end line. The claim boundaries are marked by six monuments, one at each corner and one at the center of each endline. The location monument on which this notice is posted is situated within Section 29, Township 7S, Range 19E, Graham County, Arizona, G&SRM, and is approximately 34183 feet East and 19251 feet South from the NW corner of Section 8, Township 7S, Range 18E, G&SRM, Pinal County, Arizona.

The undersigned claims the ground as depicted on the map that is attached to a copy of this Notice of Location filed in the office of the County Recorder, Graham County, Arizona.

The claim has been monumented in accordance with State and Federal law. Corner, end centers and location monuments are posts,  $1-1/2^{"} \times 1-1/2^{"} \times 5'$  projecting at least 4' above the ground.

Located, dated and posted on the ground the 17th day of November, 2015.

**KENNECOTT EXPLORATION COMPANY** 

ED

By: Erik Best, its Operating Officer



PHOENIX, ARIZON

	36		GA278 🔸	GA263	32	GA204		GA196 24
GA373	GA306	• GA290			GA528	GA486	-	GA186
Gq374	GA307	• GA291			GA529	GA487	1	GA187
GA375	GA308	• GA292			GA530	GA488	•	GA188 GA476
G4376 AA	31 60EV	<ul> <li>GA293</li> </ul>			GA531	30 GA489	6	GA477
GA37>	GA310	• GA294			GA532	GA490	8	GA478
GN318	GA311	<ul> <li>GA289</li> </ul>	G4SFO		GA533	GA491	8	GA479 4
1.1	GA312	<ul> <li>GA295</li> </ul>	CASA7		GA534	GA492	8	GA480
			GA229	•	GA524	GA517		GA481
			GA230	•	GA525	GA518 .		GA482
			GA231	•	GA526	GA519		GA483
			GA232	•	GA527	GA520 -		GA484
	32		GA214	4	GA523	N* GA521	122	GA485
			GA215	10		• GA207		• GA452
			GA218	8	GA213	<ul> <li>GA208</li> </ul>	60	• GA453
			GA233	-	GA217	<ul> <li>GA209</li> </ul>	0	• GA454
			GA234 •		GA218	<ul> <li>GA210</li> </ul>	0	• GA455
- GA320	GA296	GA279	GA235	-	GA219	<ul> <li>GA211</li> <li>GA466</li> </ul>		GA457
GASZI	GA297	GA280	GA236		GA220	GA467		GA458
GASPI	GA298	GA281	GA23>	-	GA221	2R GA468		21 6459 2
GA323	GA299	GA282	GA238	1	GA222	GA469		GA460
GN32A	GA300	GA283	GA239		GA223	GA470		GA461
•	GA301	GA284	GA240		GA224	GA471		GA462

## Lode Mining Claim Map of the **GA216** Lode Claim, attached to and made a part of the Location Notice

Map Scale: 1 ''' = 2000'

The Claim is located in: Section(s) 29, T7S, R19E, G&SRM, Graham County, Arizona.

TIE: The Location Monument of this claim is approximately 34183 feet East and 19251 feet South from the NW corner of Section 8, T7S, R18E, G&SRM, Pinal County, Arizona. The claim is 1340' long x 600' wide.

Monuments are  $1-1/2" \times 1-1/2" \times 5'$  wood posts projecting at least four feet above the ground. Location monuments are generally set 50' inside the North or South endline along the center of each claim unless otherwise depicted.



AMC

----

ω σ

0

When recorded return to: Kennecott Exploration Company 224 North 2200 West Salt Lake City, UT 84116 Attn: Land Department

#### ARIZONA NOTICE OF LOCATION (LODE CLAIM)

NOTICE IS HEREBY GIVEN THAT KENNECOTT EXPLORATION COMPANY, whose mailing address is 224 North 2200 West, Salt Lake City, Utah 84116 by its undersigned officer, makes this location of the GA217 Lode Mining Claim, in Graham County, Arizona.

The general course of the claim is from the North to South, and said claim is within the:QuarterSectionTownshipRange

NE	29	7S	<b>19E</b>
SE	29	<b>7</b> S	19E
G&SRM, Gra	aham County, A	rizona.	

This claim is 1500 feet in length and 600 feet in width. This Notice of Location is posted on the centerline of the claim. The claim runs from the location monument on which this notice is posted 1450 feet in a northerly direction to the North end line and 50 feet in a southerly direction to the South end line. The claim boundaries are marked by six monuments, one at each corner and one at the center of each endline. The location monument on which this notice is posted within Section 29, Township 7S, Range 19E, Graham County, Arizona, G&SRM, and is approximately 34760 feet East and 19242 feet South from the NW corner of Section 8, Township 7S, Range 18E, G&SRM, Pinal County, Arizona.

The undersigned claims the ground as depicted on the map that is attached to a copy of this Notice of Location filed in the office of the County Recorder, Graham County, Arizona.

The claim has been monumented in accordance with State and Federal law. Corner, end centers and location monuments are posts,  $1-1/2" \times 1-1/2" \times 5'$  projecting at least 4' above the ground.

Located, dated and posted on the ground the 17th day of November, 2015.

E R-

By: Erik Best, its Operating Officer



	36		GA	GA278 🔸	GA263	52	GA204		GA196 24
GA373	GA306	• GA290	290	G4535	GA	GA528	GA486	+	GA186
Gq374	GA307	. GA	GA291	GN536	GA	GA529	GA487	1	GA187
GA375	GA308	• GA292	292	GA537	GA	GA530	GA488	e   e	GA188 GA476
G4376 61	31 BOEV	• GA293	293	Gh538	GA	GA531 3	30 GA489	6	GA477
CA37>	GA310	• GA294	294	GN539	GA	GA532	GA490	8	GA478
GR318	GA311	<ul> <li>GA289</li> </ul>	88	Cale Constant	GA	GA533	GA491	8	GA479
Ch319	GA312	<ul> <li>GA295</li> </ul>	95	G4547	GA	GA534	GA492	1	GA480
				GA229	•	GA524	GA517	-	GA481
				GA230	•	GA525	GA518		GA482
				GA231		GA526	GA519		GA483
	i a			GA232	•	GA527	GA520 -		GA484
	32			GA214		GA523 A	N* GA521	122	GA485
				GA215	+	GA212	<ul> <li>GA207</li> </ul>	~	• GA452
				GA216	-	GA213	<ul> <li>GA208</li> </ul>	~	• GA453
				GA233	-:	GA217	• GA209	0	• GA454
				GA234 •		GA218	<ul> <li>GA210</li> </ul>	0	• GA455
- GA320	GA296	GA279	79	GA235	-	GA219	GA211 GA466	- 0	GA457
GN321	GA297	GA280	280	GA236	1	GA220	GA467		GA458
GASPI	GA298	GA281	81	GA23>		GA221 7	2R GA468		GA4597
GN323	GA299	GA282	82	GA238		GA222	GA469	0	GA460
GASILA	GA300	GA283	83	GA239		GA223	GA470	-	GA461
	GA301	GA284	84	GA240		GA224	GA471		GA462

## Lode Mining Claim Map of the **GA217** Lode Claim, attached to and made a part of the Location Notice

Map Scale: 1 ''' = 2000'

The Claim is located in: Section(s) 29, T7S, R19E, G&SRM, Graham County, Arizona.

TIE: The Location Monument of this claim is approximately 34760 feet East and 19242 feet South from the NW corner of Section 8, T7S, R18E, G&SRM, Pinal County, Arizona. The claim is 1500' long x 600' wide.

Monuments are  $1-1/2" \times 1-1/2" \times 5'$  wood posts projecting at least four feet above the ground. Location monuments are generally set 50' inside the North or South endline along the center of each claim unless otherwise depicted.

1	5	NA
	1	00
	411-10-42-0	
>	5	
017	U	ाने दे द्वाद
2	$(\mathbf{y})$	
(a.	05	SE

#### ARIZONA NOTICE OF LOCATION (LODE CLAIM)

NOTICE IS HEREBY GIVEN THAT KENNECOTT EXPLORATION COMPANY, whose mailing address is 224 North 2200 West, Salt Lake City, Utah 84116 by its undersigned officer, makes this location of the GA218 Lode Mining Claim, in Graham County, Arizona.

The general course of the claim is from the North to South, and said claim is within the:

	quarter	Jection	TOWNSHIP	Nange
×	NE	29	<b>7S</b>	19E
	SE	29	7S	19E
	G&SRM, Gra	aham County, A	rizona.	

This claim is 1500 feet in length and 600 feet in width. This Notice of Location is posted on the centerline of the claim. The claim runs from the location monument on which this notice is posted 1450 feet in a northerly direction to the North end line and 50 feet in a southerly direction to the South end line. The claim boundaries are marked by six monuments, one at each corner and one at the center of each endline. The location monument on which this notice is posted is situated within Section 29, Township 7S, Range 19E, Graham County, Arizona, G&SRM, and is approximately 35328 feet East and 19255 feet South from the NW corner of Section 8, Township 7S, Range 18E, G&SRM, Pinal County, Arizona.

The undersigned claims the ground as depicted on the map that is attached to a copy of this Notice of Location filed in the office of the County Recorder, Graham County, Arizona.

The claim has been monumented in accordance with State and Federal law. Corner, end centers and location monuments are posts,  $1-1/2'' \times 1-1/2'' \times 5'$  projecting at least 4' above the ground.

Located, dated and posted on the ground the 14th day of November, 2015.

**KENNECOTT EXPLORATION COMPANY** 

E B.-

By: Erik Best, its Operating Officer

BLMAZSTATEOFFICE 2016 JAN 15 P 3: 04

HOENIX, ARIZON

	36		GA	1.1	GA263	3 25	GA204		GA196	24
GA3 <sub>73</sub>	GA306	ڻ •	GA290	G4535	GA!	GA528	GA486	1	GA186	
CH374	GA307	ڻ •	GA291	GA536	GA	GA529	GA487	-	GA187	
GA375	GA308	ڻ •	GA292	GASST	GA530	530	GA488	•	GA188 GA476	
GA376 PD	31 60EV	ڻ •	GA293	Gh538	GA531	•	30 GA489	83	GA477	-
Gazz>	GA310	ڻ •	GA294	GN539	GA532	532	GA490	8	GA478	
GN318	GA311	GA GA	GA289	Sol Color	GA533	533	GA491	8	GA479	19
ers19	GA312	• GA	GA295	GASA7	GA534	534	GA492	1	GA480	
				GA229		GA524	GA517		GA481	
				GA230	•	GA525	GA518	•	GA482	
				GA231		GA526	GA519 .	•	GA483	
				GA232		GA527	GA520 .		GA484	
	32			GA214	- al-	GA523 GA206	GA523 No GA GA205 CO GA205	GA521	GA485	2
				GA215	+	GA212	<ul> <li>GA207</li> </ul>	22	• GA452	
				GA216	1	GA213	<ul> <li>GA208</li> </ul>	8	<ul> <li>GA453</li> </ul>	
				GA233		GA217	<ul> <li>GA209</li> </ul>	6	<ul> <li>GA454</li> </ul>	
				GA234 •		GA218	<ul> <li>GA210</li> </ul>	0	• GA455	
- GA320	GA296	9	GA279	- GA235		GA219	GA466	- 10	GA457	
GA321	GA297	0	GA280	GA236		GA220	GA467	1	GA458	
GN322	GA298	Ċ	GA281	GA23>		GA221	2R GA468	80	GA459	21
GN323	GA299	Ö	GA282	GA238		GA222	GA469	6	• GA460	
GA32A	GA300	Ö	GA283	GA239		GA223	GA470	0	GA461	
•	GA301	0	GA284	GA240	0	GA224	GA471	-	GA462	

## Lode Mining Claim Map of the **GA218** Lode Claim, attached to and made a part of the Location Notice

Map Scale: 1 ''' = 2000'

The Claim is located in: Section(s) 29, T7S, R19E, G&SRM, Graham County, Arizona.

TIE: The Location Monument of this claim is approximately 35328 feet East and 19255 feet South from the NW corner of Section 8, T7S, R18E, G&SRM, Pinal County, Arizona. The claim is 1500' long x 600' wide.

Monuments are  $1-1/2" \times 1-1/2" \times 5'$  wood posts projecting at least four feet above the ground. Location monuments are generally set 50' inside the North or South endline along the center of each claim unless otherwise depicted.

0

5 P 3: 04

U

When recorded return to: Kennecott Exploration Company 224 North 2200 West Salt Lake City, UT 84116 Attn: Land Department

#### ARIZONA NOTICE OF LOCATION (LODE CLAIM)

NOTICE IS HEREBY GIVEN THAT KENNECOTT EXPLORATION COMPANY, whose mailing address is 224 North 2200 West, Salt Lake City, Utah 84116 by its undersigned officer, makes this location of the GA219 Lode Mining Claim, in Graham County, Arizona.

The general course of the claim is from the North to South, and said claim is within the:

Quarter	Section	<u>Township</u>	Range
SW	28	<b>7S</b>	19E
NW	28	<b>7S</b>	19E
NE	29	<b>7S</b>	19E
SE	29	75	19E
COCDMA C	naham County A	vizone	

G&SRM, Graham County, Arizona.

This claim is 1500 feet in length and 600 feet in width. This Notice of Location is posted on the centerline of the claim. The claim runs from the location monument on which this notice is posted 1450 feet in a northerly direction to the North end line and 50 feet in a southerly direction to the South end line. The claim boundaries are marked by six monuments, one at each corner and one at the center of each endline. The location monument on which this notice is posted within Section 28, Township 75, Range 19E, Graham County, Arizona, G&SRM, and is approximately 35895 feet East and 19255 feet South from the NW corner of Section 8, Township 7S, Range 18E, G&SRM, Pinal County, Arizona.

The undersigned claims the ground as depicted on the map that is attached to a copy of this Notice of Location filed in the office of the County Recorder, Graham County, Arizona.

The claim has been monumented in accordance with State and Federal law. Corner, end centers and location monuments are posts,  $1-1/2^{"} \times 1-1/2^{"} \times 5^{'}$  projecting at least 4' above the ground.

Located, dated and posted on the ground the 14th day of November, 2015.

EIS

By: Erik Best, its Operating Officer

	36	1	GA	GA278 🔸	GA263	25	GA204		GA196 24
GA373	GA306		GA290	G4635	GA528	28	GA486	+	GA186
Gagra.	GA307		GA291	GR536	GA529	29 .	GA487	1	GA187
GA375	GA308		GA292	GASST	GA530	30	GA488		GA188 GA476
G4376 4309	31 60EA	•	GA293	GR538	GA531	1	30 GA489	8	GA477
Gast>	GA310		GA294	GR539	GA532	32	GA490		GA478
GN3NB	GA311	•	GA289	Cores Cores	GA533	33	GA491	8	GA479
GN319	GA312		GA295	Calsey.	GA534	2	GA492	1	GA480
				GA229		GA524	GA517		GA481
				GA230		GA525	GA518 .		GA482
				GA231	•	GA526	GA519		GA483
				GA232	•	GA527	GA520		GA484
	32			GA214		GA523	N* GA521	122	GA485
				GA215	-	GA212	<ul> <li>GA207</li> </ul>	~	• GA452
				GA216		GA213	<ul> <li>GA208</li> </ul>	80	• GA453
				GA233	0 -	GA217	<ul> <li>GA209</li> </ul>	0	• GA454
				GA234 •	0	GA218	<ul> <li>GA210</li> </ul>	0	• GA455
GA320	GA296	-	GA279	GA235	9	GA219	GA211 GA466	- 0	GA457
GN321	GA297	-1-	GA280	GA236	0 1	GA220	GA467	~	GA458
GN322	GA298		GA281	GA23>		GA221	2R GA468	00	GA4597
GA323	GA299	-1-	GA282	GA238	ູ ເ	GA222	GA469	0	GA460
GN324	GA300		GA283	GA239	U I	GA223	GA470	0	GA461
	GA301	-	GA284	GA240	U	GA224	GA471		GA462


Lode Mining Claim Map of the **GA219** Lode Claim, attached to and made a part of the Location Notice

Map Scale: 1 ''' = 2000'

The Claim is located in: Section(s) 28, 29, T7S, R19E, G&SRM, Graham County, Arizona.

TIE: The Location Monument of this claim is approximately 35895 feet East and 19255 feet South from the NW corner of Section 8, T7S, R18E, G&SRM, Pinal County, Arizona. The claim is 1500' long x 600' wide.

Monuments are  $1-1/2" \ge 1-1/2" \ge 50'$  inside the North or South endline along the center of each claim unless otherwise depicted.



#### ARIZONA NOTICE OF LOCATION (LODE CLAIM)

NOTICE IS HEREBY GIVEN THAT KENNECOTT EXPLORATION COMPANY, whose mailing address is 224 North 2200 West, Salt Lake City, Utah 84116 by its undersigned officer, makes this location of the GA220 Lode Mining Claim, in Graham County, Arizona.

The general course of the claim is from the North to South, and said claim is within the:

Quarter	Section	Township	Range
SW	28	<b>7S</b>	19E
NW	28	<b>7S</b>	19E
G&SRM, Gr	aham County, A	rizona.	

This claim is 1500 feet in length and 600 feet in width. This Notice of Location is posted on the centerline of the claim. The claim runs from the location monument on which this notice is posted 1450 feet in a northerly direction to the North end line and 50 feet in a southerly direction to the South end line. The claim boundaries are marked by six monuments, one at each corner and one at the center of each endline. The location monument on which this notice is posted is situated within Section 28, Township 75, Range 19E, Graham County, Arizona, G&SRM, and is approximately 36463 feet East and 19255 feet South from the NW corner of Section 8, Township 7S, Range 18E, G&SRM, Pinal County, Arizona.

The undersigned claims the ground as depicted on the map that is attached to a copy of this Notice of Location filed in the office of the County Recorder, Graham County, Arizona.

The claim has been monumented in accordance with State and Federal law. Corner, end centers and location monuments are posts,  $1-1/2" \times 1-1/2" \times 5'$  projecting at least 4' above the ground.

Located, dated and posted on the ground the 14th day of November, 2015.

#### **KENNECOTT EXPLORATION COMPANY**

By: Erik Best, its Operating Officer

BLMAZSTATE OFFICE

HOENIX, ARIZON

	36		GA	GA278 🔶	GA	GA263 45	GA204	+	GA196 24
GA373	GA306		GA290	G4535	Ø	GA528	GA486	1	GA186
Gq374	GA307	•	GA291	GN536	0	GA529	GA487	1	GA187
GA375	S		GA292	GA537	G	GA530	GA488	•	GA188 GA476
G4376 04309	31 8000	•	GA293	GA538	G	GA531	30 GA489	6	GA477
CA37>	GA310		GA294	GN539	U U	GA532	GA490	1	GA478
GN318	GA311		GA289	Col Calo	G	GA533	GA491	8	GA479
ensile	GA312		GA295	Calsa,	U.	GA534	GA492	1	GA480
				GA229	•	GA524	GAS17 .	-	GA481
				GA230	•	GA525	GA518 .		GA482
				GA231	•	GA526	GA519		GA483
				GA232	•	GA527	GA520		GA484
	32			GA214		GA523 GA206	N* GA521	A521	GA485
				GA215	-1	GA212	<ul> <li>GA207</li> </ul>	2	• GA452
				GA216	-	GA213	<ul> <li>GA208</li> </ul>	8	<ul> <li>GA453</li> </ul>
				GA233	1	GA217	<ul> <li>GA209</li> </ul>	0	• GA454
				GA234 •	1	GA218	<ul> <li>GA210</li> </ul>	0	• GA455
- GA320	GA296	-	GA279	GA235	8	GA219	<ul> <li>GA466</li> </ul>	- 0	GA457
GN321	GA297		GA280	GA236	- 8	GA220	GA467	~	GA458
GASPI	GA298	-	GA281	GA23>	4	GA221	7P GA468	0	GA4597
GN323	GA299		GA282	GA238	-	GA222	GA469	0	GA460
GN32A	GA300	-1-	GA283	GA239	-	GA223	GA470	0	GA461
•	GA301	-	GA284	GA240	$\vdash$	C 4 2 2 4	CA71	1.	0 4 400

Lode Mining Claim Map of the **GA220** Lode Claim, attached to and made a part of the Location Notice

Map Scale: 1 ''' = 2000'

The Claim is located in: Section(s) 28, T7S, R19E, G&SRM, Graham County, Arizona.

TIE: The Location Monument of this claim is approximately 36463 feet East and 19255 feet South from the NW corner of Section 8, T7S, R18E, G&SRM, Pinal County, Arizona. The claim is 1500' long x 600' wide.

Monuments are  $1-1/2'' \ge 1-1/2'' \ge 5''$  wood posts projecting at least four feet above the ground. Location monuments are generally set 50' inside the North or South endline along the center of each claim unless otherwise depicted.

2015 JAN 15 P 3: 05

#### ARIZONA NOTICE OF LOCATION (LODE CLAIM)

NOTICE IS HEREBY GIVEN THAT KENNECOTT EXPLORATION COMPANY, whose mailing address is 224 North 2200 West, Salt Lake City, Utah 84116 by its undersigned officer, makes this location of the GA221 Lode Mining Claim, in Graham County, Arizona.

The general course of the claim is from the North to South, and said claim is within the:QuarterSectionTownshipRangeSW287S19ENW287S19EG&SRM, Graham County, Arizona.19E

This claim is 1500 feet in length and 600 feet in width. This Notice of Location is posted on the centerline of the claim. The claim runs from the location monument on which this notice is posted 1450 feet in a northerly direction to the North end line and 50 feet in a southerly direction to the South end line. The claim boundaries are marked by six monuments, one at each corner and one at the center of each endline. The location monument on which this notice is posted within Section 28, Township 7S, Range 19E, Graham County, Arizona, G&SRM, and is approximately 37030 feet East and 19255 feet South from the NW corner of Section 8, Township 7S, Range 18E, G&SRM, Pinal County, Arizona. Witness Post for SE Corner is 240' NW.

The undersigned claims the ground as depicted on the map that is attached to a copy of this Notice of Location filed in the office of the County Recorder, Graham County, Arizona.

The claim has been monumented in accordance with State and Federal law. Corner, end centers and location monuments are posts,  $1-1/2^{"} \times 1-1/2^{"} \times 5^{'}$  projecting at least 4' above the ground.

Located, dated and posted on the ground the 14th day of November, 2015.

#### **KENNECOTT EXPLORATION COMPANY**

EI

By: Erik Best, its Operating Officer

S

JOENIX, ARIZON

	36		GA		GA263 25	GA204	GA	GA196 24
GA373	GA306		GA290	G4535	GA528	GA486	-	GA186
Gq314	GA307		GA291	Gh536	GA529	GA487		GA187
Gazza .	GA308		GA292	GASSI	GA530	GA488	•	GA188 GA476
G4376 4309	31 800	•	GA293	Gk538	GA531	30 GA489		GA477
Gazz -	GA310		GA294	GN539	GA532	GA490		GA478
GN318	GA311	•	GA289	Cal Selo	GA533	GA491		GA479 4
	GA312		GA295	CASe,	GA534	GA492		GA480
				GA229	• GA524	GAS17 .		GA481
				GA230	• GA525	GA518		GA482
				GA231	- GA526	GA519		GA483
				GA232	GA527	GA520 .		GA484
	32			GA214	GA523	N* GA521		GA485
				GA215	- GA212	<ul> <li>GA207</li> </ul>	•	GA452
				GA216	• GA213	<ul> <li>GA208</li> </ul>	•	GA453
				• GA233	• GA217	<ul> <li>GA209</li> </ul>	•	GA454
				GA234 -	• GA218	<ul> <li>GA210</li> </ul>	•	GA455
- GA320	GA 296		GA279	• GA235	• GA219	<ul> <li>GA466</li> </ul>	- *	GA457
GASZI	GA297		GA280	GA236	• GA220	GA467	-8-	GA458
GASPI	GA298		GA281	GA23>	GA221	OR GA468		GA459
GN323	GA299		GA282	GA238	• GA222	GA469	1	GA460
GN324	GA300		GA283	GA239	• GA223	GA470	- 8-	GA461
•	GA301	_	GA284	GA240	GA224	GA471	-	GA462

### Lode Mining Claim Map of the **GA221** Lode Claim, attached to and made a part of the Location Notice

Map Scale: 1 ''' = 2000'

The Claim is located in: Section(s) 28, T7S, R19E, G&SRM, Graham County, Arizona.

TIE: The Location Monument of this claim is approximately 37030 feet East and 19255 feet South from the NW corner of Section 8, T7S, R18E, G&SRM, Pinal County, Arizona. Witness Post for SE Corner is 240' NW. The claim is 1500' long x 600' wide.

Monuments are 1-1/2" x 1-1/2" x 5' wood posts projecting at least four feet above the ground. Bocation monuments are generally set 50' inside the North or South endline along the center of each claim unless otherwise depicted.

CD

65

л П

 $\bigcirc$ 

D

MC436192

When recorded return to: Kennecott Exploration Company 224 North 2200 West Salt Lake City, UT 84116 Attn: Land Department

### ARIZONA NOTICE OF LOCATION (LODE CLAIM)

NOTICE IS HEREBY GIVEN THAT KENNECOTT EXPLORATION COMPANY, whose mailing address is 224 North 2200 West, Salt Lake City, Utah 84116 by its undersigned officer, makes this location of the GA222 Lode Mining Claim, in Graham County, Arizona.

The general course of the claim is from the North to South, and said claim is within the:QuarterSectionTownshipRangeSW287S19ENW287S19EG&SRM, Graham County, Arizona.SRMSRM

This claim is 1500 feet in length and 600 feet in width. This Notice of Location is posted on the centerline of the claim. The claim runs from the location monument on which this notice is posted 1450 feet in a northerly direction to the North end line and 50 feet in a southerly direction to the South end line. The claim boundaries are marked by six monuments, one at each corner and one at the center of each endline. The location monument on which this notice is posted is situated within Section 28, Township 7S, Range 19E, Graham County, Arizona, G&SRM, and is approximately 37598 feet East and 19255 feet South from the NW corner of Section 8, Township 7S, Range 18E, G&SRM, Pinal County, Arizona. Witness Post for SW Corner is 240' NW.

The undersigned claims the ground as depicted on the map that is attached to a copy of this Notice of Location filed in the office of the County Recorder, Graham County, Arizona.

The claim has been monumented in accordance with State and Federal law. Corner, end centers and location monuments are posts,  $1-1/2'' \times 1-1/2'' \times 5'$  projecting at least 4' above the ground.

Located, dated and posted on the ground the 14th day of November, 2015.

#### **KENNECOTT EXPLORATION COMPANY**

EDE

By: Erik Best, its Operating Officer

on U

DENIX, ARIZO

	36		GA		GA263	22	GA204	-	GA196 24
GA373	GA306		GA290	G4535	GA528	28	GA486	-	GA186
Gq374	GA307		GA291	GN536	GA529	29	GA487	1	GA187
GA375	2		GA292	GN537	GA530	30	GA488	• • •	GA188 GA476
G4376 @A309	31 8054	•	GA293	GR538	GA531		30 GA489	6	GA477
Gqu37>	GA310	•	GA294	GN539	GA532	32	GA490	8	GA478
GRANS	GA311	•	GA289	G4540	GA533	33	GA491	- 1	GA479
erero -	GA312		GA295	GASA,	GA534	2	GA492	-	GA480
				GA229		GA524	GA517 -	-	GA481
				GA230		GA525	GA518 .		GA482
				GA231	•	GA526	GA519		GA483
				GA232	•	GA527	GA520 -		GA484
	32			GA214		GA523 P	R GA205	GA521	GA485
				GA215	8	GA212	<ul> <li>GA207</li> </ul>	N	• GA452
				GA216		GA213	<ul> <li>GA208</li> </ul>	80	<ul> <li>GA453</li> </ul>
				GA233	0	GA217	<ul> <li>GA209</li> </ul>	0	• GA454
				GA234 •	0	GA218	<ul> <li>GA210</li> </ul>	0	• GA455
GA320	GA 296	-	GA279	GA235	0	GA219	<ul> <li>GA211</li> <li>GA466</li> </ul>		GA457
GAST	GA297	-1-	GA280	GA236	0	GA220	GA467	N	GA458
GASPI	GA298		GA281	GA23>	-	GA221	7B GA468		GA459
GA323	GA299		GA282	GA238	0	GA222	GA469	0	GA460
GA32A	GA300		GA283	GA239	0 I	GA223	GA470		GA461
	GA301	-	GA284	GA240	C	C A 2 2 A	CA171	t.	CALCO ACC

# Lode Mining Claim Map of the **GA222** Lode Claim, attached to and made a part of the Location Notice

Map Scale: 1 ''' = 2000'

The Claim is located in: Section(s) 28, T7S, R19E, G&SRM, Graham County, Arizona.

TIE: The Location Monument of this claim is approximately 37598 feet East and 19255 feet South from the NW corner of Section 8, T7S, R18E, G&SRM, Pinal County, Arizona. Witness Post for SW Corner is 240' NW. The claim is 1500' long x 600' wide.

Monuments are  $1-1/2" \times 1-1/2" \times 5'$  wood posts projecting at least four feet above the ground. Location monuments are generally set 50' inside the North or South endline along the center of each claim unless otherwise depicted.

VIA 12 D 3: 02

When recorded return to: Kennecott Exploration Company 224 North 2200 West Salt Lake City, UT 84116 Attn: Land Department

#### ARIZONA NOTICE OF LOCATION (LODE CLAIM)

NOTICE IS HEREBY GIVEN THAT KENNECOTT EXPLORATION COMPANY, whose mailing address is 224 North 2200 West, Salt Lake City, Utah 84116 by its undersigned officer, makes this location of the GA223 Lode Mining Claim, in Graham County, Arizona.

The general course of the claim is from the North to South, and said claim is within the:QuarterSectionTownshipRangeSW287S19ENW287S19EG&SRM, Graham County, Arizona.SW19E

This claim is 1500 feet in length and 600 feet in width. This Notice of Location is posted on the centerline of the claim. The claim runs from the location monument on which this notice is posted 1450 feet in a northerly direction to the North end line and 50 feet in a southerly direction to the South end line. The claim boundaries are marked by six monuments, one at each corner and one at the center of each endline. The location monument on which this notice is posted is situated within Section 28, Township 7S, Range 19E, Graham County, Arizona, G&SRM, and is approximately 38165 feet East and 19255 feet South from the NW corner of Section 8, Township 7S, Range 18E, G&SRM, Pinal County, Arizona.

The undersigned claims the ground as depicted on the map that is attached to a copy of this Notice of Location filed in the office of the County Recorder, Graham County, Arizona.

The claim has been monumented in accordance with State and Federal law. Corner, end centers and location monuments are posts,  $1-1/2^{"} \times 1-1/2^{"} \times 5'$  projecting at least 4' above the ground.

Located, dated and posted on the ground the 14th day of November, 2015.

By: Erik Best, its Operating Officer

	36		GA		GA263	33 25	GA204	-	GA.	GA196 24
GA373	GA306		GA290	GA535	GA	GA528	GA486	86	G	GA186
CA374	GA307		GA291	GP236	GA	GA529	GA487	87	0	GA187
GA375	GA308		GA292	GASST	GA	GA530	GA488	8	00	GA188 GA476
G4376 4309	31 <sup>8309</sup>	•	GA293	GA538	GA	GA531	30 <sub>G</sub>	GA489	G	GA477
Gq31>	GA310		GA294	GP239	GA	GA532	GA490	80	G	GA478
GROND	GA311	•	GA289	Cale in Cale	GA	GA533	GA491	91	Ū	GA479 6
GR319	GA312		GA295	CASA,	GA	GA534	GA492	92	Ű	GA480
				GA229		GA524	1	GAS17	Ū	GA481
				GA230	•	GA525	1	GA518	G	GA482
				GA231	•	GA526	1	- GA519	Ū	GA483
				GA232	•	GA527	10	· GA520	G	GA484
	32			GA214	<b>-</b>	GA523 GA206	29	R GA521		GA485
				GA215	8	GA212	0 •	GA207		GA452
				GA216	1	GA213	Ŭ	GA208		GA453
				GA233		GA217	0 •	GA209		GA454.
				GA234 •		GA218	Ŭ	GA210		GA455
- GA320	GA296	-	GA279	GA235		GA219	00	GA211 GA466		GA457
GASZI	GA297	- :	GA280	GA236		GA220	Ö	GA467		GA458
GA322	GA298	-	GA281	GA23>		GA221	2 C	GA468		GA459C
GAS23	GA299		GA282	GA238		GA222	1	GA469		GA460
GA32A	GA300	-	GA283	GA239		GA223	ð	GA470 •		GA461
	GA301		GA284	GA240	L.	GA224	3	GA471		GA462

### Lode Mining Claim Map of the **GA223** Lode Claim, attached to and made a part of the Location Notice

Map Scale: 1 ''' = 2000'

The Claim is located in: Section(s) 28, T7S, R19E, G&SRM, Graham County, Arizona.

TIE: The Location Monument of this claim is approximately 38165 feet East and 19255 feet South from the NW corner of Section 8, T7S, R18E, G&SRM, Pinal County, Arizona. The claim is 1500' long x 600' wide.

Monuments are  $1-1/2'' \ge 1-1/2'' \ge 5''$  wood posts projecting at least four feet above the ground. Location monuments are generally set 50' inside the North or South endline along the center of each claim unless otherwise depicted.



AMC436194

When recorded return to: Kennecott Exploration Company 224 North 2200 West Salt Lake City, UT 84116 Attn: Land Department

#### ARIZONA NOTICE OF LOCATION (LODE CLAIM)

NOTICE IS HEREBY GIVEN THAT KENNECOTT EXPLORATION COMPANY, whose mailing address is 224 North 2200 West, Salt Lake City, Utah 84116 by its undersigned officer, makes this location of the GA224 Lode Mining Claim, in Graham County, Arizona.

The general course of the claim is from the North to South, and said claim is within the:QuarterSectionTownshipRangeNE287S19ESE287S19EG&SRM, Graham County, Arizona.19E

This claim is 1500 feet in length and 600 feet in width. This Notice of Location is posted on the centerline of the claim. The claim runs from the location monument on which this notice is posted 1450 feet in a northerly direction to the North end line and 50 feet in a southerly direction to the South end line. The claim boundaries are marked by six monuments, one at each corner and one at the center of each endline. The location monument on which this notice is posted within Section 28, Township 7S, Range 19E, Graham County, Arizona, G&SRM, and is approximately 38733 feet East and 19255 feet South from the NW corner of Section 8, Township 7S, Range 18E, G&SRM, Pinal County, Arizona.

The undersigned claims the ground as depicted on the map that is attached to a copy of this Notice of Location filed in the office of the County Recorder, Graham County, Arizona.

The claim has been monumented in accordance with State and Federal law. Corner, end centers and location monuments are posts,  $1-1/2^{"} \times 1-1/2^{"} \times 5'$  projecting at least 4' above the ground.

Located, dated and posted on the ground the 14th day of November, 2015.

ER

By: Erik Best, its Operating Officer

49 (1)

# Lode Mining Claim Map of the **GA224** Lode Claim, attached to and made a part of the Location Notice

* 3 3 1 3 2 3 3 3 3 3 3 3 3 3 3 3 3 3 3 3	46 <sup>0</sup> 46 <sup>1</sup>	468 469	A10 A11	A12 A13	GATA AT	2	-
GA232 GA527 000 GA214 GA523 000 GA215 GA523 000 GA215 GA212 000 GA216 00 GA212 000 GA216 00 GA213 000 CS289 00 GA213 000 CS289 00 GA218 000	96236 - GA219 C	GA23> GA221 GA221 G	42 422¥9 464240	97289 - GA2412 97279 - GA241	<ul> <li>GA227</li> <li>GA228</li> </ul>		27
	GA279 GA280	GA281 GA282	GA283 GA284	GA285 GA286	GA287 GA288		
	982 597	860 660	(300 • GA301•	03 <b>8</b>	50 5 5 5		
32	- GA296 GA297	GA298 GA299 GA299	C C C C C C C C C C C C C C C C C C C	GA302 GA303	GA304 GA305		34
	126A3 GA320	GA322 GA323	GA324 GA325	GA326 GA327	GA328 GA329		
	GA338	GA331	Crap.	64.33	6433>		
5				4			3
		Map	Scale: 1 ""	= 2000'	A		

The Claim is located in: Section(s) 28, T7S, R19E, G&SRM, Graham County, Arizona.

TIE: The Location Monument of this claim is approximately 38733 feet East and 19255 feet South from the NW corner of Section 8, T7S, R18E, G&SRM, Pinal County, Arizona. The claim is 1500' long x 600' wide.

Monuments are  $1-1/2" \times 1-1/2" \times 5'$  wood posts projecting at least four feet above the ground. Location monuments are generally set 50' inside the North or South endline along the center of each claim unless otherwise depicted.

BIWAZSTANEOFFICE

When recorded return to: Kennecott Exploration Company 224 North 2200 West Salt Lake City, UT 84116 Attn: Land Department

#### ARIZONA NOTICE OF LOCATION (LODE CLAIM)

NOTICE IS HEREBY GIVEN THAT KENNECOTT EXPLORATION COMPANY, whose mailing address is 224 North 2200 West, Salt Lake City, Utah 84116 by its undersigned officer, makes this location of the GA225 Lode Mining Claim, in Graham County, Arizona.

The general course of the claim is from the North to South, and said claim is within the:QuarterSectionTownshipRangeNE287S19ESE287S19EG&SRM, Graham County, Arizona.SE19E

This claim is 1500 feet in length and 600 feet in width. This Notice of Location is posted on the centerline of the claim. The claim runs from the location monument on which this notice is posted 1450 feet in a northerly direction to the North end line and 50 feet in a southerly direction to the South end line. The claim boundaries are marked by six monuments, one at each corner and one at the center of each endline. The location monument on which this notice is posted within Section 28, Township 75, Range 19E, Graham County, Arizona, G&SRM, and is approximately 39301 feet East and 19255 feet South from the NW corner of Section 8, Township 7S, Range 18E, G&SRM, Pinal County, Arizona.

The undersigned claims the ground as depicted on the map that is attached to a copy of this Notice of Location filed in the office of the County Recorder, Graham County, Arizona.

The claim has been monumented in accordance with State and Federal law. Corner, end centers and location monuments are posts,  $1-1/2^{"} \times 1-1/2^{"} \times 5'$  projecting at least 4' above the ground.

Located, dated and posted on the ground the 14th day of November, 2015.

**KENNECOTT EXPLORATION COMPANY** 

EBE

By: Erik Best, its Operating Officer

(n

U W

#### 20 472 200 209 60 168 471 A14 161 69 10 AL 13 GA223 66A213 GA523 GA206 Q 0 GA212 GA527 GA217 GA218 58224 GA224 GA220 GA219 GA221 GA222 GA226 GA227 GA228 GA225 27 GA23> GA215 GA216 GA232 GA214 GA236 GA233 GA239 GA234 GA235 GA238 GA241 GA242 GA243 GA244 GA240 GA280 GA279 GA281 GA282 GA283 GA285 GA284 GA286 GA288 GA287 GA301+ -C GA300 GA299 GA302 GA298 GA303 GA296 GA297 GA304 GA305 32 34 GA320 GA322 GA323 GA324 GA326 GA328 GA325 GA329 GA327 GA321 GA338 G4332 Gailer 1 GA339 GA330 GA331 Galler . GR333 Galle 1 Gadder) 5 3 4

Lode Mining Claim Map of the **GA225** Lode Claim, attached to and made a part of the Location Notice

Map Scale: 1 ''' = 2000'

The Claim is located in: Section(s) 28, T7S, R19E, G&SRM, Graham County, Arizona.

TIE: The Location Monument of this claim is approximately 39301 feet East and 19255 feet South from the NW corner of Section 8, T7S, R18E, G&SRM, Pinal County, Arizona. The claim is 1500' long x 600' wide.

Monuments are  $1-1/2" \times 1-1/2" \times 5'$  wood posts projecting at least four feet above the ground. Location monuments are generally set 50' inside the North or South endline along the center of each claim unless otherwise depicted.

PHOSNIX, ARIZONA

in

When recorded return to: Kennecott Exploration Company 224 North 2200 West Salt Lake City, UT 84116 Attn: Land Department

### ARIZONA NOTICE OF LOCATION (LODE CLAIM)

NOTICE IS HEREBY GIVEN THAT KENNECOTT EXPLORATION COMPANY, whose mailing address is 224 North 2200 West, Salt Lake City, Utah 84116 by its undersigned officer, makes this location of the GA226 Lode Mining Claim, in Graham County, Arizona.

The general course of the claim is from the North to South, and said claim is within the:QuarterSectionTownshipRangeNE287S19ESE287S19EG&SRM, Graham County, Arizona.Section19E

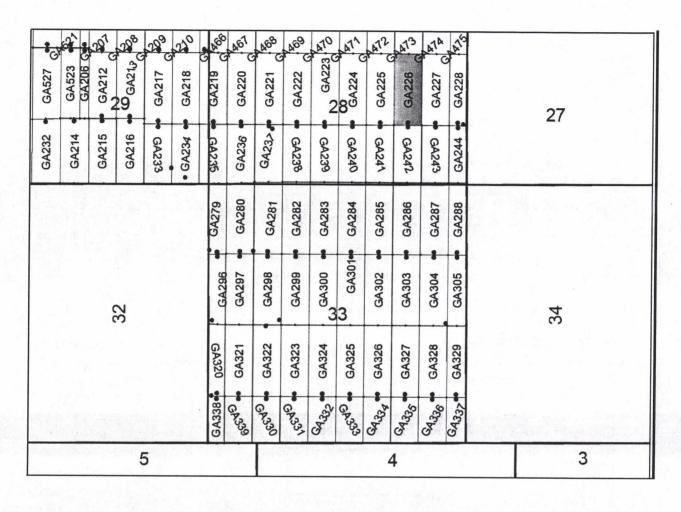
This claim is 1500 feet in length and 600 feet in width. This Notice of Location is posted on the centerline of the claim. The claim runs from the location monument on which this notice is posted 1450 feet in a northerly direction to the North end line and 50 feet in a southerly direction to the South end line. The claim boundaries are marked by six monuments, one at each corner and one at the center of each endline. The location monument on which this notice is posted within Section 28, Township 7S, Range 19E, Graham County, Arizona, G&SRM, and is approximately 39868 feet East and 19255 feet South from the NW corner of Section 8, Township 7S, Range 18E, G&SRM, Pinal County, Arizona.

The undersigned claims the ground as depicted on the map that is attached to a copy of this Notice of Location filed in the office of the County Recorder, Graham County, Arizona.

The claim has been monumented in accordance with State and Federal law. Corner, end centers and location monuments are posts,  $1-1/2" \times 1-1/2" \times 5'$  projecting at least 4' above the ground.

Located, dated and posted on the ground the 14th day of November, 2015.

By: Erik Best, its Operating Officer



# Lode Mining Claim Map of the **GA226** Lode Claim, attached to and made a part of the Location Notice

Map Scale: 1 ''' = 2000'

The Claim is located in: Section(s) 28, T7S, R19E, G&SRM, Graham County, Arizona.

TIE: The Location Monument of this claim is approximately 39868 feet East and 19255 feet South from the NW corner of Section 8, T7S, R18E, G&SRM, Pinal County, Arizona. The claim is 1500' long x 600' wide.

Monuments are  $1-1/2" \times 1-1/2" \times 5'$  wood posts projecting at least four feet above the ground. Location monuments are generally set 50' inside the North or South endline along the center of each claim unless otherwise depicted.

Ŵ

4

When recorded return to: Kennecott Exploration Company 224 North 2200 West Salt Lake City, UT 84116 Attn: Land Department

#### ARIZONA NOTICE OF LOCATION (LODE CLAIM)

NOTICE IS HEREBY GIVEN THAT KENNECOTT EXPLORATION COMPANY, whose mailing address is 224 North 2200 West, Salt Lake City, Utah 84116 by its undersigned officer, makes this location of the GA227 Lode Mining Claim, in Graham County, Arizona.

The general course of the claim is from the North to South, and said claim is within the:QuarterSectionTownshipRangeNE287S19ESE287S19EG&SRM, Graham County, Arizona.SE19E

This claim is 1500 feet in length and 600 feet in width. This Notice of Location is posted on the centerline of the claim. The claim runs from the location monument on which this notice is posted 1450 feet in a northerly direction to the North end line and 50 feet in a southerly direction to the South end line. The claim boundaries are marked by six monuments, one at each corner and one at the center of each endline. The location monument on which this notice is posted within Section 28, Township 75, Range 19E, Graham County, Arizona, G&SRM, and is approximately 40436 feet East and 19255 feet South from the NW corner of Section 8, Township 7S, Range 18E, G&SRM, Pinal County, Arizona.

The undersigned claims the ground as depicted on the map that is attached to a copy of this Notice of Location filed in the office of the County Recorder, Graham County, Arizona.

The claim has been monumented in accordance with State and Federal law. Corner, end centers and location monuments are posts,  $1-1/2^{"} \times 1-1/2^{"} \times 5'$  projecting at least 4' above the ground.

Located, dated and posted on the ground the 14th day of November, 2015.

By: Erik Best, its Operating Officer

#### 461 A68 A10 60 0 12 \$13 169 10 GA523 GA206 Q 6213, 6A213, GA223 GA212 GA527 GA218 5824 GA224 GA217 GA220 GA222 GA219 GA221 GA225 GA226 GA228 GA227 27 GA23> GA214 GA215 GA216 GA232 GA233 • GA234 GA236 GA238 GA239 GA243 GA244 GA240 GA241 GA235 GA247 GA279 GA280 GA281 GA282 GA283 GA284 GA285 GA286 GA288 GA287 GA301= CC GA300 GA298 GA299 GA302 GA303 GA296 GA297 GA304 GA305 32 34 GA320 GA326 GA329 GA321 GA322 GA323 GA324 GA325 GA328 GA327 GA338 GA339 Gauge . GA333 GA334 GA335 Gaile, GA330 GA331 G4332 5 3 4

Lode Mining Claim Map of the **GA227** Lode Claim, attached to and made a part of the Location Notice

Map Scale: 1 ''' = 2000'

The Claim is located in: Section(s) 28, T7S, R19E, G&SRM, Graham County, Arizona.

TIE: The Location Monument of this claim is approximately 40436 feet East and 19255 feet South from the NW corner of Section 8, T7S, R18E, G&SRM, Pinal County, Arizona. The claim is 1500' long x 600' wide.

Monuments are  $1-1/2'' \ge 1-1/2'' \ge 5''$  wood posts projecting at least four feet above the ground. Location monuments are generally set 50' inside the North or South endline along the center of each claim unless otherwise depicted.

2016 HOENYX, ARIZOWA JAN 15 STATE OFFICE U ų 90

AMC436197

When recorded return to: Kennecott Exploration Company 224 North 2200 West Salt Lake City, UT 84116 Attn: Land Department

#### ARIZONA NOTICE OF LOCATION (LODE CLAIM)

NOTICE IS HEREBY GIVEN THAT KENNECOTT EXPLORATION COMPANY, whose mailing address is 224 North 2200 West, Salt Lake City, Utah 84116 by its undersigned officer, makes this location of the GA228 Lode Mining Claim, in Graham County, Arizona.

The general course of the claim is from the North to South, and said claim is within the:QuarterSectionTownshipRangeNE287S19ESE287S19EG&SRM, Graham County, Arizona.SE19E

This claim is 1500 feet in length and 340 feet in width. This Notice of Location is posted on the centerline of the claim. The claim runs from the location monument on which this notice is posted 1450 feet in a northerly direction to the North end line and 50 feet in a southerly direction to the South end line. The claim boundaries are marked by six monuments, one at each corner and one at the center of each endline. The location monument on which this notice is posted within Section 28, Township 75, Range 19E, Graham County, Arizona, G&SRM, and is approximately 40890 feet East and 19248 feet South from the NW corner of Section 8, Township 75, Range 18E, G&SRM, Pinal County, Arizona. Witness Post for SE Corner is 75' NW.

The undersigned claims the ground as depicted on the map that is attached to a copy of this Notice of Location filed in the office of the County Recorder, Graham County, Arizona.

The claim has been monumented in accordance with State and Federal law. Corner, end centers and location monuments are posts,  $1-1/2'' \times 1-1/2'' \times 5'$  projecting at least 4' above the ground.

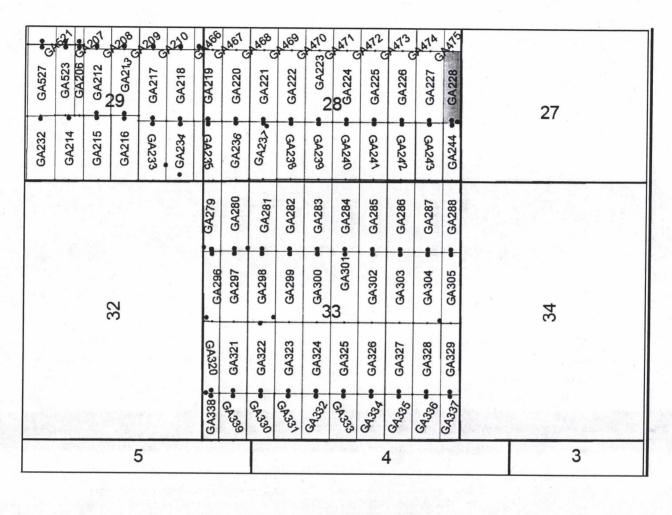
Located, dated and posted on the ground the 14th day of November, 2015.

#### **KENNECOTT EXPLORATION COMPANY**

By: Erik Best, its Operating Officer

BLM AZ STATE OFFICE

ICENX: ARIZON



### Lode Mining Claim Map of the **GA228** Lode Claim, attached to and made a part of the Location Notice

Map Scale: 1 ''' = 2000'

The Claim is located in: Section(s) 28, T7S, R19E, G&SRM, Graham County, Arizona.

TIE: The Location Monument of this claim is approximately 40890 feet East and 19248 feet South from the NW corner of Section 8, T7S, R18E, G&SRM, Pinal County, Arizona. Witness Post for SE Corner is 75' NW. The claim is 1500' long x 340' wide.

Monuments are  $1-1/2'' \ge 1-1/2'' \ge 5''$  wood posts projecting at least four feet above the ground. Location monuments are generally set 50' inside the North or South endline along the center of each claim unless otherwise depicted.

3LM AZ STATE OFFICE 2016 JAN 15 P 3: 06 PROEMIX, ARIZONA MC436198

AMC436199

When recorded return to: Kennecott Exploration Company 224 North 2200 West Salt Lake City, UT 84116 Attn: Land Department

### ARIZONA NOTICE OF LOCATION (LODE CLAIM)

NOTICE IS HEREBY GIVEN THAT KENNECOTT EXPLORATION COMPANY, whose mailing address is 224 North 2200 West, Salt Lake City, Utah 84116 by its undersigned officer, makes this location of the GA229 Lode Mining Claim, in Graham County, Arizona.

The general course of the claim is from the North to South, and said claim is within the:QuarterSectionTownshipRangeSW297S19EG&SRM, Graham County, Arizona.

This claim is 1320 feet in length and 600 feet in width. This Notice of Location is posted on the centerline of the claim. The claim runs from the location monument on which this notice is posted 50 feet in a northerly direction to the North end line and 1270 feet in a southerly direction to the South end line. The claim boundaries are marked by six monuments, one at each corner and one at the center of each endline. The location monument on which this notice is posted is situated within Section 29, Township 7S, Range 19E, Graham County, Arizona, G&SRM, and is approximately 30785 feet East and 19273 feet South from the NW corner of Section 8, Township 7S, Range 18E, G&SRM, Pinal County, Arizona.

The undersigned claims the ground as depicted on the map that is attached to a copy of this Notice of Location filed in the office of the County Recorder, Graham County, Arizona.

The claim has been monumented in accordance with State and Federal law. Corner, end centers and location monuments are posts,  $1-1/2'' \times 1-1/2'' \times 5'$  projecting at least 4' above the ground.

Located, dated and posted on the ground the 18th day of November, 2015.

E Tom

By: Erik Best, its Operating Officer



	36		GA		GA	GA263 25	GA204	-	GA196	96 24
GA323	GA306		GA290	GA535	Ø	GA528	GA486		GA	GA186
Gq374	GA307		GA291	GAS36	U	GA529	GA487	1	GA	GA187
GA375	ğ		GA292	GASSI	G	GA530	GA488	101 <sub>0</sub> 0		GA188 GA476
G4376 04309	31 60EY	•	GA293	GA538	U	GA531	30 GA489	89	GA	GA477
Gq37>	GA310		GA294	GR539	Q	GA532	GA490	8	GA	GA478
GRAD	GA311	•	GA289	Cal Selo	Q	GA533	GA491	8	GA	GA479 4
ersyo.	GA312		GA295	CASA7	0	GA534	GA492	8	GA	GA480
				GA229		GA524	GN517 .	G	GĄ	GA481
				GA230		GA525	GA518	Q.	GĄ	GA482
				GA231	•	GA526	GA519 .	• 0	GĄ	GA483
				GA232	•	GA527	GA520 .	•	GĄ	GA484
	32			GA214		GA523 GA206	GA205	GA521		GA485
				GA215	1	GA212	<ul> <li>GA207</li> </ul>	20	0 •	GA452
				GA216	-	GA213	<ul> <li>GA208</li> </ul>	98	0	GA453
				GA233	-	GA217	<ul> <li>GA209</li> </ul>	60	0	GA454
				GA234 •	-	GA218	<ul> <li>GA210</li> </ul>	10	0.	GA455
- GA320	GA 296	-	GA279	GA235	8	GA219	<ul> <li>GA211</li> <li>GA466</li> </ul>	19	Ċ.	GA457
GA321	GA297		GA280	GA236	-	GA220	GA467	57	Ö	GA458
GASPI	GA298	-	GA281	GA23>	4	GA221	7B GA468	58	Ö	GA459
GN323	GA299	-1-	GA282	GA238 -	-	GA222	GA469	69	JO	GA460
GA32A	GA300		GA283	GA239		GA223	GA470	0	Ū.	GA461
	GA301	-	GA284	GA240	-	GA224	GA471	-	6	CAARD

# Lode Mining Claim Map of the **GA229** Lode Claim, attached to and made a part of the Location Notice

Map Scale: 1 ''' = 2000'

The Claim is located in: Section(s) 29, T7S, R19E, G&SRM, Graham County, Arizona.

TIE: The Location Monument of this claim is approximately 30785 feet East and 19273 feet South from the NW corner of Section 8, T7S, R18E, G&SRM, Pinal County, Arizona. The claim is 1320' long x 600' wide.

Monuments are  $1-1/2'' \ge 1-1/2'' \ge 5''$  wood posts projecting at least four feet above the ground. Exaction monuments are generally set 50' inside the North or South endline along the center of each claim unless otherwise depicted.

acri	claim un	lless
		NA
24	*********	200
$\geq$	J	
2	U	
2	ų	
		2

0

When recorded return to: Kennecott Exploration Company 224 North 2200 West Salt Lake City, UT 84116 Attn: Land Department

### ARIZONA NOTICE OF LOCATION (LODE CLAIM)

NOTICE IS HEREBY GIVEN THAT KENNECOTT EXPLORATION COMPANY, whose mailing address is 224 North 2200 West, Salt Lake City, Utah 84116 by its undersigned officer, makes this location of the GA230 Lode Mining Claim, in Graham County, Arizona.

The general course of the claim is from the North to South, and said claim is within the:QuarterSectionTownshipRangeSW297S19EG&SRM, Graham County, Arizona.

This claim is 1320 feet in length and 600 feet in width. This Notice of Location is posted on the centerline of the claim. The claim runs from the location monument on which this notice is posted 50 feet in a northerly direction to the North end line and 1270 feet in a southerly direction to the South end line. The claim boundaries are marked by six monuments, one at each corner and one at the center of each endline. The location monument on which this notice is posted is situated within Section 29, Township 7S, Range 19E, Graham County, Arizona, G&SRM, and is approximately 31352 feet East and 19272 feet South from the NW corner of Section 8, Township 7S, Range 18E, G&SRM, Pinal County, Arizona.

The undersigned claims the ground as depicted on the map that is attached to a copy of this Notice of Location filed in the office of the County Recorder, Graham County, Arizona.

The claim has been monumented in accordance with State and Federal law. Corner, end centers and location monuments are posts,  $1-1/2'' \times 1-1/2'' \times 5'$  projecting at least 4' above the ground.

Located, dated and posted on the ground the 18th day of November, 2015.

**KENNECOTT EXPLORATION COMPANY** 

E D.

By: Erik Best, its Operating Officer

BLMAZSTATE OFFICE

$GA3_{76}$ $GA306$ $GA206$ $GA290$ $G43_{76}$ $GA307$ $GA207$ $GA291$ $G43_{76}$ $GA308$ $GA292$ $GA292$ $G43_{76}$ $GA308$ $GA291$ $GA292$ $G43_{76}$ $GA310$ $CA294$ $GA294$ $G43_{76}$ $GA311$ $GA294$ $GA294$ $GV_{27}$ $GA312$ $GA294$ $GA294$ $g_{75}$ $GA312$ $GA294$ $GA294$ $gV_{74}$ $GA312$ $GA296$ $GA296$ $V_{15}$ $GA296$ $GA296$ $GA296$ $V_{15}$ $GA296$ $GA296$ $GA296$ $V_{15}$ $GA296$ $GA296$ $GA296$ $V_{15}$ $GA296$ $GA296$ $GA280$ $V_{15}$ $GA296$ $GA296$ $GA280$ $V_{15}$ $GA298$ $GA298$ $GA280$ $V_{15}$ $GA298$ $GA286$ $GA286$	Gan 1			
GA297 GA298 GA297 GA298 GA297 GA297 GA297 GA296 GA297 GA297 GA296 GA297 GA296 GA297 GA296 GA297 GA296 GA310 CA308 GA310 GA310	Sec.	GA528	GA486	GA186
GA299 GA299 GA299 GA299 GA299 GA299 GA299 GA299 GA299 GA299 GA299 GA299 GA299 GA299 GA299 GA299 GA299 GA296 GA310 C GA30 C GA30 C GA30 C GA30 C GA30 C GA30 C GA30 C GA30 C GA30 C GA30 C GA30 C GA30 C GA30 C GA30 C GA30 C GA30 C G GA30 C G GA30 C G GA30 C G GA30 C G G G G G G G G G G G G G G G G G G	Gh536	GA529	GA487	GA187
31 0 12 GA297 GA298 GA297 GA298 GA297 GA297 GA297 GA297 GA297 GA298 GA297 GA298 GA297 GA298 GA310 C GA30 C GA30 C GA30 C GA30 C GA30 C GA30 C GA30 C GA30 C GA30 C GA30 C GA30 C GA200 C GA200 C GA200 C GA200 C GA200 C GA200 C C GA200 C C GA200 C C GA200 C C C C C C C C C C C C C	GAS31	GA530	GA488	<ul> <li>GA188</li> <li>GA476</li> </ul>
GA310 GA312 GA296 GA296 GA296 GA296	Gh238	GA531 3	30 GA489	
GA312 6A311 6A312 6A311 6A312 6A3110 6A312 6A3110 6A3100 6A3100 6A3100 6A3100 6A3100 6A3100 6A310000000000000000	GA539	GA532	GA490	• GA478
32 G GA298 G GA298 G GA298 G G A298 G G A312 G G G A312 G G G A312 G G G G G G G G G G G G G G G G G G G	Cree Construction	GA533	GA491	• GA479
32 99588 86283 99585 995555 995555 995555 99555 995555 9955555 995555 995555 995555 99555	Calsey -	GA534	GA492	• GA480
32 32 85 85 85 85 85 85 85 85 85 85 85 85 85	GA229 •	GA524	GA517 .	<ul> <li>GA481</li> </ul>
32 87288 87288 87288 87288	GA230 -	GA525	GA518 .	• GA482
32 87288 87288 9 10 20 9 10 20 10 20 10 10 10 10 10 10 10 10 10 10 10 10 10	GA231 •	GA526	GA519 .	• GA483
32 80738 80757 80757 80757 80757 80757 80757 80757 80757 80757 80757 80757 807	GA232 •	GA527	GA520 -	• GA484
GA296 GA297 GA298	GA214	GA206 0	N* GA5215	21 GA485
GA296 GA297 GA298 GA298	GA215		<ul> <li>GA207</li> </ul>	• GA452
GA296 GA297 GA298 GA298	GA216	• GA213	<ul> <li>GA208</li> </ul>	• GA453
GA296 GA297 GA298 GA298	• GA233	GA217	• GA209	• GA454
GA296 GA297 GA298 GA298	- GA234 -	GA218	<ul> <li>GA210</li> </ul>	• GA455
GA297	- GA235	GA219	GA466	• GA457
GA298	0 GA236	GA220	GA467	<ul> <li>GA458</li> </ul>
CA200	GA232	GA221 7	7R GA468	• GA459
	- GA238	GA222	GA469	- GA460
<sub>ଏ</sub> /ଫେ <sup>ର</sup> GA300 🗝 GA283	- GA239	GA223	GA470	• GA461
GA301 GA284	GA240	GA224	GA471	GA462

Lode Mining Claim Map of the **GA230** Lode Claim, attached to and made a part of the Location Notice

Map Scale: 1 ''' = 2000'

The Claim is located in: Section(s) 29, T7S, R19E, G&SRM, Graham County, Arizona.

TIE: The Location Monument of this claim is approximately 31352 feet East and 19272 feet South from the NW corner of Section 8, T7S, R18E, G&SRM, Pinal County, Arizona. The claim is 1320' long x 600' wide.

Monuments are  $1-1/2'' \ge 1-1/2'' \ge 5''$  wood posts projecting at least four feet above the ground. Location monuments are generally set 50' inside the North or South endline along the center of each claim unless otherwise depicted.

BLMAZSTATECFFICE 2016 JAN 15 P 3: 07 PHOEMIX, ARIZONA

U U S U

When recorded return to: Kennecott Exploration Company 224 North 2200 West Salt Lake City, UT 84116 Attn: Land Department

#### ARIZONA NOTICE OF LOCATION (LODE CLAIM)

NOTICE IS HEREBY GIVEN THAT KENNECOTT EXPLORATION COMPANY, whose mailing address is 224 North 2200 West, Salt Lake City, Utah 84116 by its undersigned officer, makes this location of the GA231 Lode Mining Claim, in Graham County, Arizona.

The general course of the claim is from the North to South, and said claim is within the:QuarterSectionTownshipRangeSW297S19EG&SRM, Graham County, Arizona.

This claim is 1320 feet in length and 600 feet in width. This Notice of Location is posted on the centerline of the claim. The claim runs from the location monument on which this notice is posted 50 feet in a northerly direction to the North end line and 1270 feet in a southerly direction to the South end line. The claim boundaries are marked by six monuments, one at each corner and one at the center of each endline. The location monument on which this notice is posted is situated within Section 29, Township 7S, Range 19E, Graham County, Arizona, G&SRM, and is approximately 31904 feet East and 19268 feet South from the NW corner of Section 8, Township 7S, Range 18E, G&SRM, Pinal County, Arizona.

The undersigned claims the ground as depicted on the map that is attached to a copy of this Notice of Location filed in the office of the County Recorder, Graham County, Arizona.

The claim has been monumented in accordance with State and Federal law. Corner, end centers and location monuments are posts,  $1-1/2'' \times 1-1/2'' \times 5'$  projecting at least 4' above the ground.

Located, dated and posted on the ground the 18th day of November, 2015.

ED

By: Erik Best, its Operating Officer

	36		GA	GA278	GAS	GA263 40	GA204	-	GA196 24
GA373	GA306		GA290	GA535	Q	GA528	GA486	-	GA186
Gq374	GA307	•	GA291	GR536	Q	GA529	GA487	1	GA187
GA375	8		GA292	GASSI	Q	GA530	GA488		GA188 GA476
G4376 04309	31 60EF	•	GA293	GR538	G	GA531 - 3	30 GA489	80	GA477
G437>	GA310		GA294	GN539	G	GA532	GA490		GA478
GRAD	GA311	•	GA289	CHO CHO	Q	GA533	GA491	8	GA479
erero.	GA312		GA295	GASA7	Q	GA534	GA492	8	GA480
				GA229	•	GA524	GA517 .		GA481
				GA230		GA525	GA518		GA482
				GA231		GA526	GA519		GA483
				GA232		GA527	GA520		GA484
	32			GA214	- <b></b>	GA523	64521 645215	A521	GA485
				GA215	1	GA212	• GA207	~	• GA452
				GA216	8	GA213	<ul> <li>GA208</li> </ul>	8	• GA453
				GA233	:	GA217	<ul> <li>GA209</li> </ul>	6	• GA454
				GA234 •		GA218	<ul> <li>GA210</li> </ul>	0	• GA455
- GA320	GA296	-	GA279	GA235	1	GA219	<ul> <li>GA211</li> <li>GA466</li> </ul>	- 0	GA457
GN321	GA297	-1-	GA280	GA236	-	GA220	GA467	~	GA458
GASPI	GA298		GA281	GA23>	4	GA221	7B GA468	8	CA4597
GA323	GA299	-1-	GA282	GA238	-	GA222	GA469	0	GA460
GA32A	GA300		GA283	GA239		GA223	GA470	0	GA461
	GA301		V ADOA	01010				t.	

# Lode Mining Claim Map of the **GA231** Lode Claim, attached to and made a part of the Location Notice

Map Scale: 1 ''' = 2000'

The Claim is located in: Section(s) 29, T7S, R19E, G&SRM, Graham County, Arizona.

TIE: The Location Monument of this claim is approximately 31904 feet East and 19268 feet South from the NW corner of Section 8, T7S, R18E, G&SRM, Pinal County, Arizona. The claim is 1320' long x 600' wide.

Monuments are  $1-1/2" \times 1-1/2" \times 5'$  wood posts projecting at least four feet above the ground. Location monuments are generally set 50' inside the North or South endline along the center of each claim unless otherwise depicted.

BUWAZ SALECTICE

D

MC4362

0

When recorded return to: Kennecott Exploration Company 224 North 2200 West Salt Lake City, UT 84116 Attn: Land Department

#### ARIZONA NOTICE OF LOCATION (LODE CLAIM)

NOTICE IS HEREBY GIVEN THAT KENNECOTT EXPLORATION COMPANY, whose mailing address is 224 North 2200 West, Salt Lake City, Utah 84116 by its undersigned officer, makes this location of the GA232 Lode Mining Claim, in Graham County, Arizona.

The general course of the claim is from the North to South, and said claim is within the:QuarterSectionTownshipRangeSW297S19EG&SRM, Graham County, Arizona.

This claim is 1320 feet in length and 600 feet in width. This Notice of Location is posted on the centerline of the claim. The claim runs from the location monument on which this notice is posted 50 feet in a northerly direction to the North end line and 1270 feet in a southerly direction to the South end line. The claim boundaries are marked by six monuments, one at each corner and one at the center of each endline. The location monument on which this notice is posted is situated within Section 29, Township 7S, Range 19E, Graham County, Arizona, G&SRM, and is approximately 32472 feet East and 19269 feet South from the NW corner of Section 8, Township 7S, Range 18E, G&SRM, Pinal County, Arizona.

The undersigned claims the ground as depicted on the map that is attached to a copy of this Notice of Location filed in the office of the County Recorder, Graham County, Arizona.

The claim has been monumented in accordance with State and Federal law. Corner, end centers and location monuments are posts,  $1-1/2^{"} \times 1-1/2^{"} \times 5'$  projecting at least 4' above the ground.

Located, dated and posted on the ground the 18th day of November, 2015.

**KENNECOTT EXPLORATION COMPANY** 

Eas

By: Erik Best, its Operating Officer

BL.M AZ STATE OFFICE

6	36		GA278 🔸	GA263 25	GA204	GA196 24
GA373	GA306	<ul> <li>GA290</li> </ul>		GA528	GA486	GA186
Cal 374	GA307	• GA291		GA529	GA487	GA187
Gazis.	GA308	• GA292		GA530	GA488	<ul> <li>GA188</li> <li>GA476</li> </ul>
GA376 BI	31 805A	• GA293		GA531	30 GA489	GA477
Gazz>	GA310	<ul> <li>GA294</li> </ul>		GA532	GA490	GA478
GRAD	GA311	<ul> <li>GA289</li> </ul>	G4540	GA533	GA491	GA479
CR319	GA312	• GA295	CASE .	GA534	GA492	GA480
			GA229	• GA524	GA517 - 1	• GA481
			GA230	• GA525	1	<ul> <li>GA482</li> </ul>
			GA231	• GA526	1	<ul> <li>GA483</li> </ul>
			GA232	- GA527	1	<ul> <li>GA484</li> </ul>
	32		GA214	GA523 GA206	29	21 GA485
			GA215	8	-	• GA452
			GA216	- GA213	<ul> <li>GA208</li> </ul>	• GA453
			GA233	• GA217	<ul> <li>GA209</li> </ul>	• GA454
			GA234 •	• GA218	<ul> <li>GA210</li> </ul>	• GA455
- GA320	GA296	GA279	GA235	• GA219	<ul> <li>GA211</li> <li>GA466</li> </ul>	• GA457
GN321	GA297	GA280	GA236	+ GA220	GA467	- GA458
GASPI	GA298	GA281	GA23>	- GA221	7, GA468	• GA459
GN323	GA299	• GA282	GA238	• GA222	CA469	➡ GA460
GA32A	GA300	• GA283	GA239	- GA223	- GA470	• GA461
•	GA301	GA284	GA240	GA224	GA471	GA462

Lode Mining Claim Map of the GA232 Lode Claim, attached to and made a part of the Location Notice

Map Scale: 1 ''' = 2000'

The Claim is located in: Section(s) 29, T7S, R19E, G&SRM, Graham County, Arizona.

TIE: The Location Monument of this claim is approximately 32472 feet East and 19269 feet South from the NW corner of Section 8, T7S, R18E, G&SRM, Pinal County, Arizona. The claim is 1320' long x 600' wide.

Monuments are 1-1/2" x 1-1/2" x 5' wood posts projecting at least four feet above the ground. Location monuments are generally set 50' inside the North or South endline along the center of each claim iless otherwise depicted. 1 ENIX, ARIZON

J

U

T C T

P

MC43620

When recorded return to: Kennecott Exploration Company 224 North 2200 West Salt Lake City, UT 84116 Attn: Land Department

#### ARIZONA NOTICE OF LOCATION (LODE CLAIM)

NOTICE IS HEREBY GIVEN THAT KENNECOTT EXPLORATION COMPANY, whose mailing address is 224 North 2200 West, Salt Lake City, Utah 84116 by its undersigned officer, makes this location of the GA233 Lode Mining Claim, in Graham County, Arizona.

The general course of the claim is from the North to South, and said claim is within the:QuarterSectionTownshipRangeSE297519EG&SRM, Graham County, Arizona.

This claim is 1220 feet in length and 600 feet in width. This Notice of Location is posted on the centerline of the claim. The claim runs from the location monument on which this notice is posted 50 feet in a northerly direction to the North end line and 1170 feet in a southerly direction to the South end line. The claim boundaries are marked by six monuments, one at each corner and one at the center of each endline. The location monument on which this notice is posted is situated within Section 29, Township 7S, Range 19E, Graham County, Arizona, G&SRM, and is approximately 34763 feet East and 19358 feet South from the NW corner of Section 8, Township 7S, Range 18E, G&SRM, Pinal County, Arizona. Witness Post for SE Corner is 310' N.

The undersigned claims the ground as depicted on the map that is attached to a copy of this Notice of Location filed in the office of the County Recorder, Graham County, Arizona.

The claim has been monumented in accordance with State and Federal law. Corner, end centers and location monuments are posts,  $1-1/2^{"} \times 1-1/2^{"} \times 5^{'}$  projecting at least 4' above the ground.

Located, dated and posted on the ground the 17th day of November, 2015.

EB

By: Erik Best, its Operating Officer



	36		GA	GA278 🕈	GA263	263 40	GA204	+	GA196 24
GA373	GA306		GA290	G4535	Q	GA528	GA486	-	GA186
Gaga.	GA307		GA291	GA536	U	GA529	GA487	- 8-	GA187
GA375	S I		GA292	GAS31	Q	GA530	GA488		GA188 GA476
G4376 04309	31 60EY	•	GA293	GA538	G	GA531	30 GA489	6	GA477
Galar>	GA310		GA294	GR539	Q	GA532	GA490	-	GA478
GR318	GA311	•	GA289	CHSHO.	Q	GA533	GA491	8	GA479
Grong	GA312		GA295	CASA,	Ø	GA534	GA492	1	GA480
presis 1 <sup>-1</sup> de s		11.15		GA229	•	GA524	GAS17		GA481
				GA230	•	GA525	GA518	•	GA482
				GA231	•	GA526	GA519		GA483
				GA232	•	GA527	GA520 .		GA484
	32			GA214	- <b>.</b>	GA523 GA206	64205	GA521	GA485
				GA215	1	1 0 0	<ul> <li>GA207</li> </ul>	N	• GA452
				GA216	+	GA213	<ul> <li>GA208</li> </ul>	~~~~~~~~~~~~~~~~~~~~~~~~~~~~~~~~~~~~~~~	• GA453
				GA233	-	GA217	<ul> <li>GA209</li> </ul>	0	• GA454
				GA234 •	+	GA218	<ul> <li>GA210</li> </ul>		• GA455
- GA320	GA296	-	GA279	GA235	1	GA219	<ul> <li>GA211</li> <li>GA466</li> </ul>		GA457
GASZI	GA297	-1-	GA280	GA236	-	GA220	GA467		GA458
GA322	GA298		GA281	GA23>	-	GA221	20 GA468	8	GA459
GA323	GA299		GA282	GA238	1	GA222	GA469	0	GA460
GA32A	GA300		GA283	GA239	1	GA223	GA470		GA461
	GA301		CADAA	CADAO	$\vdash$	10000	11110	t.	

### Lode Mining Claim Map of the **GA233** Lode Claim, attached to and made a part of the Location Notice

Map Scale: 1 ''' = 2000'

The Claim is located in: Section(s) 29, T7S, R19E, G&SRM, Graham County, Arizona.

TIE: The Location Monument of this claim is approximately 34763 feet East and 19358 feet South from the NW corner of Section 8, T7S, R18E, G&SRM, Pinal County, Arizona. Witness Post for SE Corner is 310' N. The claim is 1220' long x 600' wide.

Monuments are  $1-1/2" \times 1-1/2" \times 5'$  wood posts projecting at least four feet above the ground. Location monuments are generally set 50' inside the North or South endline along the center of each claim unless otherwise depicted.

5

5

When recorded return to: Kennecott Exploration Company 224 North 2200 West Salt Lake City, UT 84116 Attn: Land Department

### ARIZONA NOTICE OF LOCATION (LODE CLAIM)

NOTICE IS HEREBY GIVEN THAT KENNECOTT EXPLORATION COMPANY, whose mailing address is 224 North 2200 West, Salt Lake City, Utah 84116 by its undersigned officer, makes this location of the GA234 Lode Mining Claim, in Graham County, Arizona.

The general course of the claim is from the North to South, and said claim is within the:QuarterSectionTownshipRangeSE297S19EG&SRM, Graham County, Arizona.

This claim is 1220 feet in length and 600 feet in width. This Notice of Location is posted on the centerline of the claim. The claim runs from the location monument on which this notice is posted 50 feet in a northerly direction to the North end line and 1170 feet in a southerly direction to the South end line. The claim boundaries are marked by six monuments, one at each corner and one at the center of each endline. The location monument on which this notice is posted is situated within Section 29, Township 7S, Range 19E, Graham County, Arizona, G&SRM, and is approximately 35333 feet East and 19358 feet South from the NW corner of Section 8, Township 7S, Range 18E, G&SRM, Pinal County, Arizona. Witness Post for SW Corner is 310' N. Witness Post for S Endline is 100' N.

The undersigned claims the ground as depicted on the map that is attached to a copy of this Notice of Location filed in the office of the County Recorder, Graham County, Arizona.

The claim has been monumented in accordance with State and Federal law. Corner, end centers and location monuments are posts,  $1-1/2^{"} \times 1-1/2^{"} \times 5'$  projecting at least 4' above the ground.

Located, dated and posted on the ground the 14th day of November, 2015.

E B.

By: Erik Best, its Operating Officer

ENX ARIZON S U 49  $\bigcirc$ 

	36	<u> </u>	GA278	-*	GA263	63 25	GA204	-8-	GA196	24
GA373	GA306	• GA290	90	GA535	Q	GA528	GA486	98	GA186	86
Gq374	GA307	• GA291	91	GN536	Q	GA529	GA487	87	GA187	87
GA375	GA308	• GA292	92	GA537	Q	GA530	GA488	88	GA188 GA476	88
GAJJ6 OF	31 805A	• GA293	93	GN538	G	GA531	30 <sub>G</sub>	GA489	GA477	11
Gquar>	GA310	• GA294	84	GN539	Q	GA532	GA490	8	GA478	78
GN318	GA311	<ul> <li>GA289</li> </ul>		Cred Sero	0	GA533	GA491	5	GA479	9 62
GRAD	GA312	<ul> <li>GA295</li> </ul>		Galsay	ชิ	GA534	GA492	82	GA480	80
				GA229	•	GA524	1	GASIT	GA481	81
				GA230	•	GA525	18	GA518	GA482	82
				GA231	•	GA526	10	GA519	GA483	83
				GA232		GA527	10	GA520	GA484	84
	32		1	GA214	- al-	GA523 GA206	64205	GA521	<sup>1</sup> GA485	85 N
			I	GA215	-1-	GA212		GA207	• GA	GA452
				GA216	-	GA213	3	GA208	• GA	GA453
				GA233	1	GA217	0 •	GA209	• GA	GA454
				GA234 -	and and	GA218	10 •	GA210	• GA	GA455
- GA320	GA296	GA279	6	GA235		GA219	00	GA466	GA457	157
GN321	GA297	GA280	80	GA236	-	GA220	3	GA467	ĞĄ	GA458
GASPI	GA298	GA281	1	GA23>	-	GA221	с С	GA468	GA	GA4592
GN323	GA299	GA282	32	GA238	+	GA222		GA469	GA460	09
GN32A	GA300	GA283	33	GA239	-	GA223	G	GA470	GA461	161
•	GA301	GA284	4	GA240		GA224	3	GA471	GA462	162

Lode Mining Claim Map of the **GA234** Lode Claim, attached to and made a part of the Location Notice

Map Scale: 1 ''' = 2000'

The Claim is located in: Section(s) 29, T7S, R19E, G&SRM, Graham County, Arizona.

TIE: The Location Monument of this claim is approximately 35333 feet East and 19358 feet South from the NW corner of Section 8, T7S, R18E, G&SRM, Pinal County, Arizona. Witness Post for SW Corner is 310' N. Witness Post for S Endline is 100' N. The claim is 1220' long x 600' wide.

Monuments are 1-1/2" x 1-1/2" x 5' wood posts projecting at least four feet above the ground. Location monuments are generally set 50' inside the North or South endline along the center of each claim unless otherwise depicted.

D

MC436204

When recorded return to: Kennecott Exploration Company 224 North 2200 West Salt Lake City, UT 84116 Attn: Land Department

### ARIZONA NOTICE OF LOCATION (LODE CLAIM)

NOTICE IS HEREBY GIVEN THAT KENNECOTT EXPLORATION COMPANY, whose mailing address is 224 North 2200 West, Salt Lake City, Utah 84116 by its undersigned officer, makes this location of the GA235 Lode Mining Claim, in Graham County, Arizona.

The general course of the claim is from the North to South, and said claim is within the:

Quarter	Section	Township	Range
SW	28	7S	19E
SE	29	<b>7S</b>	19E
G&SRM, Gra	aham County, A	rizona.	

This claim is 1220 feet in length and 600 feet in width. This Notice of Location is posted on the centerline of the claim. The claim runs from the location monument on which this notice is posted 50 feet in a northerly direction to the North end line and 1170 feet in a southerly direction to the South end line. The claim boundaries are marked by six monuments, one at each corner and one at the center of each endline. The location monument on which this notice is posted is situated within Section 28, Township 7S, Range 19E, Graham County, Arizona, G&SRM, and is approximately 35901 feet East and 19355 feet South from the NW corner of Section 8, Township 7S, Range 18E, G&SRM, Pinal County, Arizona.

The undersigned claims the ground as depicted on the map that is attached to a copy of this Notice of Location filed in the office of the County Recorder, Graham County, Arizona.

The claim has been monumented in accordance with State and Federal law. Corner, end centers and location monuments are posts,  $1-1/2^{"} \times 1-1/2^{"} \times 5'$  projecting at least 4' above the ground.

Located, dated and posted on the ground the 14th day of November, 2015.

By: Erik Best, its Operating Officer

	8
2016	
JAN	REC
	In
5	21
U	E O
بب	-1-1
0	0
00	<b>FT</b>
	16 JAN 15 P

	36		Ö		GA263	25	GA204		GA196	24
GA373	GA306		GA290	G4535	Q	GA528	GA486	-	GA186	
Gq374	GA307		GA291	GAS36	Q	GA529	GA487	1	GA187	
GA375	GA308		GA292	GAS31	Q	GA530	GA488	• •	GA188 GA476	
CA376 A	31 80EV		GA293	GK538	Q	GA531	30 GA489	80	GA477	
Gazz>	GA310		GA294	GAS39	Q	GA532	GA490	-	GA478	
GRAD	GA311	•	GA289	CHS SHO	Q	GA533	GA491	8	GA479	9
ensus.	GA312	•	GA295	GASA,	้ย	GA534	GA492	1	GA480	
				GA229	•	GA524	GA517 .		GA481	
				GA230	•	GA525	GAS18 .		GA482	
				GA231	•	GA526	GA519		GA483	
				GA232		GA527	GA520		GA484	
	32			GA214	┟╺╻┙	GA523	C GAS21	A52	GA485	2
				GA215	1		• GA207	12	• GA452	U
				GA216	8	GA213	<ul> <li>GA208</li> </ul>	8	• GA453	-
				GA233	:	GA217	<ul> <li>GA209</li> </ul>	6	• GA454	-
				GA234 •	+	GA218	<ul> <li>GA210</li> </ul>	0	• GA455	
GA320	GA 296		GA279	GA235	8	GA219	<ul> <li>GA211</li> <li>GA466</li> </ul>	-	GA457	
GN321	GA297		GA280	GA236	-	GA220	GA467	2	<ul> <li>GA458</li> </ul>	
GASPI	GA298		GA281	GA23>	-	GA221	2R GA468	89	GA459	21
GN323	GA299		GA282	GA238	1	GA222	GA469	6	<ul> <li>GA460</li> </ul>	
GA32A	GA300		GA283	GA239	1	GA223	GA470	0	• GA461	
•	GA301	-	GA284	GA240	-	GA224	GA471	-	- GA462	

### Lode Mining Claim Map of the **GA235** Lode Claim, attached to and made a part of the Location Notice

Map Scale: 1 ''' = 2000'

The Claim is located in: Section(s) 28, 29, T7S, R19E, G&SRM, Graham County, Arizona.

TIE: The Location Monument of this claim is approximately 35901 feet East and 19355 feet South from the NW corner of Section 8, T7S, R18E, G&SRM, Pinal County, Arizona. The claim is 1220' long x 600' wide.

Monuments are  $1-1/2'' \ge 1-1/2'' \ge 5''$  wood posts projecting at least four feet above the ground. Location monuments are generally set 50' inside the North or South endline along the center of each chaim less otherwise depicted.

M C L

CI

When recorded return to: Kennecott Exploration Company 224 North 2200 West Salt Lake City, UT 84116 Attn: Land Department

### ARIZONA NOTICE OF LOCATION (LODE CLAIM)

NOTICE IS HEREBY GIVEN THAT KENNECOTT EXPLORATION COMPANY, whose mailing address is 224 North 2200 West, Salt Lake City, Utah 84116 by its undersigned officer, makes this location of the GA236 Lode Mining Claim, in Graham County, Arizona.

Quarter	Section	Township	Range	
SW	28	<b>7</b> S	19E	

This claim is 1180 feet in length and 600 feet in width. This Notice of Location is posted on the centerline of the claim. The claim runs from the location monument on which this notice is posted 50 feet in a northerly direction to the North end line and 1130 feet in a southerly direction to the South end line. The claim boundaries are marked by six monuments, one at each corner and one at the center of each endline. The location monument on which this notice is posted is situated within Section 28, Township 7S, Range 19E, Graham County, Arizona, G&SRM, and is approximately 36466 feet East and 19336 feet South from the NW corner of Section 8, Township 7S, Range 18E, G&SRM, Pinal County, Arizona.

The undersigned claims the ground as depicted on the map that is attached to a copy of this Notice of Location filed in the office of the County Recorder, Graham County, Arizona.

The claim has been monumented in accordance with State and Federal law. Corner, end centers and location monuments are posts,  $1-1/2" \times 1-1/2" \times 5'$  projecting at least 4' above the ground.

Located, dated and posted on the ground the 14th day of November, 2015.

**KENNECOTT EXPLORATION COMPANY** 

5 120-

By: Erik Best, its Operating Officer

J 10 U ų 0

ICENIX, ARIZON

GA29	- GA290
GA201 CND	
GA292 LEGAU	
GA293 Scorto	
GA294 66549	
GA289 64540	
GA295 64547	
	32
•	•
GA235 622YD	
GA280	GA280
GA281	GA281
GA282	• GA282
GA283	• GA283
GA284	

# Lode Mining Claim Map of the **GA236** Lode Claim, attached to and made a part of the Location Notice

Map Scale: 1 ''' = 2000'

The Claim is located in: Section(s) 28, T7S, R19E, G&SRM, Graham County, Arizona.

TIE: The Location Monument of this claim is approximately 36466 feet East and 19336 feet South from the NW corner of Section 8, T7S, R18E, G&SRM, Pinal County, Arizona. The claim is 1180' long x 600' wide.

Monuments are  $1-1/2'' \times 1-1/2'' \times 5'$  wood posts projecting at least four feet above the ground. Location monuments are generally set 50' inside the North or South endline along the center of each claim unless otherwise depicted.



ailing addres location of in the:

When recorded return to: Kennecott Exploration Company 224 North 2200 West Salt Lake City, UT 84116 Attn: Land Department

### ARIZONA NOTICE OF LOCATION (LODE CLAIM)

NOTICE IS HEREBY GIVEN THAT KENNECOTT EXPLORATION COMPANY, whose mailing address is 224 North 2200 West, Salt Lake City, Utah 84116 by its undersigned officer, makes this location of the GA237 Lode Mining Claim, in Graham County, Arizona.

The general course of the claim is from the North to South, and said claim is within the:QuarterSectionTownshipRangeSW287S19EG&SRM, Graham County, Arizona.

This claim is 1180 feet in length and 600 feet in width. This Notice of Location is posted on the centerline of the claim. The claim runs from the location monument on which this notice is posted 50 feet in a northerly direction to the North end line and 1130 feet in a southerly direction to the South end line. The claim boundaries are marked by six monuments, one at each corner and one at the center of each endline. The location monument on which this notice is posted is situated within Section 28, Township 7S, Range 19E, Graham County, Arizona, G&SRM, and is approximately 37033 feet East and 19336 feet South from the NW corner of Section 8, Township 7S, Range 18E, G&SRM, Pinal County, Arizona. Witness Post for NE corner is 240' NW.

The undersigned claims the ground as depicted on the map that is attached to a copy of this Notice of Location filed in the office of the County Recorder, Graham County, Arizona.

The claim has been monumented in accordance with State and Federal law. Corner, end centers and location monuments are posts,  $1-1/2" \times 1-1/2" \times 5'$  projecting at least 4' above the ground.

Located, dated and posted on the ground the 14th day of November, 2015.

**KENNECOTT EXPLORATION COMPANY** 

EDer

By: Erik Best, its Operating Officer

S U

AMC43620

	36		GA		GA	GA263 40	GA204	-	GA196	4
GA373	GA306		GA290	G4635	Q	GA528	GA486	-	GA186	
Cq374	GA307		GA291	GR536	Q	GA529	GA487	1	GA187	1.00
GA375	GA308		GA292	GASST	Q	GA530	GA488	101 <sub>0</sub> 0	GA188 GA476	
GA376 PD	31 60EV		GA293	GA538	G	GA531	30 GA489	89	GA477	1.
CA37>	GA310		GA294	GN539	Q	GA532	GA490	8	GA478	
GRAD	GA311	•	GA289	Constraints of the second	ଔ	GA533	GA491	8	GA479	19
evero.	GA312	•	GA295	GASA,	Q	GA534	GA492	8	GA480	1.10
				GA229	•	GA524	GAS17 .	0	GA481	
				GA230	•	GA525	GA518	•	GA482	
				GA231	•	GA526	GA519	•	GA483	
				GA232	•	GA527	GA520	•	GA484	
	32			GA214	- al-	GA523 GA206	N• GA GA205	GA521	GA485	2
				GA215	-1	GA212	<ul> <li>GA207</li> </ul>	22	• GA452	U
				GA216	-1	GA213	<ul> <li>GA208</li> </ul>	8	• GA453	-
				GA233	:	GA217	<ul> <li>GA209</li> </ul>	6	• GA454	
				GA234 •	+	GA218	<ul> <li>GA210</li> </ul>	0	• GA455	
- GA320	GA296		GA279	GA235		GA219	<ul> <li>GA466</li> </ul>	- 9	GA457	
GASZI	GA297		GA280	GA236	-	GA220	GA467	1	GA458	
GASPI	GA298	-	GA281	GA23>	THE BURN	GA221	72 GA468	80	GA459	21
GN323	GA299	-	GA282	GA238		GA222	GA469	6	GA460	
GA324	GA300		GA283	GA239		GA223	GA470	0	GA461	
	GA301		GA284	GA240	L	C A 2 2 A	CA71	-	CAADO	

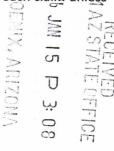
# Lode Mining Claim Map of the **GA237** Lode Claim, attached to and made a part of the Location Notice

Map Scale: 1 ''' = 2000'

The Claim is located in: Section(s) 28, T7S, R19E, G&SRM, Graham County, Arizona.

TIE: The Location Monument of this claim is approximately 37033 feet East and 19336 feet South from the NW corner of Section 8, T7S, R18E, G&SRM, Pinal County, Arizona. Witness Post for NE corner is 240' NW. The claim is 1180' long x 600' wide.

Monuments are  $1-1/2'' \times 1-1/2'' \times 5'$  wood posts projecting at least four feet above the ground. Location monuments are generally set 50' inside the North or South endline along the center of each claim unless otherwise depicted.



When recorded return to: Kennecott Exploration Company 224 North 2200 West Salt Lake City, UT 84116 Attn: Land Department

#### ARIZONA NOTICE OF LOCATION (LODE CLAIM)

NOTICE IS HEREBY GIVEN THAT KENNECOTT EXPLORATION COMPANY, whose mailing address is 224 North 2200 West, Salt Lake City, Utah 84116 by its undersigned officer, makes this location of the GA238 Lode Mining Claim, in Graham County, Arizona.

The	e general course	of the claim is f	rom the North to	South, and said claim is within the:
	Quarter	Section	Township	Range
	SW	28	<b>7S</b>	19E
	G&SRM, Gr	aham County, A	rizona.	

This claim is 1180 feet in length and 600 feet in width. This Notice of Location is posted on the centerline of the claim. The claim runs from the location monument on which this notice is posted 50 feet in a northerly direction to the North end line and 1130 feet in a southerly direction to the South end line. The claim boundaries are marked by six monuments, one at each corner and one at the center of each endline. The location monument on which this notice is posted is situated within Section 28, Township 7S, Range 19E, Graham County, Arizona, G&SRM, and is approximately 37601 feet East and 19336 feet South from the NW corner of Section 8, Township 7S, Range 18E, G&SRM, Pinal County, Arizona. Witness Post for NW Corner is 240' NW.

The undersigned claims the ground as depicted on the map that is attached to a copy of this Notice of Location filed in the office of the County Recorder, Graham County, Arizona.

The claim has been monumented in accordance with State and Federal law. Corner, end centers and location monuments are posts,  $1-1/2'' \times 1-1/2'' \times 5'$  projecting at least 4' above the ground.

Located, dated and posted on the ground the 14th day of November, 2015.

#### **KENNECOTT EXPLORATION COMPANY**

By: Erik Best, its Operating Officer

BLMAZSTATE OFFICE 2016 JAN 15 P 3:08 PHOETIX, ARIZONA

	36		· GA		GA263 Z	40 GF	GA204 +	Q	GA196 24
GA32	GA306		GA290	G4535	GA528		GA486		GA186
CA374	GA307	•	GA291	GN536	GA529		GA487		GA187
GA375	2		GA292	GA531	GA530		GA488		GA188 GA476
G4376 4309	31 8000	•	GA293	GA538	GA531	.30	GA489	1	GA477
GA31>	GA310		GA294	GN539	GA532	ŀ	GA490		GA478
GN318	GA311	•	GA289	Ser Star	GA533		GA491		GA479
GR319	GA312		GA295	G4547	GA534		GA492		GA480
				GA229	• GA524	24	GA517 .		GA481
				GA230	• GA525	25	GA518.		GA482
				GA231	• GA526	56	GA519.		GA483
				GA232	• GA527	2	GA520.		GA484
	32			GA214	GA523 GA206	29 83	C GA521		GA485 N
				GA215	GA212	2	GA207	•	GA452
				GA216	- GA213	6	GA208	•	GA453
				GA233	GA217	• ~	GA209	•	GA454
				GA234 •	GA218		GA210	•	GA455
GA320	GA 296	-	GA279	GA235	GA219	0	GA211 GA466		GA457
GN321	GA297	- 8-	GA280	GA236	GA220	0	GA467		GA458
GN322	GA298	+ +	GA281	GA23>	GA221		GA468		GA459
GN323	33 GA299		GA282	GA238	GA222	1	GA469		GA460
GA32A	GA300		GA283	GA239	GA223	6	GA470		GA461
1.5	GA301	-	GA284	GA240	GA224	4	GA471	+1	GA462

### Lode Mining Claim Map of the **GA238** Lode Claim, attached to and made a part of the Location Notice

Map Scale: 1 ''' = 2000'

The Claim is located in: Section(s) 28, T7S, R19E, G&SRM, Graham County, Arizona.

TIE: The Location Monument of this claim is approximately 37601 feet East and 19336 feet South from the NW corner of Section 8, T7S, R18E, G&SRM, Pinal County, Arizona. Witness Post for NW Corner is 240' NW. The claim is 1180' long x 600' wide.

Monuments are  $1-1/2'' \ge 1-1/2'' \ge 5''$  wood posts projecting at least four feet above the ground. Location monuments are generally set 50' inside the North or South endline along the center of each claim, unless otherwise depicted.

5 AN J U 4 10F 80

NOTICE IS HEREBY GIVEN THAT KENNECOTT EXPLORATION COMPANY, whose mailing address is 224 North 2200 West, Salt Lake City, Utah 84116 by its undersigned officer, makes this location of

The general course of the claim is from the North to South, and said claim is within the: Quarter Section Township Range SW 28 75 19E G&SRM, Graham County, Arizona.

**ARIZONA NOTICE OF LOCATION** (LODE CLAIM)

When recorded return to:

224 North 2200 West Salt Lake City, UT 84116 Attn: Land Department

**Kennecott Exploration Company** 

the GA239 Lode Mining Claim, in Graham County, Arizona.

This claim is 1180 feet in length and 600 feet in width. This Notice of Location is posted on the centerline of the claim. The claim runs from the location monument on which this notice is posted 50 feet in a northerly direction to the North end line and 1130 feet in a southerly direction to the South end line. The claim boundaries are marked by six monuments, one at each corner and one at the center of each endline. The location monument on which this notice is posted is situated within Section 28, Township 7S, Range 19E, Graham County, Arizona, G&SRM, and is approximately 38168 feet East and 19336 feet South from the NW corner of Section 8, Township 7S, Range 18E, G&SRM, Pinal County, Arizona.

The undersigned claims the ground as depicted on the map that is attached to a copy of this Notice of Location filed in the office of the County Recorder, Graham County, Arizona.

The claim has been monumented in accordance with State and Federal law. Corner, end centers and location monuments are posts, 1-1/2" x 1-1/2" x 5' projecting at least 4' above the ground.

Located, dated and posted on the ground the 14th day of November, 2015.

**KENNECOTT EXPLORATION COMPANY** 

ED

By: Erik Best, its Operating Officer

BLM AZ STATE OFFICE PHOERIX, ARIZON/ 2016 JAN 5 υ ų

	36	G/	1	GA263 25	GA204	•	GA196 24
GA323	GA306	<ul> <li>GA290</li> </ul>	G4535	GA528	GA486		GA186
Squitze	GA307	• GA291	GAS36	GA529	GA487	1	GA187
Gazzs.	GA308	• GA292	GAS31	GA530	GA488	•	GA188 GA476
GA376 P	31 60EV	• GA293	GAS38	GA531	30 GA489		GA477
CA37>	GA310	<ul> <li>GA294</li> </ul>	GN539	GA532	GA490	8	GA478
GN318	GA311	<ul> <li>GA289</li> </ul>	Cal Stato	GA533	GA491		GA479
GN319	GA312	<ul> <li>GA295</li> </ul>		GA534	GA492	8	GA480
			GA229	• GA524	GASA1 .		GA481
			GA230	• GA525	1		GA482
			GA231	• GA526	1		GA483
			GA232	• GA527	GA520 .		GA484
	32		GA214	GA206	29	5	GA485
			GA215	• GA212	<ul> <li>GA207</li> </ul>		GA452
			GA216	GA213	<ul> <li>GA208</li> </ul>	•	GA453
			• GA233	• GA217	<ul> <li>GA209</li> </ul>	•	GA454
			• GA234 •	• GA218	<ul> <li>GA210</li> </ul>	•	GA455
- GA320	GA 296	GA279	- GA235	• GA219	<ul> <li>GA211</li> <li>GA466</li> </ul>		GA457
GASZI	GA297	GA280	GA236	• GA220	GA467	- 1-	GA458
GASPI	GA298	GA281	GA23>	• GA221	7B GA468	-8-	GA4597
GN323	GA299	GA282	GA238	• GA222	GA469	- 8-	GA460
GA32A	GA300	GA283	G/239	• GA223	GA470	- 1	GA461
	GA301	GA284	GA240	GA224	CA71	+	CA AD

Lode Mining Claim Map of the **GA239** Lode Claim, attached to and made a part of the Location Notice

Map Scale: 1 ''' = 2000'

The Claim is located in: Section(s) 28, T7S, R19E, G&SRM, Graham County, Arizona.

TIE: The Location Monument of this claim is approximately 38168 feet East and 19336 feet South from the NW corner of Section 8, T7S, R18E, G&SRM, Pinal County, Arizona. The claim is 1180' long x 600' wide.

Monuments are  $1-1/2" \times 1-1/2" \times 5'$  wood posts projecting at least four feet above the ground. Location monuments are generally set 50' inside the North or South endline along the center of each claim unless otherwise depicted.



When recorded return to: Kennecott Exploration Company 224 North 2200 West Salt Lake City, UT 84116 Attn: Land Department

#### ARIZONA NOTICE OF LOCATION (LODE CLAIM)

NOTICE IS HEREBY GIVEN THAT KENNECOTT EXPLORATION COMPANY, whose mailing address is 224 North 2200 West, Salt Lake City, Utah 84116 by its undersigned officer, makes this location of the GA240 Lode Mining Claim, in Graham County, Arizona.

The general course of the claim is from the North to South, and said claim is within the:QuarterSectionTownshipRangeSE287S19EG&SRM, Graham County, Arizona.

This claim is 1180 feet in length and 600 feet in width. This Notice of Location is posted on the centerline of the claim. The claim runs from the location monument on which this notice is posted 50 feet in a northerly direction to the North end line and 1130 feet in a southerly direction to the South end line. The claim boundaries are marked by six monuments, one at each corner and one at the center of each endline. The location monument on which this notice is posted is situated within Section 28, Township 75, Range 19E, Graham County, Arizona, G&SRM, and is approximately 38736 feet East and 19336 feet South from the NW corner of Section 8, Township 7S, Range 18E, G&SRM, Pinal County, Arizona.

The undersigned claims the ground as depicted on the map that is attached to a copy of this Notice of Location filed in the office of the County Recorder, Graham County, Arizona.

The claim has been monumented in accordance with State and Federal law. Corner, end centers and location monuments are posts,  $1-1/2^{"} \times 1-1/2^{"} \times 5^{'}$  projecting at least 4' above the ground.

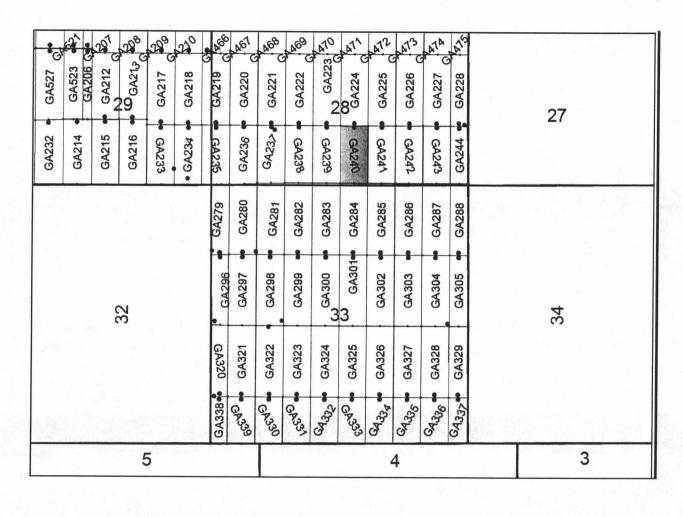
Located, dated and posted on the ground the 14th day of November, 2015.

**KENNECOTT EXPLORATION COMPANY** 

TE Der

By: Erik Best, its Operating Officer

BLMAZSTATE OFFICE 2016 JAN 15 P 3:08 PHOENIX, ARIZONA



# Lode Mining Claim Map of the **GA240** Lode Claim, attached to and made a part of the Location Notice

Map Scale: 1 ''' = 2000'

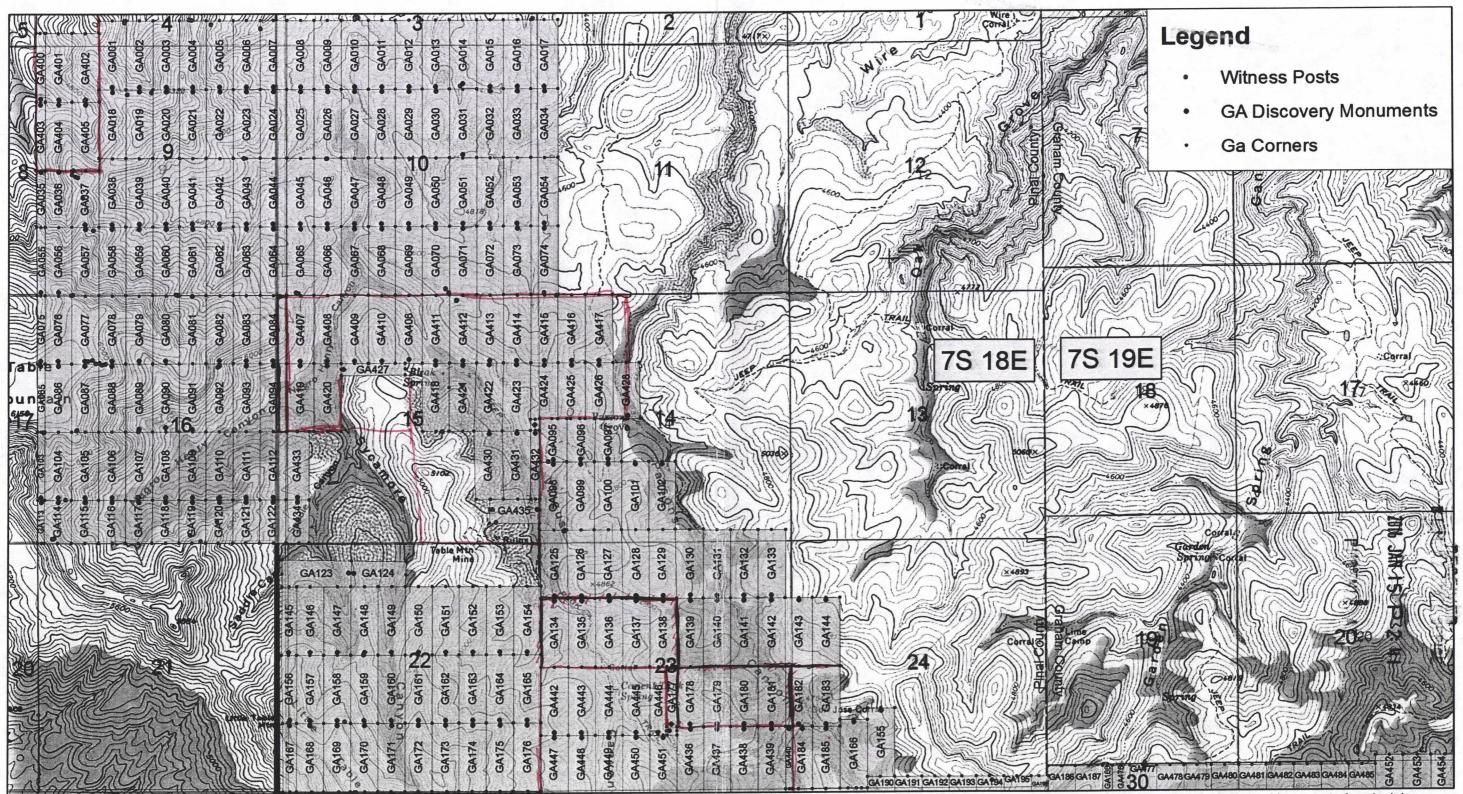
The Claim is located in: Section(s) 28, T7S, R19E, G&SRM, Graham County, Arizona.

TIE: The Location Monument of this claim is approximately 38736 feet East and 19336 feet South from the NW corner of Section 8, T7S, R18E, G&SRM, Pinal County, Arizona. The claim is 1180' long x 600' wide.

Monuments are  $1-1/2'' \ge 1-1/2'' \ge 5''$  wood posts projecting at least four feet above the ground. Location monuments are generally set 50' inside the North or South endline along the center of each claim unless otherwise depicted.

RECEIVED BLM AZ STATE OFFICE 2016 HOENIX, ANZONA JAN 15 P 3:09

AMC436210



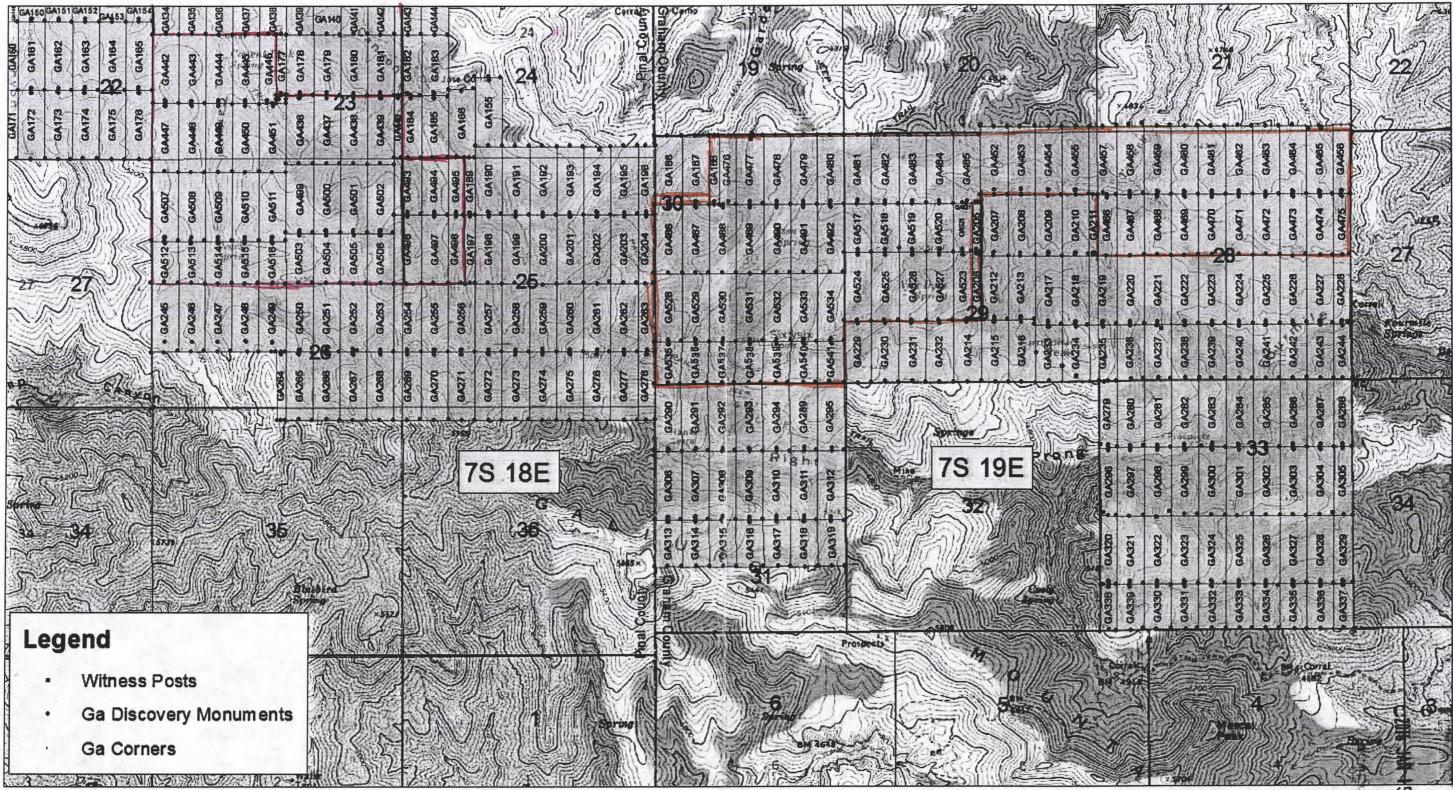
Map Scale 1:24,000 1 inch = 2,000 feet

Kennecott Exploration Company 224 North 2200 West Salt Lake City UT 84116 GA Lode Claim GA001 et al T7S, R18E &19E, G&SRM, Pinal and Graham Counties Located Nov 1-December 7, 2015

TIE: The location Monument of each claim is tied to the NW corner of Section 8, T7S R18E G&SRM, Pinal County, Arizona

Monuments are 1-1/2" x 1-1/2" x 5' Wood Posts Projecting at least four feet above the ground. Location monuments are set 50' inside the north or south endline along the center of each claim Unless otherwise depicted

# AMC435971



Map Scale 1:24,000 1 inch = 2,000 feet

Kennecott Exploration Company 224 North 2200 West Salt Lake City UT 84116 GA Lode Claim GA155 et al T7S, R18E &19E, G&SRM, Pinal and Graham Counties Located Nov 1-December 7, 2015 TIE: The location Monument of each claim is tied to the NW corner of Section 8, T7S R18E6&SRM Pinal County, Arizona

Monuments are 1-1/2" x 1-1/2" x 5' Wood Dosts Projecting at least four feet above the ground. Location monuments are set 50' inside the north or south endline along the center of each claim Unless otherwise depicted AMC435971

-AZA36844

-AZA 3685

#### TOWNSHIP 7 SOUTH RANGE 19 EAST OF THE GILA AND SALT RIVER MERIDIAN, ARIZONA

GRAHAM COUNTY


STATUS OF PUBLIC DOMAIN LAND AND MINERAL TITLES

$\begin{array}{c ccccccccccccccccccccccccccccccccccc$					5 38.70
7.27 NZA 25487 12.95 Column Anaraba 12.96 A 20347-B Deed Recon 12.97 All Star 12.98 A 20347-B Deed Recon 12.97 All Star 12.98 A 20347-B Deed Recon	5	4	3	2	600019 0/C 16 39.29
0/C All Min 33 A 20347-B Deed Recon 1114849 D/C All Min	A 203476 Deed Recon All Min	Ц. 463 D/C	11. 462 D/C	50 7/21/1914	7 39.47 846422 851558 0/C 0/C
9					
49					
1 9 7	8	9	10	11	12
<sub>59</sub> –					
A 20347-B Deed Recon All Min	1114849 D/C All Min	IL 476 D/C			
74 A 20347-B Deed Recon All Min		1 40.27 			
72 <sup>-18</sup>	17	16  3 40.90 -	15	14	13
<sub>72</sub> –		4 40.22			02-85-0044 D/C
78	IL 463 D/C	SG 2/23/1935 2 39.92 1 39.92	55 18 D/C		
78					
39 -		3 40.00 + 40.00 -			
1108137 D/C All Min	20	21 <sub>6</sub> 40.08 5 40.08	22	23	24
12		7 40.16 - 8 40.16 -			Bart angles - 1 a 11 angles - 1 angles - 1
9	1100129 D/C All Min	1 40.09	11. 27 D/C		
				872977 0,/C	
19		2 39.85			
21-30	29	28 3 39.81	27	26	25
a –	1112401 D/C All Min	4 39.98			
1100129 D/C All Min 27		1124704 D/C All Min	819273 D/C All Min	512796 IL 31 D/C D/C	55 17 D/C
1					
35 -					
45-31	32	33	34	35	36
.53 -			PLO 924 / Well Coronado NF	AR 025930 PL 167	
1113765 D/C All Min	5G 2/23/1935	1114443 D/C All Min	Will Coronado NF	PL 167	SG 7/21/1914

SCALE in chains

INDEX TO SEGREGATED TRACTS RESURVEY ORIGINAL SURVEY TRACT NO T R SEC SUBDIVISION

FOR ORDERS AFFECTING DISPOSAL OR USE OF	-
UNIDENTIFIED LANDS WITHDRAWN FOR CLASSIFICATION,	
MINERALS, WATER AND/OR OTHER PUBLIC PURPOSES,	
REFER TO INDEX OF MISCELLANEOUS DOCUMENTS.	-
	1
	-
	-
	-
	-
	-
	_
	_
	-
	_
	_
	_
	-
	-
	-
	-
	-
	-
	-



STATUS OF PUBLIC DOMAIN	LAND AND MINERAL ITLES	INDEX TO SEGREGATED TRACTS RESUMENT TRACT IN T R SIC SURVEY TRACT IN T R SIC		FOR OPDERS AFFECTING DISPOSAL OF USE OF UNDERTIFIED LANDS WITHORAMN FOR CLASSSFICATION, INVERTILS, WATER AND/OR OTHER POBLIC PURPOSSS, REFER TO MOEK OF WISCILLANEOUS DOCUMENTS MOS 739 ME								₩161134555 ₩1611345555	CURRENT TO         uk         GSR Mer           8-24-2012         ACAD         K         T         7         5
THE GLA AND SALT RIVER MERIDIAN, ANIZUNA	1 2215 4 2215 1 2 22.05 1 22.05		1 42.66 1 42.66 1 42.65 1 4		23.27 23.27 23.27 24.24 24	10135780 10735780	5		25	A 20147-15 David Meen Alf da	ŝ	Lond	Alternative State Sta
EASI UF THE GILA AND	2 51.47 1 51.76 4 51.67 1 5 22.02 1	11.1000 10 10 10 10 10 10 10 10 10 10 10 10	3 45.89 3 45.89 3 45.89 4 4 13 11 1 1 1 1 1 1 1 1 1 1 1 1 1 1 1 1 1	ATE .	UUS 3313	1 1 1 1 1 1 1 1 1 1 1 1 1 1 1 1 1 1 1	22		27 27 27	ar ar	35- 200 AM MAR 35-	11/1002 1/17/1000 1/17/1000 1/17/1000 1/17/100 1/10	8 m
IUWNSHIP / SUUTH RANGE 18 E PINAL COUNTY SAFEW FEE DATE	4 49.52 [3 49.96 [2 50.18 ] % 5 31 4 50.54 [3 51.15 1057896 6 1.33	All parts All parts Compar Mais	B-14722 V B-14722 V B-14722 V	A 20147-8 Date Recon 111212 U.C. M. Mr.	16 15	A 20147-8 A 20147-8 Deed Record A Bar	21	6, 211 6, 720 0, 720		2 A A A	1068-327 D/F	118 20	SCALE in cholins 10 5 6 10 20 20
	1 49.28 4 49.22 1 3 49.26 1 2 49.30 11 49.34 4	η η	2 20147-10 Dave Present A BOW-10 A BOW-	7-9 1-1 10	0-0-0 100 100 100 100 100 100 100 100 10	1111473 2015-20140-2015	10.75 10.75 10.75 10.75 10.	1076478 1075 Al Mar	10040003 3.0°	100727 1.127358 DC AF MA	32	sectivate os	
	T TS 4 55.73 3 49.60 2 49.44 1 T TS 6 5.50 2 49.44 1 L 180	0 0.000 0.5.2.87 0.5.2.87 7.20.00 7			2 33.41 + 6 4 400 mm Parameter	4 53.65 1 73.65	2 55.72 2 55.72 1112300 5 55.74 1 55.74	4 53.77 1059529 4 200 2/C 24 Min 2/C	2 same	11288.58 0/C.A.M. Mo. 4 53.54 1 53.56	2 33.98	- 4 54.00 - 11206599 11206599 1275 Ad Min	

R 17E T 6: T 75

#### DEPARTMENT OF INTERIOR BUREAU OF LAND MANAGEMENT

#### Input Parameters for Geographic Report with Land

System Id = CR

Admin State = AZ

Geo State =

#### **Casetype Begins With**

#### Case Disp Txt = AUTHORIZED, CANCELLED, EXPIRED, PENDING, REJECTED, RELINQUISHED, WITHDRAWN

Mer Twp Rng =

Section =

Mtrs = 14 0070S 0180E 002, 14 0070S 0180E 003, 14 0070S 0180E 004, 14 0070S 0180E 009, 14 0070S 0180E 010, 14 0070S 0180E 011, 14 0070S 0180E 014, 14 0070S 0180E 015, 14 0070S 0180E 016, 14 0070S 0180E 021, 14 0070S 0180E 022, 14 0070S 0180E 023, 14 0070S 0180E 024, 14 0070S 0180E 024, 14 0070S 0180E 025, 14 0070S 0180E 026, 14 0070S 0180E 035, 14 0070S 0180E 036, 14 0070S 0180E 999

Commodity =

Commodity Txt =

Pending Org =

Pend Org Decode =

Total Rows Returned: 31

NO WARRANTY IS MADE BY BLM FOR USE OF THE DATA FOR PURPOSES NOT INTENDED BY BLM RUN TIME: 03:00 PM

Adm State: AZ

381401

PENDING

#### UNITED STATES DEPARTMENT OF INTERIOR BUREAU OF LAND MANAGEMENT GEOGRAPHIC REPORT WITH LAND Sorted by Serial Number

Serial Number:	AZA	020347BP
<b>Total Case Acres:</b>	76	,504.370

<b>Casetype</b>	Case Disp	14	0070S	0180E	<u>Sect</u>	Sur Typ	Sur Num	Suff	<u>Subdivision</u>	Act Pend
221006	AUTHORIZED				002	ALIQ			S2N2,S2;	
						LOTS			1-4;	
					003	ALIQ			S2N2,S2;	
						LOTS			1-4;	
					004	ALIQ			S2N2,N2SW,SESW,SE;	
						LOTS			1;	
					009	ALIQ			NE,E2NW,S2;	
					010	ALIQ			ALL;	
					011	ALIQ			ALL;	
					014	ALIQ			NE,S2;	
					015	ALIQ			SW;	
					016	ALIQ			ALL;	
					023	ALIQ			NE,E2NW,N2SE;	
					024	ALIQ			ALL;	
					025	ALIQ			NE,E2NW,S2;	
					026	ALIQ			SE,N2SW;	
Serial Numb Total Case A										
Casetype	Case Disp	14	0070S	0180E	Sect	Sur Typ	Sur Num	<u>Suff</u>	Subdivision	Act Pend
231106	AUTHORIZED				002	ALIQ			SENE,E2SE;	
						LOTS			1,5,8,9,12;	
					004	LOTS			6;	
					011	ALIQ LOTS			E2;	
					014	ALIQ			1,4,5,8;	
					014	FF				
						LOTS			PART N2NW,SENW;	
						LUIS			1;	
Serial Numb	er: AZA 0368	845								
Total Case A										
<u>Casetype</u>	Case Disp	14	0070S	0180E	Sect	Sur Typ	Sur Num	<u>Suff</u>	<u>Subdivision</u>	Act Pend

009

ALIQ

W2NW;

RUN TIME: 03:00 PM

Adm State: AZ

#### UNITED STATES DEPARTMENT OF INTERIOR BUREAU OF LAND MANAGEMENT GEOGRAPHIC REPORT WITH LAND Sorted by Serial Number

RUN DATE:	01/28/2016
	Page 2 of 2

014	ALIQ	
• · ·		W2NW;
015	ALIQ	NW,N2NE,SENE;
	LOTS	1,2,3,5;
023	ALIQ	N2SW,S2S2;
025	ALIQ	W2NW;
026	ALIQ	N2;

System Id = CR

Admin State = AZ

Geo State =

#### Casetype Begins With

#### Case Disp Txt = AUTHORIZED, CANCELLED, EXPIRED, PENDING, REJECTED, RELINQUISHED, WITHDRAWN

Mer Twp Rng =

Section =

Mtrs = 14 0070S 0190E 020, 14 0070S 0190E 021, 14 0070S 0190E 028, 14 0070S 0190E 029, 14 0070S 0190E 030, 14 0070S 0190E 031, 14 0070S 0190E 033, 14 0070S 0190E 999

Commodity =

Commodity Txt =

Pending Org =

Pend Org Decode =

Total Rows Returned:

5

NO WARRANTY IS MADE BY BLM FOR USE OF THE DATA FOR PURPOSES NOT INTENDED BY BLM RUN TIME: 03:03 PM

Adm State: AZ

#### UNITED STATES DEPARTMENT OF INTERIOR BUREAU OF LAND MANAGEMENT GEOGRAPHIC REPORT WITH LAND Sorted by Serial Number

Serial Number:AZA036844Total Case Acres:1,084.000

<u>Casetype</u>	Case Disp	14	0070S	0190E	Sect	<u>Sur Typ</u>	Sur Num	<u>Suff</u>	<b>Subdivision</b>		Act Pend
381401	PENDING				028	ALIQ			NW,W2NE;		
						LOTS			1,2;		
					029	ALIQ			NW,N2SW,N2NE;		
					030	ALIQ			E2;		
						LOTS			2,3,4;		

Last revised: 12/15/2014

# TOWNSHIP 07 SOUTH RANGE 19 EAST OF THE GILA & SALT RIVER MERIDIAN, ARIZONA

* : ]		- 11				DIVISIO				Acres	Kind of Entry or Purpose	Serial Number or Order Number		
SECs	INC 1/4	NW 1/4		SW 1/4		SE 1/4	4	Lots	Other Description					
	NE NW SW S	E NE NW SW S	SE NE I	NW SW	SE NE	NW SV	N SE	For orders affecti		nds withdrawn for	classification, minerals, water, and/or other			
									M&B SUBDIV UNDEF;		R/W RR	PHX-086638	11/9/1904	6S 19E; CANC 4/20/1972;
1								3	ALL;					
3									ALL;					
4								, 8	ALL;					
5									ALL;				1.1.1.1.1.1	
6									ALL;	Ç		and the state	- Carrier	
7									ALL;					
8									ALL;					
9									ALL;	S. See 20				
10									ALL;					
15									ALL;					
16									ALL;					
17									ALL;					
18									ALL;				1. 1. 1. 1. 1. 1. 1. 1. 1. 1. 1. 1. 1. 1	
19			1						ALL;					
20								1	ALL;				1.1	
21					a contra				ALL;	25 25				
22									ALL;					
26			1. S. S.						ALL;					
27									ALL;					
28									ALL;		and the second second			
29									ALL;			1		
30									ALL;					
31								and services	ALL;					
32									ALL;					
33									ALL;					
34									ALL;					
35									ALL; 11S 14E;		O TEMP WDL FOREST RESERVE		10/2/1905	CHANGED TO NF ACT 3/4/1907; SO REST 5/22/1907;
3								The Street St	ALL;			and the set		
4								and the second	ALL;	The second second				

Page 1

Last revised: 12/15/2014

# TOWNSHIP 07 SOUTH RANGE 19 EAST OF THE GILA & SALT RIVER MERIDIAN, ARIZONA

	-						ISION			Acres	Kind of Entry or Purpose	Serial Number or Order Number		
SECs	INC 1/4	NW 1/4		SW 1/4	1	SE	E 1/4	Lots						
	NE NW SW SE	NE NW SW S	E NE	NW SW	SE N	NE NV	V SW SE	For orders		ands withdrawn for o	lassification, minerals, water, and/or othe	public purposes, and Ind	ian treaties, refe	er to Index to Miscellaneous Documents
5						100		<u> </u>	ALL;					
6									ALL;		,			
7									ALL;					
8									ALL;					
9									ALL;					
10									ALL;					
15									ALL;					
16									ALL;					
17				1.					ALL;	· · · · · · · · · · · · · · · · · · ·				
18									ALL;					
19									ALL;					
20									ALL;					
21									ALL;			- · · · · · · · · · · · · · · · · · · ·		
22					2				ALL;					
26									ALL;					
27									ALL;					
28									ALL;					
29									ALL;			1. S.		
30									ALL;					
31								1	ALL;					
32									ALL;					
33									ALL;					
34									ALL;					
35									ALL; 7S 18E;		SO REST GALIURE NATIONAL FOREST, SO 10/2/1905		5/22/1907	OPEN TO ENTRY;
									ALL SECS 2, 16, 32, 36;		STATE GRANT	ACT OF CONGRESS	6/20/1910	TITLE TO STATE TO FIX ON APPROVAL OF SURVEY; SUBJECT TO PRIOR RIGHTS;
31									1					
32			*			10								
33														

Page 2

Last revised: 12/15/2014

		SUBDIVISION           NE 1/4         NW 1/4         SW 1/4         SE 1/4         Lots         Other Description						Acres	Kind of Entry or Purpose	Serial Number or Order Number	Action Date	Remarks									
ECs																Other Description					
	NE N	W SV	N SE	NE	NW SV	V SE	NE	NW	SW	SE	NE	WWS	SW SE	E Fo	r orders affecti	ng disposal or use of unidentified la	ands withdrawn for o	lassification, minerals, water, and/or other	public purposes, and Indi	an treaties, refe	er to Index to Miscellaneous Documents
34																					
35						1															
36																3N 12E;		PROC ENLGMT CROOK NATIONAL FOREST	1089	9/26/1910	PART ELIM PROC 1362, 3/21/1917; TRFD TO CORONADO NF PLO 924, 10/23/1953;
26							X		х	x		x					160.00	PATENT / CE	512796	2/10/1916	
1															1, 2, 5		116.31	PATENT / HE	524356	4/13/1916	7S 20E;
31																					
32																	<u></u>				
33																					
36																1N 15E;		PROC PART ELIM CROOK NATIONAL FOREST, PROC 1089, 9/26/1910	1362	3/21/1917	OPEN TO ENTRY;
1					X	X					1				3, 4		160.08	PATENT / HE	600019	9/13/1917	
1		×	(														40.00	SS PAYMENT OF BONDS	14	2/28/1918	23N 7W;
11																ALL;	640.00				
12														-		ALL;	640.00				
13	x )	XX	( X	X	XX	X	X	x	X	x	x	x	x				600.00			19 1. Start - 1	
14															24	ALL;	640.00				
24																ALL;	640.00				
25																ALL;	640.00	SS PAYMENT OF BONDS	17	1/22/1919	14S 23E;
10																ALL;	640.00			1.	
15																ALL;	640.00	SS PAYMENT OF BONDS	18	2/28/1919	20S 24E;
22															12 - 14	ALL;	640.00				
23	x ,	x	XX	x	x x	X	X	x	x	x	x	x					560.00	IL.	27	2/14/1920	16S 23E;
26			( X		XX	-		x			x		x )	x			400.00	IL.	31	4/9/1920	1S 8W;
27		-														ALL;	640.00	PATENT / SRHE	819273	8/15/1921	
1							X	x	x	x							160.00	PATENT / HE	846422	2/1/1922	
1						-						x	x		6, 7			PATENT / HE	851558	2/25/1922	
23		-										-	x )	x							
26	x ,	x															160.00	PATENT / HE	872977	7/18/1922	
					•						25					ALL SECS 2, 16, 32, 36;		STATE GRANT	ACT OF CONGRESS	1/25/1927	EXTENDS ACT OF 6/20/1910 TO MINERAL LANDS; SUBJECT TO PRIO RIGHTS;

Last revised: 12/15/2014

		5	8.4.5								SU	BDI	VISIC	N			Acres	Kind of Entry or Purpose	Serial Number or Order Number		Remarks
SECs	-	NE	1/4		NW	1/4			SW 1	/4		S	SE 1/4	ŧ.	Lots	Other Description					
	NE	NW	SW S	E NE	NW	SW	SE	NE	NWS	W	SE N	NE N	W SV	V SE	For orders affec	ting disposal or use of unidentified la	ands withdrawn for c	assification, minerals, water, and/or other	public purposes, and Ind	ian treaties, refe	er to Index to Miscellaneous Documents
19	100													X							
20								X	x	X	x		-						1 1 1 1 1 1 1 1 1 1 1 1 1 1 1 1 1 1 1		
30	X	x	X	(	-							X	x x	x	2-4		643.61	PATENT / SRHE	1100129	12/2/1938	
18	X	X	X										x x	x	1-4		in the second				
19	x		X	<											1, 2		644.59	PATENT / SRHE	1108137	5/6/1940	
28		x	X	X	X	X	X								1, 2						
29	X	x		X	X	X	X	X	x								639.94	PATENT / SRHE	1112401	10/23/1941	
31	X	X	X	K								X	x x	x	1-4		485.60	PATENT / SX	1113765	4/28/1942	
33					- F.S.											ALL;	640.00	PATENT / SX	1114443	8/26/1942	10S 17E;
6			X	ĸ					2			X	x x	X	1-4		392.78				
8																ALL;	640.00	PATENT / SX	1114849	10/8/1942	OTHER TPS: 6S 13E, 6S 17E, 8S 12E, 8S 13E;
6										-					5, 6		80.63	PATENT / SX	1121524	12/5/1946	4S 12E;
28	1		1	-		2.8		X	x	x	X		x x		3, 4						
29			X	×	in Read		11.50			x	X	X	x x	x			639.79	PATENT / PX	1124704	2/15/1949	
19												x	x x	(	3, 4	and a start of the					
30	1.75	-	20				574								1.5		243.32	PATENT / PX	1135445	6/9/1952	
34																ALL;			1		
35																ALL;		PLO TRFD CROOK NATIONAL FOREST TO CORONADO NATIONAL FOREST	924	10/23/1953	1N 11E;
34									1.1							ALL;					
35	Π															ALL;		DETERMINATION AREA PL 167	AR-025930	7/1/1960	DET COMP 1/10/1961; OTHER TPS: 8S 19E, 9S 19E, 9S 20E, 9S 21E;
	EN	TIRE	TOWN	ISHIP												4S 19E;		SDO OPENING UNCLASSIFIED LANDS TO ST APLN	AR-035111	6/5/1963	EFF 6/13/1963; O REV 7/20/1965;
	EN	TIRE	TOWN	ISHIP														O REV OPENING UNCLASSIFIED LANDS TO ST APLN, O 6/5/1963	AR-035111	7/20/1965	4S 19E;
3															4		40.55				
4															1-4		150.48				
5						x	x	x	X	x	x				1-4		389.00	IL	433	6/18/1968	OTHER TPS: 12N 3E, 12N 4E, 15N 2 1/2E, 15N 7E, 21N 1E, 22N 1E, 22N 2E 25N 5E, 31N 2W, 6S 19E;
5			X													6S 17E;		O PROPOSED CL FOR MULTIPLE USE MANAGEMENT	A-2696	8/7/1968	SEGREGATES THE PUBLIC LANDS FROM APPROPRIATION UNDER THE AGRICULTURAL LAND LAWS, MINING LAWS, PS, PX, SX, SS; PUB IN FR 8/14/1968; O PART ELIM 11/15/1968; O CL 11/15/1968; PUB IN FR 11/23/19

Last revised: 12/15/2014

	-						3				SUE	BDIVI	SIO	N	1.25		Acres	Kind of Entry or Purpose	Serial Number or Order Number		Remarks
ECs		NE 1	/4		NW	1/4		S	W 1/	4		SE	1/4		Lots	Other Description					
	NE	W	W SE	NE	NW	SW	SEI	NEN	W SI	VSE	E NE	NW	SW	SE	For orders affectin	g disposal or use of unidentified l	ands withdrawn for	classification, minerals, water, and/or other	public purposes, and Inc	lian treaties, refe	er to Index to Miscellaneous Documents
5			x															O ELIM PROPOSED CL FOR MULTIPLE USE MANAGEMENT, O 8/7/1968	A-2696	11/15/1968	PUB IN FR 11/23/1968;
3			x x			x	x	x	x	( )	< X	x	X	X	1-3		601.05	IL.	462		OTHER TPS: 3N 30E, 3 1/2N 28E, 9N 13E, 3S 12E, 3S 23E, 3S 29E, 6S 18E, 6S 19E, 6S 30E, 7S 18E, 14S 13E, 15S 8E, 16S 17E;
4			x x			x	X	x	x >		< X	X	X	x			480.00				
5			x x								X	x	X	x		a concernant and a strangers	240.00			- C. S.	
7	X	x	x x								X	x	X	x	1-4		482.16	. S			
17																ALL;	640.00				
18			X								X						80.00	IL.	463	5/15/1969	6S 18E;
9									14						i and	ALL;	640.00	IL	476	6/30/1969	23N 14W;
6			x x								X	x	X	x	1-6						
18	X	x	X									x	X	x	1-4						
19	X	x	x x								X	x	X	x	1-4		1. 1. 1. 1. 1. 1. 1. 1. 1. 1. 1. 1. 1. 1				
20								X	x >	$\langle \rangle$	<										
30	X	x	x x			19. I					X	X	X	x	1-4	An American American				-	
31	X	x	x x								X	x	X	x	1-4		2490.53	LEASE / OG	A-14155	3/31/1981	EFF 4/1/1981; TERM 4/1/1983; OG SIM JUL 1983;
27																ALL;					
28		x	x	X	X	x	x	x	x >	$\langle \rangle$	<	X	X		1-4						
29				at l											1. 199. 1. 1.	ALL;			2		
33																ALL;	2559.73	LEASE / OG	A-14156	3/31/1981	EFF 4/1/1981; TERM 4/1/1983; OG SIM JUL 1983;
8																ALL;					
34																ALL;					
35																ALL;	1920.00	LEASE / OG	A-15207	6/15/1981	EFF 7/1/1981; TERM 7/1/1983; OG SIM OCT 1984; CASE CLOSED 1/2/198
13														x			40.00	NORA / SX	A-20347	9/20/1985	SEGREGATES THE LAND FROM THE MINING LAWS BUT NOT THE MINERAL LEASING LAWS; SEG TO TERM 9/19/1987;
13														x			40.00	PATENT / SX	02-86-0040	4/17/1986	(A-20347-B);
3															4					1. 1. 1. 1. 1. 1. 1. 1. 1. 1. 1. 1. 1. 1	
4															1-4						
5						x	X	x	x >	$\langle \rangle$	<				1-4						
6			XX								X	X	X	x	1-6						

Last revised: 12/15/2014

# TOWNSHIP 07 SOUTH RANGE 19 EAST OF THE GILA & SALT RIVER MERIDIAN, ARIZONA

						E.			12	2.	SUE	BDIV	/ISIC	DN			Acres	Kind of Entry or Purpose	Serial Number or Order Number		Remarks
SECs	1	NE 1	1/4		NW	1/4		S	SW 1	/4		S	E 1/4	4	Lots	Other Description					
1	NE I	NW	SW SE	NE	NW	SW	SE	NEN	WS	WS	EN	ENV	NSV	V SE	For orders affecti	ng disposal or use of unidentified la	ands withdrawn for	classification, minerals, water, and/or other	r public purposes, and Inc	dian treaties, refe	er to Index to Miscellaneous Documents
7		X	X								>	< >	< ×	X	1-4						
18			X															DEED OF RECON / SX	A-20347-B	4/17/1986	LD TP: 5S 18E;
3															4		1	1			
4															1-4		Sec. 2				
5						x	x	X	X	x	x				1-4						
6			XX								>	$\langle \rangle$	( )	x	1-6						
7		x	X								>	< >	( )	X	1-4						
18			×									0				LD TP: 5S 18E;		O OPENING TO ENTRY	A-20347-B		AT 9:00 AM ON 3/6/1987 THE RECONVEYED LANDS WILL BE OPEN TO THE MINERAL LEASING LAWS;
3															4						
4															1-4					12 10 10	
5						X	X	X	X	X	x				1-4		1 1 1 1 1 1 1 1 1 1 1 1 1 1 1 1 1 1 1			1	
6			XX	(							)	$\langle \rangle$	$\langle \rangle$	X	1-6						
7		X	X		X	X					>	ĸ		x	1-4						
18			×	(												LD TP: 5S 18E;		OPENING ORDER	A-20347-B		AT 9:00 AM ON 2/8/1988 THE LANDS WILL BE OPEN TO THE PUBLIC LAND LAWS;
6															PART 3-5 WEST OF JEEP TRAIL	LD TP: 6S 17E;		WDL ARAVAIPA CANYON WILDERNESS AREA, PL 101-628	AZA-25467	11/28/1990	SEGREGATED FROM THE PUBLIC LAND LAWS AND THE MINING LAWS, INCLUDING THE MINERAL LEASING LAWS; PERPETUAL; (AZA-25467);

Page 6

Last revised: 9/20/2012

									-		SI	-	DIVIS					Acres	Kind of Entry or Purpose	Serial Number or Order Number	Sec. Sec.	
SECs		NE 1	1/4		NW	V 1/4			SW .	1/4			SE	1/4		Lots	Other Description					
	NE	WW S	SW SI	E NE	NW	SW	SE	NE	NW :	SW	SE	NE	NW	SW	SE	For orders affectin	g disposal or use of unidentified la	nds withdrawn for	classification, minerals, water, and/or other	public purposes, and Ind	lian treaties, refe	er to Index to Miscellaneous Documents
27	x		×	¢															O OPENING TO ENTRY	A-20347-B		AT 9:00 AM ON 1/19/1988 THE LANDS WILL BE OPEN TO THE PUBLIC LAND LAWS AND THE MINING LAWS;
1			XX	(		X	X	X	x	х	X	Х	Х	X	х	-1-4						
2			XX	<	0.55	X	Х	X	x	Х	Х	Х	Х	Х	х	1-4						
3			XX	(		X	x	X	X	х	Х	х	х	X	X	1-4						
4			XX	(		X	x	X	X		X	Х	X	Х	X	1				1.		
5			XX	(		X	X									1-4						
6			>	(							X					1						
7														X	X						1. 1. 1. 1. 1. 1. 1. 1. 1. 1. 1. 1. 1. 1	
8	X	X														19. g 19. m						
9	X	X	x	( X			X	Х	X	х	Х	Х	Х	Х	X							
10																1	ALL;			1		
11																	ALL;	Sec. Sec.				
12																1	ALL;					
13				X	x	X	x															
15								x	X	х	x						LD TP: 5S 18E;		OPENING ORDER	A-20347-B	1/7/1988	AT 9:00 AM ON 2/8/1988 THE LANDS WILL BE OPEN TO THE PUBLIC LAND LAWS;
1		dis.	x >	<		X	X		X	Х	Х			Х		1-7, 9, 10					1.	
2			>	<								х			x	1, 5, 8, 9, 12						
4																6						
11	x	Х	x	(							-	Х	Х	Х	X	1, 4, 5, 8						
12				X	X	х										2-4, 7, 8	<u>_</u> *.					
13																2			Tota an an an an an	- Managara Arees	Charles	
14	х	x		1	1.	100	6	C.								1	PART N2NW, SENW;		WDL ARAVAIPA CANYON WILDERNESS AREA, PL 101-628	AZA-25467	11/28/1990	SEGREGATED FROM THE PUBLIC LAND LAWS AND THE MINING LAWS, INCLUDING THE MINERAL LEASING LAWS; PERPETUAL; LD TP: 6S 17E;

Last revised: 9/20/2012

													BDI\	VISIO	ON			Acres	Kind of Entry or Purpose	Serial Number or Order Number		
SECs		NE				WW 1				V 1/4	4		S	E 1/	4	Lots	Other Description			271		
	NE	NW	SW	SE	NE I	WW S	N SE	NE	NV	V SV	V SE	EN	EN	WS	N SE	For orders affect	ting disposal or use of unidentified la	ands withdrawn for	classification, minerals, water, and/or othe	r public purposes, and Ind	lian treaties, ref	er to Index to Miscellaneous Documents
2			X	X		>		X	X	X	X	X	$\langle \rangle$	x >	< X	1-4						
3			Х	Х		>	X	X	X	X	X	( X	$\langle \rangle$	x >	< X	1-4						
4			х	Х		>	X	X	x		X	( X	$\langle \rangle$	x >	< X	1						
5			х	Х		>	X									1-4					1	
6			14	Х							X	(				1						
7								-						)	< X							
8	X	X																				
9	X	X	х	х	х		×	X	X	X	X	< >	$\langle \rangle$	x )	< X							
10																	ALL;					
11																	ALL;					
12															1		ALL;					
13					х	x >	( )	:														
14	X	X	Х	X				X	X	X	X	()	< )	x )	< X							
15								X	X	X	X	(										
16																	ALL;					
17	X		X	Х		x	×													-		
23	X	X	X	Х	x		×					>	x )	x						10 A	1.16	
24																	ALL;			5- 		
25	X	X	Х	Х	х		×	X	X	X	XX	()	x )	x )	< X			Neg .				
26				1				X	X			>	x )	x	< X							
27	X			X													LD TP: 5S 18E;		O OPENING TO ENTRY	A-20347-B	2/19/1987	AT 9:00 AM ON 3/6/1987 THE RECONVEYED LANDS WILL BE OPEN TO THE MINERAL LEASING LAWS;
14	X	X	X	X				X	X	X	( )	$\langle \rangle$	x )	x	x x				S. S			
16																	ALL;					
17	X		X	X		x	>															
23	X	x	Х	X	х		>	(				>	x )	x				and a start				
24																	ALL;					
25	X	x	Х	X	х		>	X	X	X	( )	$\langle \rangle$	x )	x	x x							
26								X	X			)	x )	x )	x x							그 가슴이 물었는 것이 가지 않는 것 않는 것 같아.

Last revised: 9/20/2012

#### TOWNSHIP 07 SOUTH RANGE 18 EAST OF THE GILA & SALT RIVER MERIDIAN, ARIZONA

									1		S	SUBE	DIVIS	SION				Acres	Kind of Entry or Purpose	Serial Number or Order Number		Remarks
SECs		NE 1	1/4		NV	N 1/4	5 (S.)		SW	1/4			SE	1/4		Lots	Other Description					
	NE	W	SW S	EN	ENV	VSW	SE					NE	NW	SW	SE	For orders affecting	ng disposal or use of unidentified la	ands withdrawn for c	lassification, minerals, water, and/or other	public purposes, and Inc	lian treaties, ref	er to Index to Miscellaneous Documents
24								X	Х	х	X											
25	X	x	X	x	< l		x				1						9S 6E;		O PROPOSED CL FOR MULTIPLE USE MANAGEMENT	A-2152		SEGREGATES THE PUBLIC LANDS FROM APPROPRIATION UNDER AGRICULTURAL LAND LAWS, PS; PUB IN FR 6/20/1968; O CL 12/13/1968; PUB IN FR 12/19/1968; CL TERM 10/7/1981;
23	X	x	XX	x )	<		X					Х	x					320.00		01 _ A A		
24								X	X	Х	x							160.00	IL.	462	5/8/1969	7S 19E;
25	X	x	X	x >	<		x											240.00	IL	463	5/15/1969	6S 18E;
1			X	x		X	X	X	х	Х	X	X	x	X	X	1-4						
2			X	x		X	X	X	X	Х	X	X	x	X	X	1-4						
3			X	X		X	x	X	X	Х	X	x	x	X	x	1-4						
4			X	x		X	x	X	X		X	X	x	X	X	1					1.1.1	
5			X	x		X	x									1-4	and the second se					
6			1	x							X					1						
7														X	X					~		
8	X	x																			0	
9	X	x	X	x )	<		X	x	X	Х	X	x	x	X	X	i en el com					6 T	
10																	ALL;				1.00	
11								ſ									ALL;					
12																	ALL;					
13				)	< X	X	x															
14	X	x	X	x	-			x	X	Х	X	x	x	x	X			4 .	and the second second second			
15								X	X	Х	X											
16																	ALL;					
17	X		X	x	X		x									Land State						
23	X	x	X	x )	<		X	1				X	X									
24																	ALL;					
25	X	x	X	x)	<		x	х	x	Х	x	X	x	Х	х							
26								X	X			X	x	X	X							
27	X		1	x											1				DEED OF RECON / SX	A-20347-B	4/17/1986	LD TP: 5S 18E;
1			X	x		X	x	x	x	X	X	x	x	X	x	1-4						

Page 8

Last revised: 9/20/2012

050												SL	JBD						Acres	Kind of Entry or Purpose	Serial Number or Order Number		Remarks
SECs		NE 1				W 1/		Τ		W 1				SE 1			Lots	Other Description					
	NE N	W S	SW S	SE N	IE N	W SI	N SE	EN	EN	WS	WS	SE	NE 1	W	SW S	SE	For orders affecting	disposal or use of unidentified l		assification, minerals, water, and/or other			
6						_	X	-					_		_				40.00	L	208	10/2/1940	12N 26E;
19	X	X	X	X	X		X	( )	(			X			_				320.00				
20						×													40.00	IL.	209	10/26/1940	19N 10W;
10	X	X	x x	x									x	x	Х	X			320.00	PATENT / SX	1109517	11/6/1940	6S 14E;
21											х	X			Х				120.00				
33	X	X	X	X	X		X	( )	$\langle \rangle$	X	X	x	x	x	х	X			560.00	IL	211	12/23/1940	7S 30E;
3			X	x									x	X	X	X	1, 2		343.25				
34						>	X	()	()	x			X	x					240.00	PATENT / SX	1110605	2/25/1941	6S 19E;
27	X	X	X	X	x ;	x													240.00				
28	X	X	XX	x									x	x	X	X			320.00	IL.	214	3/3/1941	8N 6W;
15								>	()	X	x	x							160.00				
17								>	(			x							80.00	PATENT / SX	1111473	5/22/1941	11S 6E;
3						>	X	()	()	X	x	x					3, 4		341.99	Same a state of the second			
7															x	x	1		80.00				
9								>	$\langle \rangle$	X	x	x	x	x	x	X	and the second		320.00				
10					x ;	x >	X	()	()	x	x	x							320.00	PATENT / SX	1113212	2/24/1942	7S 12E;
34											-	x			x	x			160.00	PATENT / SX	1114068	6/4/1942	10S 11E;
17									)	x	X							na anna an tha ann an t	120.00				
18																		ALL;	639.84		1		
19					-												1,2			PATENT / SX	1115290	11/16/1942	6S 22E;
35	x	x	X	x	x	x >	X	$\langle \rangle$	$\langle \rangle$	x	x		X			X	1-3		and the second second	PATENT / SX	1115335		
13					-		X	-					-							PATENT / SX	1115800		OTHER TPS: 4S 9E, 9S 11E;
24	x	x	X	-	-	1							x	x	x	x			320.00	Construction of the Alexandric Al	216	4/24/1943	23S 14E;
29			-		+			-				-	-	-	x	-				PATENT / SX	1121238		5S 20E;
30											-	-	-		-	~	3		53.89				
31	$\left  \right $	-	-				-	>		-	-	x	x	x	x	x	3, 4			PATENT / PX	1128838	4/27/1950	7S 17E;
1					-			ť	-		-	-	^	^		^	2		52.09		230	5/21/1956	33N 13E;
15					x ;	x >	×	,		-			-		+		2			PATENT / SUPPL HE	1233984	10/31/1963	
22	x	~	v .		100	x x	-			~	V	v	-	x	x				100.00		120004	10/0 1/ 1000	
22		-	-	X	-		-	-	` / ·	-	^	^	x	^	-								

Last revised: 9/20/2012

	120		1								S			SIO	1			Acres	Kind of Entry or Purpose	Serial Number or Order Number		
ECs		NE				N 1/4			SW				SE	1/4		Lots	Other Description					
	NE	NW			EN	V SW	SE	NE	NW	SW	SE	NE	NW	SW	SE	For orders affectin	g disposal or use of unidentified la					er to Index to Miscellaneous Documents
9				X )	x		X											120.00	L	164	5/25/1938	
4									-							2-4		149.56	PATENT / SRHE	1097696	6/20/1938	6S 18E;
11				;	x x	X	X	X	x	X	x				-			320.00				
25								X	x	X	X	X	x	X				280.00	L	170	6/23/1938	20N 12E;
6																3-5		168.18	L	171	6/23/1938	17N 13E;
9				)	x													40.00	PATENT / PS	1098052	7/19/1938	
20					×											an la c	e i i	40.00				
21	x			X				X	X			X	X		X			280.00	IL	179	8/29/1938	4S 29E;
1								X	X	X	X	X	X	X	x			320.00				
4			X	x		X	x	1				X	X	X	X	1		370.52				
6				x							1.1					1, 2		138.72				
9	x	X	x															120.00				
1	x	x	X	x								X	X	X	X		and the second second	320.00				
12																	ALL;	640.00	IL	180	9/6/1938	18N 14E;
28				;	x x	X	x	X	X	X	X					2. 1. Starter 1		9		The Island		
29	x	x	X									X	X									
33					×	X												640.00	PATENT / SRHE	1099522	11/1/1938	
1			X	x	-	X	X									1, 3, 4		316.35		185	11/3/1938	28N 6W;
7							x	-	X	x	x	x	x	x	x							
4	x	x	x	x	xx	-												640.00	PATENT / SRHE	1103988	7/24/1939	
4										X												
5								x	x	X	x	x	x	X	x				1	-		
6			x							-		x	-	-	x			A. S. S.				
9					X	X		15	0.0	-35						Constant of the second second second	States and	640.00	PATENT / SRHE	1104558	8/23/1939	
25					1										x	Association and	Contraction of the second s	40.00				
26						-		x	x	x	x	x	x	X	X			320.00		192	10/17/1939	13S 20E:
6								X		1 <sup>^</sup>	X			-	-	6, 7		185.77	1	201		22S 24E;
4								X	x	-	x	-		-		0,1		120.00				
4 8	X	x			-	-	-	1		-		-		-				80.00				
o 17	Ê	^	X		-	-	x	-		-		-		-				200.00	1	207	9/10/1940	145 105

Last revised: 9/20/2012

			-14				1				5	SUB	DIV	ISIO	N			Acres	Kind of Entry or Purpose	Serial Number or Order Number		Remarks
SECs		NE				IW 1/				V 1/4				E 1/4		Lots	Other Description				1.1	
					NEN	IW SI	V SE	E NE	NW	SW	SE				SE	For orders affect	ing disposal or use of unidentified la	ands withdrawn for c	lassification, minerals, water, and/or other	public purposes, and Ind	lian treaties, ref	er to Index to Miscellaneous Documents
33	X	X	X	X								X	X									· · · · · · · · · · · · · · · · · · ·
34						X	X	(										640.00	SRHE	PHX-070174	5/13/1931	REL 8/30/1934;
18											X					3, 4		147.14				
19																1, 2	7S 17E;	107.41	SRHE	PHX-070711	9/17/1931	REL 8/13/1936;
17						X			X	X								120.00				
18	X	x	X	x	x		×	( X				X	X			1, 2	7S 16E;	466.70	SRHE	PHX-070512	1/7/1932	REL 10/5/1937;
35	1					1					1						MS 4122;	20.661	PATENT / ME	1053622	2/29/1932	8S 18E;
19																3, 4		107.51	PATENT / SRHE	1059829	11/28/1932	7S 17E;
23								X	X	X	X			X	x							
25		2				x x																
26	X	X	X	X	X	x x	)	(			1							640.00	PATENT / SRHE	1064362	5/23/1933	
31								X			X	X	X	X	x	3, 4	8S 18E;	347.98	SRHE	PHX-073543	7/22/1933	CANC 8/27/1937;
34										X	X			X	x		8S 18E;	160.00	SRHE	PHX-073709	10/4/1933	CANC 2/13/1937;
23	X	x	X	x		10	)	(				X						Sec. Carto				
24								X	X	X	X									and the start in		
25	X	x	X	x	X		)	(										640.00	SRHE	PHX-073839	12/13/1933	REL 6/12/1937;
13	X	X	X	x				X	X	X	X	X	X	X	X			480.00	PATENT / SRHE	1075750	5/9/1935	
17					1							X	X	X	X							
20	X	x	X	x	x		>	(													1947 - 1947 - 1947 - 1947 - 1947 - 1947 - 1947 - 1947 - 1947 - 1947 - 1947 - 1947 - 1947 - 1947 - 1947 - 1947 -	
21	1	x	X		x	x x	; )	(										640.00	PATENT / SRHE	1076475	6/28/1935	
19												X	X	X	x							
20								X	X	X	X	X	X	X	x			480.00	PATENT / SRHE	1076476	6/28/1935	
7	X	x	X	x	x		,	< x			x	X	x			1-4		612.32	PATENT / SRHE	1081075	1/17/1936	
14	X	x	X	X				X	X	X	X	X	X	X	X	1. 1. A.A.A.A.A.A.A.A.A.A.A.A.A.A.A.A.A.	a a a a a a a	480.00				
24					x	x x	; )	<										160.00	IL	154	8/14/1936	8S 20E;
29						x x	; ,	< x	X	X	X											
30	X	x	X	X	x		,	(								1, 2		627.65	PATENT / SRHE	1087372	12/8/1936	
8						x x	; )	< x	X	X	X	X	x	X	X				a daine an	A State Stream	and the	
17		x			x													640.00	PATENT / SRHE	1096737	4/25/1938	
5	1		x	X	-	1,	,	(				1				1-4		357.12				

Last revised: 9/20/2012

				Ĩ,		àn	d is				os	S			SION			Acres	Kind of Entry or Purpose	Serial Number or Order Number		Remarks
Cs		NE	1/4		1	WW 1	/4	T	5	SW	1/4			SE '	1/4	Lots	Other Description				6.36	
_	NE	NW	SW	SE	NE	WW S	W	SE I	NEN	W	SW	SE	_		SW S	E For orders a	fecting disposal or use of unidentified	ands withdrawn for	lassification, minerals, water, and/or othe	r public purposes, and Inc	lian treaties, ref	er to Index to Miscellaneous Documents
7	1												х	X		x					19-19-1-1-1-1-1-1-1-1-1-1-1-1-1-1-1-1-1	
35	X	X	X	X	x	x												640.00	SRHE	PHX-063351	6/21/1928	PART REL; CANC 1/26/1934;
9									x	x	X	X	х	x	X	x						
0					X	X	x	x	x	x	X	X						640.00	SRHE	PHX-063852	9/26/1928	CANC 2/5/1934;
1	x	x	X	x							X	X	x	x	X	x						
4	x	x	x	x	1								х	-				640.00	SRHE	PHX-064085	11/5/1928	REL 3/10/1930;
8					x	X	x	x	x	x	x	X				•		10. 10 g 1				
9	x	x	x										х	X				560.00	SRHE	PHX-063503	12/15/1928	REL 6/21/1933;
1					x	X	x			x	X											
5									x	x	X	X	х	x	x	x						
)		100				x	x											619.38	SRHE	PHX-064892	7/18/1929	REL 4/29/1931;
7						X	x			x	X						and the second second second					
8	X	x	X	X	X			x	x				Х	X		1, 2		626.70	SRHE	PHX-063234	8/14/1929	REL 10/10/1929;
7						X	x			x	X											
8	X	x	X	X	х			x	x				Х	X		1, 2		626.70	SRHE	PHX-066675	10/10/1929	REL 7/16/1931;
4					X	X	x	x														
5	x	x		X												1-5		598.68	PATENT / SRHE	1033239	12/28/1929	REF SUPPL PATENT 1233984, 10/31/1963;
30									x			Х	х	x	X	X 4						
1	X	X	X	X	x			x								1, 2		641.88	PATENT / SRHE	1033294	1/3/1930	
3	X	X																80.00	SRHE	PHX-068104	4/23/1930	CANC 5/17/1933;
9									x			Х								1.000		
9					X	X	x	x		x											1.00	
0	x	x	x	x	x		-	x								1, 2		627.65	HE	PHX-068136	5/8/1930	REL 3/17/1931;
4	X	x	X	X					x	x	x	х	Х	Х	x	x					Sec. 1	
4					x	X	x	x										640.00	SRHE	PHX-068467	11/7/1930	REL 7/21/1932;
3	X	x	X	x	x	X	x	x					Х			a su						
4									x	x	X	X					The second second					
5	x				x			x					1					640.00	SRHE	PHX-069996	4/25/1931	REL 12/13/1933;
1											X	X			x							A State of the second se
8		x	x											x	x	x						

Last revised: 9/20/2012

											S	SUB	DIVIS	SION				Acres	Kind of Entry or Purpose	Serial Number or Order Number		Remarks
ECs	1	NE 1/	/4		N\	V 1/4	l		SW	1/4			SE	1/4		Lots	Other Description			1.31		
	NEN	IW S	W S	SE N	ENV	SW	SE	NE	NW	SW	SE	NE	NW	SW S	EF	or orders affectin	ng disposal or use of unidentified la	inds withdrawn for cl	assification, minerals, water, and/or othe	public purposes, and Indi	ian treaties, refe	r to Index to Miscellaneous Documents
11																	ALL;			1.		
12																, 2	ALL;	2560.00	PERMIT / POTASSIUM	PHX-059228	8/4/1926	CANC 6/4/19/28;
17																1.00	ALL;					
8																	ALL;					
9																	ALL;					
20																	ALL;	2560.00	PERMIT / POTASSIUM	PHX-059231	8/4/1926	CANC 6/4/1928;
13																	ALL;					
14																	ALL;					
23																	ALL;	2 <u>- 0</u> 68				
24								1									ALL;	2560.00	PERMIT / POTASSIUM	PHX-059232	8/4/1926	CANC 6/4/1928;
29																	ALL;					
0																	ALL;					
31																	ALL;	×				
32													1				ALL;	2560.00	PERMIT / POTASSIUM	PHX-059230	8/5/1926	CANC 5/24/1928;
3																	ALL;					
4																	ALL;					
9																	ALL;	6				
10																	ALL;	2560.00	PERMIT / POTASSIUM	PHX-059233	8/5/1926	CANC 6/4/1928;
																	ALL SECS 2, 16, 32, 36;		STATE GRANT	ACT OF CONGRESS	1/25/1927	EXTENDS ACT OF 6/20/1910 TO MINERAL LANDS; SUBJECT TO PRIOR RIGHTS;
7					X	X			x	X		1		and and		1. 1. 2.			e			
8	X	X	XX	X	K		X	X				X	X			1, 2		626.70	SRHE	PHX-061598	7/6/1927	REL 5/17/1928;
28					x x	X	x	X	x	X	X										a second and	
29	X	X	X	X	x x	Х	X											640.00	SRHE	PHX-062248	12/12/1927	REL 6/30/1928;
33	X	X	X	X	x x	X	X											D. And		and the second second		
34	X	X	X	X	x x	X	X											640.00	SRHE	PHX-062403	1/11/1928	REL 6/30/1928;
8												1					ALL;	640.00	SRHE	PHX-061166	2/23/1928	REL 4/23/1930;
7	X	X	X	X	x x	X	x	X	x	X	X	X	x					612.32	SRHE	PHX-061167	3/19/1928	REL 9/29/1931;
25								X	x	X	X								-			
26									X	X					x				14			

Last revised: 9/20/2012

# TOWNSHIP 07 SOUTH RANGE 18 EAST OF THE GILA & SALT RIVER MERIDIAN, ARIZONA

		2		198.		BDIVIS	1.00			Acres	Kind of Entry or Purpose	Serial Number or Order Number		
SECs	NE 1/4	NW 1/4		SW 1/4		SE 1	1/4	Lots	Other Description					
	NE NW SW SE	NE NW SW	SE NE	NW SW	SE NE	NW	SW SE	For orders affect	ing disposal or use of unidentified la	ands withdrawn for o	lassification, minerals, water, and/or othe	r public purposes, and Ind	ian treaties, ref	er to Index to Niscellaneous Documents
8									ALL;					
9									ALL;					
10									ALL;					
11								1. C.	ALL;					
12									ALL;					
13									ALL;			and a second		
14									ALL;					
15								Service of the	ALL;	1971 - 1973 1971 - 1973	Salar okt			
16							1.0		ALL;			Second Addi		
17								and a	ALL;					
20									ALL;					
21									ALL;					
22									ALL;				14	
23									ALL;			a and a start of the	1.14	
24									ALL;					
25									ALL;					
26									ALL;					
27								2.5	ALL;					
28									ALL;		Contraction of the second	1-16		
29								Sec. 1	ALL;					
33									ALL;				_	Charles and the second second second second
34								1.1.2	ALL;					
35									ALL;					
36									ALL;		SO REST GAILURE NATIONAL FOREST, O 10/2/1905		5/22/1907	OTHER TPS: 7S 19E, 8S 18E, 8S 19E, 8S 20E, 9S 19E, 9S 20E, 9S 21E, 10S 19E, 10S 20E, 10S 21E, 11S 19E, 11S 20E, 11S 21E, 12S 20E, 12S 21E;
									ALL SECS 2, 16, 32, 36;		STATE GRANT	ACT OF CONGRESS	6/20/1910	TITLE TO STATE TO FIX ON APPROVAL OF SURVEY; SUBJECT TO PRIOR RIGHTS;
									MS 3313;	41.322	PATENT / ME	654919	11/29/1918	pec 15
1									ALL;					
2						-			ALL;					

Page 2

Last revised: 9/20/2012

					10	101			BDIVIS					Acres	Kind of Entry or Purpose	Serial Number or Order Number		
ECs	INL	1/4		NW 1/4			V 1/4		SE	1/4		Lots	Other Description					
	NE NW	SW SE	NE	NW SW	SE	NENV	SW S	SE N	ENW	SW SE	For or	ders affectin		nds withdrawn for c	assification, minerals, water, and/or other	public purposes, and Inc	lian treaties, refe	er to Index to Miscellaneous Documents
1													ALL;					
2													ALL;					
}													ALL;					
													ALL;					
						-							ALL;					
0												3	ALL;					
1													ALL;		5			
2													ALL;					-
3													ALL;				-	
ŀ													ALL;	3				
5													ALL;	a dag ar sa				
													ALL;					
													ALL;					
)													ALL;					
					100			in i					ALL;					
2									100				ALL;					
3													ALL;					*
4												-	ALL;					
5								6.1					ALL;					
;													ALL;					
,													ALL;			a seal and a seal of the		
3				1									ALL;		an a			
9													ALL;					
3													ALL;					
1													ALL;					
5											10.00		ALL;					
6													ALL; 11S 14E;		O TEMP WDL FOREST RESERVE		10/2/1905	CHANGED TO NF ACT 3/4/1907; SO REST 5/22/1907;
												- <u>-</u>	ALL;	-				
												1	ALL;			- 11 7	Share Street	
3													ALL;					